	QU	ANTITIES					
			AS-BUILT				
ITEMS	QUANTITIES ESTIMATED	QUANTITIES	TYPE	MANUFACTURER/ SUPPLIER			
6" WATER MAIN	2 119 L.F.	II9 L.F.	DIPCL54	US PIPE & FOUNDRY			
8" WATER MAIN	2,074LF3	2,078 L.F.	DIP CL 54	US PIPE & FOUNDRY			
8"×8" T9:V	2EA A			?			
8"x 8" CROSS	I EA.	I EA.		STAR PIPE PRODUCTS			
12"x 8" CROSS	I EA.	I EA.		STAR PIPE PRODUCTS			
I2"x 8" T.S.≰V.	I EA.	I EA.	· ·	STAR PIPE PRO. / KENNEDY VAL			
I2" ∨.	2 EA.	2 EA.		KENNEDY VALVE			
8" ∨.	16 EA.	16 EA .		KENNEDY VALVE			
<i>6</i> " ∨.	4 EA.	5 EA.	· · ·	KENNEDY VALVE			
8" ¼ Н.В.	I EA.	EA.		STAR PIPE PRODUCTS			
8" ¼ U.V.B.	3 EA.	3 EA .		STAR PIPE PRODUCTS			
8" 1/6 L.V.B.	3 EA.	3EA.		STAR PIPE PRODUCTS			
8" CAP	Alo EA.	IO EA.		STAR PIPE PRODUCTS			
8"× 8" TEE	6 EA.	6 EA.		STAR PIPE PRODUCTS			
8"× 6" F.H.T.	4 EA.	5 EA.		STAR PIPE PRODUCTS			
FIRE HYDRANTS	2 6EA. 3	5 EA .		KENNEDY VALVE			
8"×6" TG+V	IEA A	· ·					
4' SEWER MANHOLE	4 13 EA.	UEA.		NEENAH FOUNDRY			
8" SEWER MAIN (<12' DEEP)	A418 L.F.	406 L.F.	SDR 35	NATIONAL PIPE			
8" SEWER MAIN (12'-16' DEEP)	1,506 L.F.	1506 L.F.	5DR 35	NATIONAL PIPE			
				· · · · · · · · · · · · · · · · · · ·			
· · · · · · · · · · · · · · · · · · ·							
		· ·					
				·			
· · · · · · · · · · · · · · · · · · ·							
······································							
				La contraction de la contracti			
· · · · · · · · · · · · · · · · · · ·							
			and the second second	a sector de la companya de la			
NAME OF UTILITY CO	ON TRACTOR:	HTI CONTRA	CTORS				

LEGEND WATER LINE (PUBLIC-per seperate contract) 8"W. EX. 8"M. -WATER LINE (PUBLIC-per this contract) IRE HYDRANT - PUBLIC WATER EASEMENT (EH) -SEWER LINE (PUBLIC) - PUBLIC SEWER EASEMENT PROPOSED STORM DRAIN EXISTING CURB & GUTTER NEW CONCRETE CURB & GUTTER __FACE OF CURB ___ BACK OF CURB EXISTING STORM DRAIN o-----

SHEET INDEX I - COVER SHEET 2 - WATER & SEWER PLAN 3 - WATER & SEWER PROFILES 4 - WATER & SEWER PROFILES

SEDIMENT CONTROL MEASURES WILL BE IMPLEMENTED IN ACCORDANCE WITH SECTION 308 OF THE SPECIFICATIONS AND WITH F-13-015. THIS DEVELOPMENT PLAN IS APPROVED FOR SOIL EROSION AND SEDIMENT CONTROL BY THE HOWARD SOIL CONSERVATION DISTRICT.

> DEPARTMENT OF PUBLIC WORKS HOWARD COUNTY, MARYLAND

> > 21313

DATE

5kh Chen

CHIEF, BUREAU OF UTILITIES

DEPARTMENT OF PLANNING AND ZONING HOWARD COUNTY, MARYLAND

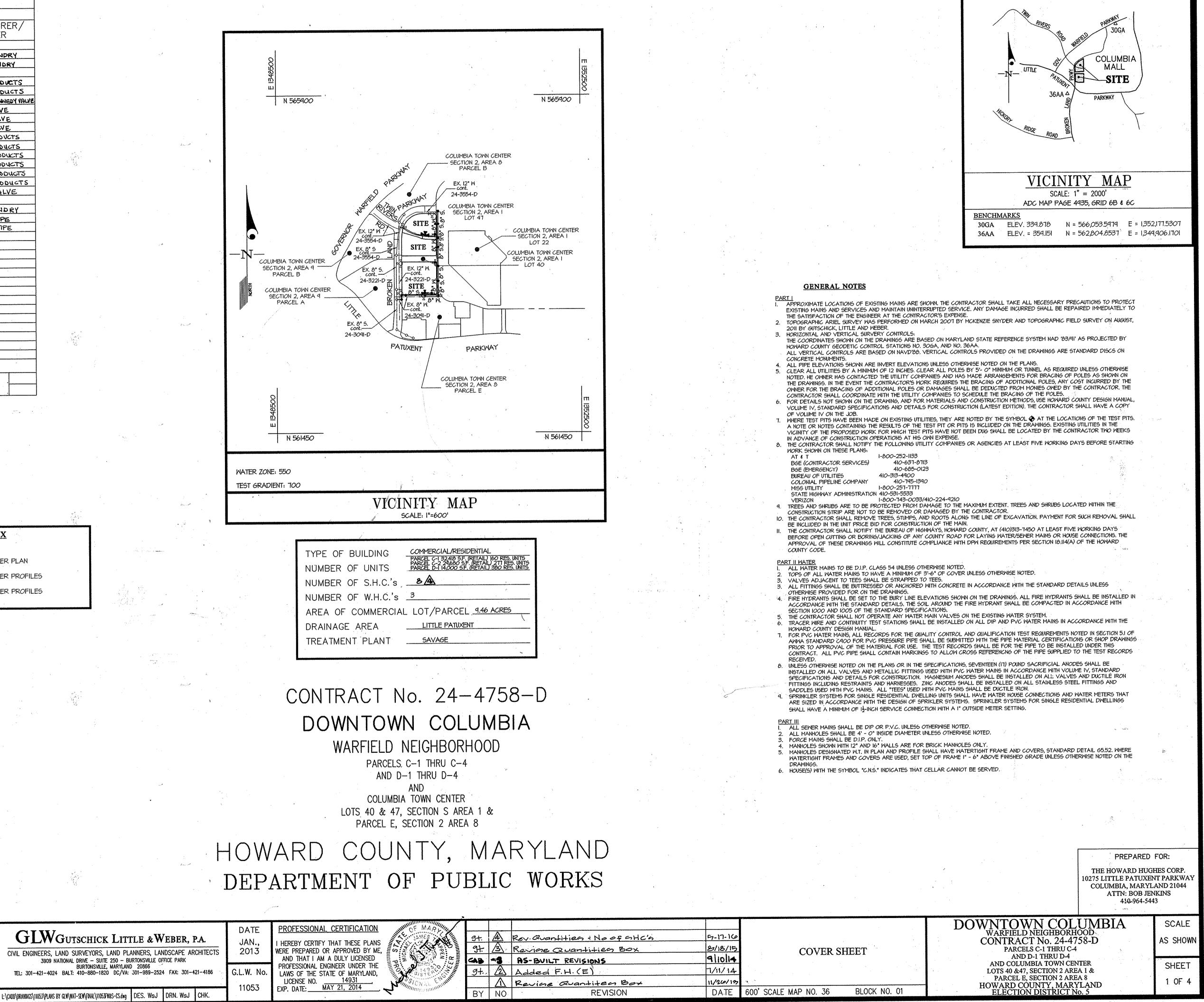
610/1x 1200007 3/11/13

DATEN

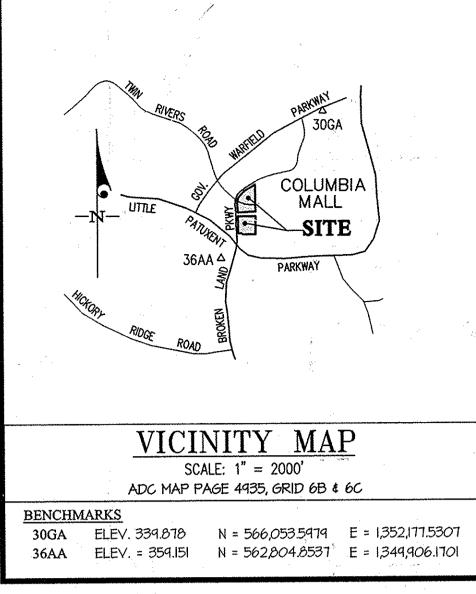
CHIEF, DEVELOPMENT ENGINEERING DIVISION

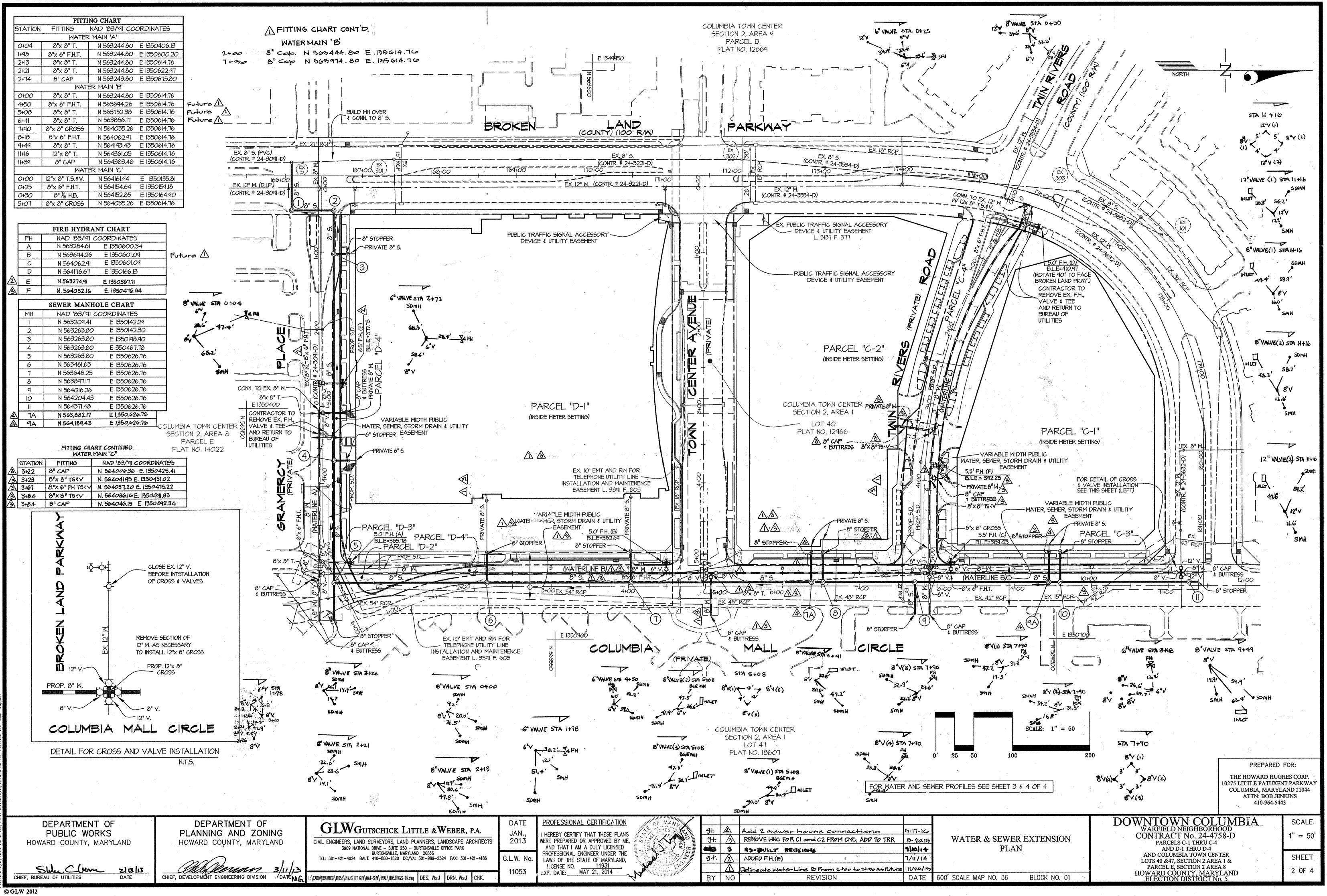
GLWGUTSCHICK LITTLE & WEBER, P.A. CIVIL ENGINEERS, LAND SURVEYORS, LAND PLANNERS, LANDSCAPE ARCHITECTS 3909 NATIONAL DRIVE - SUITE 250 - BURTONSVILLE OFFICE PARK BURTONSVILLE, MARYLAND 20866 TEL: 301-421-4024 BALT: 410-880-1820 DC/VA: 301-989-2524 FAX: 301-421-4186

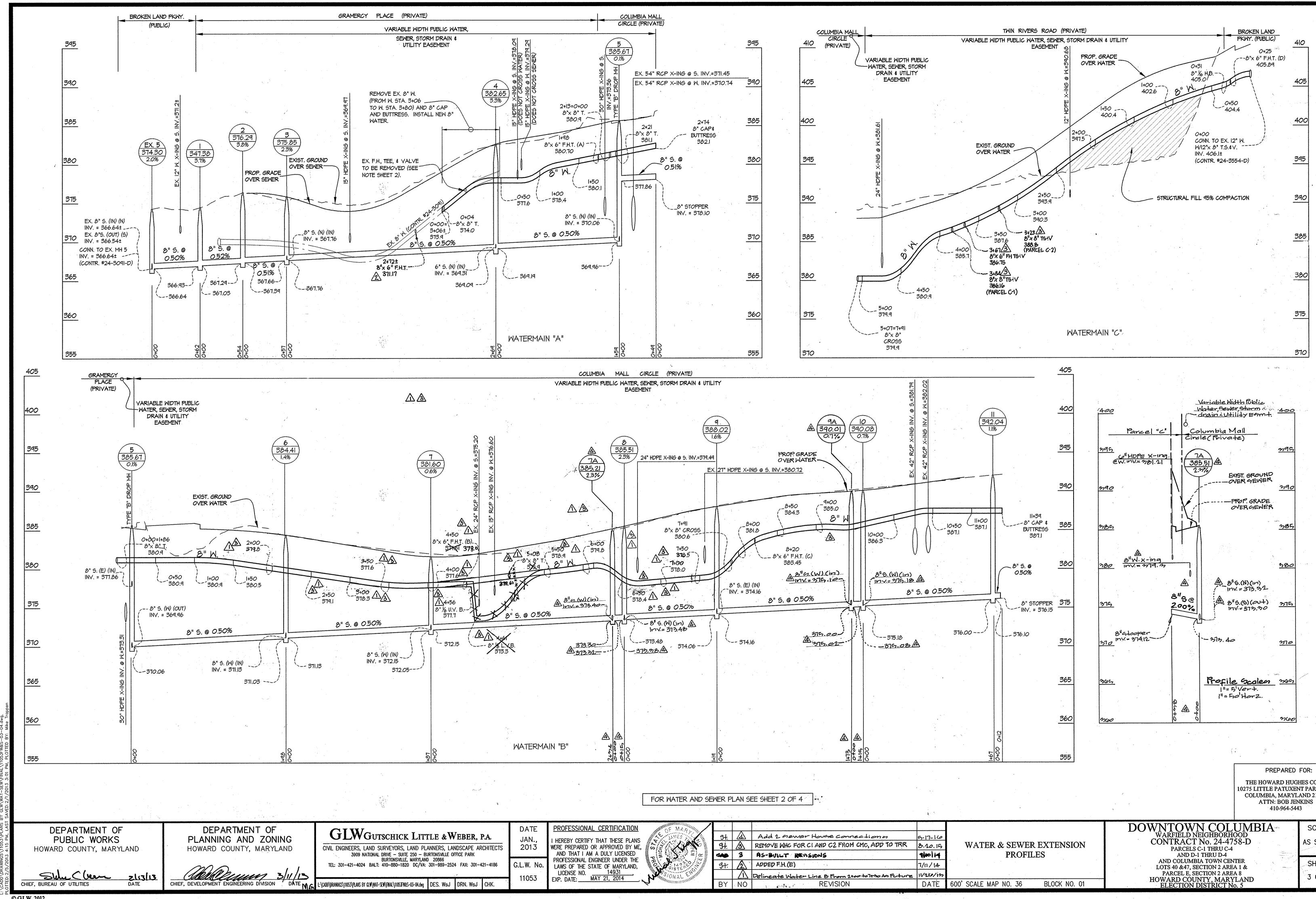
© GLW 2012



. · ·







© GLW 2012

	DATE	PROFESSIONAL CERTIFICATION	MINIMUM CONTRACT	1 A -			
& WEBER, P.A.	JAN.,		Millie willes the	9 1 .		Add 2 newer House connections	5-17-
, LANDSCAPE ARCHITECTS		I HEREBY CERTIFY THAT THESE PLANS WERE PREPARED OR APPROVED BY ME,	S.S.C.	9 1 .	A	REMOVE WHIC FOR CI AND C2 FROM CMC, ADD TO TRR	8.20
LLE OFFICE PARK		AND THAT I AM A DULY LICENSED		~	3	AS-BULLT REVISIONS	940
) 9-2524 FAX: 301-421-4186	G.L.W. No.	PROFESSIONAL ENGINEER UNDER THE LAWS OF THE STATE OF MARYLAND,		gt.		ADDED F.H. (E)	7/0/
	11053	LICENSE NO. <u>14931</u> , FXP DATE: MAY 21, 2014	STONAL ENGLISH		\square	Delineate Water Line B From 2+00 to 7+20 An Future	11/200
Nsj DRN. Wsj CHK.	11000	EXP. DATE: <u>MAY 21, 2014</u>	A summannum	ΒY	< NO	REVISION	DA

THE HOWARD HUGHES CORP **10275 LITTLE PATUXENT PARKWAY** COLUMBIA, MARYLAND 21044

VER EXTENSION FILES	DOWNTOWN COLUMBIA WARFIELD NEIGHBORHOOD CONTRACT No. 24-4758-D PARCELS C-1 THRU C-4	SCALE AS SHOWN
	AND D-1 THRU D-4 AND COLUMBIA TOWN CENTER LOTS 40 &47, SECTION 2 AREA 1 & PARCEL E, SECTION 2 AREA 8 HOWARD COUNTY, MARYLAND	SHEET 3 OF 4
BLOCK NO. 01	ELECTION DISTRICT No. 5	

· / `

NN .

and the first the

