## **GENERAL NOTES**

PARTI . APPROXIMATE LOCATIONS OF EXISTING MAINS ARE SHOWN. THE CONTRACTOR SHALL TAKE ALL NECESSARY PRECAUTIONS TO PROTECT EXISTING MAINS AND SERVICES AND MAINTAIN UNINTERRUPTED SERVICE. ANY DAMAGE INCURRED SHALL BE REPAIRED IMMEDIATELY TO THE SATISFACTION OF THE ENGINEER AT THE

2. TOPOGRAPHIC FIELD SURVEYS WERE PERFORMED ON MARCH 2006 BY ROBERT H. VOGEL ENGINEERING, INC. HORIZONTAL AND VERTICAL SURVEY CONTROLS:

THE COORDINATES SHOWN ON THE DRAWINGS ARE BASED ON MARYLAND STATE REFERENCE SYSTEM NAD '83/'91 AS PROJECTED BY HOWARD COUNTY GEODETIC CONTROL STATIONS 37AA AND 37AB. ALL VERTICAL CONTROLS ARE BASED ON NAVD' 88. VERTICAL CONTROLS PROVIDED ON DRAWINGS ARE:

GEODETIC SURVEY CONTROL 24BA (N 586,783.242 E 1,359,211.656) BRASS DISC SET ON TOP OF A CONCRETE MONUMENT. GEODETIC SURVEY CONTROL 24CA (N 586,506.177 E 1,361.634.289)
BRASS DISC SET ON TOP OF A CONCRETE MONUMENT.

4. ALL PIPE ELEVATIONS SHOWN ARE INVERT ELEVATIONS UNLESS OTHERWISE NOTES 5. CLEAR ALL UTILITIES BY A MINIMUM OF 12 INCHES. CLEAR ALL POLES BY 5'-0"

MINIMUM OR TUNNEL AS REQUIRED UNLESS OTHERWISE NOTED. THE OWNER HAS CONTACTED THE UTILITY COMPANIES AND HAS MADE ARRANGEMENTS FOR BRACING OF POLES AS SHOWN ON DRAWINGS. IN THE EVENT THE CONTRACTOR'S WORK REQUIRES THE BRACING OF ADDITIONAL POLES. ANY COST INCURRED BY THE OWNER FOR BRACING OF ADDITIONAL POLES OR DAMAGES SHALL BE DEDUCTED FROM MONIES OWED THE CONTRACTOR. THE CONTRACTOR SHALL COORDINATE WITH THE UTILITY COMPANIES TO SCHEDULE THE BRACING OF THE POLES.

6. FOR DETAILS NOT SHOWN ON THE DRAWING. AND FOR MATERIALS AND CONSTRUCTION METHODS, USE HOWARD COUNTY DESIGN MANUAL, VOLUME IV, STANDARD SPECIFICATIONS AND DETAILS FOR CONSTRUCTION (LATEST EDITION), THE CONTRACTOR SHALL HAVE A COPY OF VOLUME IV ON THE JOB.

WHERE TEST PITS HAVE BEEN MADE ON EXISTING UTILITIES, THEY ARE NOTED BY THE SYMBOL AT THE LOCATION OF THE TEST PIT. A NOTES OR NOTES CONTAINING THE RESULTS OF THE TEST PIT OR PITS IS INCLUDED ON THE DRAWINGS. EXISTING UTILITIES IN THE VICINITY OF THE PROPOSED WORK FOR WHICH TEST PITS HAVE NOT BEEN DUG SHALL BE LOCATED BY THE CONTRACTOR TWO WEEKS IN ADVANCE OF CONSTRUCTION OPERATION

9. THE CONTRACTOR SHALL NOTIFY THE FOLLOWING UTILITY COMPANIES OR AGENCIES AT LEAST FIVE WORKING DAYS BEFORE STARTING WORK SHOWN THESE PLANS: BGE (CONTRACTOR SERVICE)\_

BGE (EMERGENCY). BUREAU OF UTILITIES... COLONIAL PIPELINE CO \_\_ \_410-795-1390 MISS UTILITY\_ 1-800-257-7777

10. TREES AND SHRUBS ARE TO BE PROTECTED FROM DAMAGE TO THE MAXIMUM EXTENT. TREES AND SHRUBS LOCATED WITHIN THE CONSTRUCTION STRIP ARE NOT TO BE REMOVED OR DAMAGED BY THE CONTRACTOR.

10. THE CONTRACTOR SHALL REMOVE TREES, STUMPS AND ROOTS ALONG THE LINE OF EXCAVATION. PAYMENT FOR SUCH REMOVAL SHALL BE INCLUDED IN THE UNIT PRICE BID FOR THE CONSTRUCTION OF THE MAIN.

11. THE CONTRACTOR SHALL NOTIFY THE BUREAU OF HIGHWAYS, HOWARD COUNTY, AT (410) 313-7450 AT LEAST FIVE WORKING DAYS BEFORE ANY OPEN CUTTING OR BORING/JACKING OF ANY COUNTY ROAD FOR LAYING WATER/SEWER MAINS OR HOUSE CONNECTIONS. THE APPROVAL OF THESE DRAWINGS WILL CONSTITUTE COMPLIANCE WITH DPW REQUIREMENTS PER SECTION 18.114(a) OF THE HOWARD COUNTY CODE.

### PART II - WATER

- 1. ALL WATER MAINS TO BE PVC C-900 (DR-18) UNLESS OTHERWISE NOTED.
- OTHERWISE NOTED.
- 3. VALVES ADJACENT TO TEES SHALL BE STRAPPED TO TEES.
- 4. ALL FITTINGS SHALL BE BUTTRESSED OR ANCHORED WITH CONCRETE IN ACCORDANCE WITH THE STANDARD DETAILS UNLESS OTHERWISE PROVIDED FOR ON THE DRAWINGS.
- 5. FIRE HYDRANTS SHALL BE SET TO THE BURY LINE ELEVATIONS SHOWN ON THE DRAWINGS. ALL FIRE HYDRANTS SHALL BE RESTRAINED AND BUTTRESSED WITH CONCRETE IN ACCORDANCE WITH THE STANDARD DETAIL. THE SOIL AROUND THE FIRE HYDRANT SHALL BE COMPACTED IN ACCORDANCE WITH SECTION 1000 AND 1005 OF THE STANDARD SPECIFICATIONS.
- 6. THE CONTRACTOR SHALL NOT OPERATE ANY WATER MAIN VALVES ON THE EXISTING WATER SYSTEM.
- FOR PVC WATER MAINS, ALL RECORDS FOR THE QUALITY CONTROL AND QUALIFICATION TEST REQUIREMENTS NOTED IN SECTION 5.1 OF THE AWWA STANDARD C900 FOR PVC PRESSURE PIPE SHALL BE SUBMITTED WITH THE PIPE MATERIAL CERTIFICATIONS OR SHOP DRAWINGS PRIOR TO APPROVAL OF THE MATERIAL FOR USE. THE TEST RECORDS SHALL BE FOR THE PIPE TO BE INSTALLED UNDER THIS CONTRACT. ALL PVC PIPE SHALL CONTAIN MARKINGS TO ALLOW CROSS REFERENCING OF THE PIPE SUPPLIED TO THE REST RECORDS RECEIVED.
- 8. UNLESS OTHERWISE NOTED ON THE PLANS OR IN THE SPECIFICATIONS, SEVENTEEN (17) POUND SACRIFICIAL ANODES SHALL BE INSTALLED ON ALL VALVES AND METALLIC FITTINGS USED WITH PVC WATER MAINS IN ACCORDANCE WITH VOLUME IV, STANDARD SPECIFICATIONS AND DETAILS FOR CONSTRUCTION. MAGNESIUM ANODES SHALL BE INSTALLED ON ALL VALVES AND DUCTILE IRON FITTINGS INCLUDING RESTRAINTS AND HARNESSES. ZINC ANODES SHALL BE INSTALLED ON ALL STAINLESS STEEL FITTINGS AND SADDLES USED WITH PVC MAINS. ALL "TEES" USED WITH PVC MAINS SHALL BE DUCTILE IRON. FOR FIRE SPRINKLER SYSTEM, ALL SINGLE FAMILY DWELLINGS WILL HAVE A MINIMUM OF A 1-1/2" WHC WITH A 1" OUTSIDE METER SETTING.

### PART III - SEWER

- 1. ALL SEWER MAINS SHALL BE D.I.P. OR P.V.C UNLESS OTHERWISE NOTED.
- 2. ALL MANHOLES SHALL BE 4'-0" INSIDE DIAMETER UNLESS OTHERWISE NOTED.
- 3. FORCE MAINS SHALL BE D.I.P. ONLY.
- 4. MANHOLES SHOWN WITH 12" AND 16" WALLS ARE FOR BRICK MANHOLES ONLY. 5. MANHOLES DESIGNATED W.T. IN PLAN AND PROFILE SHALL HAVE WATERTIGHT FRAME AND COVERS, STANDARD DETAIL G5.52. WHERE WATERTIGHT FRAME AND COVER IS USED, SET TOP OF FRAME 1'-6" ABOVE FINISHED GRADE UNLESS

OTHERWISE NOTED ON THE DRAWINGS. 6. HOUSE(S) WITH THE SYMBOL "C.N.S." INDICATES THAT CELLAR CANNOT BE SERVED. SEDIMENT CONTROL MEASURES WILL BE IMPLEMENTED IN ACCORDANCE WITH SECTION 308 OF THE SPECIFICATIONS AND WITH SITE DEVELOPMENT PLAN SDP-12-037.

THIS DEVELOPMENT IS APPROVED FOR SOIL EROSION AND SEDIMENT CONTROL BY THE HOWARD SOIL CONSERVATION DISTRICT.

DEPARTMENT OF PUBLIC WORKS HOWARD COUNTY, MARYLAND

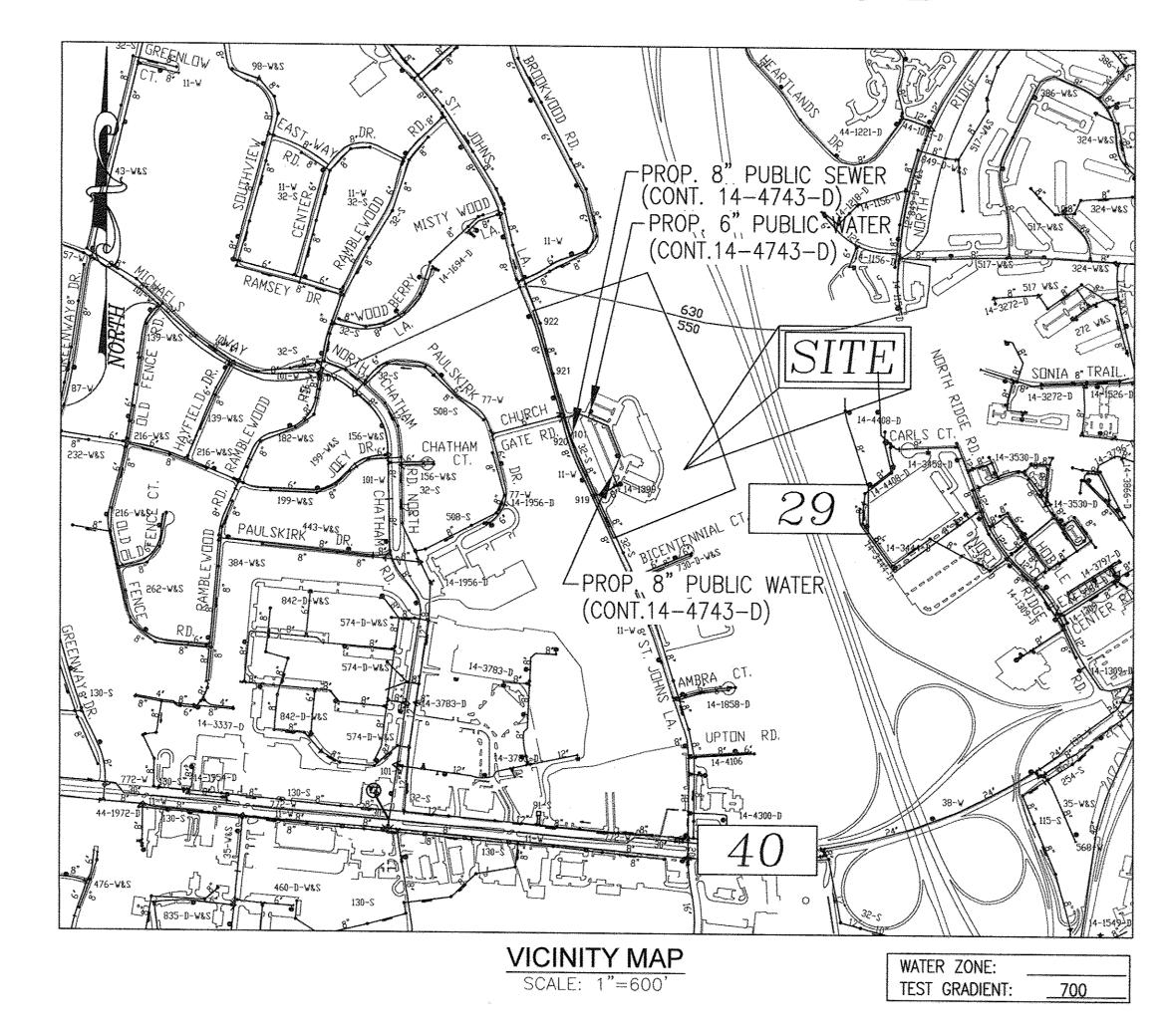
DEPARTMENT OF PLANNING & ZONING HOWARD COUNTY, MARYLAND



# FINAL WATER AND SEWER PLAN BETHEL KOREAN PRESBYTERIAN CHURCH

RELIGIOUS CENTER L.01127/F.0227

CONTRACT 14-4743-D

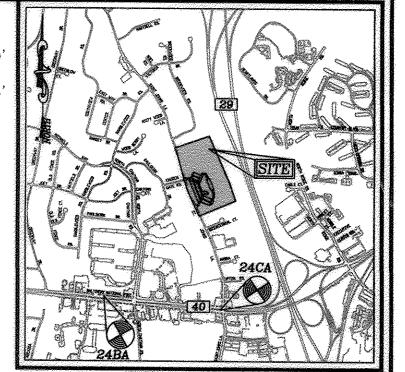


TYPE OF BUILDING :	RELIGIOUS CENTER
NO. OF LOTS/PARCELS :	1
NO. OF SINGLE WATER HOUSE CONNECTIONS :	1
NO. OF TWIN WATER HOUSE CONNECTIONS :	0
NO. OF SEWER HOUSE CONNECTIONS :	2
SEWER SHED :	PATAPSCO RIVER LOWER NORTH BRANCH
TREATMENT PLANT :	DEEP RUN

= MAN

### **BENCHMARKS**

HOWARD COUNTY BENCHMARK 24BA N 586,783.242 E 1,359,211.656 ELEV.: 385.660' HOWARD COUNTY BENCHMARK 24CA N 586,506.177 E 1,361.634.289 ELEV.: 398.314



VICINITY MAP SCALE: 1"=2000" ADC MAP COORDINATES: 4815/H5

LEGEND

EXISTING TREELINE	MANAMAN MANAMAN
PROPOSED TREELINE	
EXISTING WATER MAIN	W
PROPOSED WATER MAIN	
FIRE HYDRANT	<b>₩</b>
PROPOSED VALVE	Φ.
PROPOSED TEE	=
PROPOSED STORM DRAIN	0
EXISTING STORM DRAIN	SD
EXISTING SEWER	signification described and the SS secure dependency and secure an
SEWER MANHOLE	$\bigcirc$
PRIVATE WATER HOUSE CONNECTION	
PUBLIC SEWER	
PRIVATE SEWER HOUSE CONNECTION	
PROPOSED SIGN	
PROPOSED LIGHT	

QUANTITIES						
NAME OF UTILITY CONTR	RACTOR:		THE PARTY OF THE P			
SURVEY AND DRAFTING	DIVISION AS-BUILT DA	E:				
	QUANTITIES	AS-BUILT				
ITEMS	ESTIMATED	QUANTITIES	TYPE	MANUFACTURER/SUPPLIER		
		WATER				
8"x8" TAPPING SLEEVE	2 EA	2	Shale of earliest	Feed .		
8" WATER	730 LF			IN ELGLE		
6" WATER	110 LF			IN FAGLE		
8" VALVE	4 EA	Ar	019	MUELER		
6" FIRE HYDRANT	2 EA	2	<u> </u>	- Wigler		
8"X8" TEE	1 EA	2	\$18			
8"X6" TEE	2 EA	2		STATE		
8" - 1/8 HORIZ. BEND	3 EA	3	512			
8" - 1/16 HORIZ. BEND	2 EA	4				
8" - 1/32 VERT. BEND	7 EA	- Seg	T Div			
8" - VERT. COUPLING	2 EA	<u> </u>	510	STATE PARE		
8" CAP AND BUTTRESS	1 EA	1				
	1, 1,	SEWER				
8" PVC SEWER	12 LF		S072-35	OM EAGE		
MANHOLE	1 EA	***		CONTRACTORS YES/AST		

BLOCK NO. 5 & 23 2ND ELECTION DISTRICT

FINAL WATER AND SEWER

CONSTRUCTION PLAN

CONTRACT 14-4743-D

OWNER BETHEL KOREAN PRESBYTERIAN CHURCH, INC. 3165 SAINT JOHNS LANE ELLICOTT CITY, MARYLAND 21042

C/O TED JEE 410-461-1235

BETHEL KOREAN PRESBYTERIAN CHURCH RELIGIOUS CENTER

L.01127/F.0227 TAX MAP 17 GRID 23 TAX MAP 24 GRID 5

ZONING R-PARCEL 1168 HOWARD COUNTY, MARYLAND

ROBERT H. VOGEL ENGINEERING, INC. ENGINEERS . SURVEYORS . PLANNERS 8407 MAIN STREET TEL: 410.461.7666 ELLICOTT CITY, MD 21043 FAX: 410.461.8961

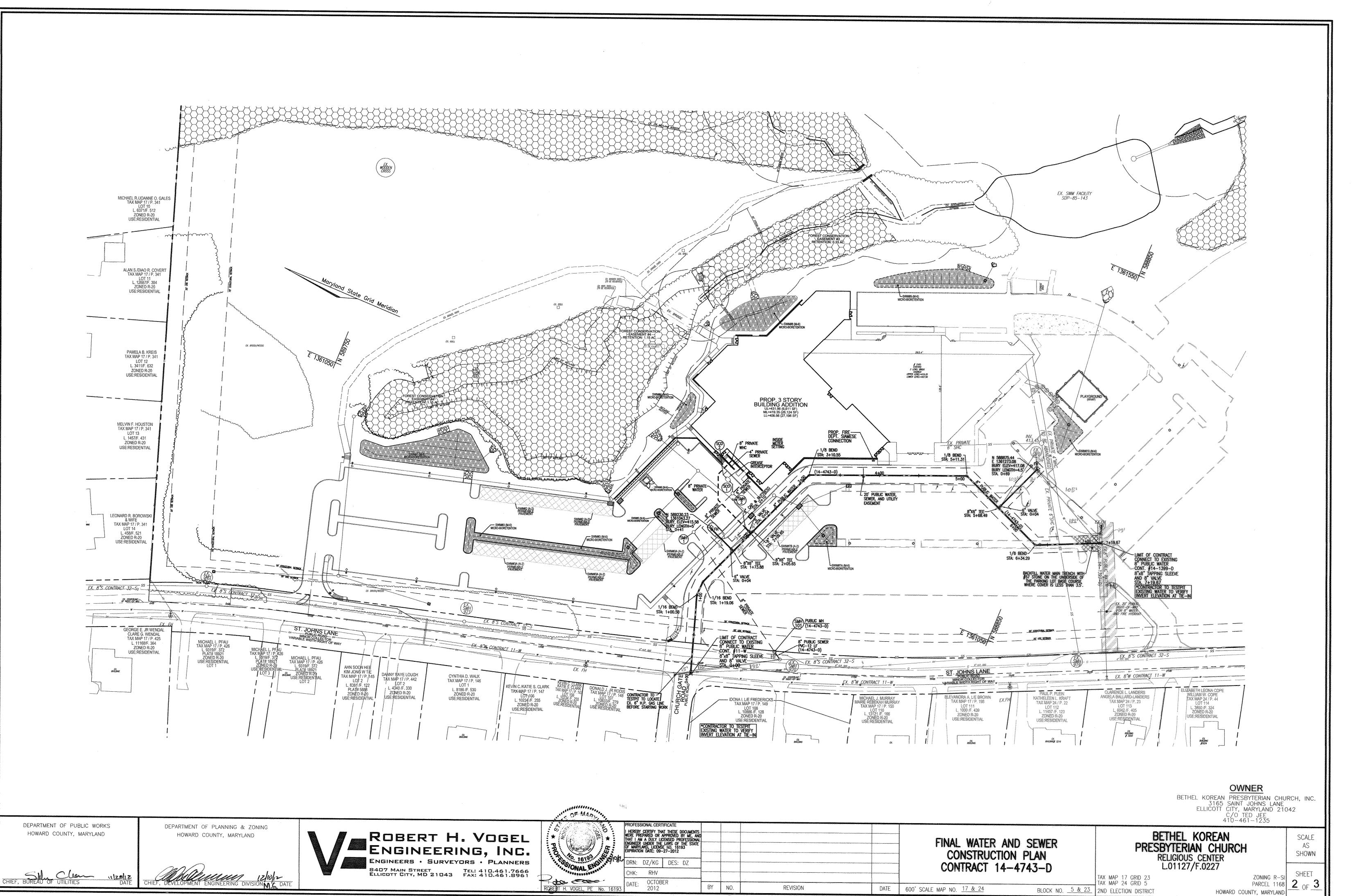
6	I HEREBY CERTIFY THAT THESE DOCUMENTS WERE PREPARED OR APPROVED BY ME, AND THAT I AM A DULY LICENSED PROFESSIONAL ENGINEER UNDER THE LAWS OF THE STATE OF MARYLAND, LICENSE NO. 16193 EXPIRATION DATE: 09-27-2012					FINAL WATE
16193 GRAN	DRN: DZ/KG DES: DZ CHK: RHV		-			CONTRACT
ROBERT H. VOGEL, PE No. 16193	DATE: OCTOBER 2012	BY.	NO.	REVISION	DATE	600' SCALE MAP NO. 17 & 24

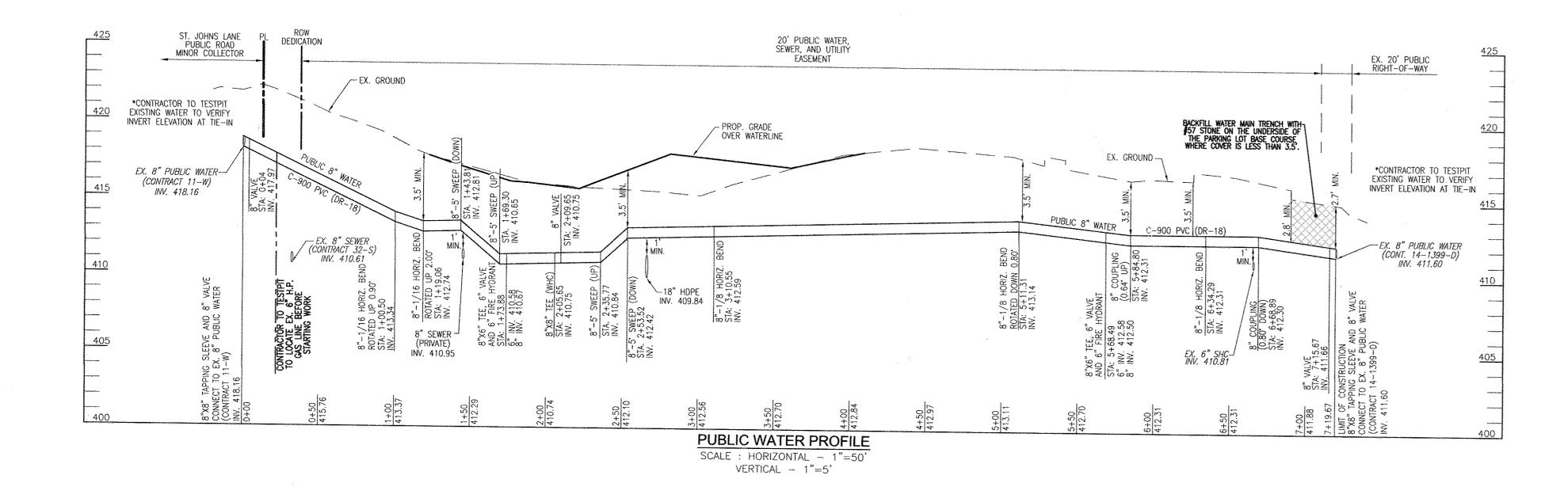
SCALE

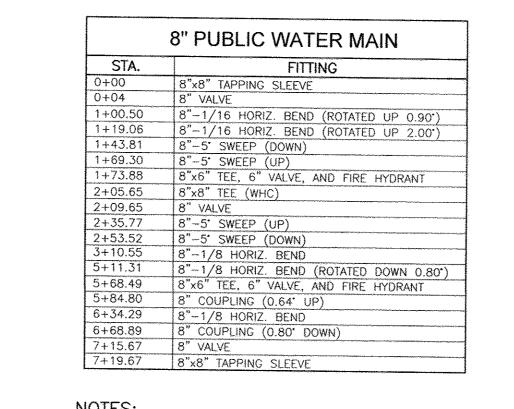
AS

SHOWN

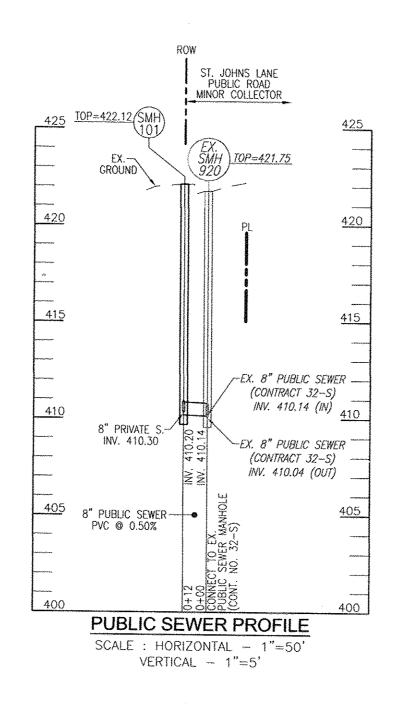
SHEET







- 1. ALL CONNECTIONS ARE TO BE VERIFIED FOR LOCATION BY THE CONTRACTOR PRIOR TO ABANDONMENT.
- THE WATER CONNECTION FOR THE BUILDING SHALL BE 8", WITH INSIDE METER SETTINGS. REFER TO HOWARD COUNTY DETAILS W-3.24.



MANHOLE LOCATION CHART								
MH No.	TYPE	LOCATION	TOP ELEV.	INV. IN	INV. OUT			
SMH 101	STD. 4' PRECAST MANHOLE (G 5.12)	N 589094.72 E 1360930.66	<del></del>	410.30	<del> </del>			


OWNER

BETHEL KOREAN PRESBYTERIAN CHURCH, INC.
3165 SAINT JOHNS LANE
ELLICOTT CITY, MARYLAND 21042
C/O TED JEE
410-461-1235

DEPARTMENT OF PUBLIC WORKS HOWARD COUNTY, MARYLAND

DEPARTMENT OF PLANNING & ZONING HOWARD COUNTY, MARYLAND

ROBERT H. VOGEL ENGINEERING, INC. 8407 MAIN STREET TEL: 410.461.7666 ELLICOTT CITY, MD 21043 FAX: 410.461.8961



I HEREBY CERTIFY THAT THESE DOCUMENTS—WERE PREPARED OR APPROVED BY ME, AND THAT I AM A DULY LICENSED PROFESSIONAL ENGINEER UNDER THE LAWS OF THE STATE OF MARYLAND, LICENSE NO. 16193 EXPIRATION DATE: 09-27-2012 DRN: DZ/KG DES: DZ CHK: RHV OCTOBER 2012

NO.

REVISION

FINAL WATER AND SEWER CONSTRUCTION PLAN CONTRACT 14-4743-D

DATE 600' SCALE MAP NO. 17 & 24

BETHEL KOREAN PRESBYTERIAN CHURCH
RELIGIOUS CENTER
L.01127/F.0227

TAX MAP 17 GRID 23 TAX MAP 24 GRID 5 BLOCK NO. 5 & 23 2ND ELECTION DISTRICT

AS SHOWN SHEET ZONING R-PARCEL 1168 3 OF 3 HOWARD COUNTY, MARYLAND

SDP-12-037

SCALE