

BILL OF MATERIALS							
ITEM	QUANTITY	MATERIALS	AS-BUILT QUANTITY	MANUFACTURER			
8" WATER MAIN	960 LF	PVC (PVC FTG.'S)	960 LP	JM EAGLE DR 18 PVC			
FIRE HYDRANT, VALVE & LEAD	3 EA.	DI (BODY, PIPE, FTG.'S)	3 Q.	AMERICAN PLOW CONTROL			
8" VALVE (GATE, RESILIENT SEATED)	1 EA.	DI (BODY)	18	AMERICAN PLOW CONTROL			
1½" WATER HOUSE CONNECTION	120 LF	K COPPER		CAMBRIDGE LEE			
AIR RELEASE VALVE MANHOLE	1 EA.		1 5.				
CATHODIC PROTECTION CONTIN. TEST STA.	3 EA.	COPPER (ROD)	3 & .				
BITUMINOUS CONC. PAVEMENT RESTORATION	20 TONS	HMA SUPERPAVE	(

MARLO AUSTIN WAY 8" WATER MAIN CAPITAL PROJECT NO. W8310 **CONTRACT NO. 44-4693** HOWARD COUNTY, MARYLAND

,	DRAWING/SHEET INDEX							
DWG.	SHEET	DESCRIPTION						
G-1	1	VICINITY MAP, TITLE, BILL OF MATERIALS, SHEET INDEX						
G-2	2	GENERAL NOTES, ABBREVIATIONS, LEGEND						
C-1	3	PLAN AND PROFILE						
C-2	4	CIVIL DETAILS						
SC-1	5	SEDIMENT AND EROSION CONTROL GENERAL NOTES						
SC-2	6	SEDIMENT AND EROSION CONTROL GENERAL NOTES						
SC-3	7	SEDIMENT AND EROSION CONTROL DETAILS						



NUMBER OF PARCELS: 7

WATER HOUSE CONNECTIONS: 7 SEWER HOUSE CONNECTIONS: 0

PRESSURE ZONE: ELEV. 550

NAME OF UTILITY CONTRACTOR:

SEDIMENT CONTROL MEASURES FOR THIS CONTRACT WILL BE IMPLEMENTED IN ACCORDANCE WITH THE SPECIFICATIONS AND AS SHOWN ON THE DRAWINGS. EP-11-008

HOWARD SOIL CONSERVATION DISTRICT CERTIFICATION

THIS DEVELOPMENT PLAN IS APPROVED FOR SOIL EROSION AND SEDIMENT CONTROL BY THE CONSERVATION DISTRICT (SCD).

PROFESSIONAL CERTIFICATION, I HEREBY CERTIFY THAT THESE DOCUMENTS WERE PREPARED OR OF THE STATE OF MARYLAND, LICENSE NO. 24478, EXPIRATION DATE: 10/28/13."

> DEPARTMENT OF PUBLIC WORKS HOWARD COUNTY, MARYLAND.

ENGINEERS/ARCHITECT DESIGN CERTIFICATION

REQUIREMENTS OF THE HOWARD SOIL CONSERVATION DISTRICT."

1/31/12 84448 SIGNATURE V REGISTRATION NUMBER

WHITMAN, REQUARDT & ASSOCIATES, LLP



DES: ACM

DRN: ACM

CHK: JDV

DATE: 9/28/11

BY NO.

OWNERS/DEVELOPERS CERTIFICATION:

APPROVED TRAINING PROGRAM FOR THE CONTROL OF SEDIMENT AND EROSION BEFORE BEGINNING THE PROJECT. I ALSO AUTHORIZE PERIODIC ON-SITE INSPECTION BY THE HOWARD SOIL CONSERVATION DISTRICT."

VICINITY MAP, TITLE,

BILL OF MATERIALS, SHEET INDEX

600' SCALE MAP NO. ____31___ BLOCK NO. ___22_

ELECTION DISTRICT 1

MARLO AUSTIN WAY 8" WATER MAIN

CAPITAL PROJECT NO. W-8310 CONTRACT NO. 44-4693

SHEET HOWARD COUNTY, MARYLAND

N:\13968-000\CADD\13968000G0-01.dwg Jan 30, 2012 - 11:27am

G-1

1" = 600'

GENERAL NOTES

- 1. APPROXIMATE LOCATIONS OF EXISTING UTILITIES ARE SHOWN. THE CONTRACTOR SHALL TAKE ALL NECESSARY PRECAUTIONS TO PROTECT EXISTING UTILITIES AND MAINTAIN UNINTERRUPTED SERVICE. ANY DAMAGE INCURRED SHALL BE REPAIRED IMMEDIATELY TO THE SATISFACTION OF THE ENGINEER AT THE CONTRACTOR'S EXPENSE.
- 2. TOPOGRAPHIC FIELD SURVEYS WERE PERFORMED IN APRIL 2010 BY WHITMAN, REQUARDT & ASSOCIATES, LLP.
- 3. HORIZONTAL AND VERTICAL SURVEY CONTROLS:

THE COORDINATES SHOWN ON THE DRAWINGS ARE BASED ON MARYLAND STATE REFERENCE SYSTEM NAD '83/'91 AS PROJECTED BY HOWARD COUNTY GEODETIC CONTROL STATIONS 31E7: N572,335.3610; E1,377,504.0610; ELEV. 478.6790 AND 31E6: N570,852.3820; E1,376,700.6750; ELEV. 482.7600. ALL VERTICAL CONTROLS ARE BASED ON NAVD '88. VERTICAL CONTROLS ARE PROVIDED ON DWG. C-1 (BENCH MARKS 1 AND 2).

- 4. ALL PIPE ELEVATIONS SHOWN ARE INVERT ELEVATIONS UNLESS OTHERWISE NOTED ON THE PLANS.
- 5. APPROXIMATE LOCATION OF EXISTING UNDERGROUND UTILITIES IS SHOWN FROM AVAILABLE RECORDS. (THE EX. ELECTRIC LINE LOCATIONS ARE SHOWN FROM SOMEWHAT SCHEMATIC RECORD DRAWINGS.) THE CONTRACTOR IS REQUIRED TO OBTAIN "MISS UTILITY" LOCATES, SHALL TAKE ALL NECESSARY PRECAUTIONS TO PROTECT EXISTING MAINS AND SERVICES AND MAINTAIN UNINTERRUPTED SUPPLY WHETHER OR NOT SHOWN ON THE DRAWINGS. ANY DAMAGE INCURRED SHALL BE REPAIRED IMMEDIATELY TO THE SATISFACTION OF THE OWNER, AT THE CONTRACTOR'S EXPENSE.
- 6. CLEAR ALL UTILITIES BY A MINIMUM OF 12 INCHES. CLEAR ALL POLES BY 5'-0" MINIMUM OR TUNNEL AS REQUIRED UNLESS OTHERWISE NOTED. THE OWNER HAS CONTACTED THE UTILITY COMPANIES AND HAS MADE ARRANGEMENTS FOR BRACING OF POLES AS SHOWN ON THE DRAWINGS. (FOR THIS CONTRACT, NO BRACING OF UTILITY POLES IS DEEMED NECESSARY.) IN THE EVENT THE CONTRACTOR'S WORK REQUIRES THE BRACING OF ADDITIONAL POLES, ANY COST INCURRED BY THE OWNER FOR THE BRACING OF ADDITIONAL POLES OR DAMAGES SHALL BE DEDUCTED FROM MONIES OWED THE CONTRACTOR. THE CONTRACTOR SHALL COORDINATE WITH THE UTILITY COMPANIES TO SCHEDULE THE BRACING OF THE POLES.
- 7. FOR DETAILS NOT SHOWN ON THE DRAWING, AND FOR MATERIALS AND CONSTRUCTION METHODS, USE HOWARD COUNTY DESIGN MANUAL, VOLUME IV, STANDARD SPECIFICATIONS AND DETAILS FOR CONSTRUCTION (LATEST EDITION). THE CONTRACTOR SHALL HAVE A COPY OF VOLUME IV ON THE JOB SITE AT ALL TIMES.
- 8. WHERE TEST PITS HAVE BEEN MADE ON EXISTING UTILITIES, THEY ARE NOTED BY THE SYMBOL 🌎 AT THE LOCATIONS OF THE TEST PITS. (FOR THIS CONTRACT, NO TEST PITS WERE TAKEN.) A NOTE OR NOTES CONTAINING THE RESULTS OF THE TEST PIT OR PITS IS INCLUDED ON THE DRAWINGS. EXISTING UTILITIES IN THE VICINITY OF THE PROPOSED WORK FOR WHICH TEST PITS HAVE NOT BEEN DUG SHALL BE LOCATED BY THE CONTRACTOR TWO WEEKS IN ADVANCE OF CONSTRUCTION OPERATIONS AT HIS OWN EXPENSE.
- 9. THE CONTRACTOR SHALL NOTIFY THE FOLLOWING UTILITY COMPANIES OR AGENCIES AT LEAST FIVE WORKING DAYS BEFORE STARTING WORK SHOWN ON THESE PLANS:

BGE (CONSTRUCTION SERVIES)	410-850-4620
BGE (EMERGENCY)	
BUREAU OF UTILITIES	
MISS UTILITY	1-800-257-7777
VERIZON	1-800-743-0033 / 410-224-9210

- 10. TREES AND SHRUBS WITHIN THE LIMIT OF DISTURBANCE AREA ARE TO BE PROTECTED FROM DAMAGE TO THE MAXIMUM EXTENT. THE COUNTY HAS THE OPTION TO REQUIRE TREE PROTECTION MEASURES FOR ANY TREE WITHIN THE LIMIT OF DISTURBANCE DEEMED SIGNIFICANT.
- 11. THE CONTRACTOR SHALL REMOVE TREES, SHRUBS AND ROOTS ALONG THE LINE OF EXCAVATION. PAYMENT FOR SUCH REMOVAL SHALL BE INCLUDED IN THE UNIT PRICE BID FOR CONSTRUCTION OF THE MAIN.
- 12. THE CONTRACTOR SHALL NOTIFY THE BUREAU OF HIGHWAYS, HOWARD COUNTY, AT (410)-313-7450 AT LEAST FIVE WORKING DAYS BEFORE OPEN CUTTING OR BORING/JACKING OF ANY COUNTY ROAD FOR LAYING WATER/SEWER MAINS OR HOUSE CONNECTIONS. THE APPROVAL OF THESE DRAWINGS WILL CONSTITUTE COMPLIANCE WITH DPW REQUIREMENTS PER SECTION 18.114(A) OF THE HOWARD COUNTY CODE.
- 13. TOPS OF ALL WATER MAINS SHALL HAVE A MINIMUM OF 3'-6" OF COVER UNLESS OTHERWISE NOTED.
- 14. VALVES ADJACENT TO TEES SHALL BE STRAPPED TO TEES.
- 15. ALL FITTINGS SHALL BE BUTTRESSED OR ANCHORED WITH CONCRETE IN ACCORDANCE WITH STANDARD DETAILS UNLESS OTHERWISE PROVIDED FOR ON THE DRAWINGS.
- 16. FIRE HYDRANTS SHALL BE SET TO THE BURY LINE ELEVATIONS AS INDICATED IN THE STANDARD DETAILS AND IN ACCORDANCE WITH THE INFORMATION PROVIDED ON DWG. C-1 IN THE TABLE, "FIRE HYDRANT STANDPIPE HEIGHT". ALL FIRE HYDRANTS SHALL BE INSTALLED IN ACCORDANCE WITH THE STANDARD DETAILS. THE SOIL AROUND THE FIRE HYDRANT SHALL BE COMPACTED IN ACCORDANCE WITH SECTION 1000 AND 1005 OF THE STANDARD SPECIFICATIONS.
- 17. THE CONTRACTOR SHALL NOT OPERATE ANY WATER MAIN VALVES ON THE EXISTING WATER SYSTEM.
- 18. THE FOLLOWING NOTE IS ADDED TO HOWARD COUNTY STANDARD DETAIL W2.22, BUTTRESSES AND ANCHORAGES FOR VERTICAL BENDS. "WHEN ANCHORING PVC PIPE, THE STRAPPING IN CONTACT WITH THE PIPE SURFACE SHALL BE 1-INCH WIDE BY 1/4-INCH THICK STEEL. THE REMAINING PORTION OF THE STRAP SHALL BE REINFORCING BAR SIZED IN ACCORDANCE WITH THE PERTINENT CHART SHOWN ON THE DETAIL."
- 19. EXCEPT AS INDICATED OTHERWISE ON THESE DRAWINGS, ALL PUBLIC WATER MAINS SHALL BE POLYVINYLCHLORIDE (PVC) PIPE MEETING THE REQUIREMENTS OF AWWA C900 DR18, PRESSURE CLASS 150 FOR 4-INCH THROUGH 12-INCH DIAMETER PIPE; AWWA C905 DR18, PRESSURE CLASS 150 FOR 14-INCH THROUGH 30-INCH DIAMETER PIPE; AND THE HOWARD COUNTY DESIGN MANUAL VOLUME IV-STANDARD SPECIFICATIONS AND DETAILS FOR CONSTRUCTION AND ALL SUBSEQUENT AMENDMENTS THERETO. DEFLECTION COUPLINGS THAT ALLOW A MINIMUM OF 2.5 DEGREES DEFLECTION AT EACH BELL SHALL BE USED FOR THE LIMITS SHOWN ON THE PROFILE.
- 20. FOR PVC PIPE, PROVIDE PIPELINE DETECTION SYSTEM IN ACCORDANCE WITH SECTION 1002.03.04 AND 905.01.05(D) OF THE STANDARD SPECIFICATIONS. PROVIDE CONTINUITY TEST STATIONS ADJACENT TO EACH FIRE HYDRANT. (THIS MEETS THE MAXIMUM INTERVAL OF NO GREATER THAN 400 FEET ALONG THE LENGTH OF THE MAIN.)
- 21. WHEN DUCTILE PIPE WATER MAIN IS CALLED FOR, IT SHALL BE D.I.P. CLASS 54 UNLESS OTHERWISE NOTED.
- 22. FOR PIPE TRENCH DETAIL, SEE HOWARD COUNTY STANDARD DETAIL G-2.12.
- 23. WATER MAINS SHALL BE FILLED WITH WATER AND BROUGHT TO THE TEST GRADIENT ELEVATION 700 FOR 2 HOURS. VARYING 5 PSI. SEE COUNTY STANDARD SPECIFICATION SPECIAL PROVISION D-ZZ. DISINFECTION SHALL BE PER COUNTY STANDARDS.
- 24. THIS PROJECT IS WELL ABOVE THE 100 YEAR FLOODPLAIN.

"PROFESSIONAL CERTIFICATION, I HEREBY CERTIFY THAT THESE DOCUMENTS WERE PREPARED OR

APPROVED BY ME. AND THAT I AM A DULY LICENSED PROFESSIONAL ENGINEER UNDER THE LAWS

DEPARTMENT OF PUBLIC WORKS

HOWARD COUNTY, MARYLAND.

OF THE STATE OF MARYLAND, LICENSE NO. 24478, EXPIRATION DATE: 10/28/13."

- 25. ALL PIPE FITTINGS SHALL BE DUCTILE IRON WITH EPOXY COATING, INSTALLED WITH ONE 17 POUND MAGNESIUM ANODE.
- 26. ALL WATER HOUSE CONNECTIONS SHALL BE 13" WITH A 1" METER FOR OUTSIDE SETTING PER STANDARD DETAIL W-3.28.

CHIEF, BUREAU OF ENGINEERING DATE



WHITMAN, REQUARDT & ASSOCIATES, LLP

801 South Caroline Street, Baltimore, MD 21231

DES: ACM DRN: ACM CHK: JDV DATE: 9/28/11 BY NO. REVISION

ABBREVIATIONS

POUND(S)

MAXIMUM

MARYLAND MINIMUM

MEASUREMENT

NOT APPLICABLE

OUTSIDE DIAMETER

POINT OF INTERSECTION

POUNDS PER SQUARE INCH

POINT OF TANGENCY

POLYVINYLCHLORIDE

REBAR & CAP

RIGHT-OF-WAY

SEWER, SOUTH

SEDIMENT CONTROL

TREE PROTECTION

VERTICAL BEND

STABILIZED CONSTRUCTION ENTRANCE

UNITED STATES DEPARTMENT OF AGRICULTURE

GENERAL NOTES

BLOCK NO.

DATE 600' SCALE MAP NO. 31

SILT FENCE, SQUARE FOOT/FEET

STORMWATER MANAGEMENT

RADIUS

STATION

TANGENT

TYPICAL

VERTICAL WATER, WEST

ANGLE

POINT OF CURVE

PROPERTY LINE

NORTH

LINEAR FOOT/FEET

LIMIT OF DISTURBANCE

MONUMENT (PROPERTY)

NORTH AMERICAN DATUM (HORIZ.)

NORTH AMERICAN VERTICAL DATUM

NATIONAL RESOURCE CONSERVATION SERVICE

NEW **EXISTING** ACRE(S) APPROXIMATE AIR RELEASE VALVE SEWER LINE AMERICAN WATER WORKS ASSOCIATION CENTERLINE TELEPHONE COURT CONTINUITY TEST STATION UTILITY POLE No. FIRE HYDRANT DUCTILE IRON PIPE CLEANOUT DEPARTMENT OF PUBLIC WORKS DRAWING TREE ELECTRIC, EAST EACH EASEMENT LINE ELEVATION PROPERTY LINE **ETCETERA** PROPERTY MONUMENT **EXISTING** FIRE HYDRANT, VALVE AND FIRE HYDRANT CONTINUITY TEST STATION NO. FIGURE FOOT. FEET TRAVERSE PI BENCHMARK GRADED AGGREGATE BASE CONTOUR LINE HORIZONTAL BEND HYDRAULIC GRADIENT HORIZONTAL NOTE: FOR EROSION AND SEDIMENTS CONTROL STANDARD SYMBOLS, SEE DWG. SC-1. INVERT LENGTH

ELECTION DISTRICT 1

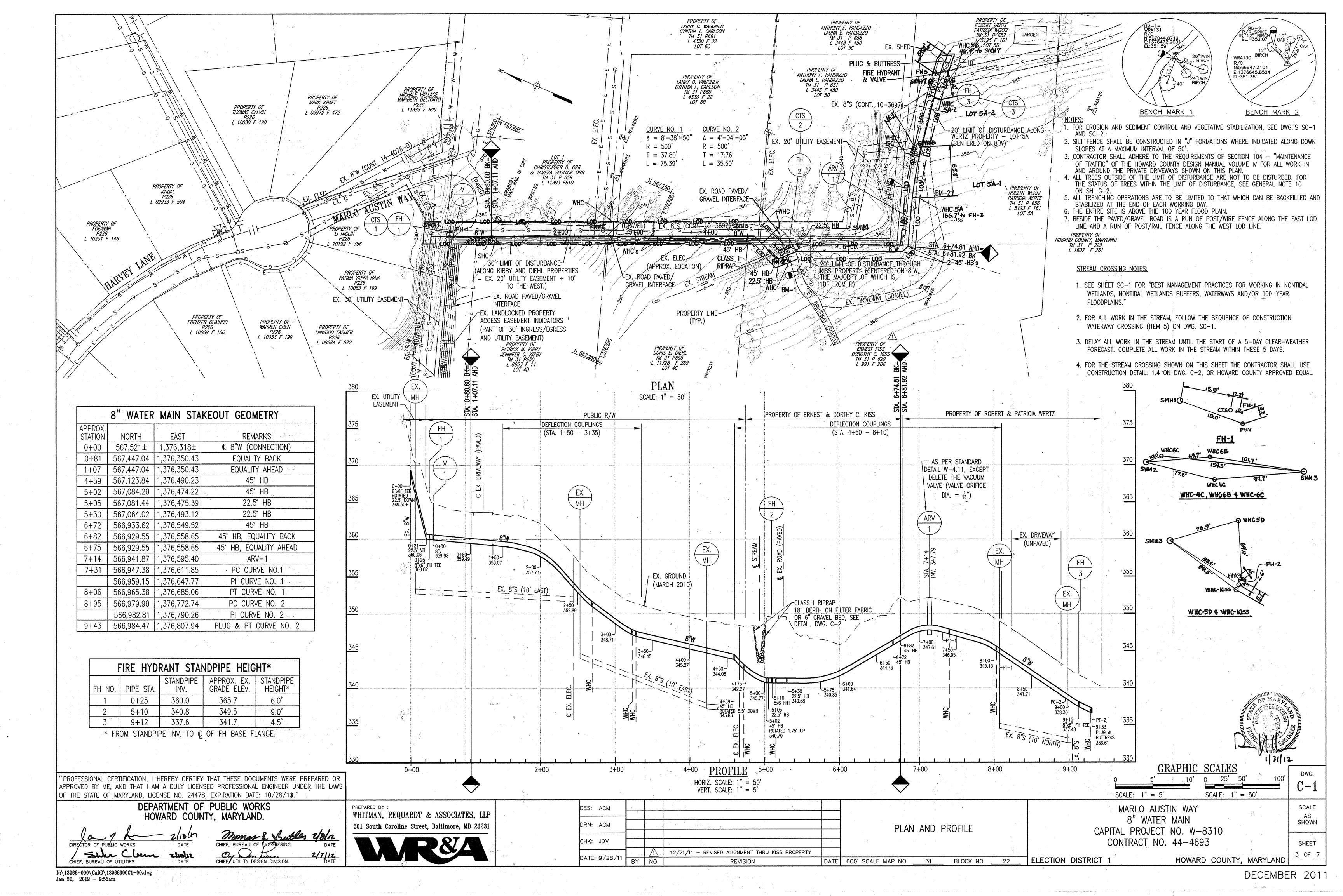
LEGEND

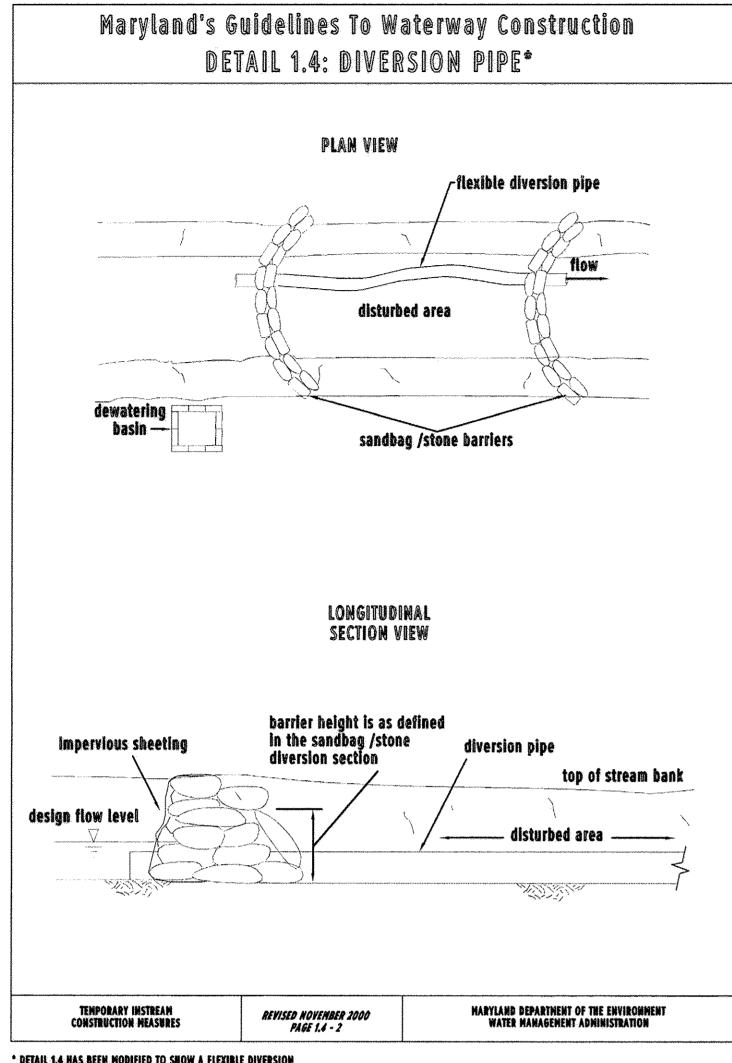
G-2SCALE

MARLO AUSTIN WAY 8" WATER MAIN

CAPITAL PROJECT NO. W-8310 CONTRACT NO. 44-4693 SHEET HOWARD COUNTY, MARYLAND

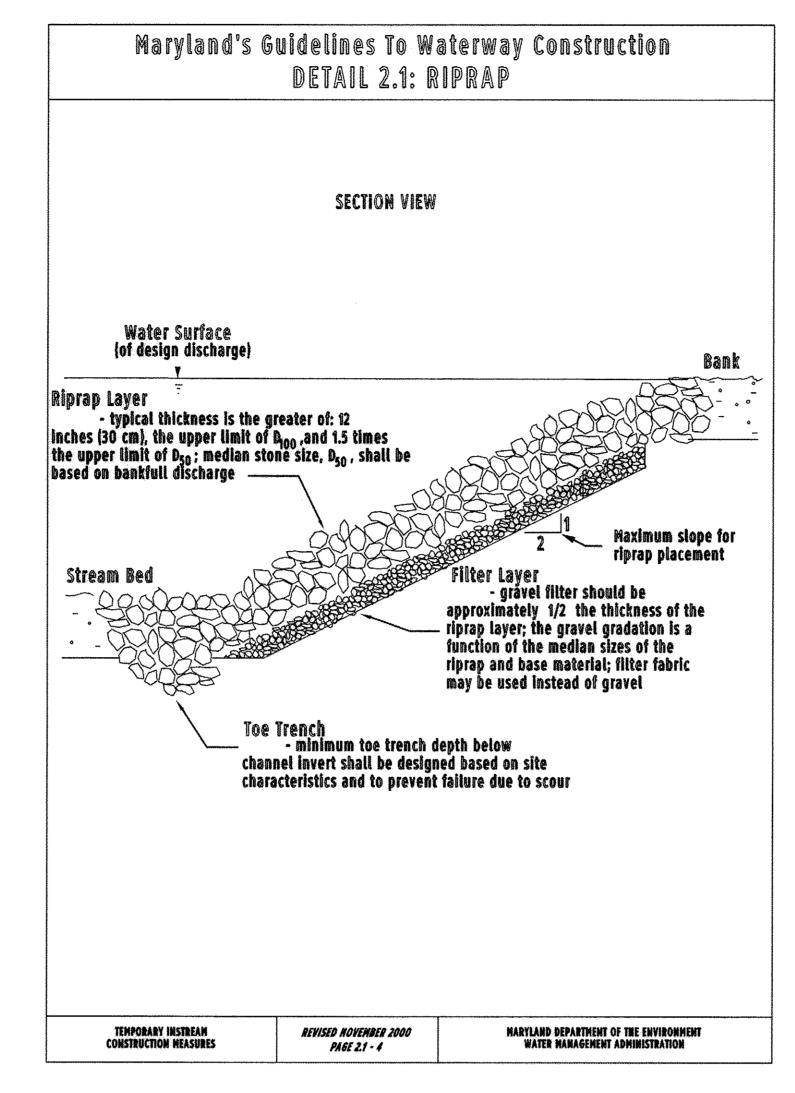
N:\13968-000\CADD\13968000G0-01.dwg Jan 30, 2012 - 11:27am





* DETAIL 1.4 HAS BEEN MODIFIED TO SHOW A FLEXIBLE DIVERSION

- 1. IN-CHANNEL CONSTRUCTION ACTIVITIES SHALL OCCUR ONLY DURING PERIODS OF LOW (AND/OR NO) FLOW.
- 2. FOR MATERIALS SPECIFICATIONS AND INSTALLATION GUIDELINES, SEE THE DESIGN MANUAL FROM WHICH THE ABOVE DETAIL WAS TAKEN, "MARYLAND'S WATERWAY CONSTRUCTION GUIDELINES" (MDE-WMA). THIS INCLUDES SIZING THE DIVERSION PIPE AT 12" DIAMETER (IF SMOOTH INTERIOR).
- 3. FOR ADDITIONAL REQUIREMENTS, SEE THE INSTALLATION GUIDELINES FOR DETAIL 1.5 OF THE ABOVE DOCUMENT, INCLUDING BARRIER HEIGHT WHICH, FOR THIS PROJECT IS TO BE A.) HALF THE BANK HEIGHT PLUS ONE FOOT OR B.) THE BANKFULL HEIGHT, WHICHEVER IS GREATER.



1. SEE SHEET C-1 FOR PERMANENT RIPRAP CLASS AND DEPTH.



"PROFESSIONAL CERTIFICATION, I HEREBY CERTIFY THAT THESE DOCUMENTS WERE PREPARED OR APPROVED BY ME, AND THAT I AM A DULY LICENSED PROFESSIONAL ENGINEER UNDER THE LAWS OF THE STATE OF MARYLAND, LICENSE NO. 24478, EXPIRATION DATE: 10/28/13."

DEPARTMENT OF PUBLIC WORKS HOWARD COUNTY, MARYLAND.

CHIEF, BUREAU OF UTILITIES

CHIEF, UTILITY DESIGN DIVISION

PREPARED BY: WHITMAN, REQUARDT & ASSOCIATES, LL	P
801 South Caroline Street, Baltimore, MD 2123	1
WR84	

DES: ACM						
DRN: ACM					CIVIL DETAILS	
CHK: JDV					CIVIL DETAILS	CAPI C
DATE: 9/28/11	BY	NO.	REVISION	DATE	600' SCALE MAP NO. 31 BLOCK NO. 22	ELECTION DISTRICT 1

MARLO AUSTIN WAY SCALE 8" WATER MAIN

APITAL PROJECT NO. W-8310 CONTRACT NO. 44-4693

SHEET <u>4</u> OF <u>7</u> HOWARD COUNTY, MARYLAND

EROSION AND SEDIMENT CONTROL - GENERAL NOTES

1. HOWARD COUNTY NOTIFICATION

THE CONTRACTOR MUST NOTIFY THE HOWARD COUNTY ENVIRONMENTAL COMPLIANCE SECTION IN WRITING AND/OR BY TELEPHONE (410) 313-1880 AT THE FOLLOWING POINTS:

- PRE-CONSTRUCTION MEETING (MINIMUM 5 DAYS PRIOR TO START OF CONSTRUCTION)

FOLLOWING INSTALLATION OF INITIAL SEDIMENT CONTROL MEASURES
 PRIOR TO REMOVAL OR MODIFICATION OF ANY SEDIMENT CONTROL DEVICE

PRIOR TO REMOVAL OR MODIFICATION OF ANY SEDIMENT CONTROL DEVI
 PRIOR TO REMOVAL OF ALL SEDIMENT CONTROL DEVICES
 PRIOR TO FINAL ACCEPTANCE BY COUNTY.

2. STANDARDS AND SPECIFICATIONS

THIS PLAN IS DESIGNED AND SHALL BE CONSTRUCTED IN ACCORDANCE WITH THE 1994 MARYLAND STANDARDS AND SPECIFICATIONS FOR SOIL EROSION AND SEDIMENT CONTROL AND ALL REVISIONS THEREOF AND ADDITIONS THERETO INCLUDED IN THE CONTRACT DOCUMENTS. THE CONTRACTOR SHALL HAVE A COPY OF THE 1994 "MARYLAND STANDARDS AND SPECIFICATIONS FOR SOIL EROSION AND SEDIMENT CONTROL" ON THE SITE.

3. <u>INGRESS/EGRESS CONTROLS</u>

THE CONTRACTOR SHALL PROTECT ALL POINTS OF CONSTRUCTION INGRESS AND EGRESS TO PREVENT THE DEPOSITION OF MATERIALS ON PUBLIC ROADS. ALL MATERIALS DEPOSITED ON PUBLIC ROADS SHALL BE MECHANICALLY REMOVED IMMEDIATELY. THE FLUSHING OF ROAD SURFACES IS PROHIBITED.

TYPICALLY, ALL INGRESS AND EGRESS POINTS SHALL BE CONTROLLED THROUGH THE USE OF A "STABILIZED CONSTRUCTION ENTRANCE."

4. INSPECTION

THE CONTRACTOR SHALL INSPECT DAILY AND MAINTAIN CONTINUOUSLY IN AN EFFECTIVE OPERATING CONDITION ALL EROSION AND SEDIMENT CONTROL MEASURES.

5. SHUTDOWNS AND OR PENALTIES

TOTAL COMPLIANCE WITH THE APPROVED EROSION AND SEDIMENT CONTROL PLAN IS EXPECTED AT ALL TIMES. IN CASES WHERE THE CONTRACTOR IS FOUND TO BE IN NON-COMPLIANCE THE COUNTY MAY TAKE STEPS TO IMPOSE SELECTED OR TOTAL SHUTDOWNS AND IMPOSE PER DAY PENALTIES FOR NON-COMPLIANCE.

THE COUNTY ENGINEER CAN IMPOSE A TOTAL OR PARTIAL SHUTDOWN IF THE PROJECT MAY ADVERSELY IMPACT THE WATERS OF THE STATE.

6. RECORD KEEPING

THE PROJECT'S APPROVAL LETTER, APPROVED EROSION AND SEDIMENT CONTROL PLANS, APPROVED CHANGE REQUESTS, DAILY LOG BOOKS AND TEST REPORTS WILL BE AVAILABLE AT THE SITE FOR INSPECTION BY DULY AUTHORIZED OFFICIALS OF HOWARD COUNTY AND MDE.

EROSION AND SEDIMENT CONTROL EXCAVATION

SILT REMOVED FROM CONTROL DEVICES SHALL BE PLACED IN AN APPROVED WASTE SITE EITHER ON OR OFF THE PROJECT. MATERIAL STORED ON SITE MAY BE REUSED ONCE IT IS DRIED AND IF IT MEETS COUNTY REQUIREMENTS FOR EMBANKMENT OR ANY UNSPECIFIED NEED.

1994 MARYLAND STANDARDS
AND SPECIFICATIONS FOR SOIL
EROSION AND SEDIMENT CONTROL
STANDARD REFERENCE DETAILS

DETAIL NO. TITLE

PAGE

22

SILT FENCE E-15-3, 3A STABILIZED CONSTRUCTION ENTRANCE F-17-3

OTHER PROTECTION MEASURES

TREE PROTECTION (SEE DWG. SC-3)

9. OFF-SITE UTILITY WORK

SEDIMENT CONTROL FOR UTILITY CONSTRUCTION IN AREAS OUTSIDE OF DESIGNED CONTROLS SHALL FOLLOW THESE ADDITIONAL BEST MANAGEMENT PRACTICES:

- (a) CALL "MISS UTILITY" AT 1-800-257-7777 48 HOURS PRIOR
 TO THE START OF WORK
- (b) EXCAVATED MATERIAL SHALL BE PLACED ON THE HIGH SIDE OF THE TRENCH.
- c) TRENCHING TO BE LIMITED TO THAT DEPTH WHICH CAN BE BACKFILLED AND STABILIZED AT THE END OF EACH WORKING DAY, I.E., TRENCHES SHALL NOT BE LEFT OPEN.

10. SENSITIVE AREAS

NO CONSTRUCTION ACTIVITIES SHALL BE UNDERTAKEN WITHIN SPECIFIED SENSITIVE AREAS OF THE PROJECT WITHOUT PRIOR NOTIFICATION OF THE ENGINEER. ALL WORK IN THESE AREAS SHALL BE MONITORED BY A RESPONSIBLE PARTY DESIGNATED BY THE CONTRACTOR TO ASSURE THAT REASONABLE CARE IS TAKEN IN OR ADJACENT TO THESE AREAS. AREAS CONSIDERED SENSITIVE ARE DEFINED AS: FLOODPLAINS, WETLANDS (TIDAL, NONTIDAL AND ASSOCIATED BUFFERS) CRITICAL AREAS, FORESTED AREAS, ARCHEOLOGICAL SITES, HISTORIC SITES, PARKLAND AND OPEN WATER.

11. SITE INFORMATION

* (NOT FOR BIDDING PURPOSES)

TOTAL AREA OF SITE 0.49 ACRES
AREA DISTURBED 0.05 ACRES
AREA TO
BE PAVED N/A ACRES
TOTAL CUT N/A CU. YDS.
TOTAL FILL N/A CU. YDS.
OFFSITE WASTE/BORROW

AREA LOCATION (IF KNOWN) NOT KNOWN ACRES

12. CHECKLIST FOR REQUIRED INSPECTIONS

** NOTICE **

THIS LIST IS FOR THE SEQUENCE OF CONSTRUCTION ONLY. HOWARD COUNTY ASSUMES NO RESPONSIBILITY FOR IMPROPER INSTALLATION OF ANY ITEM ON THIS CHECKLIST. A PROFESSIONAL ENGINEER OR THEIR DESIGNEE MUST CERTIFY ALL ASPECTS OF CONSTRUCTION AND CONFORMANCE TO DESIGN REQUIREMENTS.

TYPE OF INSPECTION

- PRE-CONSTRUCTION MEETING
- COMPLETION OF SEDIMENT CONTROL MEASURES (IF CONSTRUCTING A BASIN, SEE #6)
- 3. PRIOR TO MODIFICATION OR REMOVAL OF SEDIMENT CONTROL
- 4. INFILTRATION SYSTEMS (NOT APPLICABLE ON THIS CONTRACT)
 A. SITE READINESS PER SEQUENCE OF CONSTRUCTION
 B. INFILTRATION AREA PROTECTED FROM SEDIMENTATION
 - C. DIMENSIONS
 D. FILTERING MATERIAL (TYPE/DEPTH)
 - E. FILL MATERIAL
 - SIZE, PLACEMENT, TYPE OF PIPING (IF APPLICABLE)
 - G. OBSERVANT WELL
 H. COVER/STABILIZATION
- 5. OPEN CHANNEL FLOW ATTENUATION (NOT APPLICABLE ON THIS CONTRACT)
 - A. SITE READINESS PER SEQUENCE OF CONSTRUCTION

 B. CROSS—SECTION CONFORMATION
 - C. MATERIAL (TYPE/SIZE)
- D. STABILIZATION
- 6. RETENTION/DETENTION STRUCTURES, BASINS/PONDS (NOT APPLICABLE ON THIS CONTRACT)

STANDARD SYMBOLS

EARTH DIKE	$\frac{A-2}{B-3}$
TEMPORARY SWALE	$-\frac{A-2}{B-3}$
PERIMETER DIKE/SWALE	_⊨ = PD/Ş-1
STONE CHECK DAM	− CD
STONE OUTLET STRUCTURE	A STATE OF THE STA
SILT FENCE*	
SUPER SILT FENCE	
STRAW BALES	_ <u>SB</u>
STANDARD INLET PROTECTION	SIP
AT GRADE INLET PROTECTION	AGIP
CURB INLET PROTECTION	_ E CIP
MEDIAN INLET PROTECTION	_ COC MIP
GABION INFLOW PROTECTION	GM
RIPRAP INFLOW PROTECTION	RRP
SUMP PIT	_⊠ SP
REMOVABLE PUMPING STATION	_⊠ RPS
PORTABLE SEDIMENT TANK	_⊠ PSTIB
INTERCEPTOR BERM	
TEMPORARY BERM	TB TB
	TB TB
TEMPORARY BERM	TB TB
TEMPORARY BERM PIPE SLOPE DRAIN	TB TB
TEMPORARY BERM PIPE SLOPE DRAIN STABILIZED CONSTRUCTION ENTRANCE*	TB TB
TEMPORARY BERM PIPE SLOPE DRAIN STABILIZED CONSTRUCTION ENTRANCE* SOIL STABILIZATION MATTING	TB TB
TEMPORARY BERM	TB TB TB TB TB TB TB TB
TEMPORARY BERM	TB TB
TEMPORARY BERM	TB TB TB TS SCEN SSCEN SSCEN SSSCEN SSSCEN SSSSCEN SSSSCE
TEMPORARY BERM	TB TB CITE OF THE TENTE OF THE
TEMPORARY BERM	TB TB TB TS SCEN SSCEN SSCEN SSSCEN SSSCEN SSSSCEN SSSSCE
TEMPORARY BERM	TB TB CI-CES SCEN LSON LSON LSON LSON LSON LSON LSON LSON
TEMPORARY BERM	TB TB CLEAN SCEN LSOS LSON
TEMPORARY BERM	TB TB SCE SCE LSOB LSOB LSOB LSOB LSOB LSOB LSOB LSOB
TEMPORARY BERM	TB TB SCEA LSOS LSON LSON LOD 100

BEST MANAGEMENT PRACTICES FOR WORKING IN NONTIDAL WETLANDS, NONTIDAL WETLANDS BUFFERS, WATERWAYS, AND/OR 100-YEAR FLOODPLAINS

- 1. NO EXCESS FILL, CONSTRUCTION MATERIAL, OR DEBRIS IS TO BE STOCKPILED OR STORED IN NONTIDAL WETLANDS, NONTIDAL WETLANDS BUFFERS, WATERWAYS, OR THE 100-YEAR FLOODPLAIN.
- 2. PLACE MATERIALS IN A LOCATION AND MANNER WHICH DOES NOT ADVERSELY IMPACT SURFACE OR SUBSURFACE WATER FLOW INTO OR OUT OF NONTIDAL WETLANDS, NONTIDAL WETLANDS BUFFERS, WATERWAYS, OR THE 100-YEAR FLOODPLAIN.
- 3. DO NOT USE THE EXCAVATED MATERIAL AS BACKFILL IF IT CONTAINS WASTE METAL PRODUCTS, UNSIGHTLY DEBRIS, TOXIC MATERIAL OR ANY OTHER DELETERIOUS SUBSTANCE. IF ADDITIONAL BACKFILL MATERIAL IS REQUIRED, USE CLEAN MATERIAL FREE OF WASTE METAL PRODUCTS, UNSIGHTLY DEBRIS, TOXIC MATERIAL OR ANY OTHER DELETERIOUS SUBSTANCE.
- 4. PLACE HEAVY EQUIPMENT ON MATS OR SUITABLY OPERATE THE EQUIPMENT TO PREVENT DAMAGE TO NONTIDAL WETLANDS, NONTIDAL WETLANDS BUFFERS, WATERWAYS, OR THE 100-YEAR FLOODPLAIN.
- 5. REPAIR AND MAINTAIN ANY SERVICEABLE STRUCTURE OR FILL SO THERE IS NO PERMANENT LOSS OF NONTIDAL WETLANDS, NONTIDAL WETLANDS BUFFERS, OR WATERWAYS OR PERMANENT MODIFICATION OF THE 100-YEAR FLOODPLAIN IN EXCESS OF THAT LOST UNDER THE ORIGINALLY AUTHORIZED STRUCTURE.
- 6. RECTIFY ANY NONTIDAL WETLANDS, NONTIDAL WETLANDS BUFFERS, WATERWAYS, OR 100-YEAR FLOODPLAIN TEMPORARILY IMPACTED BY ANY CONSTRUCTION.
- 7. ALL STABILIZATION IN THE NONTIDAL WETLAND AND NONTIDAL WETLAND BUFFER SHALL CONSIST OF THE FOLLOWING RECOMMENDED SPECIES: ANNUAL RYE GRASS (LOLIUM MULTIFLORUM), MILLET (SETARIA ITALICA), BARLEY (HORDEUM SP.), OATS (UNIOLA SP.) AND/OR RYE (SECALE CEREALE). THESE SPECIES WILL ALLOW FOR THE STABILIZATION OF THE SITE WHILE ALSO ALLOWING FOR THE VOLUNTARY REVEGETATION OF NATURAL WETLAND SPECIES. OTHER NON-PERSISTENT VEGETATION MAY BE ACCEPTABLE, BUT MUST BE APPROVED BY THE NONTIDAL WETLANDS AND WATERWAYS DIVISION. KENTUCKY 31 FESCUE SHALL NOT BE UTILIZED IN THE WETLAND OR BUFFER AREAS. THE AREA SHOULD BE SEEDED AND MULCHED TO REDUCE EROSION AFTER CONSTRUCTION ACTIVITIES HAVE BEEN COMPLETED.
- 8. AFTER INSTALLATION HAS BEEN COMPLETED, MAKE POST CONSTRUCTION GRADES AND ELEVATIONS THE SAME AS THE ORIGINAL GRADES AND ELEVATIONS IN TEMPORARILY IMPACTED AREAS.
- 9. TO PROTECT IMPORTANT AQUATIC SPECIES, IN-STREAM WORK IS PROHIBITED AS DETERMINED BY THE CLASSIFICATION OF THE STREAM AS FOLLOWS:
- CLASS I WATERS IN-STREAM WORK MAY NOT BE CONDUCTED
 DURING THE PERIOD OF MARCH 1 THROUGH JUNE 15, INCLUSIVE, DURING ANY YEAR.
- 10. STORMWATER RUNOFF FROM IMPERVIOUS SURFACES SHALL BE CONTROLLED TO PREVENT THE WASHING OF DEBRIS INTO THE WATERWAY.
- 11. CULVERT(S) SHALL BE CONSTRUCTED AND ANY RIPRAP PLACED SO AS NOT TO OBSTRUCT THE MOVEMENT OF AQUATIC SPECIES, UNLESS THE PURPOSE OF THE ACTIVITY IS TO IMPOUND WATER.

OVERALL PROJECT SEQUENCE OF CONSTRUCTION

- 1. CALL 'MISS UTILITY' AT 1-800-257-7777 48 HOURS BEFORE ANY CONSTRUCTION IS TO BEGIN.
- NOTIFY THE HOWARD COUNTY CONSTRUCTION INSPECTION DIVISIONS AT LEAST 5 DAYS PRIOR TO THE START OF CONSTRUCTION TO ARRANGE A PRE CONSTRUCTION MEETING. NO WORK SHALL BE PERMITTED IN ANY STREAMS BETWEEN MARCH 1 AND JUNE 15.
- 3. PLACE STABILIZED CONSTRUCTION ENTRANCES AT ALL POINTS OF EASEMENT ACCESS FROM EXISTING ROADS.
- 4. INSTALL AND STABILIZE SEDIMENT CONTROL MEASURES, CONSISTING PRIMARILY OF SILT FENCE. SEE PLAN AND PROFILE SHEETS FOR ADDITIONAL SEDIMENT AND EROSION CONTROL MEASURES.
- 5. INSTALL SANDBAG DIVERSIONS, TEMPORARY CULVERT PIPES, OR PUMP-AROUND PRACTICES AND DEWATERING BASINS AT ALL WATERWAY CROSSINGS AS INDICATED. ALL WATERWAY CROSSINGS SHALL BE PERFORMED IN AN EXPEDIENT MANNER. DEWATERING BASINS ON EACH BANK WILL RECEIVE WATER PUMPED FROM THE WATERWAY CROSSING SITE. PORTABLE SEDIMENT TANKS MAY BE USED IN PLACE OF DEWATERING BASINS SO AS TO MINIMIZE DISTURBANCE OF EXISTING TREES AND VEGETATION.
- 6. STOCKPILE TOPSOIL. ALL TOPSOIL FROM NON-TIDAL WETLANDS SHALL BE MAINTAINED SEPARATE FROM UPLAND MATERIALS AND REUSED WITHIN THE LIMITS OF THE ORIGINAL WETLAND AREA AFTER UTILITY INSTALLATION IS COMPLETED.
- 7. EXCAVATE FOR AND INSTALL WATERMAINS AND ASSOCIATED STRUCTURES. EXCAVATION FROM TRENCHING OPERATIONS SHALL BE PLACED ON THE UPHILL SIDE OF THE TRENCH.
- 8. VEGETATIVELY STABILIZE BACKFILLED TRENCH AND STRUCTURE SITES AS WORK PROGRESSES.

ELECTION DISTRICT 1

- 9. NOTIFY HOWARD COUNTY ENVIRONMENTAL COMPLIANCE SECTION (ECS, 410-313-1880) AND OBTAIN APPROVAL TO REMOVE EROSION AND SEDIMENT CONTROL MEASURES
- 10. PERMANENTLY STABILIZE ANY AREAS DISTURBED DURING CLEANUP ACTIVITIES.

"PROFESSIONAL CERTIFICATION, I HEREBY CERTIFY THAT THESE DOCUMENTS WERE PREPARED OR APPROVED BY ME, AND THAT I AM A DULY LICENSED PROFESSIONAL ENGINEER UNDER THE LAWS OF THE STATE OF MARYLAND, LICENSE NO. 24478, EXPIRATION DATE: 10/28/13."

DEPARTMENT OF PUBLIC WORKS HOWARD COUNTY, MARYLAND.

DIRECTOR OF PUBLIC WORKS

CHIEF, BUREAU OF UTILITIES

DATE

CHIEF, UTILITY DESIGN DIVISION

CHIEF, UTILITY DESIGN DIVISION

DATE

WHITMAN, REQUARDT & ASSOCIATES, LLP
801 South Caroline Street, Baltimore, MD 21231

DES: ACM

DRN: ACM

CHK: JDV

DATE: 9/28/11

BY NO. REVISION

EROSION AND SEDIMENT CONTROL GENERAL NOTES

BLOCK NO.

DATE 600' SCALE MAP NO. 31

MARLO AUSTIN WAY

8" WATER MAIN

CAPITAL PROJECT NO. W-8310

CONTRACT NO. 44-4693

NO. W-8310 44-4693 HOWARD COUNTY, MARYLAND

N:\13968-000\CADD\13968000SC1-01.dwg Jan 30, 2012 - 9:57am DWG.

SC-1

SCALE

N/A

SHEET

SECTION II - TEMPORARY SEEDING

VEGETATION - ANNUAL GRASS OR GRAIN USED TO PROVIDE COVER ON DISTURBED AREAS FOR UP TO 12 MONTHS. FOR LONGER DURATION OF VEGETATIVE COVER. PERMANENT SEEDING IS REQUIRED.

A. SEED MIXTURES - TEMPORARY SEEDING

- I. SELECT ONE OR MORE OF THE SPECIES OR MIXTURES LISTED IN NRCS-MD TABLE 1 FOR THE APPROPRIATE PLANT HARDINESS ZONE AND ENTER THEM IN THE TEMPORARY SEEDING SUMMARY BELOW, ALONG WITH APPLICATION RATES, SEEDING DATES AND SEEDING DEPTHS. IF THIS SUMMARY IS NOT PUT ON THE PLANS AND COMPLETED, THEN TABLE 1 MUST BE PUT ON THE PLANS.
- II. FOR SITES HAVING SOIL TESTS PERFORMED. THE RATES SHOWN ON THIS TABLE SHALL BE DELETED AND THE RATES RECOMMENDED BY THE TESTING AGENCY SHALL BE WRITTEN IN. SOIL TESTS ARE NOT REQUIRED FOR TEMPORARY SEEDING.

TEMPORARY SEEDING SUMMARY

	SEED MIXTU FROM	FERTILIZER RATE	LIME RATE			
NO.	SPECIES	APPLICATION RATE (LB/AC)	SEEDING DATES	(10-10-10)	LIME RATE	
	ANNUAL RYEGRASS	50	MAR 1 TO MAY 15 AUG 1 TO OCT 15	A m. 17	600 LB/AC (15 LB/1000 SF)	2 TONS/AC (100 LB/1000 SF)

SECTION III - PERMANENT SEEDING

SEEDING GRASS AND LEGUMES TO ESTABLISH GROUND COVER FOR A MINIMUM PERIOD OF ONE YEAR ON DISTURBED AREAS GENERALLY RECEIVING LOW MAINTENANCE.

A. SEED MIXTURES - PERMANENT SEEDING

- I. SELECT ONE OR MORE OF THE SPECIES OR MIXTURES LISTED IN NRCS-MD TABLE 4 FOR THE APPROPRIATE PLANT HARDINESS ZONE AND ENTER THEM IN THE PERMANENT SEEDING SUMMARY BELOW. ALONG WITH APPLICATION RATES AND SEEDING DATES. SEEDING DEPTHS CAN BE ESTIMATED USING TABLE 4. IF THIS SUMMARY IS NOT PUT ON THE CONSTRUCTION PLANS AND COMPLETED, THEN TABLE 4 MUST BE PUT ON THE PLANS. ADDITIONAL PLANTING SPECIFICATIONS FOR EXCEPTIONAL SITES SUCH AS SHORELINES, STREAM BANKS, OR DUNES OR FOR SPECIAL PURPOSES SUCH AS WILDLIFE OR AESTHETIC TREATMENT MAY BE FOUND IN USDA-SCS TECHNICAL FIELD OFFICE GUIDE, SECTION 342 - CRITICAL AREA PLANTING. FOR SPECIAL LAWN MAINTENANCE AREAS. SEE SECTIONS IV SOD AND V TURF GRASS.
- II. FOR SITES HAVING DISTURBED AREA OVER 5 ACRES, THE RATE SHOWN ON THIS TABLE SHALL BE DELETED AND THE RATES RECOMMENDED BY THE SOIL TESTING AGENCY SHALL BE WRITTEN IN.
- III. FOR AREAS RECEIVING LOW MAINTENANCE, APPLY UREAFORM FERTILIZER (46-0-0) AT 3 A/2 LBS/1000 SQ. FT. (150 LBS/AC). IN ADDITION TO THE ABOVE SOIL AMENDMENTS SHOWN IN THE TABLE BELOW. TO BE PERFORMED AT THE TIME OF SEEDING.

PERMANENT SEEDING SUMMARY

		JRE (HARDINESS NRCS-MD TAE	F	LIME RATE				
NO.	SPECIES	APPLICATION RATE (LB/AC)	SEEDING DATES	SEEDING DEPTHS	N	P205	K20	LIME KAIE
11*	CREEPING RED FESCUE CHEWING FESCUE KENTUCKY BLUEGRASS ROUGH BLUEGRASS	30 30 20 15	MAR 1 TO MAY 31 AUG 1 TO SEPT 30	1/4-1/2"	90 LB/AC (2.0 LB/ 1000 SF)	175 LB/AC (4 LB/ 1000 SF)	175 LB/AC (4 LB/ 1000 SF)	2 TONS/AC (100 LB/ 1000 SF)

^{*} SEED MIX 11 FROM THE NATURAL RESOURCES CONSERVATION SERVICE - MARYLAND, SEE TABLE 4, PAGE 342-21 FOR RECOMMENDED CULTIVARS AND TABLE 5 FOR QUALITY OF SEEDS.

MAINTENANCE FERTILIZATION FOR PERMANENT SEEDINGS

USE SOIL TEST RESULTS OR RATES SHOWN BELOW

SEEDING MIXTURE	TYPE	LB/AC	LB/1000 SF	TIME	MOWING
TALL FESCUE MAKES UP 70% OR MORE OF COVER	10-10-10 0R	500	11.5	YEARLY OR AS NEEDED. FALL	NOT CLOSER THAN 3" IF OCCASIONAL MOWING IS
	30-10-10	400	9.2		DESIRED
CROWNVETCH SERICEA LESPEDEZA BIRDSFOOT TREFOIL	0-20-0	400	9.2	SPRING, THE YEAR FOLLOWING ESTABLISHMENT AND EVERY 4—5 YEARS THEREAFTER	DO NOT MOW CROWNVETCH
FAIRLY UNIFORM STAND OF TALL FESCUE AND SERICEA LESPEDEZA, OR BIRDSFOOT TREFOIL	5-10-10	500	11.5	FALL THE YEAR FOLLOWING ESTABLISHMENT AND EVERY 4—5 YEARS THEREAFTER	NOT REQUIRED, NO CLOSER THAN 4" IN THE FALL AFTER SEED HAS MATURED.
WEEPING LOVEGRASS & SERICEA LESPEDEZA FAIRLY UNIFORM PLANT DISTRIBUTIN.	5-10-10	500	11.5	SPRING, THE YEAR FOLLOWING ESTABLISHMENT AND EVERY 4–5 YEARS THEREAFTER.	NOT REQUIRED, NO CLOSER THAN 4" IN THE FALL AFTER SEED HAS MATURED.
RED & CHEWING FESCUE, KENTUCKY BLUEGRASS, HARD	20-10-10	250	5.8	SEPTEMBER, 30 DAYS LATER, DECEMBER, MAY 20, JUNE 30,	MOW NO CLOSER THAN 2" FOR RED FESCUE AND KENTUCKY
FESCUE MIXTURES		100	2.3	IF NEEDED,	BLUEGRASS, 3" FOR FESCUE.

SECTION IV - SOD: TO PROVIDE QUICK COVER ON DISTURBED AREAS (2:1 GRADE OR FLATTER).

A. GENERAL SPECIFICATIONS

- I. CLASS OF TURF GRASS SOD SHALL BE MARYLAND OR VIRGINIA STATE CERTIFIED OR APPROVED. SOD LABELS SHALL BE MADE AVAILABLE TO THE JOB FOREMAN AND INSPECTOR.
- II. SOD SHALL BE MACHINE CUT AT A UNIFORM SOIL THICKNESS OF 3/4". PLUS OR MINUS 1/4", AT THE TIME OF CUTTING. MEASUREMENT FOR THICKNESS SHALL EXCLUDE TOP GROWTH AND THATCH. INDIVIDUAL PIECES OF SOD SHALL BE CUT TO THE SUPPLIERS WIDTH AND LENGTH. MAXIMUM ALLOWABLE DEVIATION FROM STANDARD WIDTHS AND LENGTHS SHALL BE 5 PERCENT. BROKEN PADS AND TORN OR UNEVEN ENDS WILL NOT BE ACCEPTABLE.
- III. STANDARD SIZE SECTIONS OF SOD SHALL BE STRONG ENOUGH TO SUPPORT THEIR OWN WEIGHT AND RETAIN THEIR SIZE AND SHAPE WHEN SUSPENDED VERTICALLY WITH A FIRM GRASP ON THE UPPER 10 PERCENT OF THE SECTION.
- IV. SOD SHALL NOT BE HARVESTED OR TRANSPLANTED WHEN MOISTURE CONTENT (EXCESSIVELY DRY OR WET) MAY ADVERSELY AFFECT ITS SURVIVAL.
- V. SOD SHALL BE HARVESTED, DELIVERED, AND INSTALLED WITHIN A PERIOD OF 36 HOURS. SOD NOT TRANSPLANTED WITHIN THIS PERIOD SHALL BE APPROVED BY AN AGRONOMIST OR SOIL SCIENTIST PRIOR TO ITS INSTALLATION.

B. SOD INSTALLATION

- I. DURING PERIODS OF EXCESSIVELY HIGH TEMPERATURE OR IN AREAS HAVING DRY SUBSOIL, THE SUBSOIL SHALL BE LIGHTLY IRRIGATED IMMEDIATELY PRIOR TO LAYING THE SOD.
- II. THE FIRST ROW OF SOD SHALL BE LAID IN A STRAIGHT LINE WITH SUBSEQUENT ROWS PLACED PARALLEL TO AND TIGHTLY WEDGED AGAINST EACH OTHER. LATERAL JOINTS SHALL BE STAGGERED TO PROMOTE MORE UNIFORM GROWTH AND STRENGTH. ENSURE THAT SOD IS NOT STRETCHED OR OVERLAPPED AND THAT ALL JOINTS ARE BUTTED TIGHT IN ORDER TO PREVENT VOIDS WHICH WOULD CAUSE AIR DRYING OF THE ROOTS.
- III. WHEREVER POSSIBLE, SOD SHALL BE LAID WITH THE LONG EDGES PARALLEL TO THE CONTOUR AND WITH STAGGERING JOINTS. SOD SHALL BE ROLLED AND TAMPED, PEGGED OR OTHERWISE SECURED TO PREVENT SLIPPAGE ON SLOPES AND TO ENSURE SOLID CONTACT BETWEEN SOD ROOTS AND THE UNDERLYING SOIL SURFACE.
- IV. SOD SHALL BE WATERED IMMEDIATELY FOLLOWING ROLLING OR TAMPING UNTIL THE UNDERSIDE OF THE NEW SOD PAD AND SOIL SURFACE BELOW THE SOD ARE THOROUGHLY WET. THE OPERATIONS OF LAYING, TAMPING AND IRRIGATING FOR ANY PIECE OF SOD SHALL BE COMPLETED WITHIN EIGHT HOURS.

C. SOD MAINTENANCE

- I. IN THE ABSENCE OF ADEQUATE RAINFALL, WATERING SHALL BE PERFORMED DAILY OR AS OFTEN AS NECESSARY DURING THE FIRST WEEK AND IN SUFFICIENT QUANTITIES TO MAINTAIN MOIST SOIL TO A DEPTH OF 4". WATERING SHOULD BE DONE DURING THE HEAT OF THE DAY TO PREVENT WILTING.
- II. AFTER THE FIRST WEEK, SOD WATERING IS REQUIRED AS NECESSARY TO MAINTAIN ADEQUATE MOISTURE CONTENT.
- III. THE FIRST MOWING OF SOD SHOULD NOT BE ATTEMPTED UNTIL THE SOD IS FIRMLY ROOTED. NO MORE THAN 1/3 OF THE GRASS LEAF SHALL BE REMOVED BY THE INITIAL CUTTING OR SUBSEQUENT CUTTINGS. GRASS HEIGHT SHALL BE MAINTAINED BETWEEN 2" AND 3" UNLESS OTHERWISE SPECIFIED.

SECTION V - TURF GRASS ESTABLISHMENT

AREAS WHERE TURF GRASS MAY BE DESIRED INCLUDE LAWNS, PARKS, PLAYGROUNDS, AND COMMERCIAL SITES WHICH WILL RECEIVE A MEDIUM TO HIGH LEVEL OF MAINTENANCE. AREAS TO RECEIVE SEED SHALL BE TILLED BY DISKING OR OTHER APPROVED METHODS TO A DEPTH OF 2 TO 4 INCHES, LEVELED AND RAKED TO PREPARE A PROPER SEEDBED. STONES AND DEBRIS OVER 1 1/2 INCHES IN DIAMETER SHALL BE REMOVED. THE RESULTING SEEDBED SHALL BE IN SUCH CONDITION THAT FUTURE MOWING OF GRASSES WILL POSE NO DIFFICULTY.

NOTE: CHOOSE CERTIFIED MATERIAL. CERTIFIED MATERIAL IS THE BEST GUARANTEE OF CULTIVAR PURITY. THE CERTIFICATION PROGRAM OF THE MARYLAND DEPARTMENT OF AGRICULTURE, TURF AND SEED SECTION, PROVIDES A RELIABLE MEANS OF CONSUMER PROTECTION AND ASSURES A PURE GENETIC LINE.

A. TURF GRASS MIXTURES

- I. KENTUCKY BLUEGRASS FULL SUN MIXTURE FOR USE IN AREAS THAT RECEIVE INTENSIVE MANAGEMENT IRRIGATION REQUIRED IN THE AREAS OF CENTRAL MARYLAND AND THE EASTERN SHORE. RECOMMENDED CERTIFIED KENTUCKY BLUEGRASS CULTIVARS SEEDING RATE: 1.5 TO 2.0 POUNDS/1000 SQUARE FEET. A MINIMUM OF THREE BLUEGRASS CULTIVARS SHOULD BE CHOSEN RANGING FROM A MINIMUM OF 10% TO A MAXIMUM OF 35% OF THE MIXTURE BY WEIGHT.
- II. KENTUCKY BLUEGRASS/PERENNIAL RYE FULL SUN MIXTURE FOR USE IN FULL SUN AREAS WHERE RAPID ESTABLISHMENT IS NECESSARY AND WHEN TURF WILL RECEIVE MEDIUM TO INTENSIVE MANAGEMENT. CERTIFIED PERENNIAL RYE GRASS CULTIVARS/CERTIFIED KENTUCKY BLUEGRASS SEEDING RATE: 2 POUNDS MIXTURE/1000 SQUARE FEET. A MINIMUM OF 3 KENTUCKY BLUEGRASS CULTIVARS MUST BE CHOSEN, WITH EACH CULTIVAR RANGING FROM 10% TO 35% OF THE MIXTURE BY WEIGHT.
- III. TALL FESCUE/KENTUCKY BLUEGRASS FULL SUN MIXTURE FOR USE IN DROUGHT PRONE AREAS AND/OR FOR AREAS TO RECEIVE LOW TO MEDIUM MANAGEMENT IN FULL SUN TO MEDIUM SHADE. RECOMMENDED MIXTURE INCLÚDES; CERTIFIED TALL FESCUE CULTIVARS 95-100%, CERTIFIED KENTUCKY BLUEGRASS CULTIVARS 0-5%. SEEDING RATE: 5 TO 8 LB/1000 SF. ONE OR MORE CULTIVARS MAY BE BLENDED.
- IV. KENTUCKY BLUEGRASS/FINE FESCUE SHADE MIXTURE FOR USE IN AREAS WITH SHADE IN BLUEGRASS LAWNS. FOR ESTABLISHMENT IN HIGH QUALITY, INTENSIVELY MANAGED TURF AREA. MIXTURE INCLUDES; CERTIFIED KENTUCKY BLUEGRASS CULTIVARS 30-40% AND CERTIFIED FINE FESCUE 60-70%. SEEDING RATE: 1 1/2 - 3 LBS/1000 SQUARE FEET. A MINIMUM OF 3 KENTUCKY BLUEGRASS CULTIVARS MUST BE CHOSEN. WITH EACH CULTIVAR RANGING FROM A MINIMUM OF 10% TO A MAXIMUM OF 35% OF THE MIXTURE BY WEIGHT.

NOTE: TURF GRASS VARIETIES SHOULD BE SELECTED FROM THOSE LISTED IN THE MOST CURRENT UNIVERSITY OF MARYLAND PUBLICATION, AGRONOMY MIMEO #77, "TURF GRASS CULTIVAR RECOMMENDATIONS FOR MARYLAND".

B. IDEAL TIMES OF SEEDING

WESTERN MD: MARCH 15 - JUNE 1, AUGUST 1 - OCTOBER 1 (HARDINESS ZONES - 5B, 6A)

CENTRAL MD: MARCH 1 - MAY 15, AUGUST 15 - OCTOBER 15 (HARDINESS ZONE - 6B)

SOUTHERN MD, EASTERN SHORE: MARCH 1 - MAY 15, AUGUST 15 - OCTOBER 15 (HARDINESS ZONES - 7A, 7B)

C. IRRIGATION

IF SOIL MOISTURE IS DEFICIENT, SUPPLY NEW SEEDINGS WITH ADEQUATE WATER FOR PLANT GROWTH (1/2" - 1" EVERY 3 TO 4 DAYS DEPENDING ON SOIL TEXTURE) UNTIL FIRMLY ESTABLISHED. THIS IS ESPECIALLY TRUE WHEN SEEDINGS ARE MADE LATE IN THE PLANTING SEASON, IN ABNORMALLY DRY OR HOT SEASONS, OR ON ADVERSE SITES.

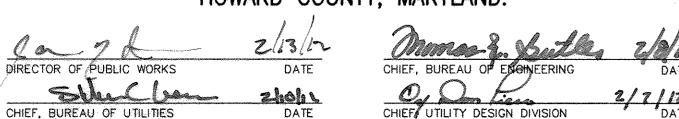
D. REPAIRS AND MAINTENANCE

INSPECT ALL SEEDED AREAS FOR FAILURES AND MAKE NECESSARY REPAIRS, REPLACEMENTS, AND RESEEDINGS WITHIN THE PLANTING SEASON.

- I. ONCE THE VEGETATION IS ESTABLISHED, THE SITE SHALL HAVE 95% GROUND COVER TO BE CONSIDERED ADEQUATELY STABILIZED.
- II. IF THE STAND PROVIDES LESS THAN 40% GROUND COVERAGE, REESTABLISH FOLLOWING ORIGINAL LIME, FERTILIZING SEEDBED PREPARATION AND SEEDING RECOMMENDATIONS.
- III. IF THE STAND PROVIDES BETWEEN 40% AND 94% GROUND COVERAGE, OVER SEEDING AND FERTILIZING USING HALF OF THE RATES ORIGINALLY APPLIED MAY BE NECESSARY.
- IV. MAINTENANCE FERTILIZER RATES FOR PERMANENT SEEDINGS AS SHOWN IN TABLE 24. FOR LAWNS AND OTHER MEDIUM TO HIGH MAINTENANCE TURF GRASS AREAS. REFER TO THE UNIVERSITY OF MARYLAND PUBLICATION "LAWN CARE IN MARYLAND" BULLETIN NO. 171.

PROFESSIONAL CERTIFICATION, I HEREBY CERTIFY THAT THESE DOCUMENTS WERE PREPARED OR APPROVED BY ME, AND THAT I AM A DULY LICENSED PROFESSIONAL ENGINEER UNDER THE LAWS OF THE STATE OF MARYLAND, LICENSE NO. 24478, EXPIRATION DATE: 10/28/13."

DEPARTMENT OF PUBLIC WORKS HOWARD COUNTY, MARYLAND.



CHIEF UTILITY DESIGN DIVISION



DES: ACM			
DRN: ACM			
CHK: JDV			
5.75 0.700 /44			
DATE: 9/28/11	BY	NO.	REVISION

EROSION AND SEDIMENT CONTROL GENERAL NOTES

DATE 600' SCALE MAP NO. ____31___

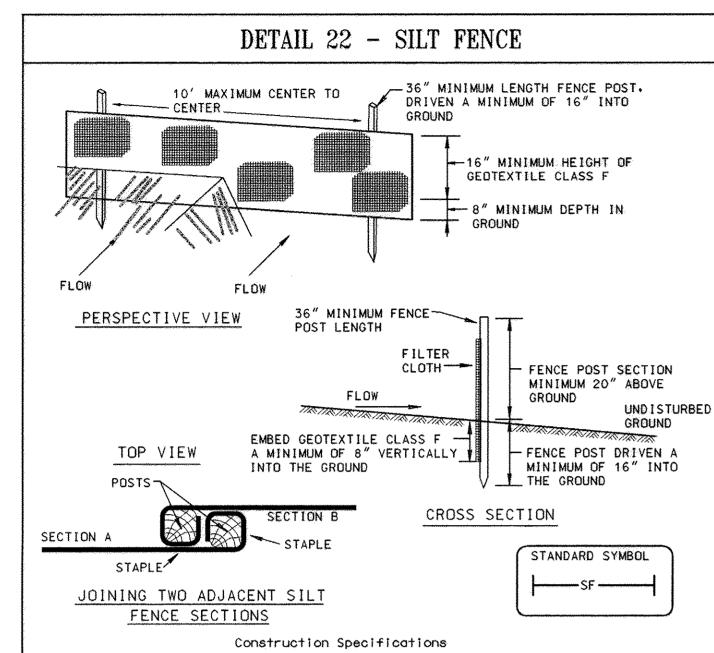
MARLO AUSTIN WAY 8" WATER MAIN CAPITAL PROJECT NO. W-8310 CONTRACT NO. 44-4693

SHEET HOWARD COUNTY, MARYLAND

BLOCK NO. 22 ELECTION DISTRICT 1

N:\13968-000\CADD\13968000SC1-01.dwg Jan 30, 2012 - 9:57am

SCALE



1. Fence posts shall be a minimum of 36" long driven 16" minimum into the ground. Wood posts shall be 1%" x 1%" square (minimum) cut, or 1%" diameter (minimum) round and shall be of sound quality hardwood. Steel posts will be standard T or U section weighting not less than 1.00 pond per linear foot.

2. Geotextile shall be fastened securely to each fence post with wire ties or staples at top and mid-section and shall meet the following requirements for Geotextile Class F:

Tensile Strength 50 lbs/in (min.) Test: MSMT 509
Tensile Modulus 20 lbs/in (min.) Test: MSMT 509
Flow Rate 0.3 gal ft²/ minute (max.) Test: MSMT 322
Filtering Efficiency 75% (min.) Test: MSMT 322

3. Where ends of geotextile fabric come together, they shall be overlapped, folded and stapled to prevent sediment bypass.

4. Silt Fence shall be inspected after each rainfall event and maintained when bulges occur or when sediment accumulation reached 50% of the fabric height.

U.S. DEPARTMENT OF AGRICULTURE	PAGE	MARYLAND DEPARTMENT OF ENVIRONMENT
SOIL CONSERVATION SERVICE	E 15 - 3	WATER MANAGEMENT ADMINISTRATION


SILT FENCE

Silt Fence Design Criteria

Slope Steepness	(Maximum) Slope Length	(Maximum) Silt Fence Length
Flatter than 50:1	unlimited	unlimited
50:1 to 10:1	125 feet	1,000 feet
10:1 to 5:1	100 feet	750 feet
5:1 to 3:1	60 feet	500 feet
3:1 to 2:1	40 feet	250 feet
2:1 and steeper	20 feet	125 feet

Note: In areas of less than 2% slope and sandy soils (USDA general classification system, soil Class A) maximum slope length and silt fence length will be unlimited. In these areas a silt fence may be the only perimeter control required.

(*************************************		
U.S. DEPARTMENT OF AGRICULTURE	PAGE	MARYLAND DEPARTMENT OF ENVIRONMENT
SOIL CONSERVATION SERVICE	E - 15 - 3A	WATER MANAGEMENT ADMINISTRATION



"PROFESSIONAL CERTIFICATION, I HEREBY CERTIFY THAT THESE DOCUMENTS WERE PREPARED OR APPROVED BY ME, AND THAT I AM A DULY LICENSED PROFESSIONAL ENGINEER UNDER THE LAWS OF THE STATE OF MARYLAND, LICENSE NO. 24478, EXPIRATION DATE: 10/28/13."

DEPARTMENT OF PUBLIC WORKS HOWARD COUNTY, MARYLAND.

DIRECTOR OF PUBLIC WORKS

DATE

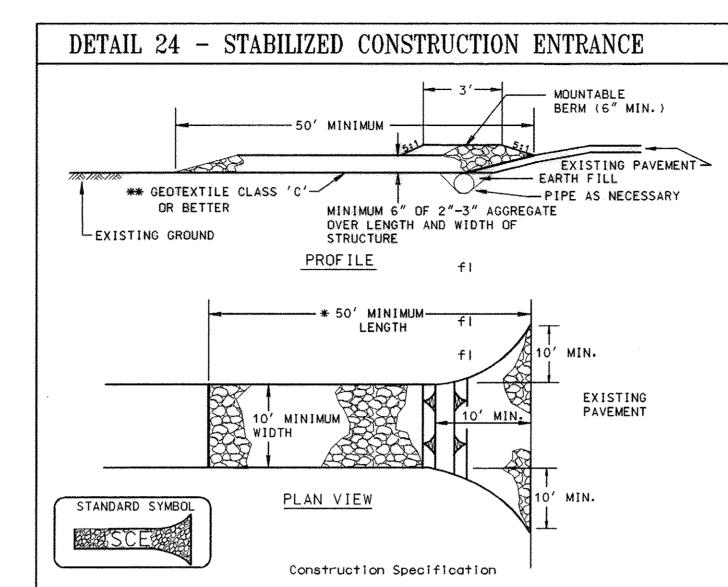
CHIEF, BUREAU OF UTILITIES

DATE

CHIEF, UTILITY DESIGN DIVISION

DATE

2/7/1



1. Length - minimum of 50' (*30' for single residence lot).

2. Width - 10' minimum. should be flared at the existing road to provide a turning radius.

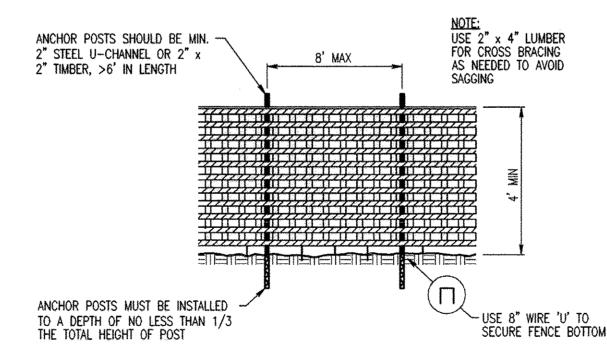
3. Geotextile fabric (filter cloth) shall be placed over the existing ground prior to placing stone. **The plan approval authority may not require single family residences to use geotextile.

4. Stone – crushed aggregate (2" to 3") or reclaimed or recycled concrete equivalent shall be placed at least 6" deep over the length and width of the entrance.

5. Surface Water - all surface water flowing to or diverted toward construction entrances shall be piped through the entrance, maintaining positive drainage. Pipe installed through the stabilized construction entrance shall be protected with a mountable berm with 5:1 slopes and a minimum of 6" of stone over the pipe. Pipe has to be sized according to the drainage. When the SCE is located at a high spot and has no drainage to convey a pipe will not be necessary. Pipe should be sized according to the amount of runoff to be conveyed. A 6" minimum will be required.

6. Location – A stabilized construction entrance shall be located at every point where construction traffic enters or leaves a construction site. Vehicles leaving the site must travel over the entire length of the stabilized construction entrance.

S. DEPARTMENT OF AGRICULTURE	PAGE	MARYLAND DEPARTMENT OF ENVIRONME
SOIL CONSERVATION SERVICE	F - 17 - 3	WATER MANAGEMENT ADMINISTRATION



NOTES:

WHITMAN, REQUARDT & ASSOCIATES, LLI

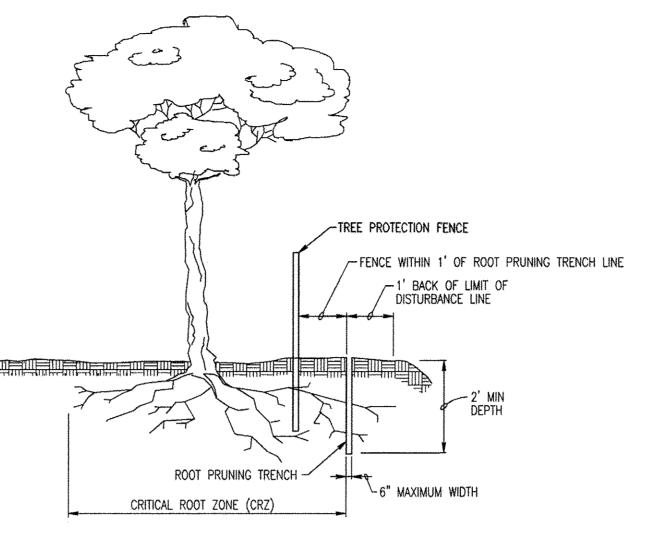
801 South Caroline Street, Baltimore, MD 21231

- 1. BLAZE ORANGE PLASTIC MESH FENCE FOR TREE PROTECTION DEVICE.
- 2. BOUNDARIES OF RETENTION AREA WILL BE ESTABLISHED AS PART OF THE FOREST
- CONSERVATION PLAN REVIEW PROCESS OR AS SHOWN ON THE PLAN(S).
- 3. BOUNDARIES OF RETENTION AREA SHOULD BE STAKED AND FLAGGED PRIOR TO INSTALLING DEVICE.

 4. AVOID DAMAGE TO CRITICAL ROOT ZONE, DO NOT DAMAGE OR SEVER LARGE ROOTS WHEN INSTALLING POSTS.
- 5. PROTECTION SIGNAGE IS TO BE PROVIDED AND PLACED IF REQUIRED BY THE COUNTY.
- 6. DEVICE SHOULD BE MAINTAINED THROUGHOUT CONSTRUCTION.

PLASTIC MESH TREE PROTECTION FENCE

NO SCALE



THE CRITICAL ROOT ZONE (CRZ):

FOR TREES ALONG THE EDGES OF STANDS, THE CRZ RADIUS = 1 FOOT FOR EVERY 1 INCH OF TREE DIAMETER.

FOR RETENTION AREAS LESS THEN 10,000 SF AND ISOLATED SPECIMEN TREES, THE CRZ RADIUS = 1.5 FEET FOR EVERY 1 INCH OF TREE DIAMETER.

NOTES:

- RETENTION AREAS TO BE ESTABLISHED AS PART OF THE FOREST CONSERVATION PLAN REVIEW PROCESS OR
 AS SHOWN ON THE PLAN(S).
- 2. BOUNDARIES OF RETENTION AREAS TO BE STAKED AND FLAGGED PRIOR TO ROOT PRUNING TRENCHING.
- 3. EXACT LOCATION OF TRENCH SHALL BE IDENTIFIED.
- 4. ROOTS SHOULD BE CLEANLY CUT USING VIBRATORY KNIFE OR OTHER ACCEPTABLE EQUIPMENT.
 5. TRENCH SHOULD BE IMMEDIATELY BACKFILLED WITH SOIL REMOVED OR OTHER HIGH ORGANIC SOIL.

DETAIL - ROOT PRUNING NO SCALE

TREE CONSERVATION NOTES

PRE-CONSTRUCTION ACTIVITIES

PRIOR TO THE START OF ANY CONSTRUCTION:

- A. THE CONTRACTOR SHALL LOCATE THE LIMITS OF DISTURBANCE (LOD) IN THE FIELD PRIOR TO ANY CONSTRUCTION ACTIVITIES, THEN INSTALL ALONG THE LOD BLAZE GRANGE FENCING. LOD SHALL BE PLACED OUTSIDE OF CRITICAL ROOT ZONES OF TREES TO BE PRESERVED WHEREVER POSSIBLE.
- B. BLAZE ORANGE FENCING:
- BLAZE ORANGE FENCING SHALL BE PLACED ON ALL LIMITS OF DISTURBANCE, EXCEPT WHERE INGRESS/EGRESS IS REQUIRED.
- 2, ALL FENCING SHALL BE INSTALLED PRIOR TO CONSTRUCTION ACTIVITIES.
 3. FENCING SHALL BE FIRMLY ANCHORED AT SPACING NO GREATER THAN EIGHT FEET AND
- CONSTRUCTED IN A MANNER WHICH PRECLUDES SAGGING.

 4. ALL FENCING SHALL BE MAINTAINED IN A GOOD CONDITION AND PROMPTLY REPAIRED OR RESTORED AS THE SITUATION WARRANTS, FOR THE PROTECTION OF THE ADJACENT TREES / WOOD! ANDS
- C. SIMULTANEOUS WITH CLEARING, THE FOLLOWING STEPS SHOULD BE UNDERTAKEN TO REDUCE STRESS TO EXISTING TREES:
 - FERTILIZE TREES WITHIN 20 FEET OF THE CONSTRUCTION AREA AT THE RATE OF 3
 POUNDS OF NITROGEN PER 1000 SQUARE FEET OF ROOT ZONE DISTURBED. APPLY
 - FERTILIZER TO ENTIRE CRITICAL ROOT ZONE OUT TO THE BLAZE ORANGE FENCING.

 2. FERTILIZER SHOULD BE AT LEAST 50 PERCENT SLOW RELEASE NITROGEN AND CONTAIN
- OTHER ESSENTIAL ELEMENTS AND MICRO-NUTRIENTS.

 3. WATER CRITICAL ROOT ZONE IMMEDIATELY AFTER APPLYING FERTILIZER TO SATURATE
- THE TOP 6 INCHES OF SOIL.

 4. A MULCH, 1 TO 4 INCHES DEEP COMPRISED OF WOOD CHIPS OR SHREDDED BARK OR LEAVES, SHALL BE APPLIED IN THE CRITICAL ROOT ZONE ADJACENT TO THE BLAZE

CONSTRUCTION PHASE

- A. EXCAVATED AND BACK FILL MATERIAL SHALL NOT BE PLACED OR SIDE CAST WITHIN THE
- CRITICAL ROOT ZONES OF TREES TO BE PROTECTED.

 B. CONSTRUCTION EQUIPMENT SHALL NOT BE DRIVEN INTO OR THROUGH PROTECTED
- TREES, NOR SHALL SWING CRANES OR BACKHOES BE ALLOWED IN THEIR CANOPIES.

 C. THERE SHALL BE NO STACKING OR STORING OF SUPPLIES WITHIN THE CRITICAL ROOT
- ZONES OF TREES TO BE PROTECTED.
- D. TREES TO BE REMOVED SHALL BE TAKEN OUT WITHOUT DAMAGING PROTECTED TREES.
 E. ALL GRADING SHALL TAKE PLACE OUTSIDE OF THE CRITICAL ROOT ZONE OF THE TREES
- TO BE PROTECTED.

 F. ALL EQUIPMENT SHALL BE KEPT INSIDE THE BLAZE ORANGE FENCING AND WITHIN THE
- LIMITS OF DISTURBANCE.
 G. IN THE EVENT OF DROUGHT, THE PROTECTED TREES SHALL BE MONITORED FOR SIGNS OF STRESS AND WATERED AS NEEDED.

POST-CONSTRUCTION ACTIVITIES

A. THE CONTRACTOR SHALL RETAIN A CERTIFIED TREE EXPERT, LANDSCAPE ARCHITECT, FORESTER OR ARBORIST TO DEVELOP A TREE REPAIR PLAN. THE TREE REPAIR PLAN MUST BE APPROVED BY THE COUNTY.

DETAIL - TREE PROTECTION

MARLO AUSTIN WAY SCALE DES: ACM 8" WATER MAIN AS SHOWN EROSION AND SEDIMENT CONTROL DRN: ACM CAPITAL PROJECT NO. W-8310 **DETAILS** CONTRACT NO. 44-4693 CHK: JDV SHEET DATE: 9/28/11 ELECTION DISTRICT 1 HOWARD COUNTY, MARYLAND BY NO. REVISION DATE 600' SCALE MAP NO. 31 BLOCK NO.

FILENAME: N\13968-000\CADD\13968000SCI-