

OWNER/DEVELOPER: WALTER DAVIS JR & WIFE 3959 OLD COLUMBIA ROAD ELLICOTT CITY, MARYLAND 21043 443-340-2890

DEPARTMENT OF PUBLIC WORKS HOWARD COUNTY, MARYLAND

A l'ear

UTILITIE P:\2445 Watter Davis Property\dwg\6000.dwg, 7/20/2012 9:35:16 AM

BIIN2 DATE

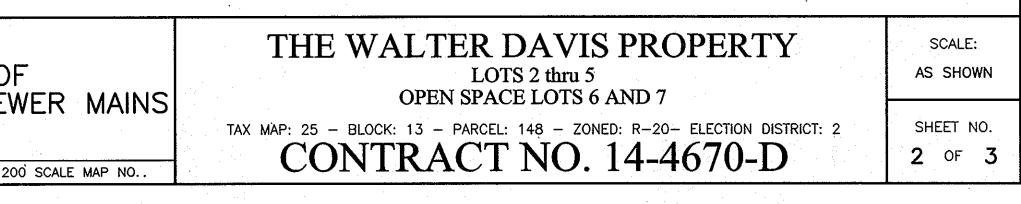
DEPARTMENT OF PLANNING AND ZONING HOWARD COUNTY, MARYLAND

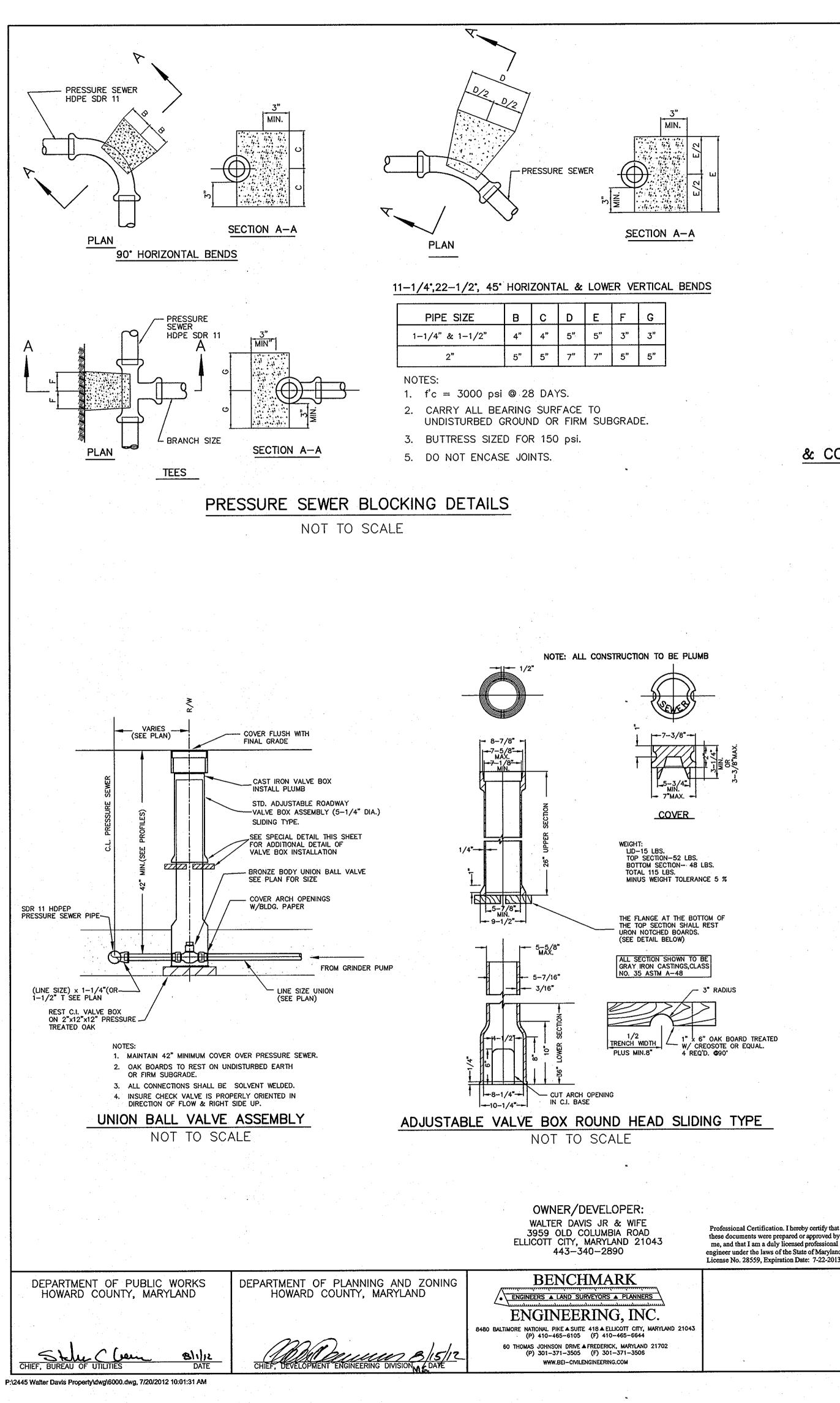
CHIEF, DEVELOPMENT

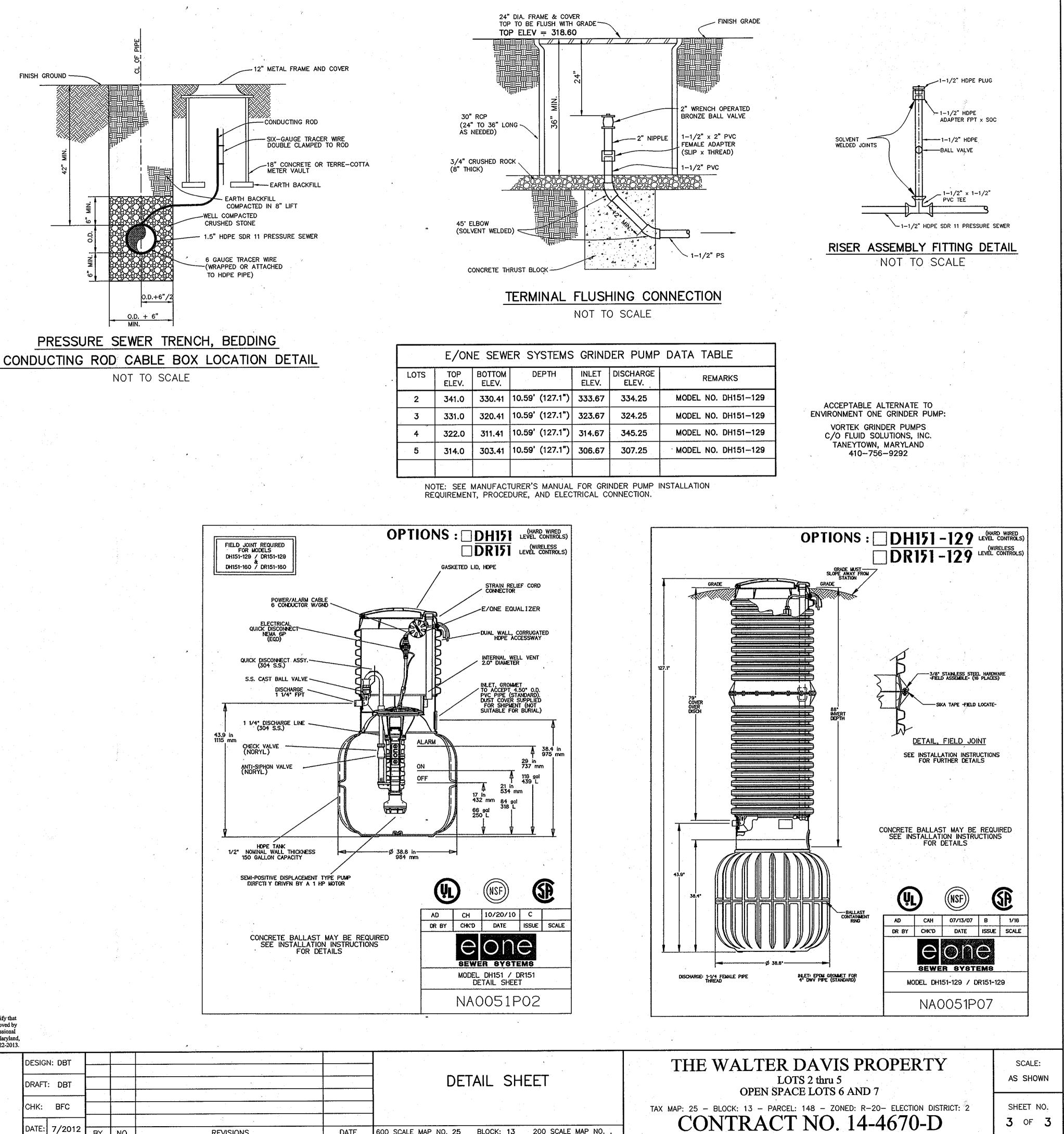
NGINEERING DIVISION, A PDATE

BENCHMARK ENGINEERING, INC. 8480 BALTIMORE NATIONAL PIKE & SUITE 418 & ELLICOTT CITY, MARYLAND 21043 (P) 410-465-6105 (F) 410-465-6644 60 THOMAS JOHNSON DRIVE & FREDERICK, MARYLAND 21702 (P) 301-371-3505 (F) 301-371-3506 WWW.BEI--CMLENGINEERING.COM

## Professional Certification. I hereby certify that these documents were prepared or approved by me, and that I am a duly licensed professional engineer under the laws of the State of Maryland, License No. 28559, Expiration Date: 7-22-2013. DESIGN: DBT E OF MARY PROFILES OF PUBLIC WATER & SEWER MAINS DRAFT: DBT CHK: BFC TALE COLOR DATE: 7/2012 BY NO. REVISIONS DATE 600 SCALE MAP NO. 25 BLOCK: 13 200 SCALE MAP NO..

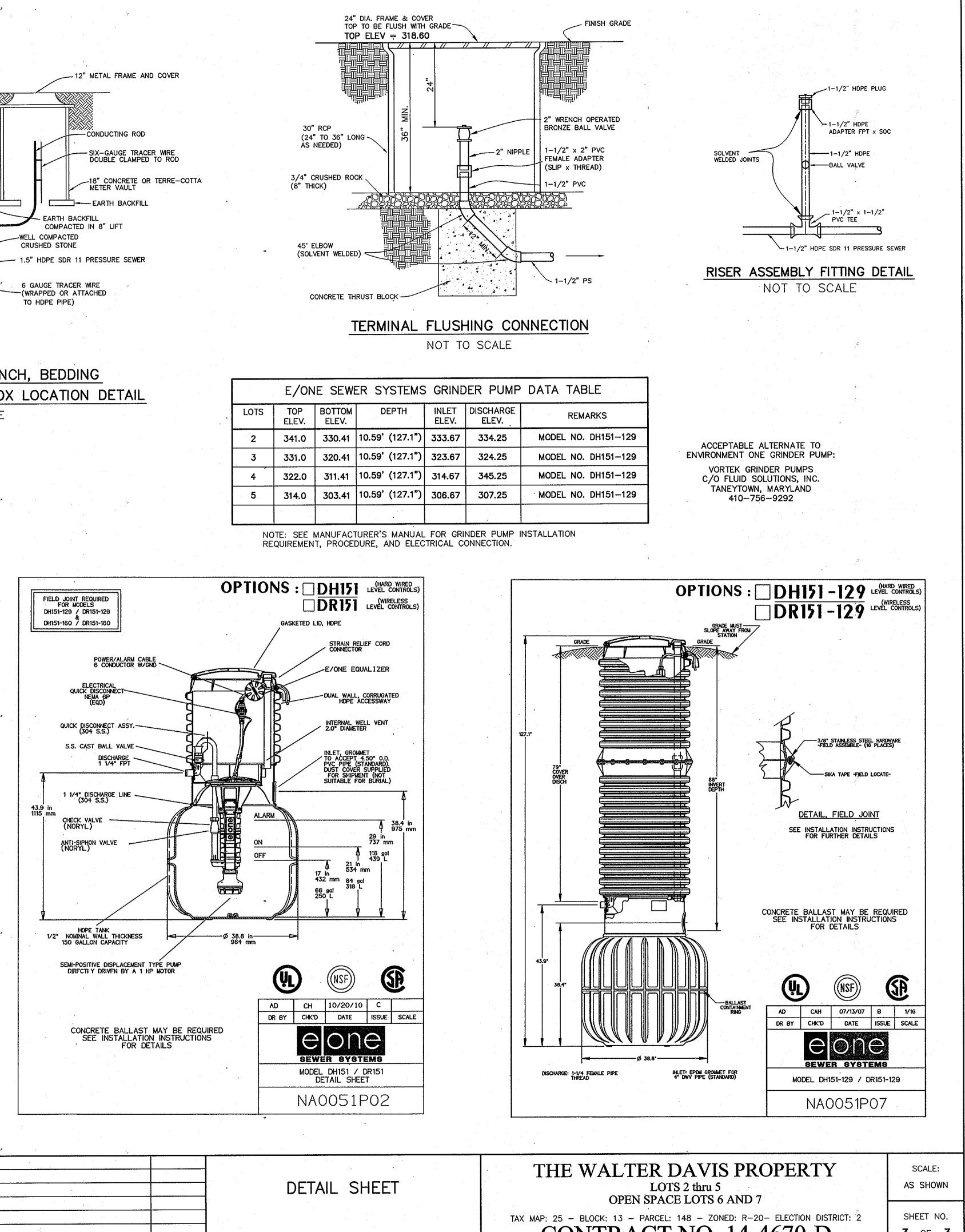






## & CONDUCTING ROD CABLE BOX LOCATION DETAIL

	E/ONE SEWER SY								
•	LOTS	TOP ELEV.	BOTTOM ELEV.	DE					
	2	341.0	330.41	10.59'					
	3	331.0	320.41	10.59'					
	4	322.0	311.41	10.59'					
	5	314.0	303.41	10.59'					



these documents were prepared or approved by me, and that I am a duly licensed professional engineer under the laws of the State of Maryland, License No. 28559, Expiration Date: 7-22-2013.					بر		· · · · ·	· .			-	
	DESIGN	: DBT				·····	· · ·		-			
	DRAFT:	DRAFT: DBT							4	DETAIL	SHEEL	
					· .							
	снк:	BFC										
							<u> </u>					
•	DATE:	7/2012	BY	NO.		REVISION	IS	DATE	600 SCALE MAP	NO. 25 BLOCK	(: 13 200 SCALE MA	AP NO.