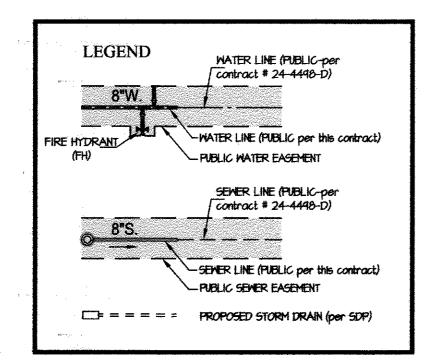
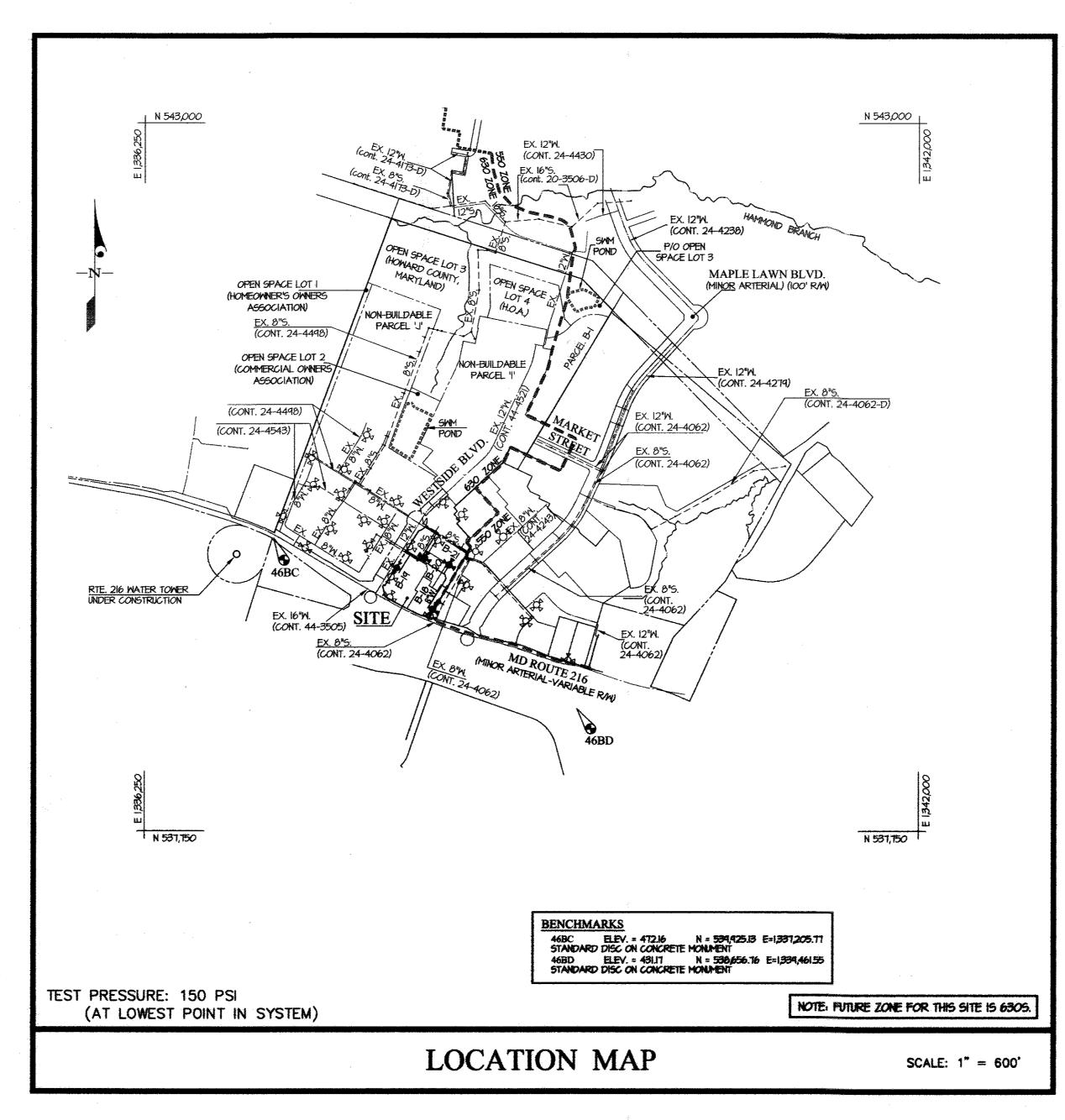
	\mathbf{Q}^{\dagger}	UANTITIES		
ITEMS	QUANTITIES ESTIMATED	AS-BUILT		
		QUANTITIES	TYPE	MANUFACTURER/ SUPPLIER
4' SEWER MANHOLE	I EA.	I EA.	PRE-CAST	ATLANTIC CONCRETE PRODUC
8" SEWER MAIN	38 LF.	38 L.F.	SDR 35	NORTH AMERICAN/HD SUPPL

7 B 1.14 1.2 A 11.1	the te	976.6	CLASS TH	(000000) / (00000)
6" WATER MAIN	119 LF.	940 L.F.	CLASS 54 CLASS 54	GREFFIN/HO SUPPLY
8" WATER MAIN	998 L.F.	1706.1.	CL 499 34	GRIFFIN/HO SUPPLY
8" I/8 HB	2 EA.	2 EA.	MJ	STEMA / HD SUPPLY
8"x6" TEE	I EA.	I EA.	MJ	SIGMA/HD SUPPLY
8"x8" TEE	3 EA.	3 EA.	WZ	SIGMA / HO SUPPLY
8"x6" FHT	4 EA.	4 EA.	MJ	SIGMA / HD SUPPLY
FIRE HYDRANT	4 EA.	4 EA.	6502	KENNEDY (HO SUPPLY
		100 to 10		
-				,
			-	
NAME OF UTILITY C	ONTRACTOR: G	RAY & SON		
			SURVEY AND DRAFTING DIV	



SHEET INDEX I - TITLE SHEET

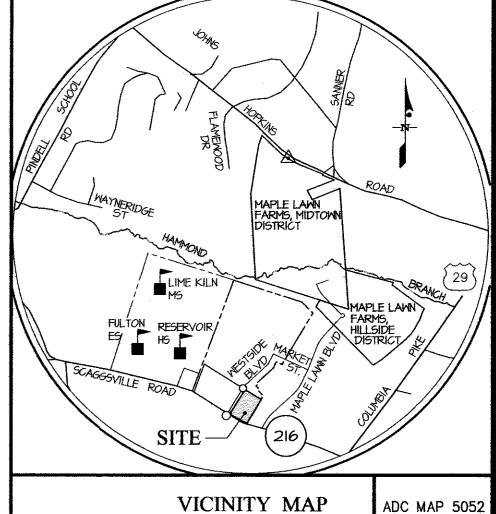
2 - WATER & SEWER MAIN EXTENSION PLAN and PROFILES



CONTRACT No. 24-4664-D MAPLE LAWN FARMS WESTSIDE DISTRICT - AREA 1 PARCELS B-18 thru B-21

HOWARD COUNTY, MARYLAND DEPARTMENT OF PUBLIC WORKS

TYPE OF BUILDING 4 COMMERCIAL BUILDINGS I PER BUILDING NUMBER OF S.H.C.'s I PER BUILDING NUMBER OF W.H.C.'s AREA OF COMMERCIAL LOT/PARCEL _5.4± AC. SEWER SHED PUMPING STATION



SCALE: 1" = 2000

GRID 7

GENERAL NOTES

- 1. APPROXIMATE LOCATIONS OF EXISTING MAINS ARE SHOWN. THE CONTRACTOR SHALL TAKE ALL NECESSARY PRECAUTIONS TO PROTECT EXISTING MAINS AND SERVICES AND MAINTAIN UNINTERRUPTED SERVICE, ANY DAMAGE INCURRED SHALL BE REPAIRED IMMEDIATELY TO THE SATISFACTION OF THE ENGINEER AT THE CONTRACTOR'S EXPENSE.
- 2. TOPOGRAPHY INDICATED WAS TAKEN FROM TOPOGRAPHIC SURVEY DONE BY G.L.W. IN DEC./2009.
- 3. HORIZONTAL AND VERTICAL SURVEY CONTROLS: THE COORDINATES SHOWN ON THE DRAWINGS ARE BASED ON MARYLAND STATE REFERENCE SYSTEM NAD '83/91 AS PROJECTED BY HOWARD COUNTY GEODETIC CONTROL STATIONS No. 46BC AND No. 46BD.
- 4. ALL VERTICAL CONTROLS ARE BASED ON NAVD '88. VERTICAL CONTROLS PROVIDED ON DRAWINGS ARE STANDARD DISCS ON CONCRETE MONUMENTS.
- 5. ALL PIPE ELEVATIONS SHOWN ARE INVERT ELEVATIONS UNLESS OTHERWISE NOTED ON THE PLANS.
- 6. CLEAR ALL UTILITIES BY A MINIMUM OF 12 INCHES. CLEAR ALL POLES BY 5'-O" MINIMUM OR TUNNEL AS REQUIRED UNLESS OTHERWISE NOTED. THE OWNER HAS CONTACTED THE UTILITY COMPANIES AND HAS MADE ARRANGEMENTS FOR BRACING OF POLES AS SHOWN ON THE DRAWINGS. IN THE EVENT THE CONTRACTOR'S WORK REQUIRES BRACING OF ADDITIONAL POLES, ANY COST INCURRED BY THE OWNER FOR THE BRACING OF ADDITIONAL POLES OR DAMAGES SHALL BE DEDUCTED FROM MONIES OWED THE CONTRACTOR. THE CONTRACTOR SHALL COORDINATE WITH THE UTILITY COMPANIES TO SCHEDULE THE BRACING OF THE POLES.
- FOR DETAILS NOT SHOWN ON THE DRAWING, AND FOR MATERIALS AND CONSTRUCTION METHODS, USE HOWARD COUNTY DESIGN MANUAL, YOLUME IV, STANDARD SPECIFICATIONS AND DETAILS FOR CONSTRUCTION (LATEST EDITION). THE CONTRACTOR SHALL HAVE A COPY OF VOLUME IV ON THE JOB.
- 8. WHERE TEST PITS HAVE BEEN MADE ON EXISTING UTILITIES, THEY ARE NOTED BY THE SYMBOL � AT THE LOCATIONS OF THE TEST PITS. A NOTE OR NOTES CONTAINING THE RESULTS OF THE TEST PIT OR PITS IS INCLUDED ON THE DRAWINGS. EXISTING UTILITIES IN THE VICINITY OF THE PROPOSED WORK FOR WHICH TEST PITS HAVE NOT BEEN DUG SHALL BE LOCATED BY THE CONTRACTOR TWO WEEKS IN ADVANCE OF CONSTRUCTION OPERATIONS AT HIS OWN EXPENSE.
- 9. THE CONTRACTOR SHALL NOTIFY THE FOLLOWING UTILITY COMPANIES OR AGENCIES AT LEAST FIVE WORKING DAYS BEFORE STARTING WORK ON THESE PLANS:

1-800-252-1133 BGE (CONTRACTOR SERVICES) 410-850-4620 BGE (INDER GROUND DAMAGE CONTROL) 410-685-1400 410-313-4900 BUREAU OF UTILITIES 410-795-1390 COLONIAL PIPELINE CO. 1-800-257-7777 MISS UTILITY STATE HIGHWAY ADMINISTRATION 410-531-5533 1-800-743-0033 / 410-224-9210

- IO. TREES AND SHRUBS ARE TO BE PROTECTED FROM DAMAGE TO THE MAXIMUM EXTENT. TREES AND SHRUBS LOCATED WITHIN THE CONSTRUCTION AREA STRIP ARE NOT TO BE REMOVED OR DAMAGED BY THE CONTRACTOR.
- II. THE CONTRACTOR SHALL REMOVE TREES, STUMPS AND ROOTS ALONG THE LINE OF EXCAVATION. PAYMENT FOR SUCH REMOVAL SHALL BE INCLUDED IN THE UNIT PRICE BID FOR CONSTRUCTION OF THE MAIN.
- 12. THE CONTRACTOR SHALL NOTIFY THE BUREAU OF HIGHWAYS, HOWARD COUNTY, AT (410)-313-7450 AT LEAST FIVE WORKING DAYS BEFORE OPEN CUTTING OR BORING/JACKING OF ANY COUNTY ROAD FOR LAYING WATER/SEMER MAINS OR HOUSE CONNECTIONS. THE APPROVAL OF THESE DRAMINGS WILL CONSTITUTE COMPLIANCE WITH DPW REQUIREMENTS PER SECTION 18.114(a) OF THE HOWARD COUNTY CODE.

PART II - WATER

- 1. ALL MAINS SHALL BE D.I.P. CLASS 54 UNLESS OTHERWISE NOTED.
- 2. TOPS OF ALL WATER MAINS SHALL HAVE A MINIMUM OF 3'-6" OF COVER UNLESS OTHERWISE NOTED.
- 3. VALVES ADJACENT TO TEES SHALL BE STRAPPED TO TEES.
- 4. ALL FITTINGS SHALL BE BUTTRESSED OR ANCHORED WITH CONCRETE IN ACCORDANCE WITH STANDARD DETAILS UNLESS OTHERWISE PROVIDED FOR ON THE DRAWINGS.
- 5. FIRE HYDRANTS SHALL BE SET TO THE BURY LINE ELEVATIONS SHOWN ON THE DRAWINGS. ALL FIRE HYDRANTS SHALL BE RESTRAINED AND BUTTRESSED OR ANCHORED WITH CONCRETE IN ACCORDANCE WITH THE STANDARD DETAILS. THE SOIL AROUND THE FIRE HYDRANT SHALL BE COMPACTED IN ACCORDANCE WITH SECTION 1000 AND 1005 OF THE STANDARD SPECIFICATIONS
- 6. THE CONTRACTOR SHALL NOT OPERATE ANY WATER MAIN VALVES ON THE EXISTING WATER SYSTEM. ALL WATER HOUSE CONNECTIONS SHALL BE FOR INSIDE METER SETTING UNLESS OTHERWISE NOTED ON PLANS OR IN SPECIFICATIONS.

- I. ALL SEMER MAINS SHALL BE D.I.P. OR P.Y.C. UNLESS OTHERWISE NOTED.
- 2. ALL MANHOLES SHALL BE 4'-O" INSIDE DIAMETER UNLESS OTHERWISE NOTED.
- 3. FORCE MAINS SHALL BE D.I.P. ONLY.
- 4. MANHOLES SHOWN WITH THE 12" AND 16" WALLS ARE FOR BRICK MANHOLES ONLY.
- 5. MANHOLES DESIGNATED W.T. IN PLAN AND PROFILE SHALL HAVE WATERTIGHT FRAME AND COVER, STANDARD DETAIL 65.52. WHERE WATERTIGHT MANHOLE FRAMES AND COVERS ARE USED, SET TOP OF FRAME 1'-6" ABOVE FINISHED GRADE UNLESS OTHERWISE NOTED
- ON THE DRAWINGS. 6. HOUSE(S) WITH THE SYMBOL "C.N.S." INDICATES THE CELLAR CANNOT BE SERVED.

PROPERTY OWNER: G & R / Wessel, LLC c/o Greenebaum & Rose Assoc., Inc. 1829 Reisterstown Rd., Suite 300, Baltimore, MD 21208 attn.: Mark Bennett, VP 410-484-8400

DEPARTMENT OF PUBLIC WORKS HOWARD COUNTY, MARYLAND

SEDIMENT CONTROL MEASURES WILL BE IMPLEMENTED IN ACCORDANCE WITH SECTION 219 OF THE SPECIFICATIONS

& WITH SITE DRAWINGS SDP-10-067; DRAWINGS FOR

REVIEWED FOR HOWARD SOLL CONSERVATION

U.S.D.A. NATURAL RESOURCES

CONSERVATION SERVICE

THIS DEVELOPMENT PLAN IS APPROVED FOR SOIL

SEDIMENT & EROSION CONTROL.

REQUIREMENT

DISTRICT AND MEETS TEAH CAL

PLANNING AND ZONING HOWARD COUNTY, MARYLAND

DEPARTMENT OF

GLW GUTSCHICK LITTLE & WEBER, P.A. CIVIL ENGINEERS, LAND SURVEYORS, LAND PLANNERS, LANDSCAPE ARCHITECTS 3909 NATIONAL DRIVE - SUITE 250 - BURTONSVILLE OFFICE PARK BURTONSVILLE, MARYLAND 20866 TEL: 301-421-4024 BALT: 410-880-1820 DC/VA: 301-989-2524 FAX: 301-421-4186

PROFESSIONAL CERTIFICATION HEREBY CERTIFY THAT THESE PLANS 2010 WERE PREPARED OR APPROVED BY ME, AND THAT I AM A DULY LICENSED PROFESSIONAL ENGINEER UNDER THE LAWS OF THE STATE OF MARYLAND,

I A AS-BUILT REVISION

TITLE SHEET

MAPLE LAWN FARMS CONTRACT No. 24-4664-D

WESTSIDE DISTRICT - AREA 1 PARCELS B-18 thru B-21

SHEET OF 2

SCALE

AS SHOWN

. Jen CHIEF, BUREAU OF UTILITIES

CHIEF, DEVELOPMENT ENGINEERING DIVISION

DATE M G L:\CADD\DRAWINGS\03067\07088\WS\07088-FWS-CS.dwg DES. MBT DRN. KLP CHK. CKG

LICENSE NO. 12975 EXP. DATE: MAY 26, 2012

DATE 600' SCALE MAP NO. 41/46 BLOCK NO. 21(41)/3(46)

HOWARD COUNTY, MARYLAND **ELECTION DISTRICT No. 5**

