QUANTITY TABLE ITEMS ESTIMATED QUANTITIES TYPE | MANUFACTURER/SUPPLIER 8" x 8" TEE & 8" VALVE 1 EACH 8" WATER MAIN 57[°]L.F. 6" WATER MAIN 339 L.F. 58 L.F. 1-1/2" WATER HOUSE CONNECTION 4 EACH # 1-1/2" WATER HOUSE CONNECTIONS 6" CAP & BUTTRESS 1 EACH 8" x 6" FHT & 6" VALVE 1 EACH 6" FIRE HYDRANT 1 EACH 1 EACH 1/32 HB 1 EACH 8" SEWER MAIN 578 L.F. 70 L.F. SEWER HOUSE CONNECTION # 4" SEWER HOUSE CONNECTIONS 2 EACH # 4' STANDARD PRECAST MANHOLES G-5.12 8"X6" REDUCER 1 EACH NAME OF UTILITY CONTRACTOR:

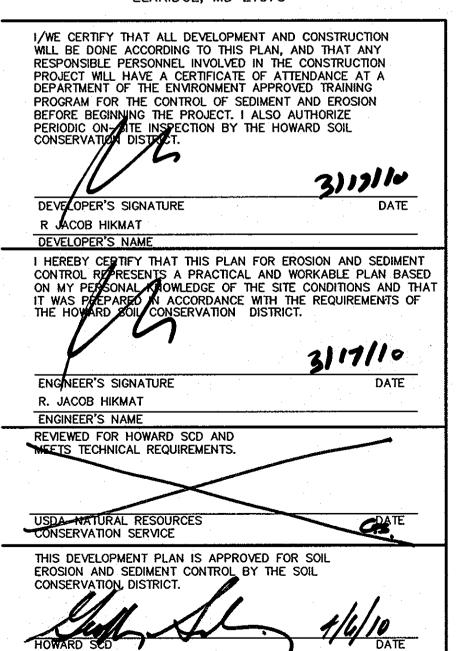
WATER / SEWE	R MAIN TABU	JLATION CHART
APPURTENANCE	NORTHING	EASTING
MH 3	593,588.66	1,356,349.71
MH 4	593,610.24	1,356,760.78
8"x8" TS&V	593,595.94	1,356,357.48
8" 1/16 HB	593,598.53	1,356,361.65
8" 1/32 HB	593,596.97	1,356,358.74
8"x6" FHT&V	593,601.44	1,356,402.42
6" FIRE HYDRANT	593,606.45	1,356,402.16
8"CAP AND BUTTRESS	593,619.79	1,356,751.87

ADDRESSES AF	FECTED BY WATER OUTAGE
PARCEL	ADDRESS
TAX MAP 17 PARCEL 61 LOT 1	2001 OLD SAINT JOHNS LANE
TAX MAP 17 PARCEL 61 LOT 2	2011 OLD SAINT JOHNS LANE
TAX MAP 17 PARCEL 65 LOT 4	2700 OLD SAINT JOHNS LANE
TAX MAP 17 PARCEL 65 LOT 3	2704 OLD SAINT JOHNS LANE
TAX MAP 17 PARCEL 65 LOT 2	2708 OLD SAINT JOHNS LANE
TAX MAP 17 PARCEL 65 LOT 1	2714 OLD SAINT JOHNS LANE
TAX MAP 17 PARCEL 66	2718 OLD SAINT JOHNS LANE
TAX MAP 17 PARCEL 117	2722 OLD SAINT JOHNS LANE
TAX MAP 17 PARCEL 67	2730 OLD SAINT JOHNS LANE

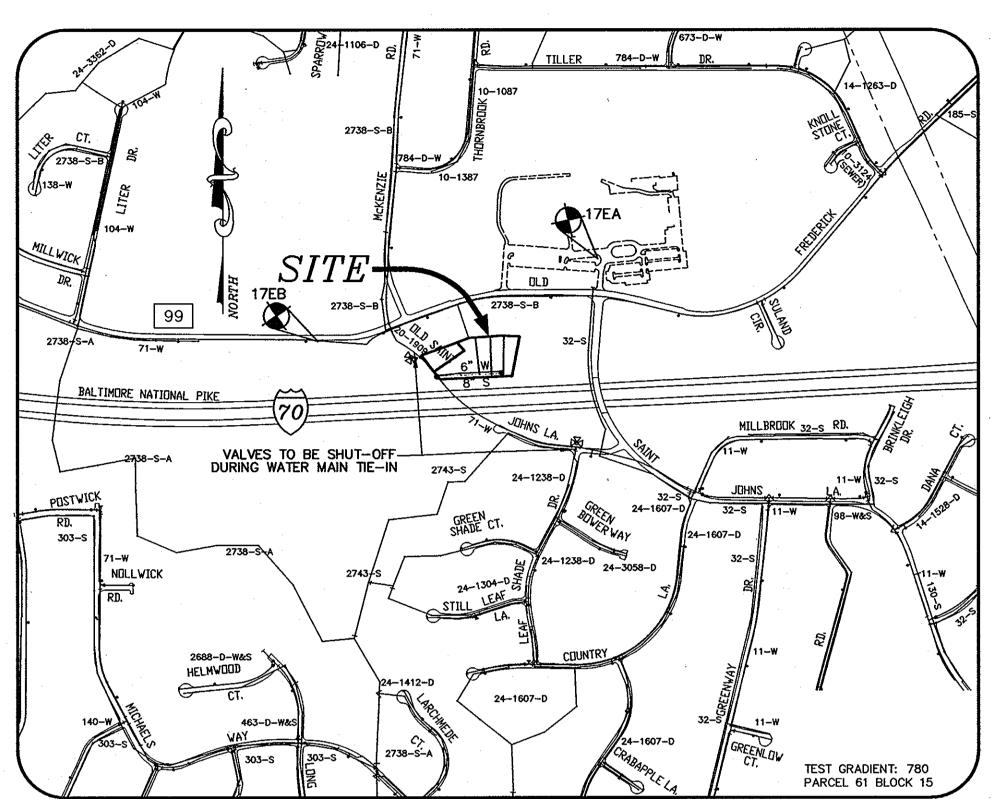
EROSION AND SEDIMENT CONTROL PROVIDED UNDER F-08-119

OWNER/DEVELOPER R. JACOB HIKMAT 6800 DEERPATH ROAD, STE 150 ELKRIDGE, MD 21075

SURVEY AND DRAFTING DIVISION AS-BUILT DATE



CONTRACT NO.: 24-4658-D DAMPMAN PROPERTY IOTS 3 - 6MAIN EXTENSIONS WATER & SEWER HOWARD COUNTY, MARYLAND DEPARTMENT OF PUBLIC WORKS



MAP #4815, E-3 TYPE OF BUILDING No. OF UNITS_ No. OF WATER HOUSE CONNECTION_ No. OF SEWER HOUSE CONNECTIONS_ DRAINAGE AREA <u>— LITTLE PATUXENT</u>
TREATMENT PLANT <u>— LITTLE PATUXENT WWTP</u>

LOCATION MAP

SCALE 1"=600'

ADC MAP

 ALL WATER MAINS SHALL BE D.I.P. CLASS 54 UNLESS OTHERWISE NOTED. TOPS OF ALL WATER MAINS SHALL HAVE A MIMIMUM OF 3'-6" OF COVER UNLESS

VALVES ADJACENT TO TEES SHALL BE STRAPPED TO TEES

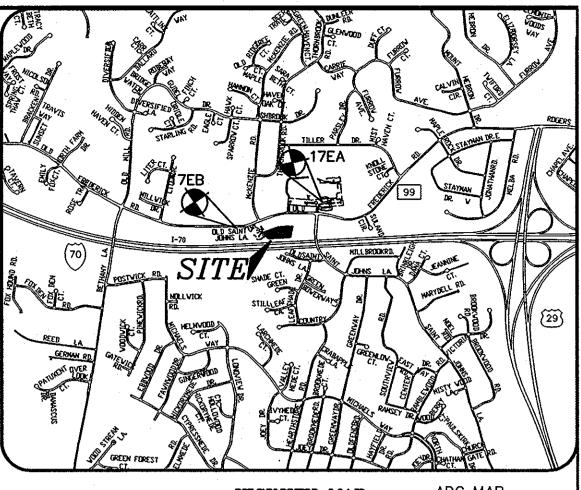
- ALL FITTINGS SHALL BE BUTTRESSED OR ANCHORED WITH CONCRETE IN ACCORDANCE WITH STANDARD DETAILS UNLESS OTHERWISE PROVIDED FOR ON THE
- FIRE HYDRANTS SHALL BE SET TO THE BURY LINE ELEVATIONS SHOWN ON THE DRAWINGS. ALL FIRE HYDRANTS SHALL BE INSTALLED IN ACCORDANCE WITH STANDARD DETAILS. THE SOIL AROUND THE FIRE HYDRANT SHALL BE COMPACTED IN ACCORDANCE WITH SECTION 1000 AND SECTION 1005 OF THE STANDARD SPECIFICATIONS.
- THE CONTRACTOR SHALL NOT OPERATE ANY WATER MAIN VALVES ON THE EXISTING
- ALL WATER HOUSE CONNECTIONS SHALL BE FOR INSIDE METER SETTING UNLESS OTHERWISE NOTED ON PLANS OR IN SPECIFICATIONS.
- FIRE SPRINKLER SYSTEMS FOR ALL SINGLE FAMILY DWELLINGS SHALL HAVE A MINIMUM OF A 1-1/2" CONNECTION WITH A 1" METER.

I. ALL SEWER MAINS SHALL BE D.I.P. OR P.V.C. UNLESS OTHERWISE NOTED. 2. ALL MANHOLES SHALL BE 4'-0" INSIDE DIAMETER UNLESS OTHERWISE NOTED.

FORCE MAINS SHALL BE D.I.P. ONLY. MANHOLES SHOWN WITH 12" AND 16" WALLS ARE FOR BRICK

MANHOLES ONLY. MANHOLES DESIGNATED W.T. IN PLAN AND PROFILE SHALL HAVE WATERTIGHT FRAME AND COVER, STANDARD DETAIL G5.52. WHERE WATERTIGHT MANHOLE FRAMES AND COVERS ARE USED, SET TOP OF FRAME 1'-6" ABOVE FINISHED GRADE UNLESS OTHERWISE NOTED ON THE DRAWINGS.

HOUSE(S) WITH THE SYMBOL "C.N.S." INDICATES THAT THE CELLAR CANNOT BE SERVED.



MAP #4815, E-3

GENERAL NOTES

1. APPROXIMATE LOCATIONS OF EXISTING MAINS ARE SHOWN. THE CONTRACTOR SHALL TAKE ALL NECESSARY PRECAUTIONS TO PROTECT EXISTING MAINS AND SERVICES AND MAINTAIN UNINTERRUPTED SERVICE. ANY DAMAGE INCURRED SHALL BE REPAIRED IMMEDIATELY TO THE SATISFACTION OF THE ENGINEER AT THE CONTRACTOR'S EXPENSE.

2. TOPOGRAPHIC FIELD & BOUNDARY SURVEYS WERE PERFORMED ON AUGUST 2007 BY MILDENBERG BOENDER & ASSOCIATES, INC.

3. HORIZONTAL AND VERTICAL SURVEY CONTROLS: THE COORDINATES SHOWN ON THE DRAWINGS ARE BASED ON MARYLAND STATE REFERENCE SYSTEM NAD '83/'91 AS PROJECTED BY HOWARD COUNTY GEODETIC CONTROL STATIONS NO. 17EA AND NO. 17EB. ALL VERTICAL CONTROLS ARE BASED ON NAVD '88. VERTICAL CONTROLS PROVIDED ON THE DRAWINGS ARE HO.CO. GEODETIC CONTROL STA. 17EA & GEODETIC STATIONS:

17EA - N-594,357.6177 E-1,357,519.3685 ELEV-478.768 17EB - N-593,813.8606 E-1,355,731.8540 ELEV-453.475

- 4. ALL PIPE ELEVATIONS SHOWN ARE INVERT ELEVATIONS UNLESS OTHERWISE
- 5. CLEAR ALL UTILITIES BY A MINIMUM OF 12 INCHES. CLEAR ALL POLES BY 5'-0" MINIMUM OR TUNNEL AS REQUIRED UNLESS OTHERWISE NOTED. THE OWNER HAS CONTACTED THE UTILITY COMPANIES AND HAS MADE ARRANGEMENTS FOR BRACING OF POLES AS SHOWN ON THE DRAWINGS. IN THE EVENT THE CONTRACTORS WORK REQUIRES THE BRACING OF ADDITIONAL POLES, ANY COST INCURRED BY THE OWNER FOR THE BRACING OF ADDITIONAL POLES OR DAMAGES SHALL BE DEDUCTED FROM MONIES OWED THE CONTRACTOR. THE CONTRACTOR SHALL COORDINATE WITH THE UTILITY COMPANIES TO SCHEDULE THE BRACING OF THE POLES.

6. FOR DETAILS NOT SHOWN ON THE DRAWING, AND FOR MATERIALS AND CONSTRUCTION METHODS, USE HOWARD COUNTY DESIGN MANUAL, VOLUME IV, STANDARD SPECIFICATIONS AND DETAILS FOR CONSTRUCTION (LATEST EDITION). THE CONTRACTOR SHALL HAVE A COPY OF VOLUME IV ON THE

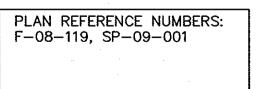
- 7. WHERE TEST PITS HAVE BEEN MADE ON EXISITING UTILITIES, THEY ARE NOTED BY THE SYMBOL AT THE LOCATIONS OF THE TEST PITS. A NOTE OR NOTES CONTAINING THE RESULTS OF THE TEST PIT OR PITS IS INCLUDED ON THE DRAWINGS. EXISTING UTILITIES IN THE VICINITY OF THE PROPOSED WORK FOR WHICH TEST PITS HAVE NOT BEEN DUG SHALL BE LOCATED BY THE CONTRACTOR TWO WEEKS IN ADVANCE OF CONSTRUCTION OPERATIONS AT HIS OWN EXPENSE
- 8. THE CONTRACTOR SHALL NOTIFY THE FOLLOWING UTILITY COMPANIES OR AGENCIES AT LEAST FIVE WORKING DAYS BEFORE STARTING WORK SHOWN ON THESE PLANS:

AT&T .1-800-252-1133 BGE(CONSTRUCTION SERVICES). ..410-850-4620 BGE(EMERGENCY). .410-685-1400 .410-313-4900 BURÈAU OF UTILITIES .410-795-1390 COLONIAL PIPELINE CO. MISS UTILITY 1-800-257-7777 STATE HIGHWAY ADMINISTRATION.. ...410-531-5533 ...1-800-743-0033/410-224-9210

9. TREES AND SHRUBS ARE TO BE PROTECTED FROM DAMAGE TO THE MAXIMUM EXTENT. TREES AND SHRUBS LOCATED WITHIN THE CONSTRUCTION STRIP ARE NOT TO BE REMOVED OR DAMAGED BY THE

10. THE CONTRACTOR SHALL REMOVE TREES, STUMPS AND ROOTS ALONG THE LINE OF EXCAVATION. PAYMENT FOR SUCH REMOVAL SHALL BE INCLUDED IN THE UNIT PRICE BID FOR CONSTRUCTION OF THE MAIN.

- 11. THE CONTRACTOR SHALL NOTIFY THE BUREAU OF HIGHWAYS, HOWARD COUNTY, AT (410)313-7450 AT LEAST FIVE WORKING DAYS BEFORE OPEN CUTTING OR BORING/JACKING OF ANY COUNTY ROAD FOR LAYING WATER/SEWER MAINS OR HOUSE CONNECTIONS. THE APPROVAL OF THESE DRAWINGS WILL CONSTITUTE COMPLIANCE WITH DPW REQUIREMENTS PER SECTION 18.114(a) OF THE HOWARD COUNTY CODE.
- 12. ABANDON THE EXISTING WHC TO 2011 OLD ST. JOHNS LANE; DISCONNECT AND PLUG AT THE MAIN.
- 13. ABANDON THE EXISTING SEPTIC SYSTEM FOR 2011 OLD ST. JOHN'S LANE.
- 14. CONTRACTOR TO ADHERS TO HOWARD COUNTY DESIGN VOLUME IV. SECTION 308, EROSION AND SEDIMENT CONTROL.



INDEX OF DRAWINGS

NO.	DESCRIPTION		
1	COVER SHEET		
2	WATER & SEWER PLAN & PROFILE		

DEPARTMENT OF PLANNING & ZONING DEPARTMENT OF PUBLIC WORKS HOWARD COUNTY, MARYLAND

HOWARD COUNTY, MARYLAND MILDENBERG,





gineering RJH				_
ustration ME S				
proval RJH				-
oject 07 -021				
ite MAR 2010	BY	NO.	REVISION	

TITLE SHEET

600' SCALE MAP NO.____17___

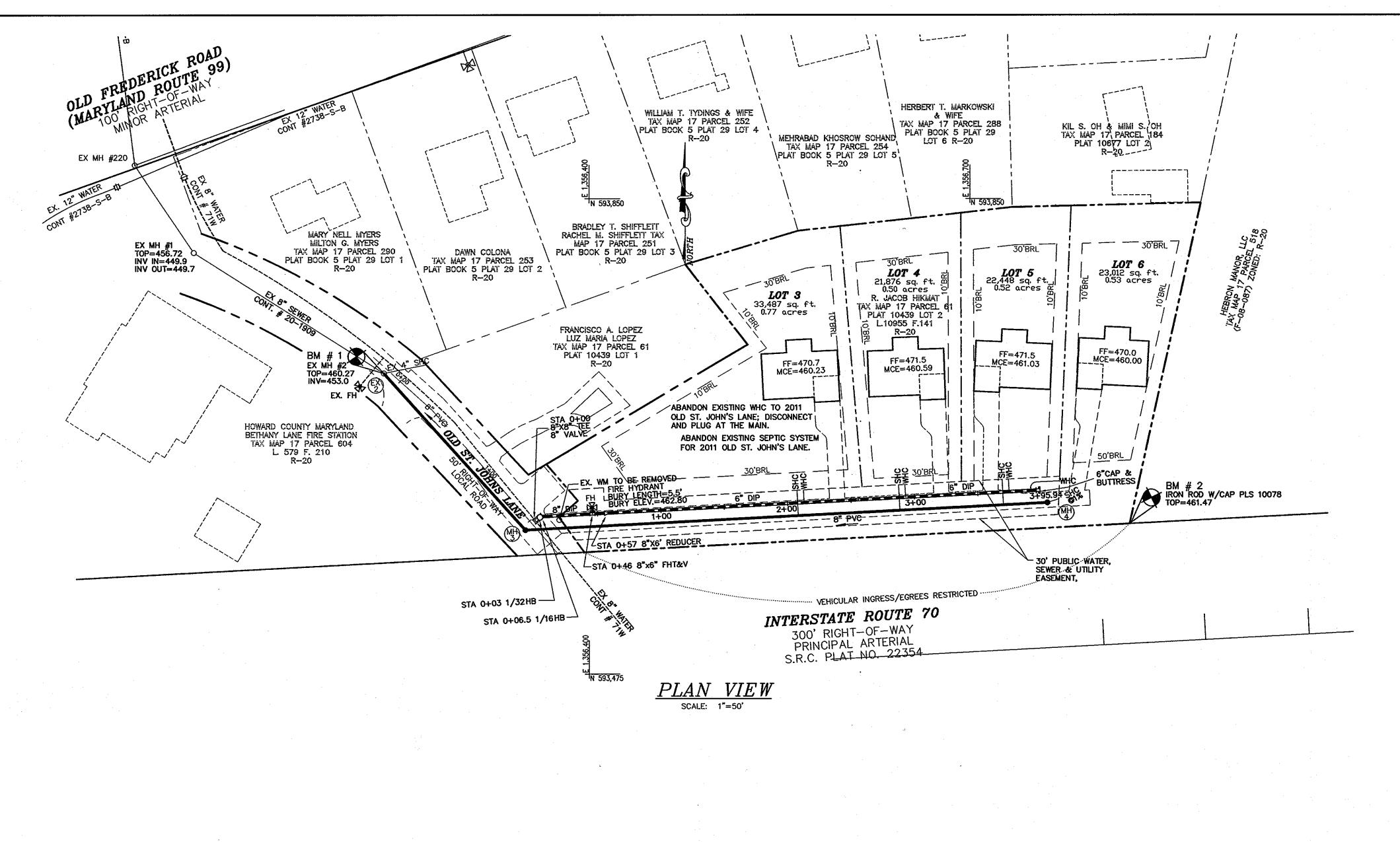
BLOCK NO.____15

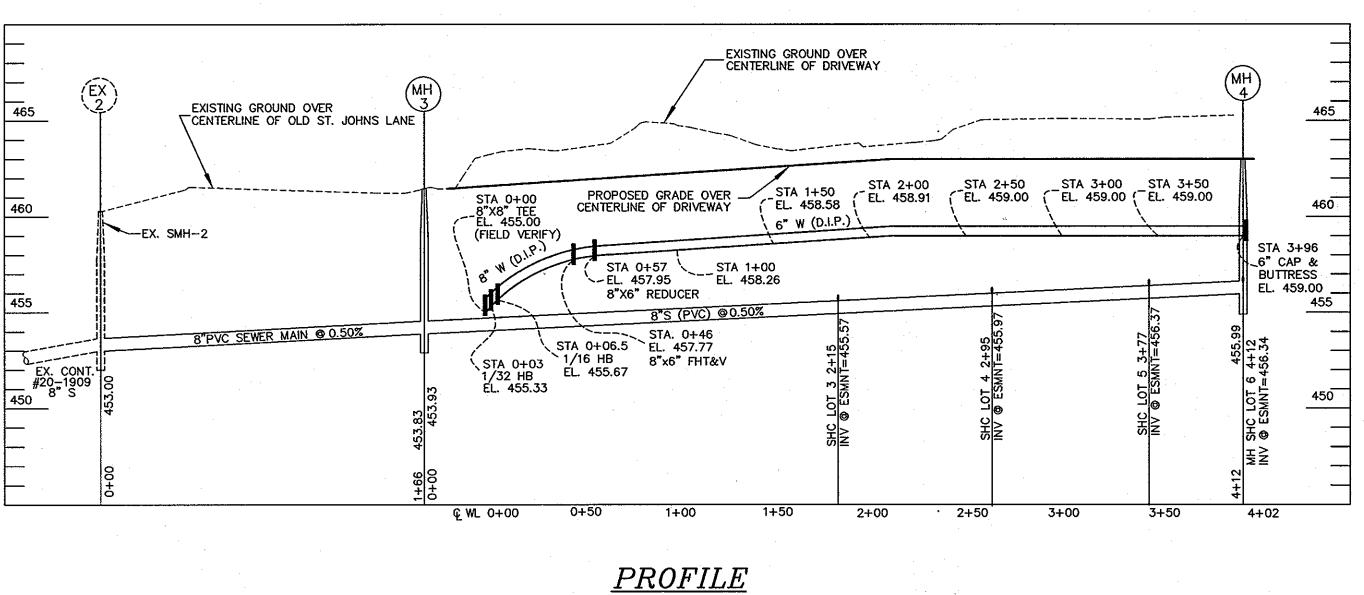
DAMPMAN PROPERTY LOTS 3 - 6

CONTRACT NO.: 24-4658-D TAX MAP 17 BLOCK 15 PARCEL 61 SECOND ELECTION DISTRICT HOWARD COUNTY, MARYLAND

1 of 2

AS SHOWN





SCALE: HOR: 1"=50' VERT: 1"=5'

OWNER/DEVELOPER R. JACOB HIKMAT 6800 DEERPATH ROAD, STE 150 ELKRIDGE, MD 21075

DEPARTMENT OF PUBLIC WORKS HOWARD COUNTY, MARYLAND

DEPARTMENT OF PLANNING & ZONING , HOWARD COUNTY, MARYLAND

MILDENBERG,
BOENDER & ASSOC., INC.

Λ.,	APYLAND	•
, A		E
3/3		ENGINE
0.30	10	Ž.
٨	OFESSION	

RJH					
illustration MES					WATER & SEWER
approval RJH				•	PLAN & PROFILE
project 07-021					
date MAR 2010	BY	NO.	REVISION	DATE	600' SCALE MAP NO. 17 BLOCK NO. 15

DAMPMAN PROPERTY LOTS 3-6

CONTRACT NO.: 24-4658-D TAX MAP 17 BLOCK 15 PARCEL 61 SECOND ELECTION DISTRICT HOWARD COUNTY, MARYLAND

AS SHOWN 2 of 2

SHC CHART

 SLOPE
 EL @ EASE
 MCE
 BSEL

 2%
 455.57
 460.23
 461.70

 2%
 455.97
 460.59
 462.50

 2%
 456.37
 461.03
 462.50

 1%
 456.34
 460.00
 461.00