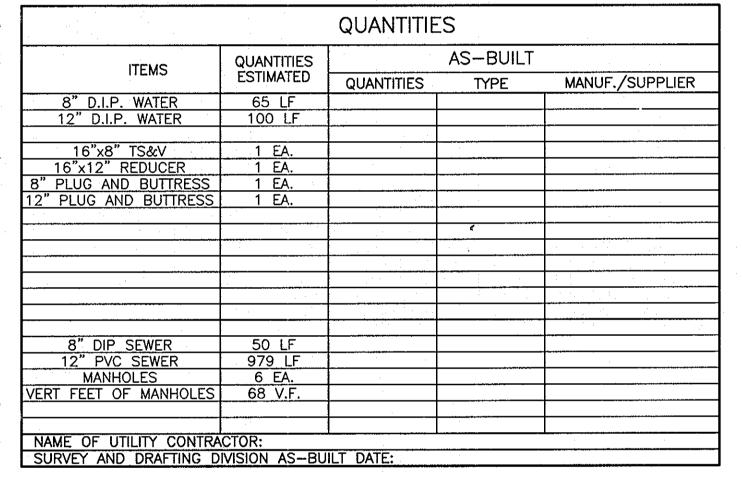
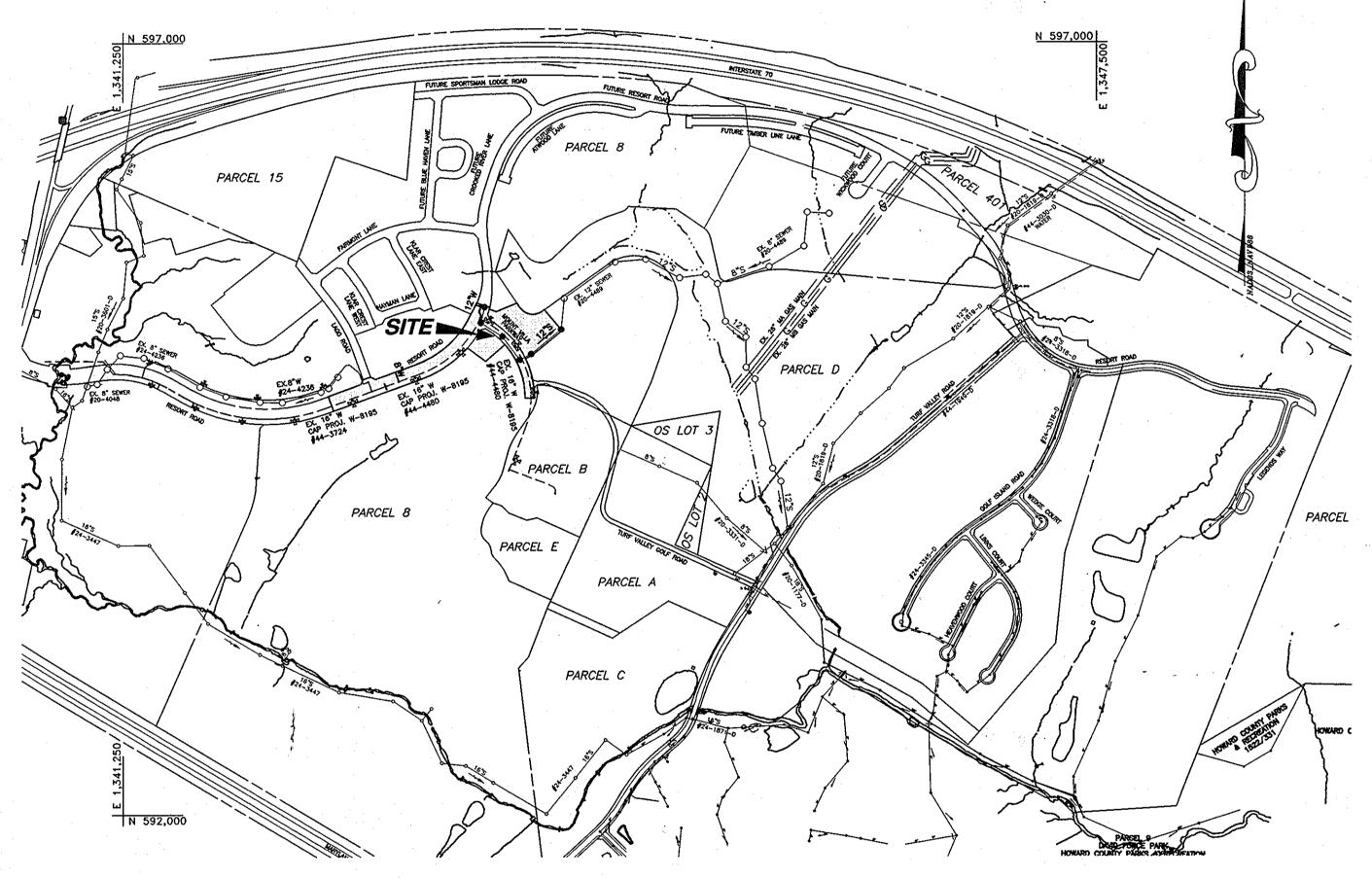
# VILLAGES AT TURF VALLEY PHASE 1 SECTION 1

CONTRACT NO. 24-4645-D





(FOR COUNTY USE ONLY) WATER AND SEWER COUNTY CODE		TYPE OF BUILDING:NO. OF LOTS/PARCELS/UNITS:NUMBER OF SHC'S:	0
TEST GRADIENT:780		NUMBER OF WHC'S:	
WATER ZONE: 630W		SEWER SHED:LITTLE PAPER PUMPING STATION:RC	

LOCATION MAP SCALE: 1" = 600'

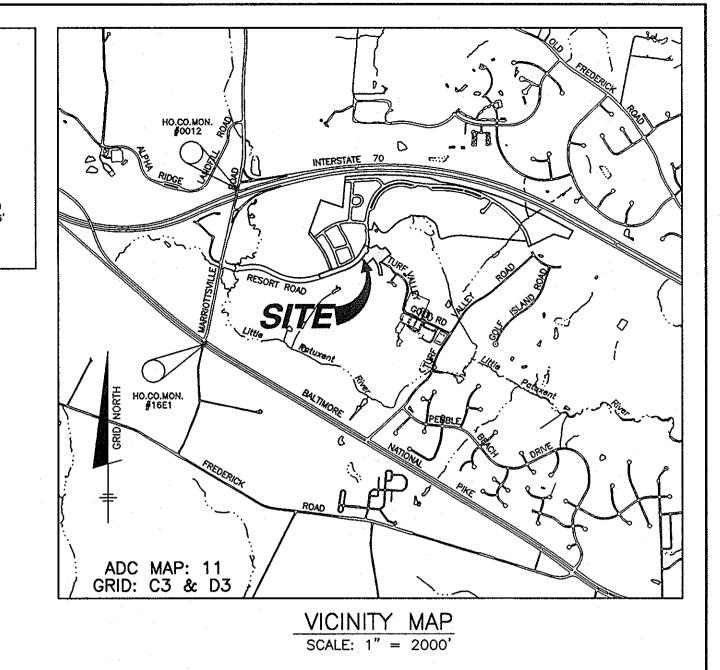
CAPITAL PROJECT W-8195, CONTRACT 44-4480 (THE 16" WATER MAIN ALONG RESORT ROAD AND MOUNT VILLA PARKWAY) HAS NOT BEEN CONSTRUCTED AT THIS TIME. THIS MAIN MUST BE COMPLETE PRIOR TO CONSTRUCTION OF THE WATER MAIN UNDER THIS CONTRACT (24-4645-D).

	SHEET INDEX				
NO.	DESCRIPTION				
1	TITLE SHEET PUBLIC WATER & SEWER MAINS				
2	PLAN VIEW OF PUBLIC WATER & SEWER MAINS				
3	PROFILES OF PUBLIC WATER & SEWER MAINS				

## BENCH MARKS HORIZONTAL: MARYLAND NAD83

HO. CO. #0012 STAMPED DISC SET ON TOP OF 3' DEEP CONCRETE MONUMENT AT NORTHWEST CORNER X-CUT IN TOP OF GUARDRAIL POST N 596502.760 E 1340864.370 ELEV. 486.298'

HO. CO. #16E1
STAMPED DISC SET ON TOP OF 3' DEEP
CONCRETE MONUMENT AT MEDIAN OF ROUTE 40
AT INTERSECTION WITH MARRIOTSVILLE ROAD 8.6' FROM E/P OF EAST BOUND LANES. N 593250.960 E 1340192.700 ELEV. 463.981



## GENERAL NOTES

### PART I - GENERAL

1. APPROXIMATE LOCATIONS OF EXISTING MAINS ARE SHOWN. THE CONTRACTOR SHALL TAKE ALL NECESSARY PRECAUTIONS TO PROTECT EXISTING MAINS AND SERVICES AND MAINTAIN UNINTERRUPTED SERVICE. ANY DAMAGE INCURRED SHALL BE REPAIRED MMEDIATELY TO THE SATISFACTION OF THE ENGINEER AT THE CONTRACTOR'S EXPENSE

SYSTEM NAD '83/'91 AS PROJECTED BY HOWARD COUNTY GEODETIC CONTROL STATIONS NO

ALL VERTICAL CONTROLS ARE BASED ON NAVD '88. VERTICAL CONTROLS PROVIDED ON THE DRAWINGS ARE HOWARD COUNTY GEODEDTIC CONTROL STATIONS NO. 0012 AND NO. 16E1.

5. CLEAR ALL UTILITIES BY A MINIMUM OF 12 INCHES. CLEAR ALL POLES BY 5'-0" MINIMUM OR TUNNEL AS REQUIRED UNLESS OTHERWISE NOTED. THE OWNER HAS CONTACTED THE UTILITY COMPANIES AND HAS MADE ARRANGEMENTS FOR BRACING OF POLES

AS SHOWN ON THE DRAWINGS. IN THE EVENT THE CONTRACTOR'S WORK REQUIRES THE BRACING OF ADDITIONAL POLES, ANY COST INCURRED BY THE OWNER FOR THE BRACING OF ADDITIONAL POLES OF DAMAGES SHALL BE DEDUCTED FROM MONIES OWED THE CONTRACTOR. THE CONTRACTOR SHALL COORDINATE WITH THE UTILITY COMPANIES TO SCHEDULE THE BRACING OF THE POLES.

CONSTRUCTION METHODS, USE HOWARD COUNTY DESIGN MANUAL VOLUME IV, STANDARD SPECIFICATIONS AND DETAILS FOR CONSTRUCTION (LATEST EDITION). THE CONTRACTOR

7. WHERE TEST PITS HAVE BEEN MADE ON EXISTING UTILITIES, THEY ARE NOTED BY THE SYMBOL. THE AT THE LOCATIONS OF THE TEST PITS. A NOTE OR NOTES CONTAINING THE RESULTS OF THE TEST PIT OR PITS IS INCLUDED ON THE DRAWINGS. EXISTING UTILITIES IN THE VICINITY OF THE PROPOSED WORK FOR WHICH TEST PITS HAVE NOT BEEN DUG SHALL BE LOCATED BY THE CONTRACTOR TWO WEEKS IN ADVANCE OF CONSTRUCTION OPERATIONS AT HIS OWN EXPENSE.

8. THE CONTRACTOR SHALL NOTIFY THE FOLLOWING UTILITY COMPANIES OR AGENCIES AT LEAST FIVE (5) WORKING DAYS BEFORE STARTING WORK SHOWN ON THESE PLANS:

AT&T	1-800-252-113
BGE (CONSTUCTION SERVICES)	410-850-4620
BGE (UNDERGROUND DAMAGE CONTROL	
BUREAU OF UTILITIES	410-313-490
COLONIAL PIPELINE CO	410-795-139
MISS UTILITY	1-800-257-777
STATE HIGHWAY ADMINISTRATION	410-531-553
VERIZON	1-800-743-0033/410-224-9210

9. TREES AND SHRUBS ARE TO BE PROTECTED FROM DAMAGE TO THE MAXIMUM EXTENT. TREES AND SHRUBS LOCATED WITHIN THE CONSTRUCTION STRIP ARE NOT TO BE REMOVED OR DAMAGED BY THE CONTRACTOR.

10. THE CONTRACTOR SHALL REMOVE TREES, STUMPS AND ROOTS ALONG LINE OF EXCAVATION. PAYMENT FOR SUCH REMOVAL SHALL BE INCLUDED IN THE UNIT PRICE BID FOR CONSTRUCTION OF THE MAIN.

11. THE CONTRACTOR SHALL NOTIFY THE BUREAU OF HIGHWAYS, HOWARD COUNTY, AT (410) 313-7450 AT LEAST FIVE (5) WORKING DAYS BEFORE OPEN CUTTING OR BORING/JACKING OF ANY COUNTY ROAD FOR LAYING WATER/SEWER MAINS OR HOUSE CONNECTIONS. THE APPROVAL OF THESE DRAWINGS WILL CONSTITUTE COMPLIANCE WITH DPW REQUIREMENTS PER SECTION 18.114(a) OF THE HOWARD COUNTY CODE.

## PART II — WATER

. ALL WATER MAINS SHALL BE D.I.P. CLASS 54 UNLESS OTHERWISE NOTED. 2. TOPS OF ALL WATER MAINS SHALL HAVE A MINIMUM OF 3'-6" OF COVER UNLESS

3. VALVES ADJACENT TO TEES SHALL BE STRAPPED TO TEES. 4. ALL FITTINGS SHALL BE BUTTRESSED OR ANCHORED WITH CONCRETE IN ACCORDANCE WITH STANDARD DETAILS UNLESS OTHERWISE PROVIDED FOR ON THE DRAWINGS.

5. FIRE HYDRANTS SHALL BE SET TO THE BURY LINE ELEVATIONS SHOWN ON THE DRAWINGS. ALL FIRE HYDRANTS SHALL BE INSTALLED IN ACCORDANCE WITH STANDARD DETAILS. THE SOIL AROUND THE FIRE HYDRANT SHALL BE COMPACTED IN ACCORDANCE WITH SECTION 1000 AND SECTION 1005 OF THE STANDARD SPECIFICATIONS. 6. THE CONTRACTOR SHALL NOT OPERATE ANY WATER MAIN VALVES ON THE EXISTING WATER SYSTEM.

## PART III - SEWER

- 1. ALL SEWER MAINS SHALL BE D.I.P. OR P.V.C. UNLESS OTHERWISE NOTED.
- 2. ALL MANHOLES SHALL BE 4'-0" INSIDE DIAMETER UNLESS OTHERWISE NOTED.
- 3. FORCE MAINS SHALL BE D.I.P. ONLY.
- 4. MANHOLES SHOWN WITH 12" AND 16" WALLS ARE FOR BRICK MANHOLES ONLY. 5. MANHOLES DESIGNATED W.T. IN PLAN AND PROFILE SHALL HAVE WATERTIGHT FRAME AND COVER, STANDARD DETAIL  ${\sf G5.52.}$
- 6. HOUSE(S) WITH THE SYMBOL "C.N.S." INDICATES THAT CELLAR CANNOT BE SERVED.

SPECIFICATIONS AND AS PER F-10-026.

HOWARD SOIL CONSERVATION DISTRICT

SEDIMENT CONTROL MEASURES FOR THIS CONTRACT WILL BE IMPLEMENTED

IN ACCORDANCE WITH SECTION 219 OF THE HOWARD COUNTY STANDARD

THIS PLAN IS APPROVED FOR SOIL EROSION AND SEDIMENT CONTROL BY THE HOWARD SOIL CONSERVATION DISTRICT.

DEPARTMENT OF PUBLIC WORKS HOWARD COUNTY, MARYLAND

DEPARTMENT OF PLANNING AND ZONING HOWARD COUNTY, MARYLAND



OWNER/DEVELOPER:

MANGIONE ENTERPRISES OF TURF VALLEY, LP

1205 YORK ROAD, PENTHOUSE

LUTHERVILLE, MARYLAND 21093

410-825-8400

BENCE

ENGINEERS A LAND SU

HMARK  URVEYORS A PLANNERS  RING, INC.	Professional Certification. I hereby certify that these documents were prepared or approved by me, and that I a duly licensed by observable themses under the laws of State of Mary 1991. License Apr. 27443, Expiration Dat
IONAL PIKE A SUITE 418 MARYLAND 21043	No 21A

documents were prepared or approved by me, and that I am a duly licensed throgs sugget enemger under the laws of the State of Maryland License Sp. 1743, Expiration Date:	DES
ALAN ALAN ALAN ALAN ALAN ALAN ALAN ALAN	DRA
mile It is	СНК
10/21AA3 11 10/26/09	DAT
 Attitites.	

6/04	DATE: 10/2009 BY		BY	NO.	REVISIONS		
	SATE 40 (0	40 (0000					
•	CHK:	DAM					
_						**************************************	
	DRAFT	DBT					
s of the Date:							
nese nat I am s of the	DESIGN: DBT					·	

TITLE SHEET PUBLIC WATER & SEWER MAINS

600 SCALE MAP NO. 16 BLOCK: 11 200 SCALE MAP NO. 146

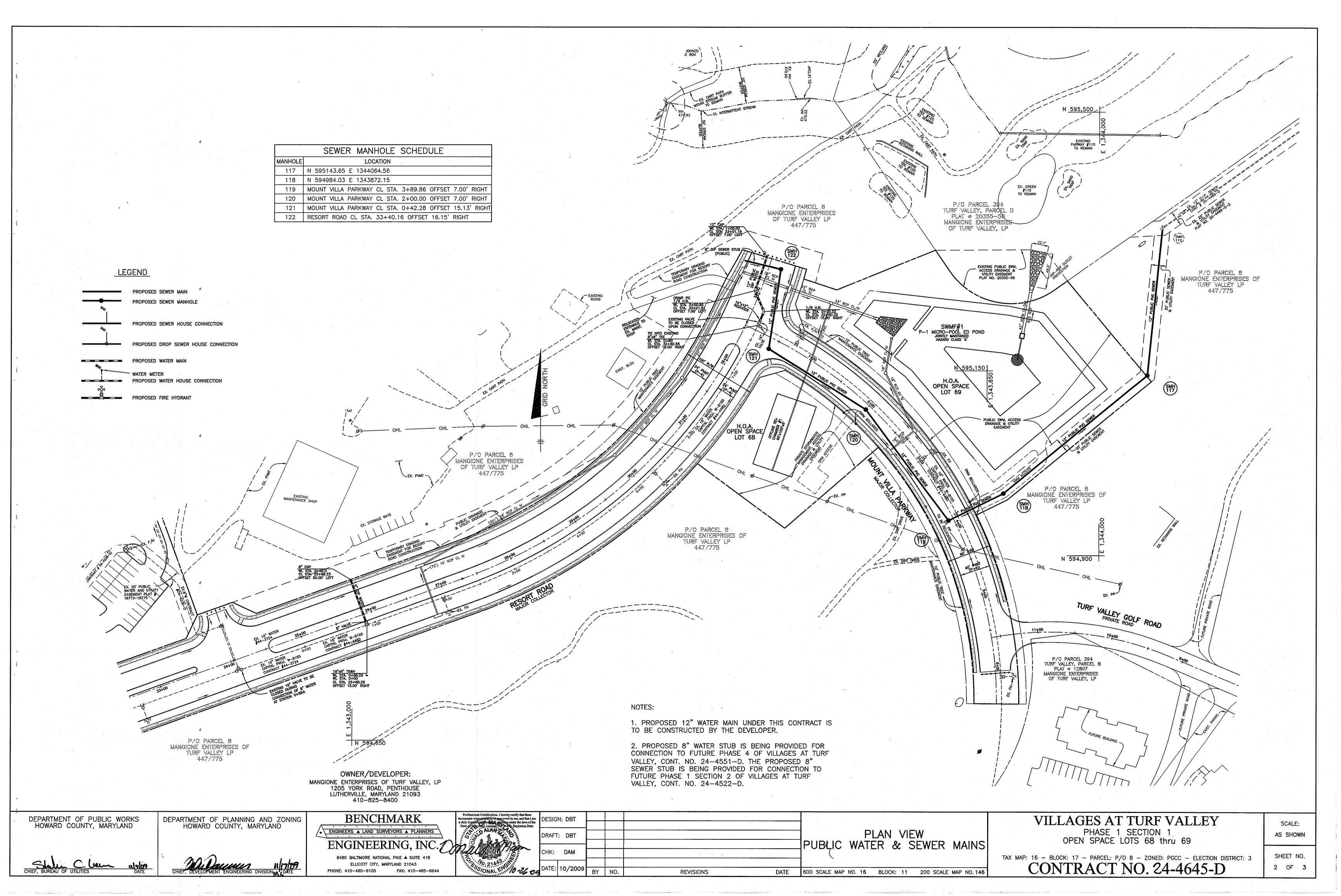
## VILLAGES AT TURF VALLEY

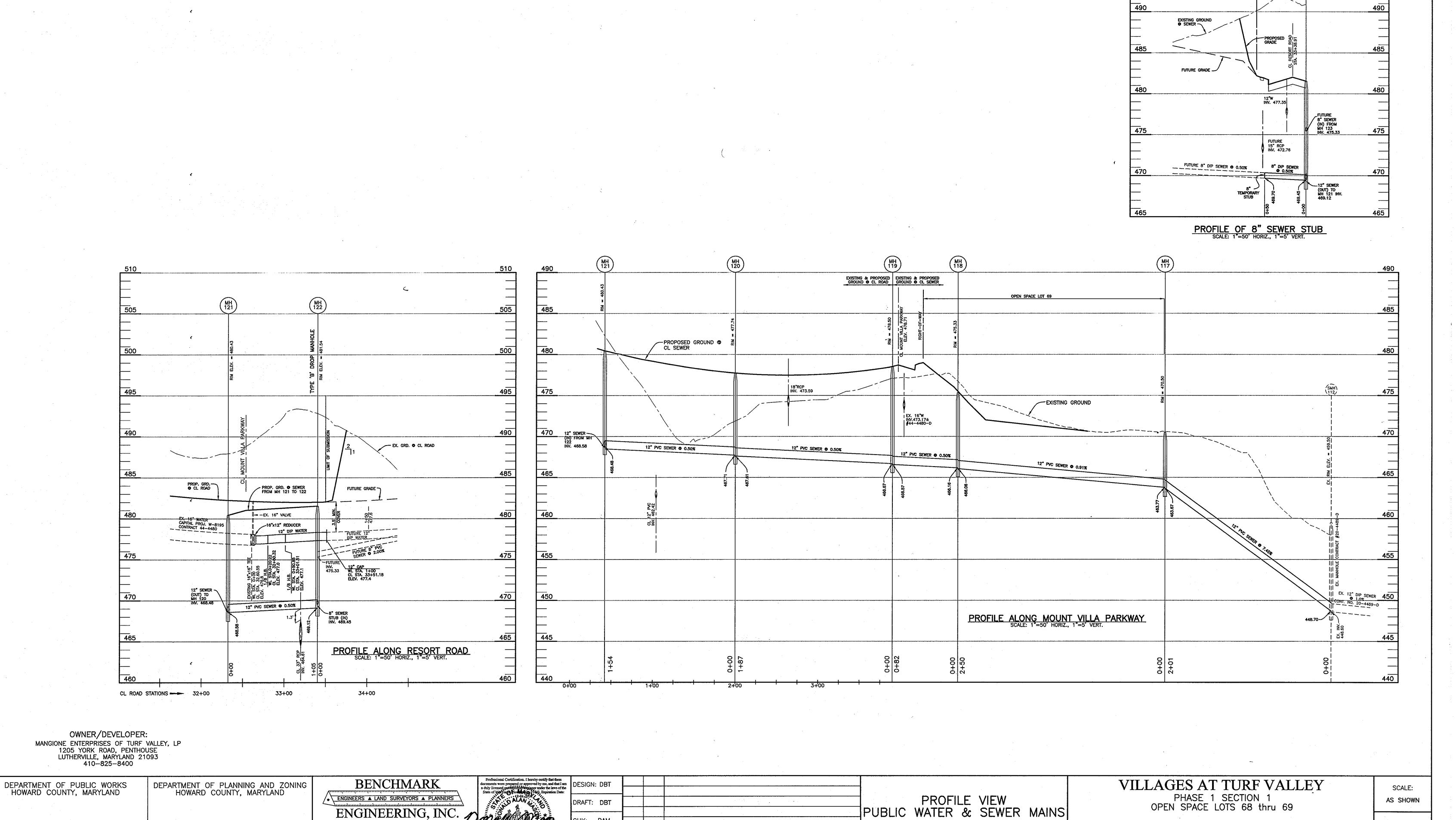
PHASE 1 SECTION 1 OPEN SPACE LOTS 68 thru 69,

TAX MAP: 16 - BLOCK: 17 - PARCEL: P/O 8 - ZONED: PGCC - ELECTION DISTRICT: 3 CONTRACT NO. 24-4645-D

SCALE: AS SHOWN

> SHEET NO. 1 OF 3





REVISIONS

ELLICOTT CITY, MARYLAND 21043

FAX: 410-465-6644

PHONE: 410-465-6105

DATE: 10/2009

BY NO.

SHEET NO.

3 OF 3

TAX MAP: 16 - BLOCK: 17 - PARCEL: P/O 8 - ZONED: PGCC - ELECTION DISTRICT: 3

CONTRACT NO. 24-4645-D

600 SCALE MAP NO. 16 BLOCK: 11 200 SCALE MAP NO. 146