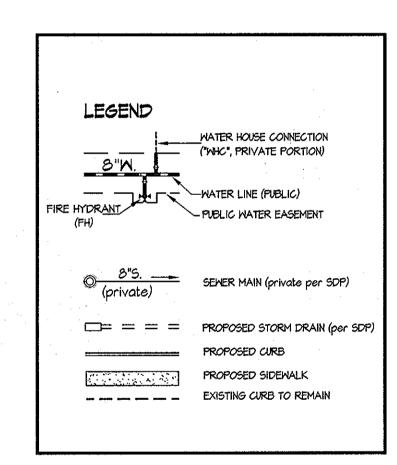
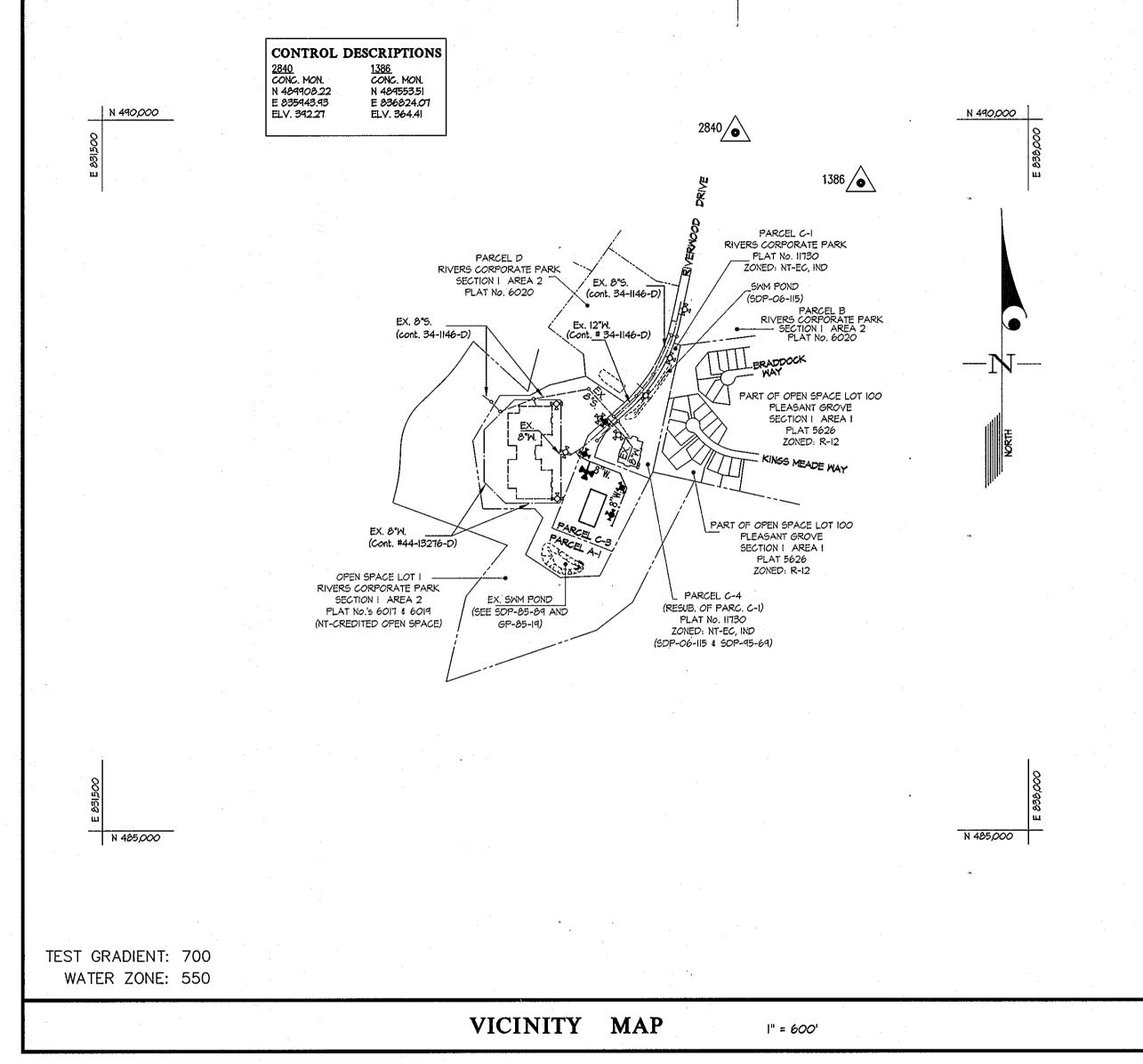
	QU	ANTITIES		
ITEMO	QUANTITIES	AS-BUILT		
ITEMS	ESTIMATED	QUANTITIES	TYPE	MANUFACTURER
				SUPPLIER -GAINES)
8° WATER	7300 LF	767.5'	018-6L54	GRIFFIN PIPE
6" WATER	120 LF	112'		GATFFIN PIPE
8" 132 BEND	I EA.	1	MT 11 14 BEND	
8° 1/8 HB	2 EA	г	MS 45 BEND	
8° 1/16 HB	l EA	1	MS 221/4 BEND	
8"x6" FHT 500 VALUE	S S EA	ч	MS HYOKANT TER	
రి×ల్లో⊞	I EA	t	MJ TEE	
8° x 6° T.G. V.	I EA	(:		FORD METER BOX
8"VALVE	Z EA.	2		ICENNEDY VALVE
6" VALVE	4EA.	4	GATE VALVE	
G"TAPPING VALVE	I EA.	ì		KENNEDY VALVE
8" SEWER	364 L.F.	285'	PVC-5001-35	
8" CAP	I EA.	1		PLASTIC TRENDS
5-5" FIRE HYDRANT	2 EA.	Z	5'5"	KENBOY VALVE
G-O" FIRE HYDRANT	3 EA.	3	6'-0"	KENNDY YALVE
8" S/EEVE	5 EA.	3	WJ STREAM	
8" CAP	2 EA.	2	WZ CWD (056)	
<u> </u>			IN S CAP (USA)	, , , , , , , , , , , , , , , , , , , ,
		•		
: "				
<u> </u>			 	
and the factor of the state of			<u> </u>	
· · · · · · · · · · · · · · · · · · ·			-	· · ·
				· · · · · · · · · · · · · · · · · · ·
		· · · · · · · · · · · · · · · · · · ·		da uit vuittet dat dat de teknis de tradition
			-	
· · · · · · · · · · · · · · · · · · ·			1	
· · · · · · · · · · · · · · · · · · ·				
NAME OF UTILITY CO	NTRACTOR: G	AINES		<u> </u>
			SURVEY AND DRAFTING DIV.	CHECKBOX:. AS-BUILT DATE: . 4/1/20



SHEET INDEX TITLE SHEET WATER EXTENSION PLAN WATER EXTENSION PROFILE



CONTRACT No. 24-4589-D RIVERS CORPORATE PARK SECTION 1 AREA 2 PARCELS A-1 and C-3 HOWARD COUNTY, MARYLAND DEPARTMENT OF PUBLIC WORKS

> c/o COPT DEVELOPMENT SERVICES, LLC. 6711 COLUMBIA GATEWAY DRIVE, SUITE 300 COLUMBIA, MD 21046 Phone: 443-285-5649 Attn.: SEAN MOORE

SEDIMENT CONTROL MEASURES WILL BE IMPLEMENTED IN ACCORDANCE WITH SECTION 219 OF THE SPECIFICATIONS & WITH SITE DRAWINGS SDP-08-092; DRAWINGS FOR SEDIMENT & EROSION CONTROL.

U.S.D.A. NATURAL RESOURCES CONSERVATION SERVICE THIS DEVELOPMENT PLAN IS APPROVED FOR SOIL EROSION AND SEDIMENT CONTROL BY THE HOWARD

DEPARTMENT OF

PUBLIC WORKS HOWARD COUNTY, MARYLAND

... Clara 9/24/08 CHIEF, BUREAU OF UTILITIES

DEPARTMENT OF PLANNING AND ZONING HOWARD COUNTY, MARYLAND

CHIEF, DEVELOPMENT ENGINEERING DIVISION

GLWGUTSCHICK LITTLE &WEBER, P.A. CIVIL ENGINEERS, LAND SURVEYORS, LAND PLANNERS, LANDSCAPE ARCHITECTS 3909 NATIONAL DRIVE - SUITE 250 - BURTONSVILLE OFFICE PARK BURTONSVILLE, MARYLAND 20866 TEL: 301-421-4024 BALT: 410-880-1820 DC/VA: 301-989-2524 FAX: 301-421-4186

DATE 2008 06003 :\CADD\DRAWNGS\06003\WS\06003-FWS-CS.dwq | DES. MBT | DRN. KLP | CHK. CKI

PROFESSIONAL CERTIFICATION HEREBY CERTIFY THAT THESE PLANS WERE PREPARED OR APPROVED BY ME. AND THAT I AM A DULY LICENSED PROFESSIONAL ENGINEER UNDER THE LAWS OF THE STATE OF MARYLAND, LICENSE NO. 12975 EXP. DATE: MAY 26, 2010



TOB & AS-BUILT 11-8-11 rov. to wingle bldg., added FH , rov. quantities 10:27-10

TITLE SHEET

RIVERS CORPORATE PARK

SECTION 1 AREA 2 PARCELS A-1 and C-3 HOWARD COUNTY, MARYLAND ELECTION DISTRICT No. 6

CONTRACT No. 24-4589-D

SHEET 1 OF 3

SCALE

AS SHOWN

DATE 600' SCALE MAP NO. 42 BLOCK NO. 12

TYPE OF BUILDING 2 COMMERCIAL BUILDINGS NUMBER OF UNITS NUMBER OF S.H.C.'s NUMBER OF W.H.C.'s ____2 AREA OF COMMERCIAL LOT/PARCEL 24.84± LITTLE PATUXENT WRP SEWER SHED PUMPING STATION.

RIVERS CORPORATE

VICINITY MAP . I" = 2000'

ADC MAP I

I. APPROXIMATE LOCATIONS OF EXISTING MAINS ARE SHOWN. THE CONTRACTOR SHALL TAKE ALL NECESSARY PRECAUTIONS TO PROTECT EXISTING MAINS AND SERVICES AND MAINTAIN UNINTERRUPTED SERVICE, ANY DAMAGE INCURRED SHALL BE REPAIRED IMMEDIATELY TO THE SATISFACTION OF THE ENGINEER AT THE CONTRACTOR'S EXPENSE.

GENERAL NOTES

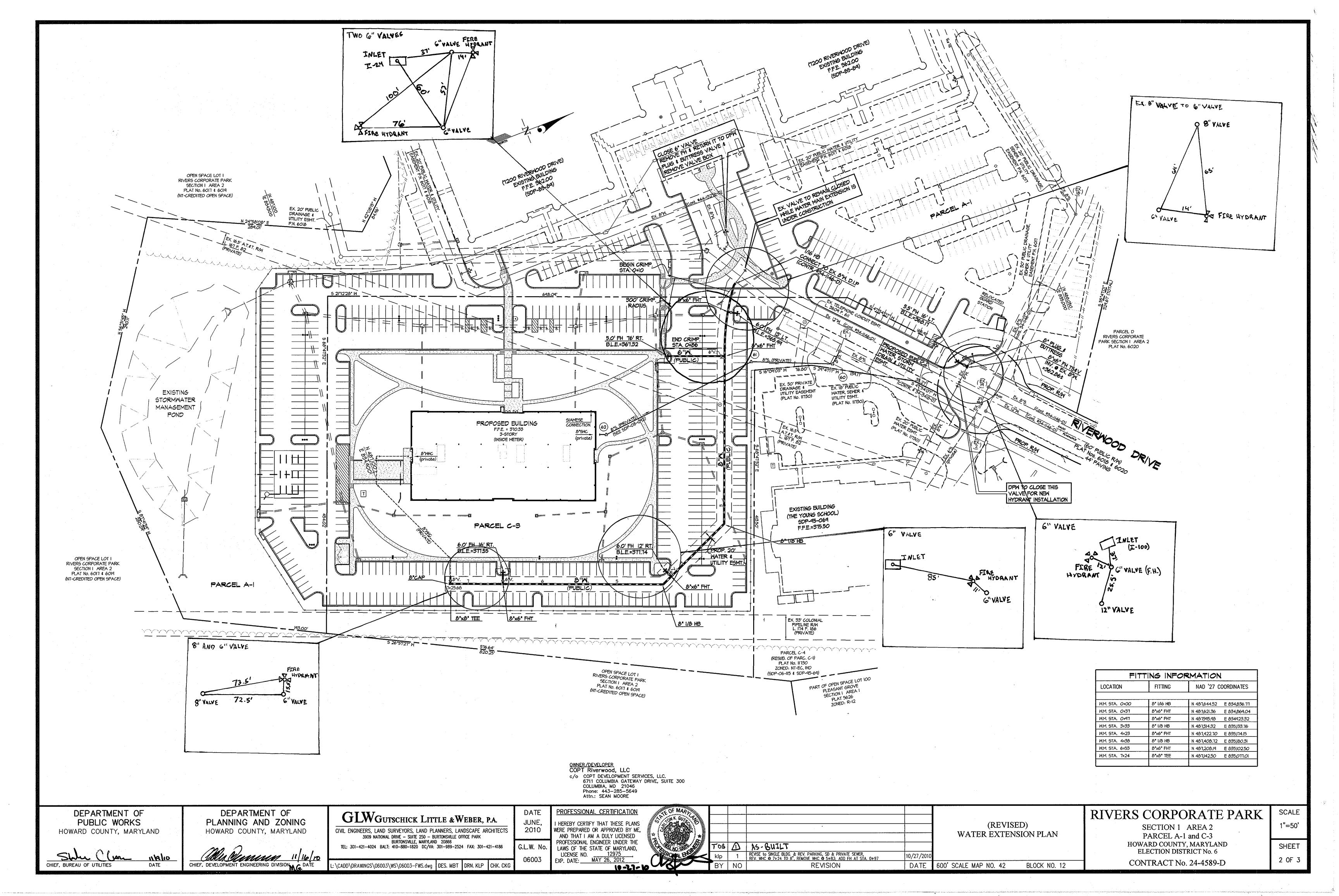
- 2. EXISTING TOPOGRAPHY AND FEATURES WERE DERIVED FROM SDP-95-069, AVAILABLE PUBLIC RECORDS AND FROM SURVEY BY GUTSCHICK, LITTLE & WEBER, P.A. DONE IN JANUARY, 2006.
- 3. HORIZONTAL AND VERTICAL SURVEY CONTROLS:
- THE COORDINATES SHOWN ON THE DRAWINGS ARE BASED ON MARYLAND STATE REFERENCE SYSTEM NAD '83/91 AS PROJECTED BY HOWARD COUNTY GEODETIC CONTROL STATIONS No. 2840 AND No. 1386.
- 4. ALL VERTICAL CONTROLS ARE BASED ON NAVD '88. VERTICAL CONTROLS PROVIDED ON DRAWINGS ARE 2840 \$ 1386.
- 5. ALL PIPE ELEVATIONS SHOWN ARE INVERT ELEVATIONS UNLESS OTHERWISE NOTED ON THE PLANS.
- 6. CLEAR ALL UTILITIES BY A MINIMUM OF 12 INCHES. CLEAR ALL POLES BY 5'-O" MINIMUM OR TUNNEL AS REQUIRED UNLESS OTHERWISE NOTED. THE OWNER HAS CONTACTED THE UTILITY COMPANIES AND HAS MADE ARRANGEMENTS FOR BRACING OF POLES AS SHOWN ON THE DRAWINGS. IN THE EVENT THE CONTRACTOR'S WORK REQUIRES BRACING OF ADDITIONAL POLES, ANY COST INCURRED BY THE OWNER FOR THE BRACING OF ADDITIONAL POLES OR DAMAGES SHALL BE DEDUCTED FROM MONIES OWED THE CONTRACTOR. THE CONTRACTOR SHALL COORDINATE WITH THE UTILITY COMPANIES TO SCHEDULE THE BRACING OF THE POLES.
- 7. FOR DETAILS NOT SHOWN ON THE DRAWING, AND FOR MATERIALS AND CONSTRUCTION METHODS, USE HOWARD COUNTY DESIGN MANUAL, VOLUME IV, STANDARD SPECIFICATIONS AND DETAILS FOR CONSTRUCTION (LATEST EDITION). THE CONTRACTOR SHALL HAVE A COPY OF VOLUME IV ON THE JOB.
- 8. WHERE TEST PITS HAVE BEEN MADE ON EXISTING UTILITIES, THEY ARE NOTED BY THE SYMBOL & AT THE LOCATIONS OF THE TEST PITS. A NOTE OR NOTES CONTAINING THE RESULTS OF THE TEST PIT OR PITS IS INCLUDED ON THE DRAWINGS. EXISTING UTILITIES IN THE VICINITY OF THE PROPOSED WORK FOR WHICH TEST PITS HAVE NOT BEEN DUG SHALL BE LOCATED BY THE CONTRACTOR TWO WEEKS IN ADVANCE OF CONSTRUCTION OPERATIONS AT HIS OWN EXPENSE.
- 9. THE CONTRACTOR SHALL NOTIFY THE FOLLOWING UTILITY COMPANIES OR AGENCIES AT

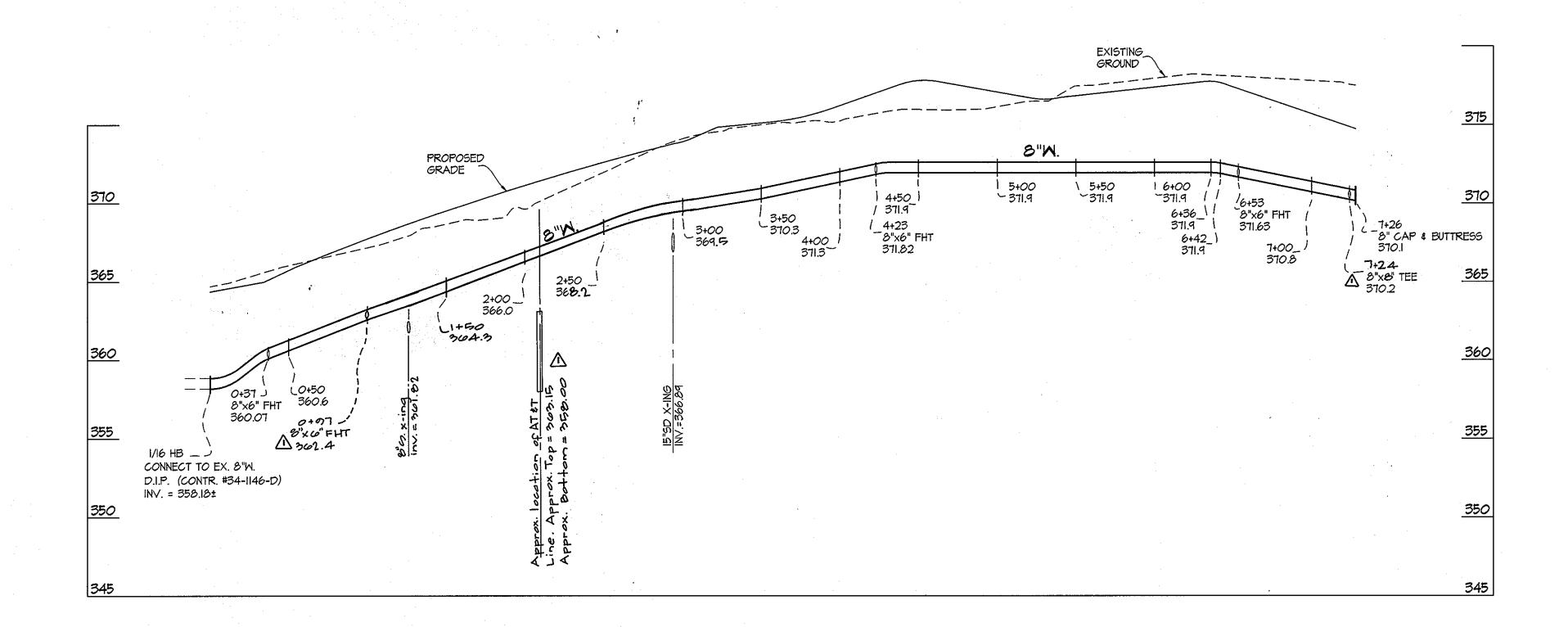
LEAST FIVE WORKING DAYS BEFORE STARTING WORK ON THESE PLANS: 1-800-252-1133 410-850-4620 BGE (CONTRACTOR SERVICES) 410-685-1400 BGE (UNDER GROUND DAMAGE CONTROL) BUREAU OF UTILITIES 410-313-4900 410-795-1390 COLONIAL PIPELINE CO. 1-800-257-7777 MISS UTILITY 410-531-5533 STATE HIGHWAY ADMINISTRATION I-800-743-0033 / 410-224-9210

- IO. TREES AND SHRUBS ARE TO BE PROTECTED FROM DAMAGE TO THE MAXIMUM EXTENT. TREES AND SHRUBS LOCATED WITHIN THE CONSTRUCTION AREA STRIP ARE NOT TO BE REMOVED OR DAMAGED BY THE CONTRACTOR.
- II. THE CONTRACTOR SHALL REMOVE TREES, STUMPS AND ROOTS ALONG THE LINE OF EXCAVATION. PAYMENT FOR SUCH REMOVAL SHALL BE INCLUDED IN THE UNIT PRICE BID FOR CONSTRUCTION OF THE MAIN.
- 12. THE CONTRACTOR SHALL NOTIFY THE BUREAU OF HIGHWAYS, HOWARD COUNTY, AT (410)-313-7450 AT LEAST FIVE WORKING DAYS BEFORE OPEN CUTTING OR BORING/JACKING OF ANY COUNTY ROAD FOR LAYING WATER/SEWER MAINS OR HOUSE CONNECTIONS. THE APPROVAL OF THESE DRAWINGS WILL CONSTITUTE COMPLIANCE WITH DPW REQUIREMENTS PER SECTION 18.114(a) OF THE HOWARD COUNTY CODE.

<u>PART II - WATER</u>

- I. ALL MAINS SHALL BE D.I.P. CLASS 54 UNLESS OTHERWISE NOTED.
- 2. TOPS OF ALL WATER MAINS SHALL HAVE A MINIMUM OF 3'-6" OF COVER UNLESS OTHERWISE NOTED.
- 3. VALVES ADJACENT TO TEES SHALL BE STRAPPED TO TEES.
- 4. ALL FITTINGS SHALL BE BUTTRESSED OR ANCHORED WITH CONCRETE IN ACCORDANCE WITH STANDARD DETAILS UNLESS OTHERWISE PROVIDED FOR ON THE DRAWINGS.
- 5. FIRE HYDRANTS SHALL BE SET TO THE BURY LINE ELEVATIONS SHOWN ON THE DRAWINGS. ALL FIRE HYDRANTS SHALL BE RESTRAINED AND BUTTRESSED OR ANCHORED WITH CONCRETE IN ACCORDANCE WITH THE STANDARD DETAILS. THE SOIL AROUND THE FIRE HYDRANT SHALL BE COMPACTED IN ACCORDANCE WITH SECTION 1000 AND 1005 OF THE STANDARD SPECIFICATIONS.
- 6. THE CONTRACTOR SHALL NOT OPERATE ANY WATER MAIN VALVES ON THE EXISTING WATER SYSTEM. 7. ALL WATER HOUSE CONNECTIONS SHALL BE FOR INSIDE METER SETTING UNLESS OTHERWISE NOTED ON PLANS OR IN SPECIFICATIONS.
- 8. FOR SPRINKLER SYSTEM FOR ALL TOWN HOMES OR MULTI-FAMILY DWELLING UNITS SHOULD HAVE A MINIMUM OF I' CONNECTION WITH A 3/4" METER.
- PART III SEWER I. ALL SEMER MAINS SHALL BE D.I.P. OR P.V.C. UNLESS OTHERWISE NOTED.
- 2. ALL MANHOLES SHALL BE 4'-O" INSIDE DIAMETER UNLESS OTHERWISE NOTED.
- 3. FORCE MAINS SHALL BE D.I.P. ONLY.
- 4. MANHOLES SHOWN WITH THE 12" AND 16" WALLS ARE FOR BRICK MANHOLES ONLY.
- 5. MANHOLES DESIGNATED W.T. IN PLAN AND PROFILE SHALL HAVE WATERTIGHT FRAME AND COVER, STANDARD DETAIL 65.52. WHERE WATERTIGHT MANHOLE FRAMES AND COVERS ARE USED, SET TOP OF FRAME 1'-6" ABOVE FINISHED GRADE UNLESS OTHERWISE NOTED ON THE DRAWINGS.
- 6. HOUSE(S) WITH THE SYMBOL "C.N.S." INDICATES THE CELLAR CANNOT BE SERVED.





OWNER/DEVELOPER
COPT Riverwood, LLC
c/o COPT DEVELOPMENT SERVICES, LLC.
6711 COLUMBIA GATEWAY DRIVE, SUITE 300
COLUMBIA, MD 21046
Phone: 443-285-5649
Attn.: SEAN MOORE

DEPARTMENT OF PUBLIC WORKS HOWARD COUNTY, MARYLAND

DATE NA. L: \CADD\DRAWNGS\06003\WS\06003-FWS.dwg DES. MBT DRN. KLP CHK. CKC


DEPARTMENT OF PLANNING AND ZONING HOWARD COUNTY, MARYLAND

10/3/08

GLWGUTSCHICK LITTLE &WEBER, P.A. CIVIL ENGINEERS, LAND SURVEYORS, LAND PLANNERS, LANDSCAPE ARCHITECTS
3909 NATIONAL DRIVE – SUITE 250 – BURTONSVILLE OFFICE PARK
BURTONSVILLE, MARYLAND 20866
TEL: 301-421-4024 BALT: 410-880-1820 DC/VA: 301-989-2524 FAX: 301-421-4186

DATE SEPT., 2008 G.L.W. No.

PROFESSIONAL CERTIFICATION I HEREBY CERTIFY THAT THESE PLANS
WERE PREPARED OR APPROVED BY ME,
AND THAT I AM A DULY LICENSED
PROFESSIONAL ENGINEER UNDER THE
LAWS OF THE STATE OF MARYLAND,
LICENSE NO. 12975
EXP. DATE: MAY 26, 2010 06003



WATER EXTENSION PROFILES

BLOCK NO. 12

RIVERS CORPORATE PARK SECTION 1 AREA 2

PARCEL A-1 and C-3 HOWARD COUNTY, MARYLAND ELECTION DISTRICT No. 6 CONTRACT No. 24-4589-D

SHEET 3 OF 3

1" = 50' VERT. 1" = 5' HORZ.