HOWARD COUNTY DEPARTMENT OF PLANNING AND ZONING

Æ

3430 Court House Drive

Ellicott City, Maryland 21043

410-313-2350 Voice/Relay

Amy Gowan, Director

FAX 410-313-3467

January 7, 2020

7040 Elm Avenue, LLC. 7040 Elm Avenue Elkridge, MD 21075

RE: WP-20-058 Lennox Park – Lots 594-599

Dear Applicant:

This is to advise you that your original Alternative Compliance plan exhibit was approved on January 3, 2020 and will be kept on file with this Department (DPZ). You may order copies of this plan at the public service desk of the Department of Planning and Zoning, Monday thru Thursday, 8:00 a.m. to 5:00 p.m. and Friday 8:00 a.m. to 3:00 p.m.

Within 1 year of signature approval of the Alternative Compliance plan exhibit original (on or before January 3, 2021), the developer shall apply to the Department of Inspections, Licenses and Permits for building permits to initiate construction on the site. All permits for this development shall be applied for within 2 years of signature approval (on or before January 3, 2022).

Please be advised that the Department of Inspections, Licenses and Permits may not formally accept your building permit application until you have submitted 2 complete sets of the signed plan exhibit. Contact the Department of Inspections, Licenses and Permits at 410-313-2455 for more information.

If you have any questions, please contact Justin Schleicher at (410) 313-2350 or email at <u>ischleicher@howardcountymd.gov</u>.

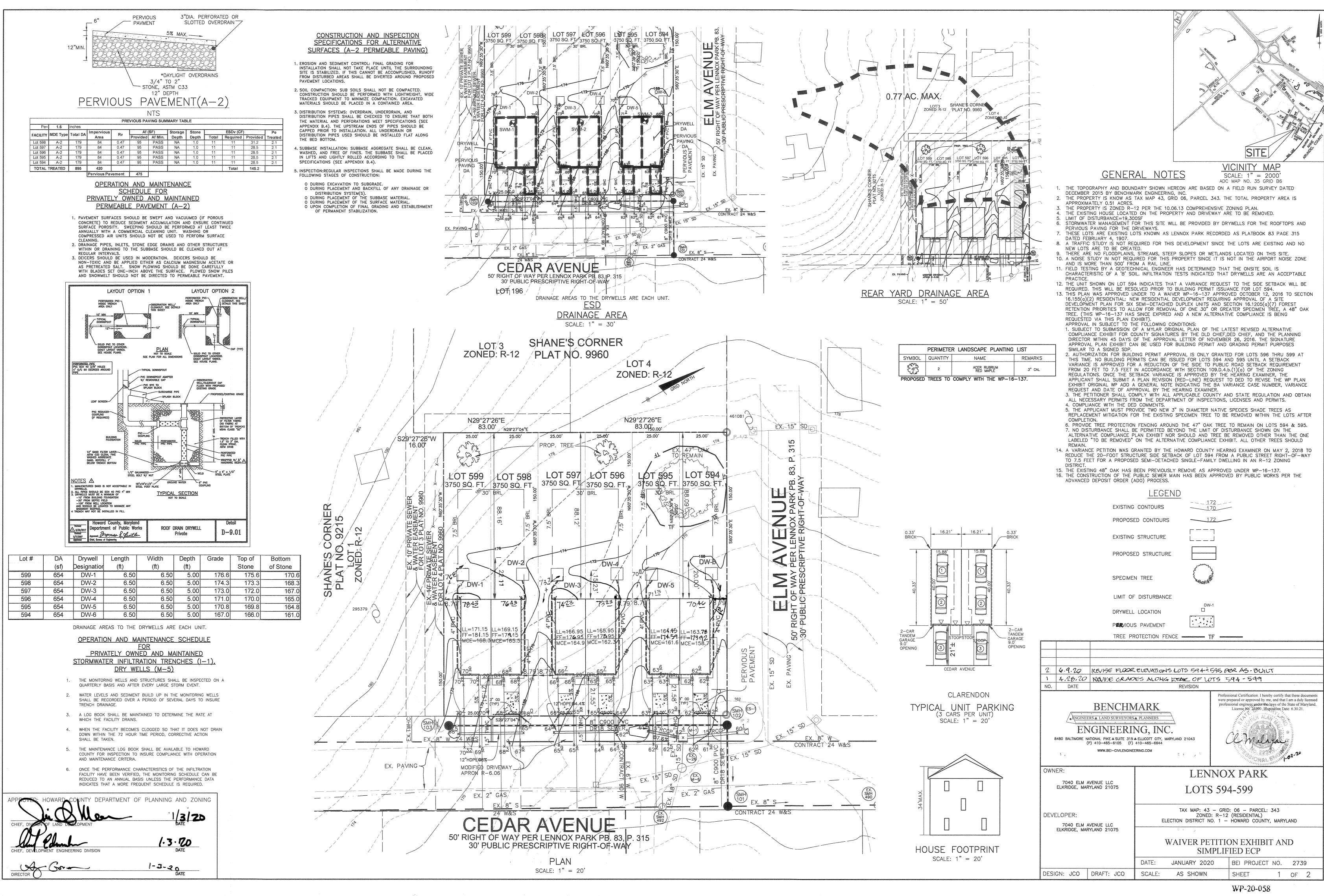
Sincerely. 1 02

Jill Manion, Acting Chief Division of Land Development

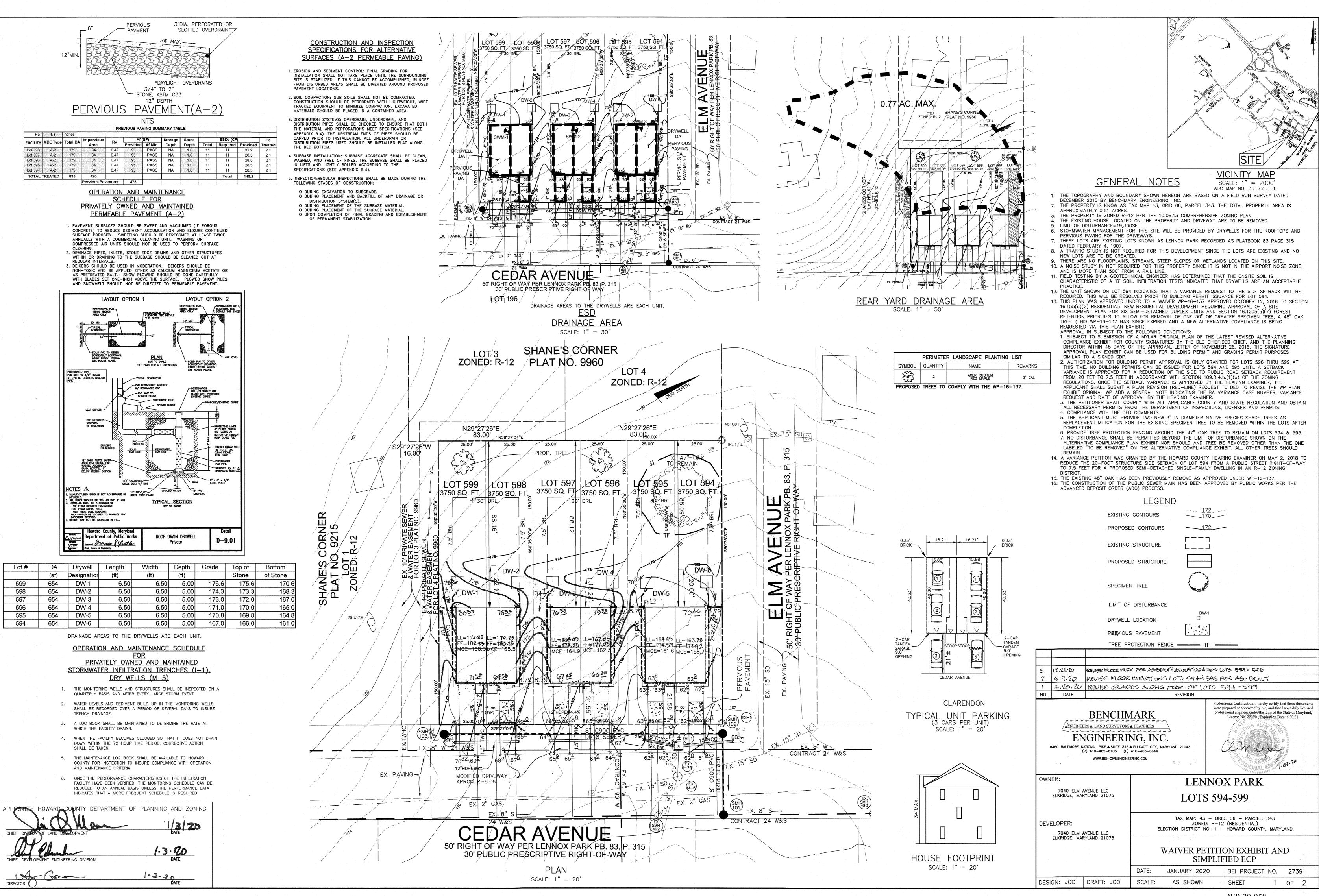
KS/JS

CC:

Research Bob Frances, Plan Review Division, DILP Benchmark Engineering



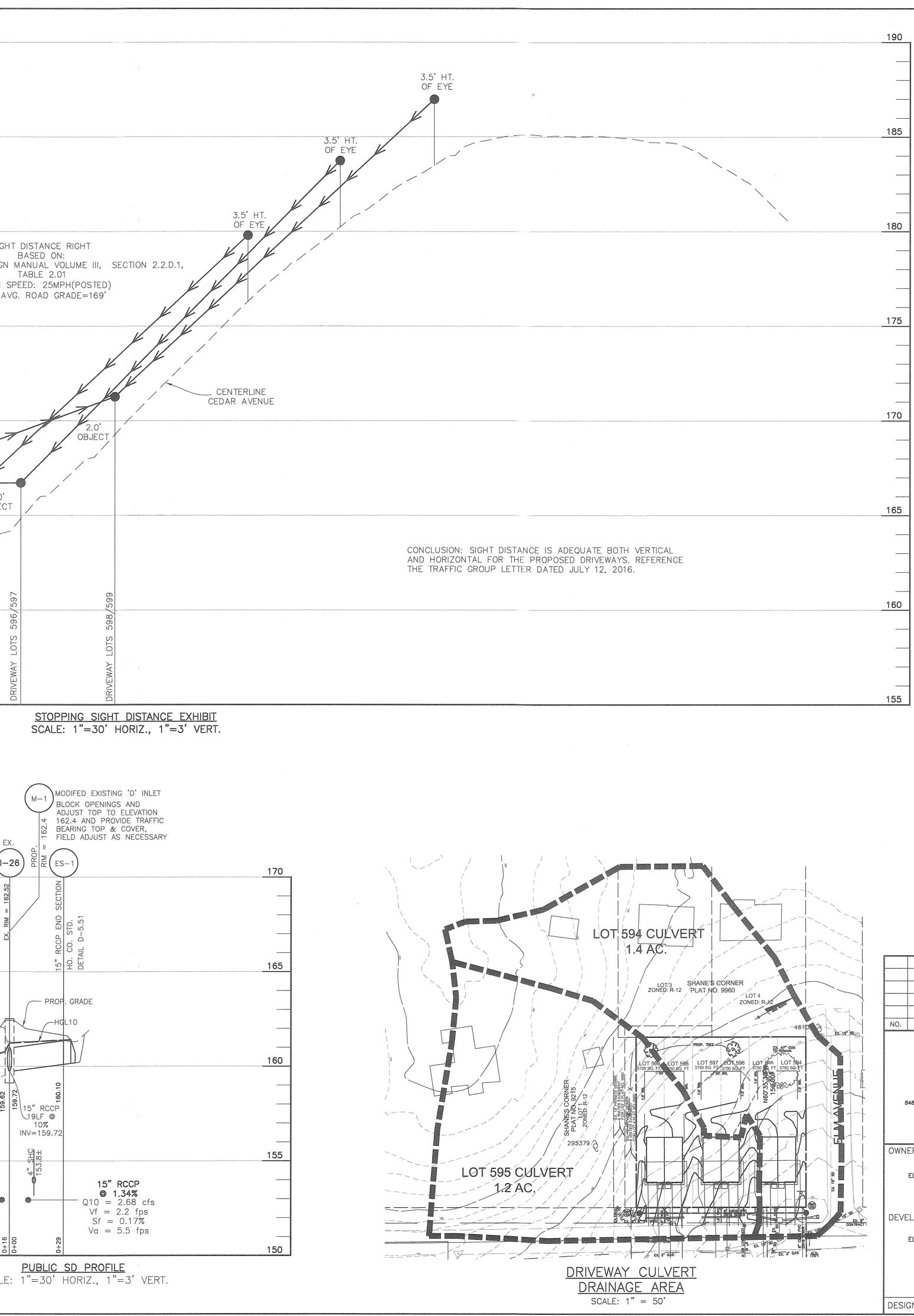
PERIMETER LANDSCAPE PLANTING LIST					
QUANTITY	NAME	REMARKS			
2	ACER RUBRUM RED MAPLE	3" CAL			
TREES TO	COMPLY WITH THE WP-16	-137.			



WP-20-058

190			
·			
· · · ·			•
180	~~~~~~~~~~~~~~~~~~~~~~~~~~~~~~~~~~~~~~~		
	SIGHT DISTANC BASED O HOWARD COUNTY DESIGN MANUAL	N: /OLUME III, SECTION 2.2.D.1,	SIGH HOWARD COUNTY DESIGN
	TABLE 2. DESIGN SPEED: 25M 7.0% AVG. ROAD C	APH(POSTED)	DESIGN S 7.5% AN
 		1	
	3.5' HT. OF EYE	AVENUE	
		ELM AN	
			·
	$\mathbf{x}_{\mathbf{x}}$		
		3.5' HT. OF EYE	
		3.5' HT. OF EYE	2.0' OBJEC
			2 0'
			2.0' OBJECT
			2/594
			LOTS 595,
 155			DRIVEWAY
ан сайта сайта К			
			170 EX. EX. EX. EX.
J			162.52
			۵۵۵۵ 165
	, ,		EX. GROUND
	·		160
, ,			159.62
			155
	· · · · · · · · · · · · · · · · · · ·		EX.15" RCCP
APPROVED: HOWARFOUNTY DEPARTME	NT OF PLANNING AND ZONING		@ 3.88% Q10 = 4.95 cfs Vf = 4.0 fps Sf = 0.59%
CHIEF, DUISION OF LAND DEVELOPMENT			Va = 9.7 fps
CHIEF, DEVELOPMENT ENGINEERING DIVISION			SCALE
DIRECTOR GM-	1- 3- 20 DATE		

J:\2739 Elm\dwg\8000V3.dwg, 1/3/2020 2:31:48 PM



R-12				· · · · · · · · · · · · · · · · · · ·					
-4610 	NO. DATE	NO. DATE REVISION							
	BENCHNARK • MGINEERS & LAND SURVEYORS & PLANNERS • MGINEERS & MGINE		were prepared c	Professional Certification. I hereby certify that these documents were prepared or approved by me, and that I am a duly licensed professional engineer under the laws of the State of Maryland, License No. 22390 Chair and Date; 6.30.21.					
	OWNER:	OWNER:			LENNOX PARK				
AB BE 2' CAS		AVENUE LLC RYLAND 21075			5 594-5			14 17	
	DEVELOPER: 7040 ELM AVENUE LLC ELKRIDGE, MARYLAND 21075		TAX MAP: 43 – GRID: 06 – PARCEL: 343 ZONED: R–12 (RESIDENTIAL) ELECTION DISTRICT NO. 1 – HOWARD COUNTY, MARYLAND						
			WAIVER PETITION EXHIBIT AND SIMPLIFIED ECP						
			DATE:	JANUARY 202	0 BEI	PROJECT NO).	2739	3
	DESIGN: JCO	DRAFT: JCO	SCALE:	AS SHOWN	SHE	ET 2	2 (OF	2
					WF	P-20-058			