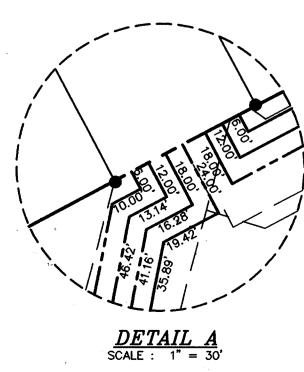
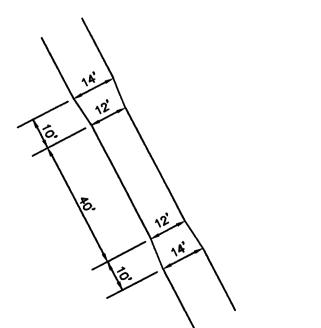




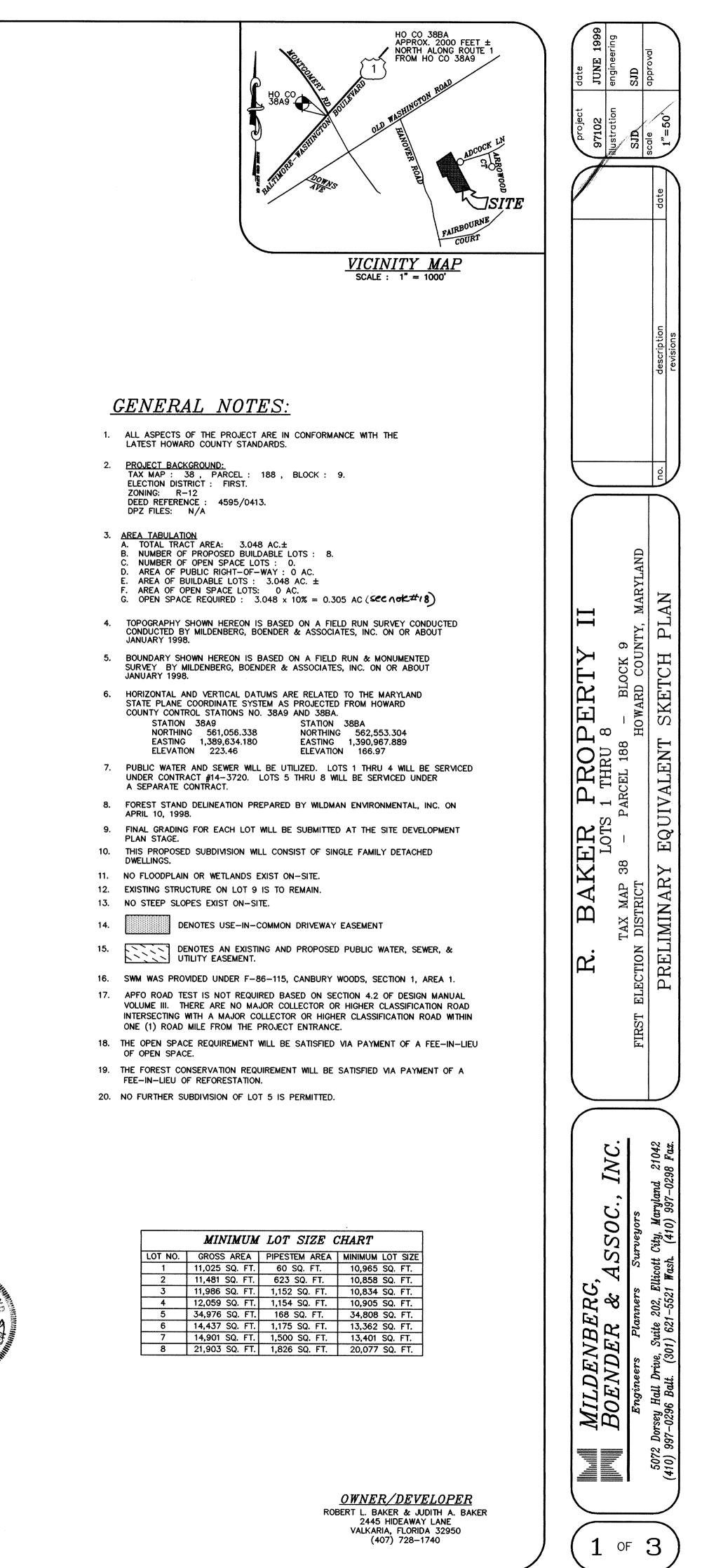
a and a second second

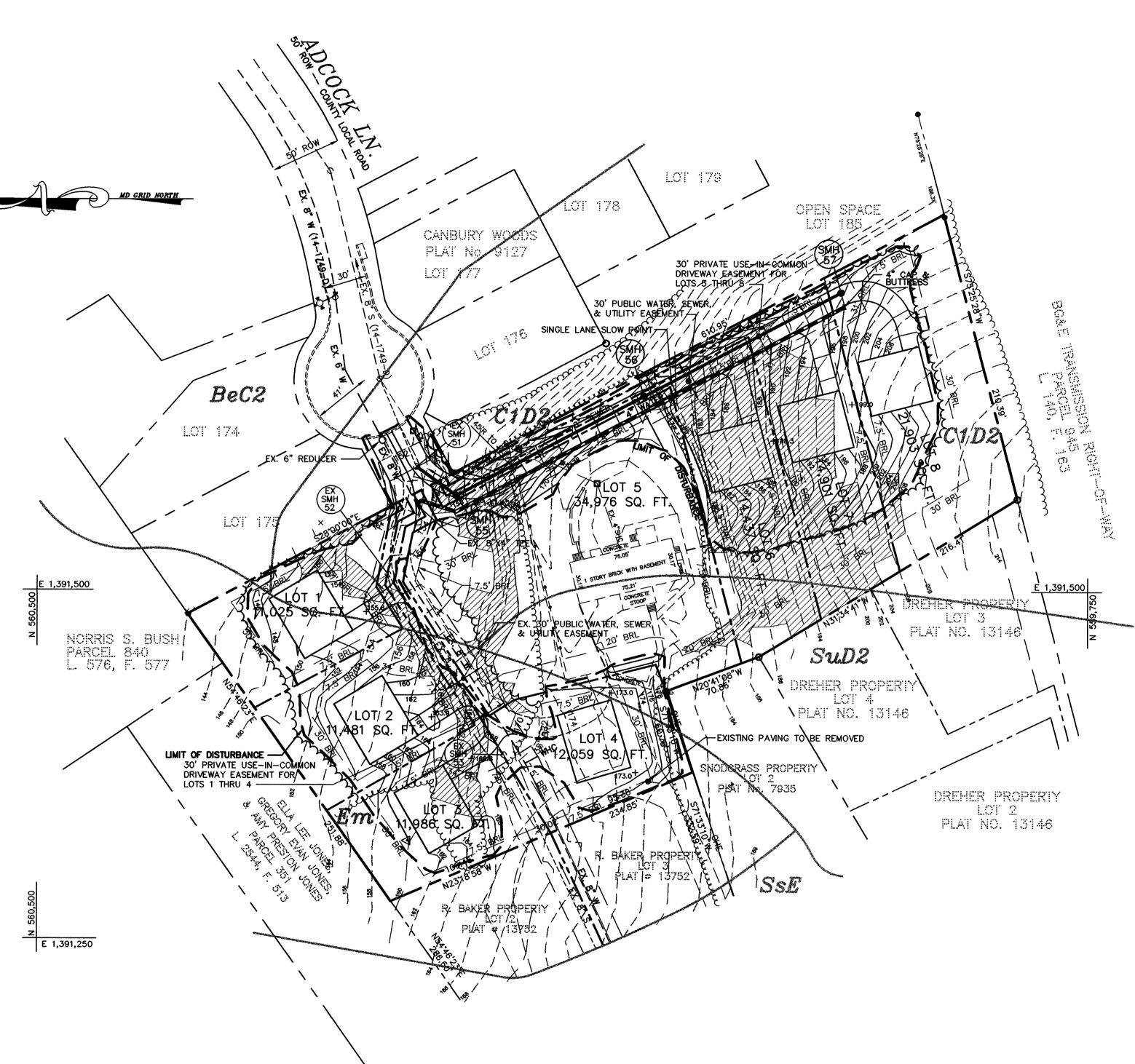
<u>LE'GE'N</u>	<u>D</u>	
	EDGE OF GRAVEL	
	OVERHEAD ELEC.	
	CLEAN OUT	
——————————————————————————————————————	FENCE	
	WOODLINE	
•	IRON ROD FOUND	
\bigcirc	IRON PIPE FOUND	TENTATIVELY APPROVED DEPT. OF PLANNING AND
	TRAVERSE	ZONING OF
Ö	WATER METER	HOWARD COUNTY
₽₽₽4	FIRE HYDRANT	PLANNING DIRECTOR DATE
S	SANITARY SEWER MANHOLE	/ FRAINING DIRECTOR






SINGLE LANE SLOW POINT DETAIL SCALE : 1'' = 30'







SOILS DESCRIPTION


 SYMBOL
 DESCRIPTION


 BeC2
 BELTSVILLE SILT LOAM, 5 TO 10% SLOPES, MODERATELY ERODED - TYPE C

 CID2
 CHILLUM GRAVELLY LOAM, 15 TO 25% SLOPES, MODERATELY ERODED - TYPE B

 Em
 ELKTON SILT LOAM - TYPE C/D

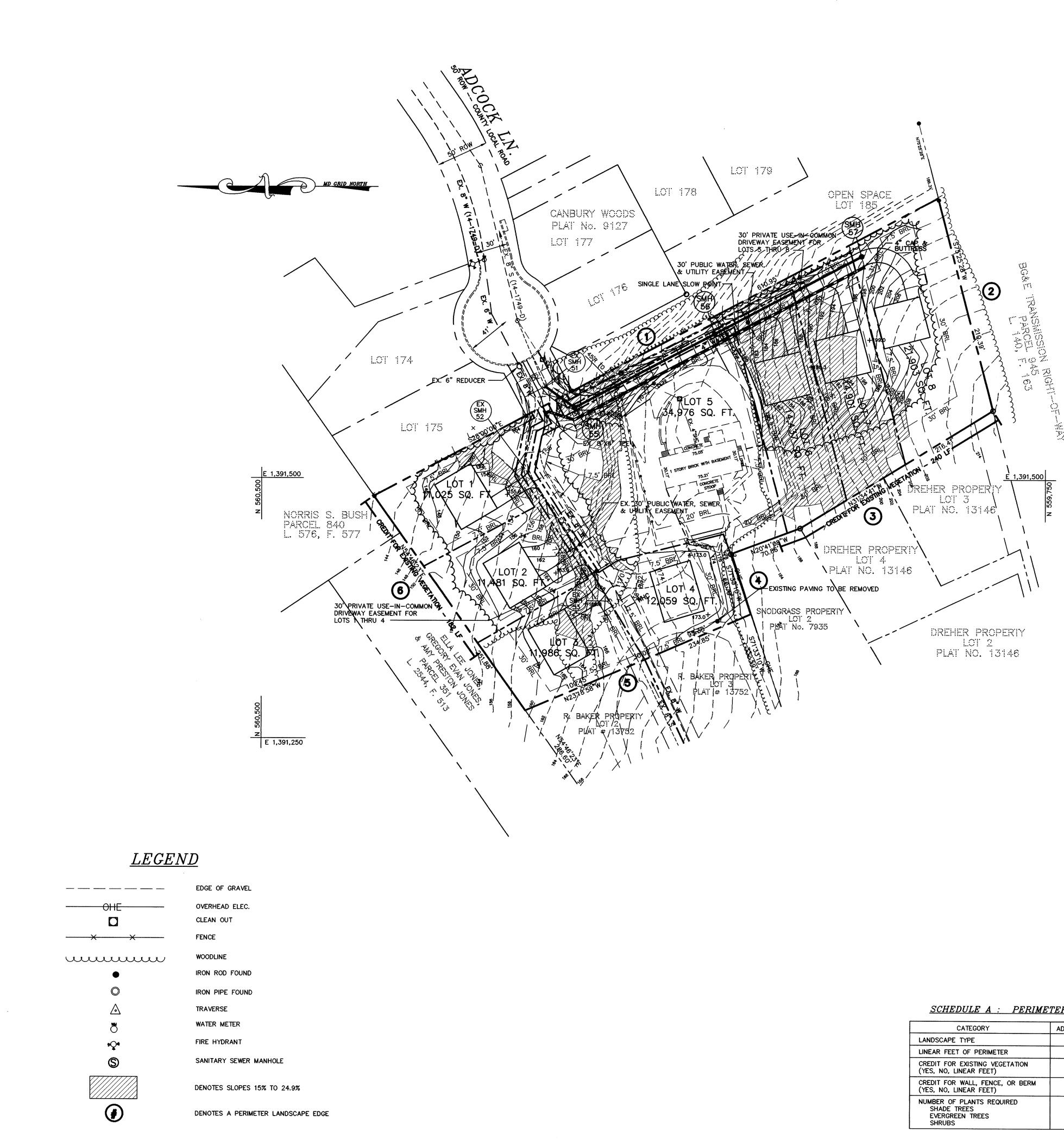
 SuD2
 SUNNYSIDE FINE SANDY LOAM, 5 TO 15% SLOPES, MODERATELY ERODED - TYPE B





OWNER/DEVELOPER ROBERT L. BAKER & JUDITH A. BAKER 2445 HIDEAWAY LANE VALKARIA, FLORIDA 32950 (407) 728-1740

NOTE: THIS DRAWING IS TO BE USED FOR GRADING PLAN PURPOSES ONLY.



-

SCHEDULE A : PERIMETER LANDSCAPED EDGE

CATEGORY	ADJACENT TO PERIMETER PROPERTIES
LANDSCAPE TYPE	A (PERIMETERS 1 TO 6)
LINEAR FEET OF PERIMETER	1606.12 LF
CREDIT FOR EXISTING VEGETATION (YES, NO, LINEAR FEET)	YES, 632.39 LF OF EXISTING TREES
CREDIT FOR WALL, FENCE, OR BERM (YES, NO, LINEAR FEET)	NO
NUMBER OF PLANTS REQUIRED SHADE TREES EVERGREEN TREES SHRUBS	17 SHADE TREES 0 EVERGREEN TREES 0 SHRUBS

NOTE: THIS DRAWING IS TO BE USED FOR LANDSCAPE PLAN PURPOSES ONLY.

<u>NOTES:</u>

- THIS PLAN HAS BEEN PREPARED IN ACCORDANCE WITH THE PROVISIONS OF SECTION 16.124 OF THE HOWARD COUNTY CODE AND THE LANDSCAPE MANUAL
- 2. FINANCIAL SURETY FOR THE REQUIRED LANDSCAPING IS THE DEVELOPER'S RESPONSIBILITY AS PART OF THE DPW DEVELOPERS AGREEMENT. 3. STORMWATER MANAGEMENT LANDSCAPE BUFFERING IS NOT REQUIRED. NO STORMWATER MANAGEMENT IS BEING PROPOSED ON-SITE.

<u>PERIMETER</u> PERIMETER 1 DRIVEWAYS/ENTRANCES – 50 LF	<u>EDGE_TYPE</u> N/A
SFD TO SFD — 560.95 LF 1 SHADE TREE / 60 LF 10 PERIMETER 2	A
OS/SFD TO SFD - 210.39 LF EXISTING TREES TO REMAIN	Α
PERIMETER 3 SFD TO SFD - 240 LF EXISTING TREES TO REMAIN	A
SFD TO SFD — 47.27 LF 1 SHADE TREE / 60 LF 1	Α
PERIMETER 4 SFD TO SFD — 60.78 LF 1 SHADE TREE / 60 LF 1	A
PERIMETER 5 SFD TO SFD — 234.85 LF 1 SHADE TREE / 60 LF 4	A
PERIMETER 6 SFD TO SFD — 182 LF EXISTING TREES TO REMAIN	A
SFD TO SFD 69.88 LF 1 SHADE TREE / 60 LF 1	Α
TOTAL PLANTING OBLIGATIONSHADE TREES17EVERGREEN TREES0SHRUBS0	



TENTATIVELY APPROVED DEPT. OF PLANNING AND ZONING HOWARD COUNTY 199 PLANNING DIRECTOR DATE

OWNER/DEVELOPER ROBERT L. BAKER & JUDITH A. BAKER 2445 HIDEAWAY LANE VALKARIA, FLORIDA 32950 (407) 728-1740

SP.99.10