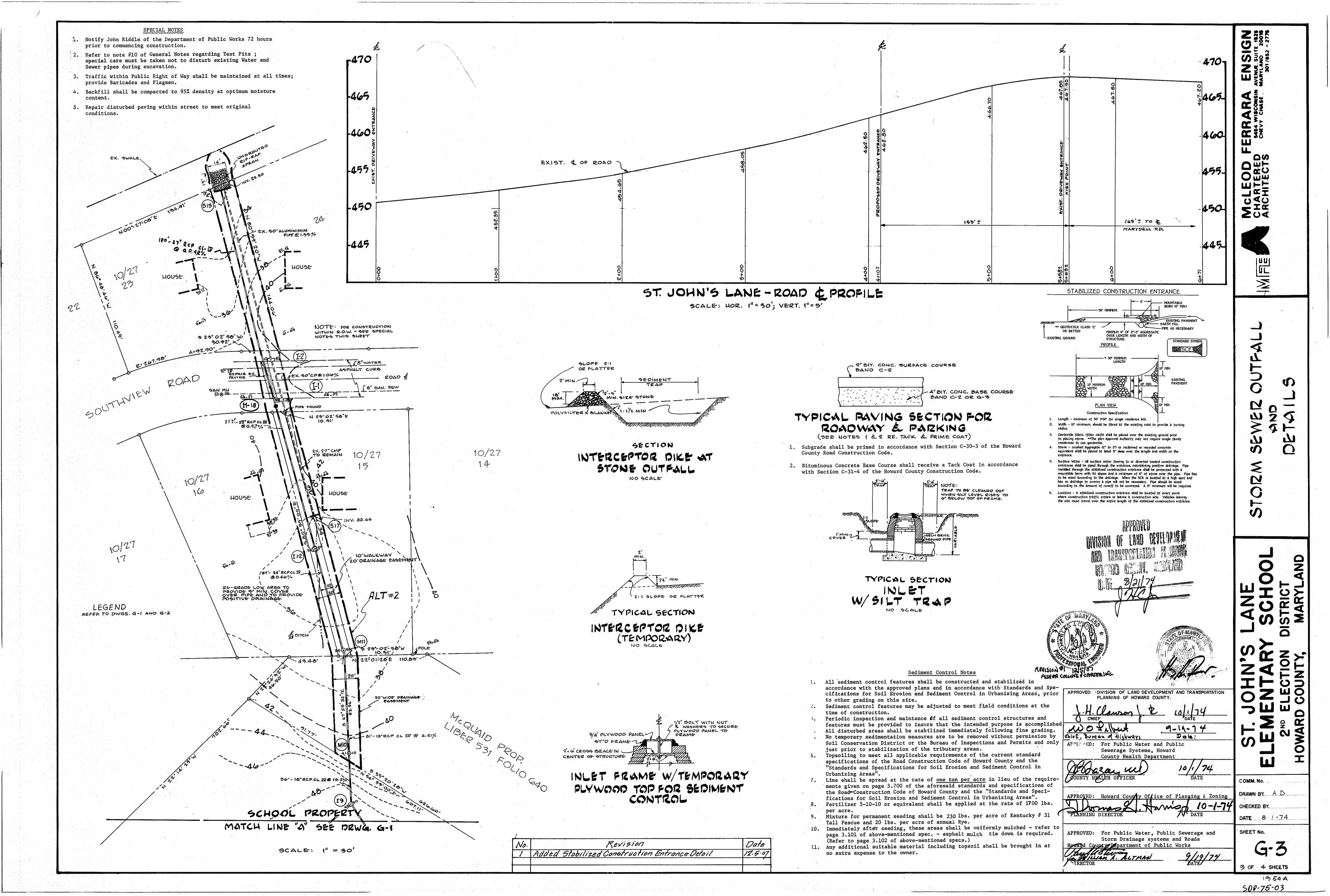
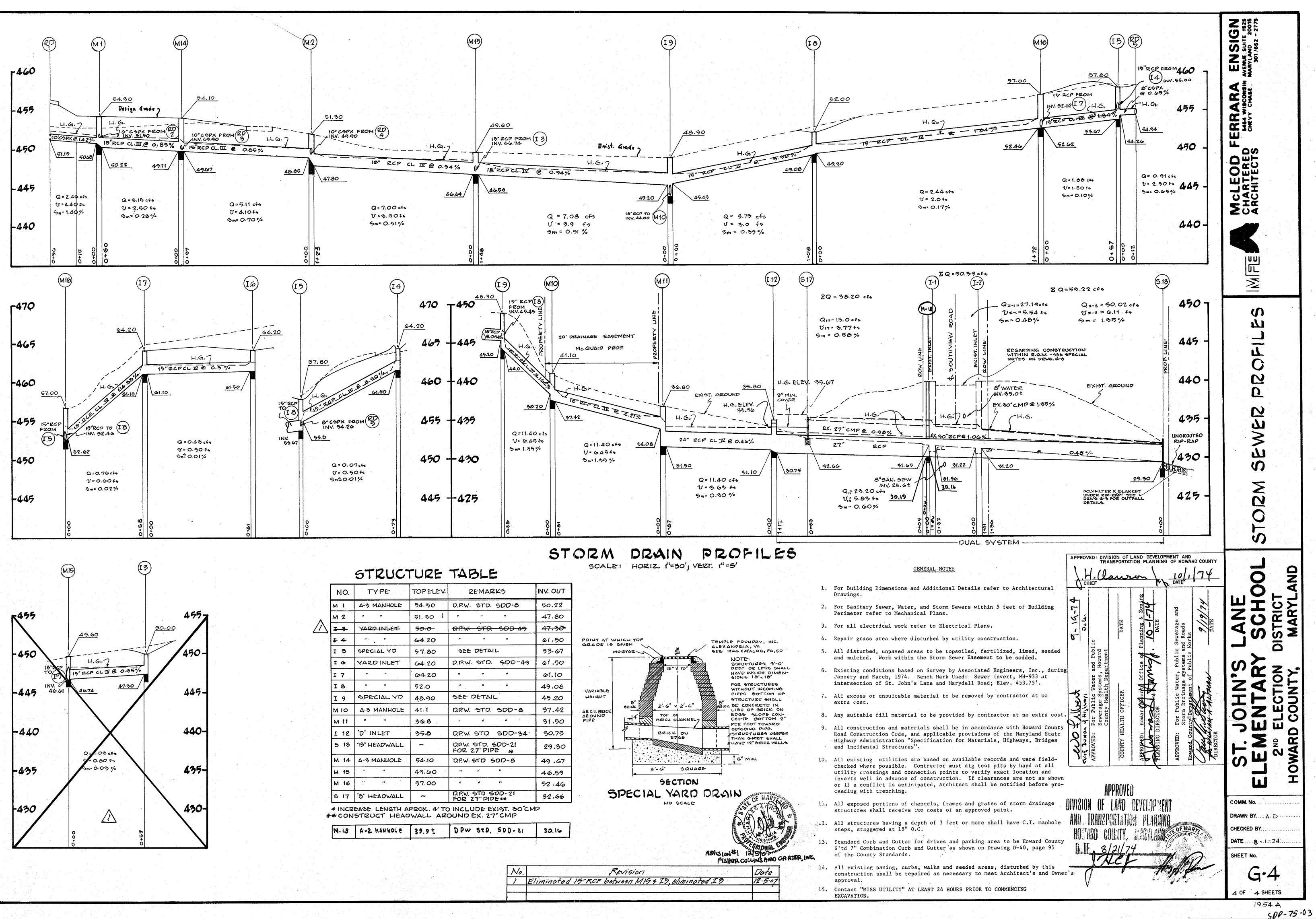
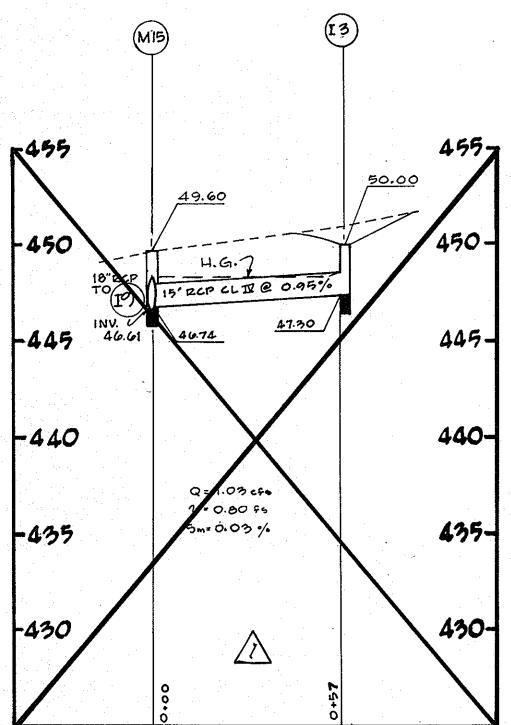


No. Revision Dote Added bldg addition, ploy area, const. seg. notes, S.F. L.O.D. & grading 12. 4. 07 2 ADDED SHC TO NEW BUILDING ADDITION 2/7/08 2 38 SITE ERR 00 McLEOD CHARTEREE ARCHITECT VICINITY MAP NO SCALE Legend EXISTING DUILDINGS PROPOSED NEW ADDITIONS \ge EXISTING CONTOURS -- 452--XISTING SPOT GRAD 25 EGIGN SPOT GRAD PROPERTY LINE IMIT OF GRADING _____ DLAN لب NEW CONC. WALK OR SLAD 120 TEMP. EARTH INTERCEPTOR DIKE SEE DETAIL G-3 TEMP. STONE INTERCEPTOR DIKE SEE DETAIL G-3 202 APPROVEL _ _ _ _ (り 50 TEMP. SILT TRAP SEE DETAIL G-3 1 TRAP TRAP FOR STRUCTURE SEE DETAIL G-3 2 <u>D</u>NP 8/2// CAP FOR STRUCTURE SEE DETAIL G-3 CONSTRUCTION SCHEDULE 4 1. Install Dikes and construct Traps S 2. Strip Topsoil 3. Commence grading operations. 4. Install Curb and Gutters and Storm Drains. 5. Repair Dikes and Traps where disturbed by Curb or Storm Drain Construction. AND 6. Install Bituminous Concrete Base Course Õ 12⁸ PINE at paved areas. 7. Fine grade; fertilize, lime, sod and mulch all disturbed unpaved areas. 0 STRICT MARYL I. 8. Remove Sediment Traps and Dikes and stabilize disturbed areas. Z C Inspection/Survey Division must be contacted 48 hours prior to construction. Call at 4 S 465-5000 Extension 296 or 297. ō APPROVED: For Public Water and Public Ϋ́ς Ϋ́ς S Sewerage Systems, Howard County Health Department Z HO $\odot \supset$ ШŌ 2 C ce of Planning & Zoning 10-1-74 R A APPROVED: For Public Water, Public Sewerage and Howard County Department of Public Works S O 9/19/74 DIRECTOR chief Durban of Hiskways 9-19-74 4 COMM. No. Dale DEVELOPER'S CERTIFICATION CHECKED BY . "I certify that all development and/or construction will be done according to this plan of development and plan for Erosion and Sediment Control and I also authorize periodic on-site inspection by the Howard County Soil Conservation District or their authorized DATE 8-1-74 SHEET No. agents, as are deemed necessary." Deviation from this plan will SSIONAL EN HER COLLINGANOCARTER INC. not be made unless authorized by the Howard Soil Conservation District. G-2 REVISION 12/4/07 4 SHEETS OF 1954 A SOP-75-03







	· .	5TRUCT	
	NO.	TYPE	TOP
	MI	A-3 MANHOLE	54.
	M 2	2) at	51.3
Δ		YARD INLET	50.
	± 4	, et	604 .
	I 5	SPECIAL YD	57.
	IG	YARDINLET	6 4.
	I 7	19 34	64.
	IB	3a 61	52.
	I 9	SPECIAL YD	48.
	M 10	A-3 MANHOLE	41.
•	Mit	II U	36.
	I 12	D' INLET	35
	5 13	"B" HEADWALL	~
	M 14	A-3 MANHOLE	54
	M 15	16 s.B	49.
	M 16	49 pt	57.
	5 17	B. HEADWALL	~
* INCREASE LENGTH APROX ** CONSTRUCT HEADWAL			
	M.13	A-2 HANHOLE	39.
			•