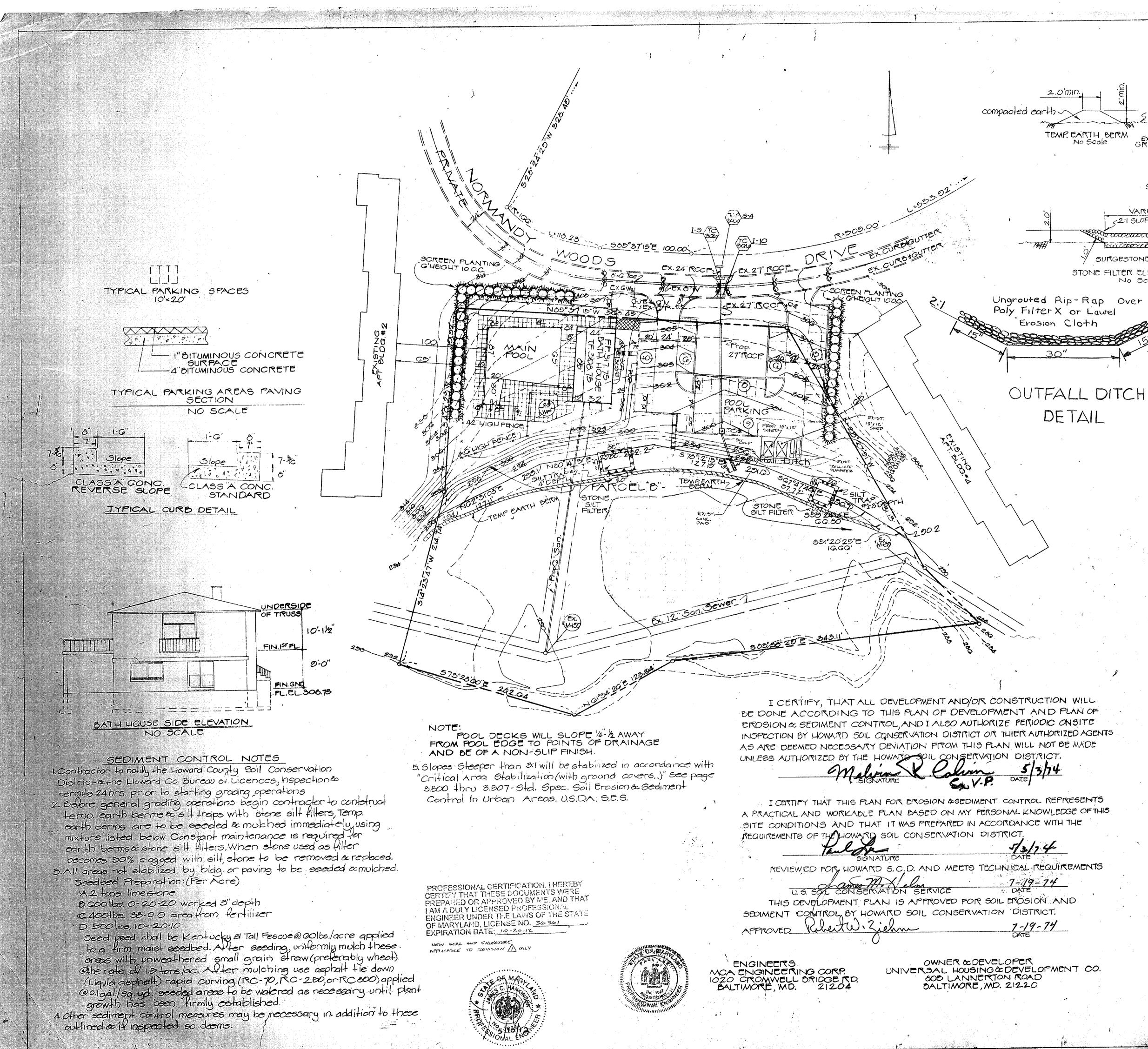


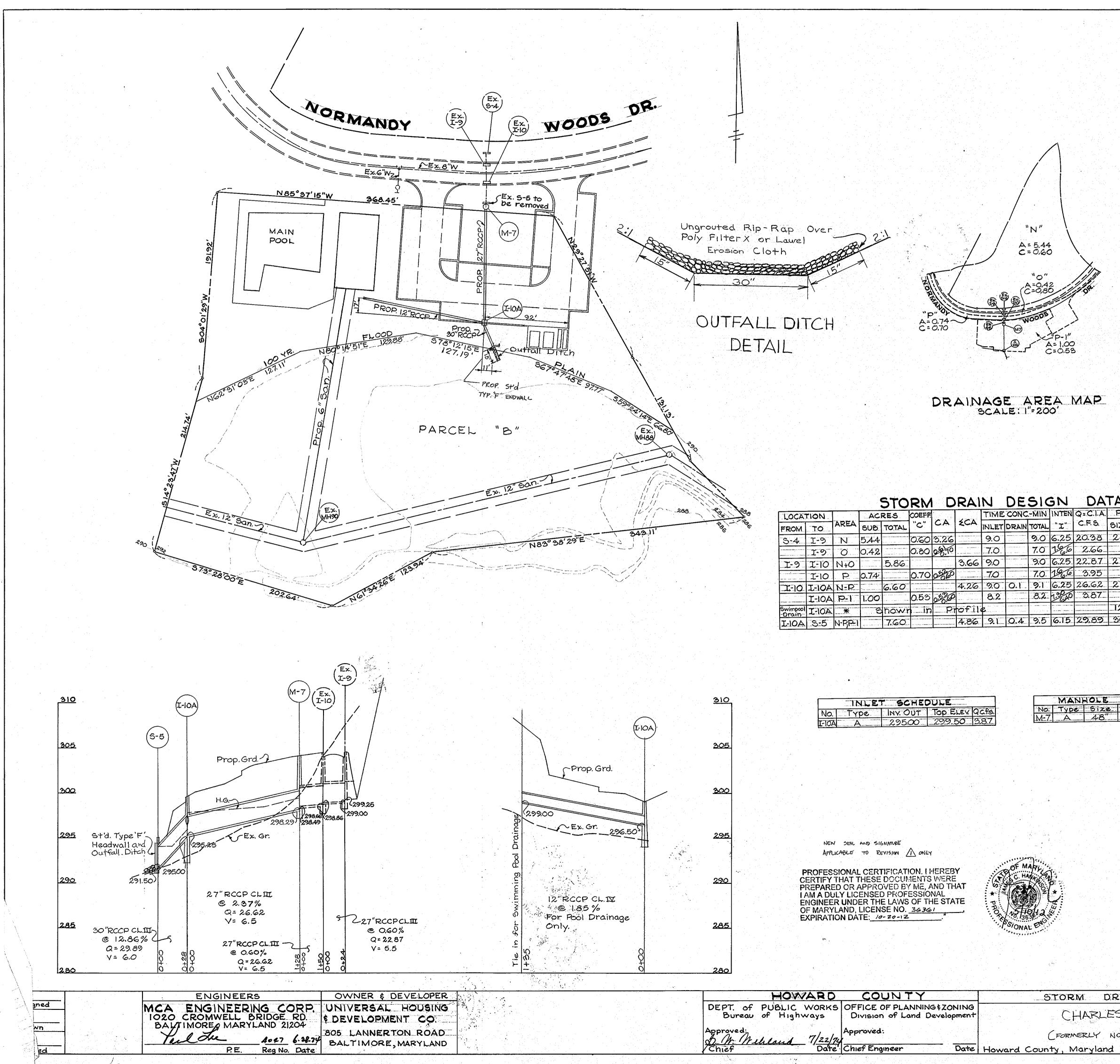
OLPERICI MD. RTE 99 NORMANDY WOODS DR. Ungrouted Rip-Rap Over Poly FilterX or Laurel Erosion Cloth 30' LOCATION MAP Scole: 1=2000 OUTFALL DITCH DETAIL NOTES 1.Existing Zoning of Tract = IRA-1, 2. Tax Map "18". 3. Existing Use of Tract "No Use." 4. Proposed Use of Tract "Swimming Pool." 5. Total Area of Tract = 4.4321 Ac. ±=193,062.5Q.FT. 6. Proposed Parking Spaces = 52 Spaces 7. Denotes number of parking Spaces 0. 1 tect of deck shall be provided behind diving board 0. 12" Chain Link Fence around Wading Pool 10. 6' Chain Link Fence around Pool Area. APPROVED FOR PUBLIC WATER AND PUBLIC SEWERAGE SYSTEMS, HOWARD COUNTY HEALTH DEPARTMENT / APPROVED : HOWARD COUNTY OFFICE OF PLANNING AND ZONING 7/29/74 CHIE TRANSPORTATION ANNING APPROVED: FOR PUBLIC WATER, PUBLIC SEWERAGE AND STORM DRAIN SYSTEMS AND ROADS HOWARD CO. DEPARTMENT OF PUBLIC WORKS Will. -Altr 1/23/14 DATE B. M. Wehland. CHIEF, BUREAU OF HIGHWAYS 7/22/14 DATE APPROVED PLANNING BOARD OF HOWARD COUNTY SWIMMING POOL SITE DEVELOPMENT PLAN CHARLESTON PLACE APARTMENTS, SECTION ONE (FORMERLY NORMANDY WOODS APT., SECTION ONE) US. ROUTE 40 \$NORMANDY WOODS DRIVE ELECTION DISTRICT 2 HOWARD CO. MD. SCALE: 1'=50' APRIL 23,1974 HOWARD CO. MD. SHOW ENISTING CONCRETE PAD, DUMPSTERS, EXISTING SHED AND PROPOSED SHED. REVISE PARKING COUNT. 4/24/12 REVISION DATE No. J.O. 73021 SDP 74-76





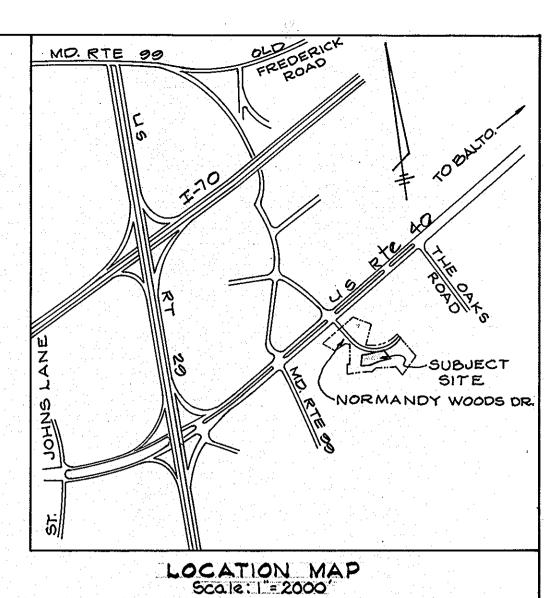
Equivalent -SUBJECT keyed into exan SITE STONE FILTER & SILT TRAP COMBINATION IORMANDY WOODS DR VARIES EMP. EARTH BERM - EX. GRD. SURGESTONE LOCATION MAP Scole:1=2000 STONE FILTER ELEVATION VIEW No Scale NOTES 1. Existing Zoning of Tract = IRA-1. 2. Tax Map "18" 3. Existing Use al Tract 'No Use" 4. Proposed Use of Tract "Swimming Pool" 5. Total Area of Tract = 4.4321 AC. = 193,062 SQ.FT G.Proposed Parking Spaces=52 Spaces Penales number apparking Spaces 0.4 leet of deck shall be provided behind diving board 9. 12" Chain Link Fence around Wading Paol 10, G' Chain Link Fence around Paol Area. APPROVED FOR PUBLIC WATER AND PUBLIC SEWERAGE SYSTEMS, HOWARD COUNTY HEALTH DEPARTMENT COUNTY HEALPH OFFICER APPROVED : HOWARD COUNTY OFFICE OF PLANNING AND ZONING SIRECTOR INLEY DATE 7/24/74 OPMENT ETRANSPORTATION APPROVED : FOR PUBLIC WATER, PUBLIC SEWERAGE AND STORM DRAIN SYSTEMS AND ROADS HOWARD CO. DEPARTMENT OF PUBLIC WORKS 7/23/24 William a altrasa A. Wehraud 7/22/14 CHIEF BUREAU OF HIGHWAYS APPROVED OF HOW RD C. NTY SWIMMING POOL SEDIMENT CONTROL PLAN CHARLESTON PLACE AFARTMENTS, SELTION ONE (FORMERLY NORMANDY WOODS APT., SECTION ONE) US. ROUTE 40 \$NORMANDY WOODS DRIVE ELECTION DISTRICT 2 HOWARD CO. MD. ---- APRIL 23,1974 SCALE:1=50 SHOW EXIST. CONCRETE PAD, DUMPSTERS, SHOD AND PROPOSED SHED. REVISE FARM. REVISION DATES


10,73021




| | | | | STO | RM | D | RAI | N | DE | SIC | SN | DA | | | | | |
|---------------------|-------|--------|--------------|-------|-------|--------|--|---------------|-------|-------|--------------|---------------------------------------|-------------|--|---------------------------------------|---------------------------------------|--|
| LOCATION | | | ACRES | | COEFF | | | TIME CONC-MIN | | INTEN | | PIPE n= 0.014 | | | | REMARKS | |
| FROM | то | AREA | SUB | TOTAL | "ວ" | CA | ξCA | INLET | DRAIN | TOTAL | " I " | C.F.S. | SIZE | SLOPE | VEL | LGTH. | |
| 5-4 | I-9 | N | 5 <i>A</i> 4 | | 0.60 | 3.26 | | 9.0 | · | 9.0 | 6.25 | 20.38 | 24" | 0.90 | 6.3 | 12' | |
| | I-9 | | 0.42 | | | 0.8.10 | | 7.0 | | 7.0 | 1.6.6 | 2.66_ | | | · · · · · · · · · · · · · · · · · · · | · · · · · · · · · · · · · · · · · · · | 20 Yr./10 Yr. |
| <u>T-9</u> | I-10 | N+O | | 5.86 | | | 3.66 | 9.0 | ····· | 9.0 | 6.25 | 22.87 | 27" | 0.60 | 5.5 | 24 | |
| | 1-10 | | 0.74 | | 0.70 | 05260 | | 70 | | 7.0 | 1.6.6 | 3.95 | | - | | · · · · · · · · · · · · · · · · · · · | 20 yn/ 10 yr. |
| -T-10 | I-IOA | | | 6.60 | | | 4.26 | 9.0 | 0.1 | 9.1 | 6.25 | 26.62 | 27" | 0.81 | 6.5 | 150' | ************************************** |
| | I-IOA | | 1.00 | | 0.53 | 05260 | the second s | 8.2 | | 8.2 | 1.3000 | 3.87_ | | | | | 2041/10yr. |
| Swimpool -Drain- | | | | howr | | | of il | e | | | | · · · · · · · · · · · · · · · · · · · | 12" | ······································ | | | * For Swimmin Pool Drainage |
| I-10A | | N-BP-1 | | 7.60 | | | 4.86 | | 0.4 | 9.5 | 6.15 | 29,89 | <u> 30"</u> | 0.5% | 6.0 | 32' | |

| HOWARD | COUNTY | STORM |
|--|---|------------------------|
| DEPT. of PUBLIC WORKS Bureau of Highways | OFFICE OF PLANNING \$ZONING Division of Land Development | CHARL |
| Approved: D. M. Willand 7/22/74 Chief Date | Approved: | (FORMERLY |
| Chief Date | Chief Engineer Date | Howard County, Marylan |







APPROVED PLANNING BOARD OF HOWARD COUNTY

6/26/74 DATE

| RAINS AND DRAINAGE AREA MAP | REVISIONS | Sheet |
|---|--|----------|
| RAINS AND URAINAGE AREA MAP | Date Description By Sheet | • |
| STON PLACE APARTMENTS | 4/24/12 A SHOW EXIST. CONC PAD. DUMPSTEES, SHED AND | |
| SECTION ONE | | wing No. |
| JORMANDY WOODS APT., SECTION ONE) | | |
| | | · · |
| Election District 2 | Cont | ract No. |
| | SDP-74-76 J.O. 7302 | 21 |
| 그는 것 같은 것 같은 것 같은 것 같은 것을 잘 하는 것 같은 것 같은 것 같은 것 같은 것 같은 것 같은 것 같이 없다. | | |