SHEET INDEX DESCRIPTION DESCRIPTION TITLE SHEET 8 STORMWATER MANAGEMENT DETAILS EXISTING CONDITIONS PLAN AND SOILS MAP 9 | SOIL BORING LOGS OVERALL SITE DEVELOPMENT PLAN IO LANDSCAPE PLAN SITE DEVELOPMENT PLAN FINAL LANDSCAPE NOTES AND DETAILS FINAL GRADING AND SEDIMENT CONTROL PLAN PRIVATE STREET GRADE ESTABLISHMENT PLAN SEDIMENT AND EROSION CONTROL DETAILS STORMWATER MANAGEMENT PLAN

GENERAL NOTES

- ALL CONSTRUCTION SHALL BE IN ACCORDANCE WITH THE LATEST STANDARDS AND SPECIFICATIONS OF HOWARD COUNTY PLUS MSHA STANDARDS AND SPECIFICATIONS, IF APPLICABLE.
- . THE CONTRACTOR SHALL NOTIFY THE DEPARTMENT OF PUBLIC WORKS/BUREAU OF ENGINEERING/ CONSTRUCTION INSPECTION DIVISION AT (410) 313-1880 AT LEAST FIVE (5) WORKING DAYS PRIOR TO THE START OF WORK
- CONTROL DEVICES (MUTCD). ALL STREET AND REGULATORY SIGNS SHALL BE IN PLACE PRIOR TO THE PLACEMENT OF ANY ASPHALT.
- THE EXISTING TOPOGRAPHY IS TAKEN FROM FIELD RUN SURVEY WITH MAXIMUM TWO FOOT CONTOUR INTERVALS PREPARED BY PATTON HARRIS RUST & ASSOCIATES DATED JANUARY 2007
- THE BEARINGS SHOWN ON THIS SURVEY ARE IN THE MARYLAND COORDINATE SYSTEM NAD83/91 BASED ON HOWARD COUNTY, MARYLAND
- WATER IS PUBLIC. CONTRACT NO. 34-4497-D
- 9. SEWER IS PUBLIC. CONTRACT NO. 34-4497-D
- O. WATER QUALITY FOR THE DEVELOPMENT IS PROVIDED BY A NATURAL AREA CONSERVATION CREDIT, SHEET FLOW TO BUFFER CREDIT AND
- APPROXIMATE LOCATION OF EXISTING UTILITIES ARE SHOWN. THE CONTRACTOR SHALL TAKE ALL NECESSARY PRECAUTIONS TO PROTECT THE EXISTING UTILITIES AND MAINTAIN UNINTERRUPTED SERVICE. ANY DAMAGE INCURRED DUE TO CONTRACTOR'S OPERATION SHALL BE REPAIRED IMMEDIATELY AT THE CONTRACTOR'S EXPENSE. EXISTING UTILITIES ARE SHOWN BASED ON THE BEST AVAILABLE INFORMATION.
- 12. THERE IS NO FLOODPLAIN ON THIS SITE
- THERE ARE NO WETLANDS ON THIS SITE PER FIELD VISIT BY PHRA IN 2007
- 14. A TRAFFIC STUDY FOR THIS PROJECT WAS PREPARED BY MARS GROUP DATED APRIL 2007 AND WAS APPROVED ON JULY 31, 2007 UNDER PREVIOUS SUBMITTAL SP-07-012.
- 15. A NOISE STUDY FOR THIS PROJECT IS NOT REQUIRED.
- 16. THE BOUNDARY SURVEY FOR THIS PROJECT WAS PREPARED BY PATTON HARRIS RUST & ASSOCIATES DATED JANUARY 2007.
- 17. SUBJECT PROPERTY ZONED R-20 PER 2-02-04 COMPREHENSIVE ZONING PLAN AND THE COMP-LITE ZONING AMENDMENTS DATED 7/28/06
- 18. SEE DEPARTMENT OF PLANNING AND ZONING FILE NO'S: S-06-011, SP-07-012, F-08-162
- 19. THE CONTRACTOR SHALL TEST PIT EXISTING UTILITIES AT LEAST (5) DAYS BEFORE STARTING WORK SHOWN ON THESE DRAWINGS.
- 20. CONTRACTOR IS SOLELY RESPONSIBLE FOR CONSTRUCTION MEANS, METHODS, TECHNIQUES, SEQUENCES, PROCEDURES, AND SAFETY
- 21 PIPE SHALL NOT BE INSTALLED BY THE CONTRACTOR UNTIL THE LENGTH CALLED FOR AT EACH STATION HAS BEEN APPROVED BY THE ENGINEER IN THE FIELD.
- 22. NO PIPE SHALL BE LAID UNTIL LINES OF EXCAVATION HAVE BEEN BROUGHT WITHIN 6" OF FINISHED GRADE
- 23. ALL PIPE ELEVATIONS SHOWN ARE INVERT ELEVATIONS.
- 24. PROFILE STATIONS SHALL BE ADJUSTED AS NECESSARY TO CONFORM TO PLAN DIMENSIONS.
- 25. ALL FILL AREAS WITHIN ROADWAY AND UNDER STRUCTURES TO BE COMPACTED TO A MINIMUM OF 95% COMPACTION OF AASHTO TI80.
- 26. ALL LIGHTING IS TO BE DIRECTED/REFLECTED AWAY FROM ADJACENT PUBLIC ROADS AND RESIDENTIALLY ZONED PROPERTIES. LIGHT TRESPASS ONTO A PROPERTY IN THE R-20 OR NT ZONING DISTRICT SHALL BE LIMITED TO 0.1 FOOT CANDLES.
- 27. FINANCIAL SURETY FOR THE REQUIRED LANDSCAPING HAS BEEN POSTED AS PART OF THE DPW DEVELOPER'S AGREEMENT PER F-08-162.

 STREET TREES ARE NOT REQUIRED WITH THIS DEVELOPMENT.

AELRED GEIS AND

SHIRLEY ANN GEIS TAX MAP 35

COORDINATE LIST

N 563126.64 | E 1334588.95

E 1335244.07

E 1335301.82

E 1334623.86

SIDE LOAD

N 563305.11

N 563140.45

N 562987.02

WNDOWS

LIBRARY

L. 288 F. 408

- 28. THE FOREST CONSERVATION EASEMENT HAS BEEN ESTABLISHED UNDER F-08-162. NO CLEARING, GRADING OR CONSTRUCTION IS PERMITTED WITHIN THE FOREST CONSERVATION EASEMENT; HOWEVER, FOREST MANAGEMENT PRACTICES AS DEFINED IN THE DEED OF FOREST CONSERVATION EASEMENT ARE ALLOWED.
- THE FOREST CONSERVATION OBLIGATION FOR THIS PLAN HAS BEEN SATISFIED UNDER F-08-162.
- 29. FOR FLAG OR PIPE STEM LOTS, REFUSE COLLECTION, SNOW REMOVAL AND ROAD MAINTENANCE ARE PROVIDED TO THE JUNCTION OF THE FLAG OR PIPE STEM AND THE ROAD RIGHT-OF-WAY LINE ONLY AND NOT ONTO THE FLAG OR PIPE STEM LOT DRIVEWAY.
- 30. THERE ARE NO EXISTING STRUCTURES ON SITE.
- 1. NO GRADING, REMOVAL OF VEGETATIVE COVER OR TREES, PAVING AND NEW STRUCTURES SHALL BE PERMITTED WITHIN THE LIMITS OF WETLANDS, STREAM(S), OR THEIR REQUIRED BUFFERS, FLOODPLAIN, AND FOREST CONSERVATION EASEMENT AREAS. DISTURBANCE TO THE EXISTING INTERMITTENT STREAM AND ASSOCIATED BUFFER IS PROPOSED NEAR THE BEGINNING OF THE USE-IN-COMMON DRIVEWAY. THIS IS A NECESSARY DISTURBANCE FOR ROAD AND UTILITY CONSTRUCTION. IMPACTS WILL BE MINIMIZED AND WILL INCLUDE ONLY THE AREA NECESSARY REQUIRED FOR THESE IMPROVEMENTS.
- 2. BASED ON AVAILABLE COUNTY MAPS AND RECORDS, THERE ARE NO HISTORIC STRUCTURES OR KNOWN CEMETERIES LOCATED ON THE SUBJECT PROPERTY.
- 33. THE GEOTECHNICAL REPORT FOR THIS PROJECT WAS PREPARED BY GEOTECHNICAL LABORATORIES, INC., DATED APRIL 15, 2007, AND WAS APPROVED ON JULY 31, 2007 UNDER SP-07-012.
- 34. DRIVEWAYS SHALL BE PROVIDED PRIOR TO ISSUANCE OF A USE AND OCCUPANCY PERMIT FOR ANY NEW DWELLINGS TO INSURE SAFE
- ACCESS FOR FIRE AND EMERGENCY VEHICLES PER THE FOLLOWING MINIMUM REQUIREMENTS: a) WIDTH- 12'(16' SERVING MORE THAN ONE RESIDENCE);
- b) SURFACE- 6" OF COMPACTED CRUSHER RUN BASE WITH TAR AND CHIP COATING (1/2" MIN.);
- c) GEOMETRY- MAX. 15% GRADE, MAX. 10% GRADE CHANGE AND MIN. 45' TURNING RADIUS; d) STRUCTURES (CULVERTS/BRIDGES)- CAPABLE OF SUPPORTING 25 GROSS TONS (H25 LOADING);
- e) DRAINAGE ELEMENTS- CAPABLE OF SAFELY PASSING 100 YEAR FLOOD WITH NO MORE THAN 1 FOOT DEPTH OVER DRIVEWAY SURFACE.
- 35. WATER AND SEWER SERVICE TO THESE LOTS WILL BE GRANTED UNDER THE PROVISIONS OF SECTION 18.122.B OF THE HOWARD COUNTY CODE.
- 36. TROTTER ROAD IS CLASSIFIED AS A HOWARD COUNTY SCENIC ROAD. THE SCENIC ROAD STUDY WAS SUBMITTED AND APPROVED UNDER F-08-162.
- 37. IN ACCORDANCE WITH SECTION 128 OF THE HOWARD COUNTY ZONING REGULATIONS, BAY WINDOWS, CHIMNEYS OR EXTERIOR STAIRWAYS NOT MORE THAN 16 FEET IN WIDTH MAY PROJECT NOT MORE THAN 4 FEET INTO ANY SETBACKS, PORCHES OR DECKS, OPEN OR ENCLOSED MAY PROJECT NOT MORE THAN 10 FEET INTO THE FRONT OR REAR YARD SETBACK.
- BUILDER TO DETERMINE FINAL NUMBER OF WELLED EXIT STEPS FOR EACH HOUSE IN THE FIELD.
- ANY DAMAGE TO THE COUNTY'S RIGHT-OF-WAY SHALL BE CORRECTED AT THE DEVELOPER'S EXPENSE.
- SHC ELEVATIONS SHOWN ARE LOCATED AT THE PROPERTY LINE.
- FOR DRIVEWAY ENTRANCE DETAILS REFER TO THE HOWARD COUNTY DESIGN MANUAL, VOLUME IV, STANDARD DETAIL R-6.06.
- INSTALL TREE PROTECTION FENCE AT THE L.O.D. AND IMPLEMENT TREE PROTECTION METHODS AS SHOWN. THE AREA BELOW THE DRIPLINE OF EXISTING TREES TO REMAIN/BE SAVED SHOULD REMAIN UNDISTURBED FROM CUTTING AND FILLING DURING THE DEVELOPMENT PROCESS. NO IMPERIVOUS MATERIAL SHOULD BE PLACED UNDER THE DRIPLINE OF TREES TO REMAIN. TREE PROTECTION FENCE IS REQUIRED TO BE INSTALLED AROUND THE TREES AT THE LIMIT OF DISTURBANCE. TREE PROTECTION FENCE IS ALSO REQUIRED AROUND EACH SPECIMEN TREE TO REMAIN. SEE PLAN FOR TREE PROTECTION FENCE
- 43. THE PROPOSED HOUSES WILL HAVE INSIDE METERS.
- CONSTRUCTION ON LOT 2 WILL NEED TO BE DELAYED UNTIL THE STOCKPILE IS REMOVED.
- 45. ON DECEMBER 29, 2008, HOWARD COUNTY PLANNING & ZONING APPROVED A WAIVER PETITION REQUEST TO WAIVE SECTION 16.144(p) AND SECTION 16.144(q). THE CONDITIONS OF THIE WAIVER PETITION APPROVAL ARE AS FOLLOWS: (WP 09-080) 1. THE DEVELOPER MUST SUBMIT DEVELOPER'S AGREEMENTS, POST FINANCIAL SURETY FOR INSTALLATION OF PUBLIC WATER AND SEWERAGE, POST FINANCIAL SURETY FOR CONSTRUCTION, POST SURETY AND EXECUTE A DEED OF FOREST CONSERVATION EASEMENT AND A FOREST CONSERVATION AGREEMENT FOR THE PROPOSED FOREST CONSERVATION AREAS AND SUBMIT PAYMENT TO DPW, RES, OF THE BALANCE OF THE DEPARTMENT OF PUBLIC WORKS, ENGINEERING REVIEW FEE IN ASSOCIATION WITH F-08-162 WITHIN 180 DAYS OF THE DATE OF THIS WAIVER APPROVAL (ON OR BEFORE JUNE 24, 2009). 2. THE DEVELOPER MUST SUBMIT FINAL PLAT ORIGINALS FOR SIGNATURE AND RECORDATION IN ASSOCIATION WITH F-08-162 WITHIN 180 DAYS OF THE DATE OF THIS WAIVER APPROVAL (ON OR BEFORE JUNE 24, 2009).

SITE DEVELOPMENT PLAN

PARCEL 8

A RESUBDIVISION OF FOREST HILLS LOT 15

5TH ELECTION DISTRICT HOWARD COUNTY, MARYLAND

<u>N 74'45'39" E ___ 679.00'</u> Property of trotter point L. 9289, F. 626 PLAT BOOK 5, FOLIO 4 TAX MAP 35 PARCEL 8 LOT 15 109,097 Sq. Ft. TAX MAP 35
P.315
L. 2514 F. 77
ZONED R-20 2.50452 Ac. ZONED R-20

> PROPERTY OF RICHARD D. CONTE L.8014, F.594 TAX MAP 35 PARCEL 165 HOWARD RESEARCH AND DEVELOPMENT CORP. TAX MAP 35

LOCATION PLAN

30°±

DEVONSHIRE

22.0 SIDE LOAD

CONSERVATOR 14.0' TUSCANY **DEVONSHIRE** 2 STORY AND BASEMENT 2 STORY AND BASEMENT OPT. BAY WINDOW LIVING OPT. BAY _____ FRONT LOAD MINDOW LIVING GARAGE OPT. 3 CAR FRONT LOAD GARAGE 26.3' OPT, WRAP OPT. SHORT AROUND PORCH PORCH

HOUSE TEMPLATES

MINIMUM LOT SIZE CHART LOT PIPESTEM TUSCANY NO. GROSS AREA AREA

ALL AREAS SHOWN ABOVE ARE IN SQUARE FEET

21721

22543

	ADDRE	SS CHART
LOT/PARCEL #		STREET ADDRESS
2	5760	TROTTER ROAD
3	5762	TROTTER ROAD
4	5764	TROTTER ROAD
5	5766	TROTTER ROAD

1721

2543

SUBDIVISION NAME PARCEL TROTTER POINT ELECT. DIST. CENSUS TRACT GRID # ZONING TAX MAP NO. 20852 4 20853 | 2 | R-20 | 5TH 6055.01 WATER CODE SEWER CODE 6700000 1 04

AL ON DECEMBER 14, 2009, HOWARD COUNTY PLANMING & ZONING APPROVED A RECONSIDERATION OF WAIVER WP 09- 225 to WAIVE SECTION IL. ISC(1) AND SECTION IL. ISC(M). THE 1. THE DEVELOPER MUST SUBMIT DEVELOPER'S AGREGMENT AND POST FINANCIAL MANAGEMENT FACILITY AND, IF APPLICABLE, SUBMIT PAYMENT TO DIW, RES OF THE BALANCE OF ANY DEPARTMENT OF PUBLIC WORKS, ENGINEERING REVIEW FEE 2. THE DEVELOPER MUST SUBMIT SITE DEVELOPMENT PLAN ORIGINALS (WHICH INCLUDES A LANDSCAPE PLAN) FOR SIGNATURE IN ASSOCIATION WITH SDP-09-024 WITHIN 180 DAYS OF JUNE 30, 2010 (ON OR BEFORE DEC. 27, 2010)

> VICINITY MAP SCALE: 1"=2000" COPYRIGHT ADC THE MAP PEOPLE PERMITTED USE NO. 20711188
> HOWARD COUNTY ADC MAP 14: H6 AND H7

0.47 ACRES PROPOSED (20,569 SF ±)

DATE

4/08/10 DAT

4/8/10

NONE REQUIRED

4 LOTS

1.70 ACRES (73,853 SF)

AREA TABULATION CHART

GROSS AREA OF SITE: 2.50 ACRES (109,097 SF) AREA IN 100 YEAR FLOODPLAIN: O ACRES AREA OF STEEP SLOPES: 0.08 ACRES (3,608 SF)

NET TRACT AREA: 2.42 ACRES AREA OF RIGHT-OF-WAY DEDICATION: O ACRES AREA OF PROPOSED RIGHT-OF-WAY: 0 ACRES

AREA OF PROPOSED BUILDABLE LOTS: 2.03 ACRES (88,528 SF) MINIMUM LOT SIZE: 20,000 SF

AREA OF REQUIRED OPEN SPACE: 6% OF GROSS AREA OF DEVELOPMENT $0.06 \times 2.50 \text{ ACRES} =$ 0.15 ACRES REQUIRED

AREA OF PROPOSED OPEN SPACE: AREA OF REQUIRED RECREATION OPEN SPACE: LIMIT OF DISTURBED AREA:

NUMBER OF BUILDABLE LOTS: NUMBER OF OPEN SPACE LOTS:

EXISTING ZONING:

PROPOSED WATER AND SEWER: PUBLIC WATER AND SEWER **EXISTING USES:** RESIDENTIAL

PROPOSED USES: 4 LOTS APPLICABLE DEPARTMENT OF PLANNING

AND ZONING FILE NO'S .: S-06-011, SP-07-012, F-08-162 APPROVED: HOWARD COUNTY DEPARTMENT OF PLANNING AND ZONING.

BENCH MARK HOWARD COUNTY CONTROL STATION 29GB N 566,826,1675 E 1,333,265.8589

ELEV. 455.959

CONDITIONS OF THE WAIVER PETITION APPROVAL ARE AS FOLLOWS:

(ON OR BEFORE DECEMBER 27, 2010).

SURETY FOR CONSTRUCTION AND MAINTENANCE OF THE STORMWATER

IN ASSOCIATION WITH SEP-09-024 WITHIN 180 DAYS OF JUNE 30, 2010,

HOWARD COUNTY CONTROL STATION 29G5 N 568,341.2144 E 1,335,392.3911 ELEV. 387.350

BEFORE BEGINNING CONSTRUCTION CONTACT

'MISS UTILITY"

1-800-257-7777

AT LEAST 72 HOURS PRIOR TO EXCAVATION

MIN.

LOT SIZE

20000

20000

20000

5/3/10 / Correct Addresses for Lots 2-5 in Address Chart DATE NO. OWNER

PROJECT

TROTTER POINT LLC ATTN: BRIAN BOY 11807 WOLLINGFORD CT CLARKSVILLE, MD 21029 T: 410.792.2565

DEVELOPER TROTTER POINT LLC ATTN: BRIAN BOY 9695 NORFOLK AVENUE LAUREL, MD 20723

CHIEF, DEVELOPMENT ENGINEERING DIVISION

CHIEF, DIVISION OF LAND DEVELOPMENT

T: 410.792.2565


TROTTER POINT

A RESUBDIVISION OF FOREST HILLS LOT 15, PLAT BOOK 5, P. 4 AREA TAX MAP 35 GRID 2 PARCEL 8 ZONED R-20

5TH ELECTION DISTRICT HOWARD COUNTY, MARYLAND SINGLE FAMILY DETACHED HOMES TITLE

TITLE SHEET

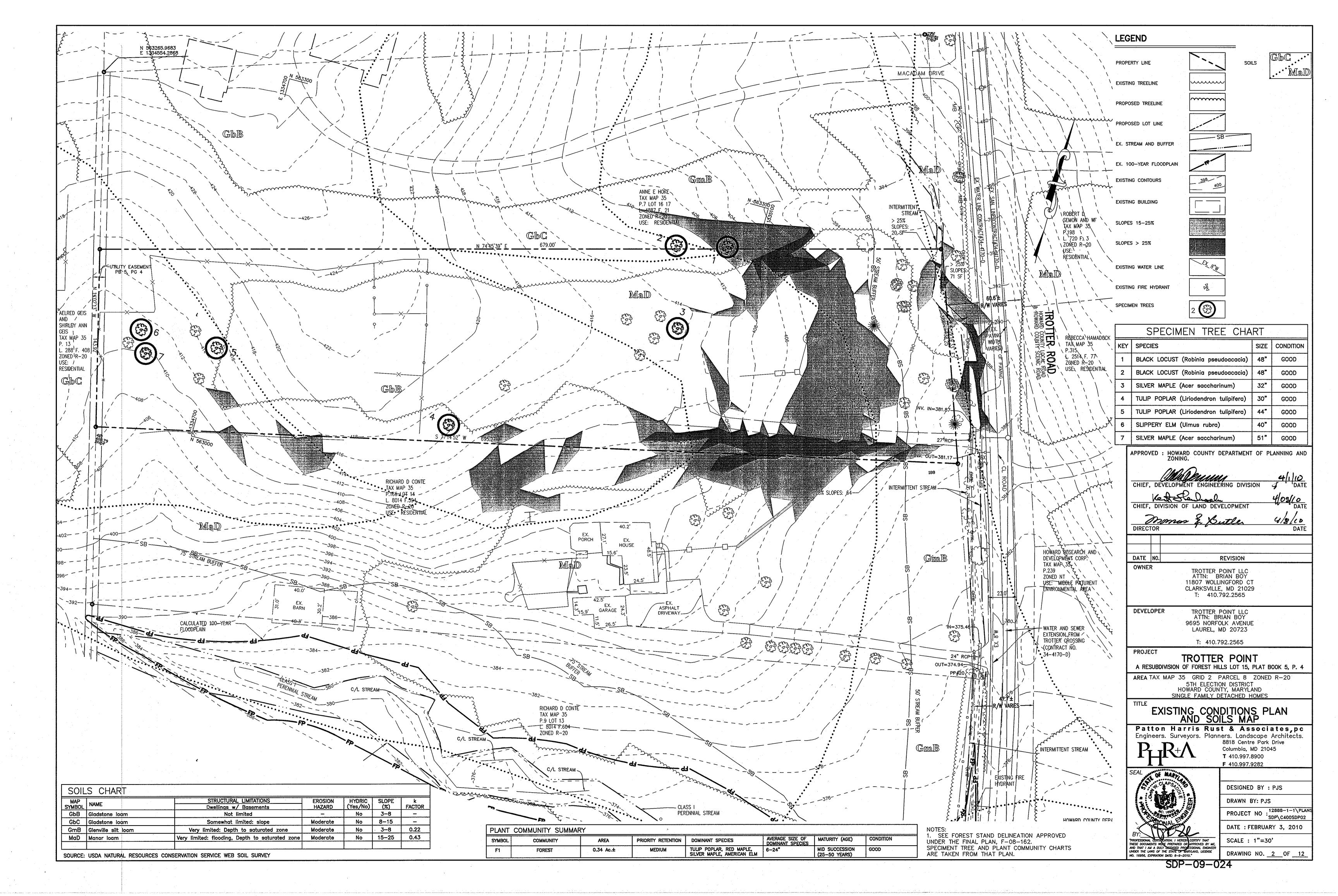
Patton Harris Rust & Associates, pc Engineers. Surveyors. Planners. Landscape Architects. 8818 Centre Park Drive Columbia, MD 21045 **T** 410.997.8900 **F** 410.997.9282

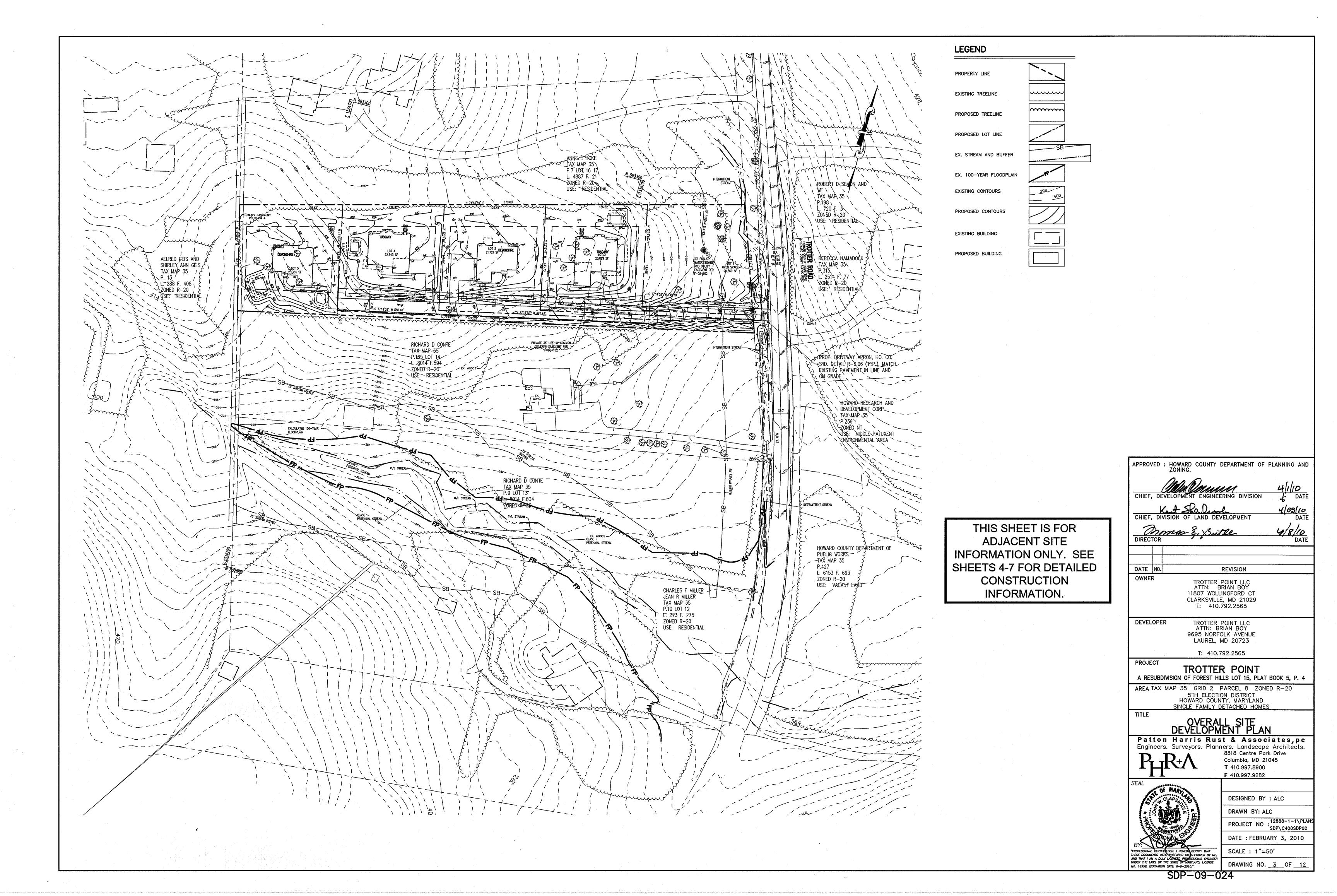


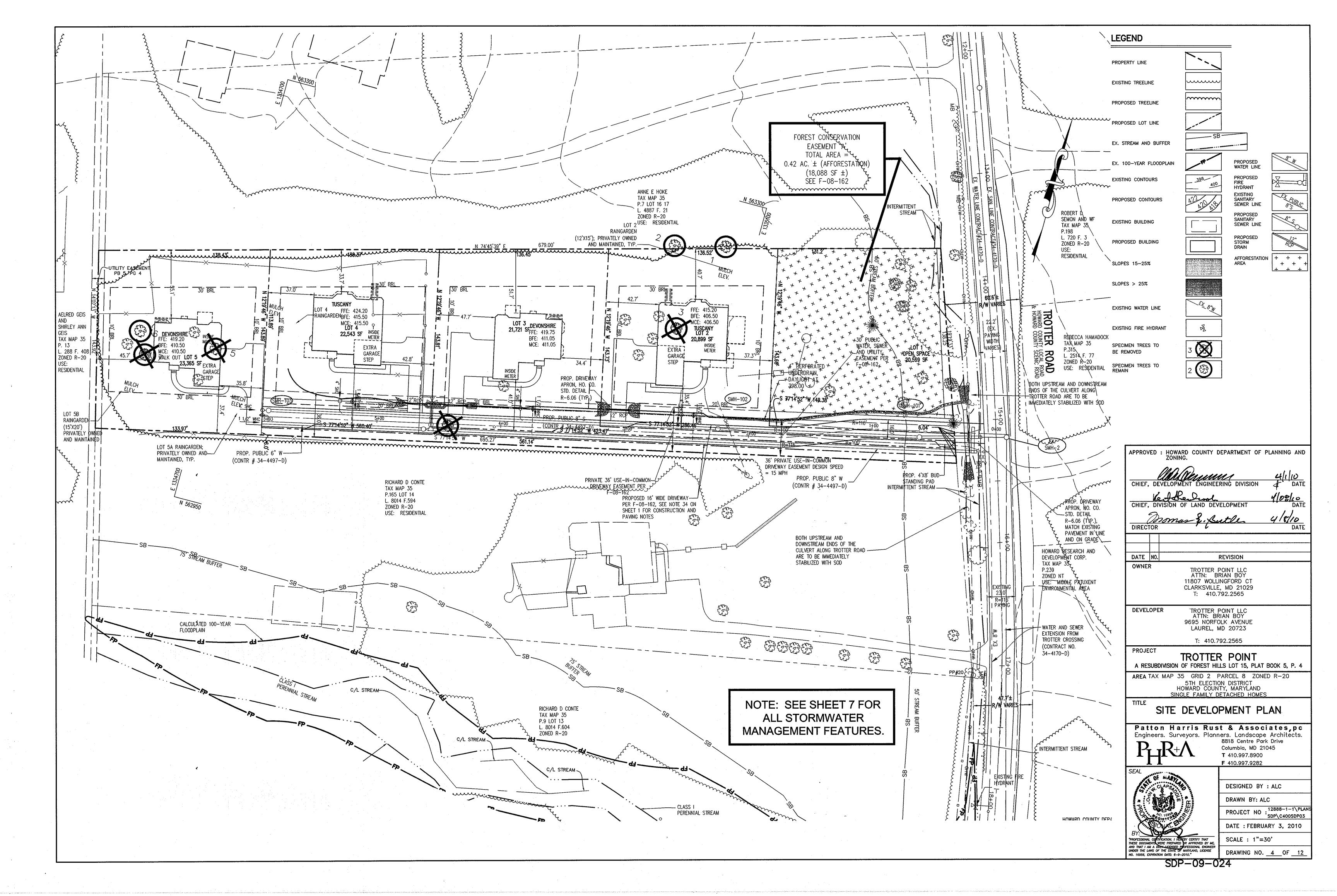
DESIGNED BY: PHRA DRAWN BY: ALC PROJECT NO: SDP\C400SDP01

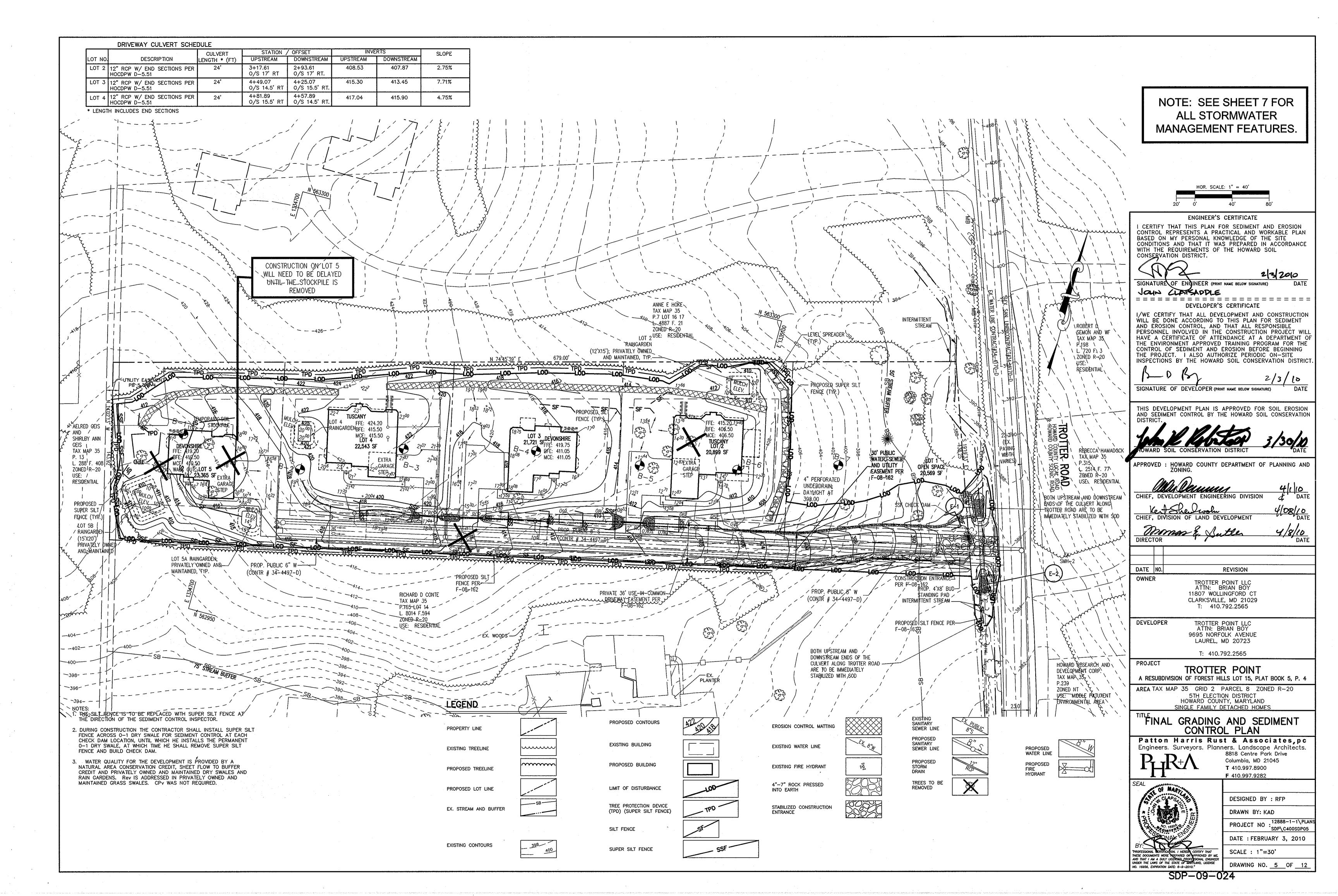
DATE: FEBRUARY 3, 2010 SCALE : AS SHOWN DRAWING NO. 1 OF 12

SDP-09-024









PERMANENT SEEDING NOTES

APPLY TO GRADED OR CLEARED AREAS NOT SUBJECT TO IMMEDIATE FURTHER DISTURBANCE WHERE A PERMANENT LONG-LIVED VEGETATIVE COVER IS NEEDED.

SEEDBED PREPARATION: LOOSEN UPPER THREE INCHES OF SOIL BY RAKING DISCING OR OTHER ACCEPTABLE MEANS BEFORE SEEDING, IF NOT PREVIOUSLY

SOIL AMENDMENTS: IN LIEU OF SOIL TEST RECOMMENDATIONS, USE ONE OF THE FOLLOWING SCHEDULES:

- 1) PREFERRED APPLY 2 TONS PER ACRE DOLOMITIC LIMESTONE (92 LBS. PER 1000 SQ.FT.) AND 600 LBS. PER ACRE 10-10-10 FERTILIZÈR (14 LBS. PER 1000 SQ.FT.) BEFORE SEEDING. HARROW OR DISC INTO UPPER THREE INCHES OF SOIL. AT TIME OF SEEDING, APPLY 400 LBS. PER ACRE 30-0-0 UREAFORM FERTILIZER (9 LBS. PER 1000 SQ.FT.).
- 2) ACCEPTABLE APPLY 2 TONS PER ACRE DOLOMITIC LIMESTONE (92 LBS. PER 1000 SQ.FT.) AND 1000 LBS. PER ACRE 10-10-10 FERTILIZER (23 LBS. PER 1000 SQ.FT.) BEFORE SEEDING. HARROW OR DISC INTO UPPER THREE INCHES OF SOIL.

SEEDING: FOR THE PERIOD MARCH 1 THRU APRIL 30 AND FROM AUGUST 1 THRU OCTOBER 15, SEED WITH 60 LBS. PER ACRE (1.4 LBS. PER 1000 SQ.FT.) OF KENTUCKY 31 TALL FESCUE. FOR THE PERIOD MAY 1 THRU JULY 31, SEED WITH 60 LBS. KENTUCKY 31 TALL FESCUE PER ACRE AND 2 LBS. PER ACRE (0.05 LBS. PER 1000 SQ.FT.) OF WEEPING LOVEGRASS. DURING THE PERIOD OCTOBER 16 THRU FEBRUARY 28, PROTECT SITE BY ONE OF THE FOLLOWING

- 1) 2 TONS PER ACRE OF WELL-ANCHORED MULCH STRAW AND SEED AS SOON AS POSSIBLE IN THE SPRING.
- USE SOD.
- 3) SEED WITH 60 LBS. PER ACRE KENTUCKY 31 TALL FESCUE AND MULCH WITH 2 TONS PER ACRE WELL ANCHORED STRAW.

MULCHING: APPLY 1-1/2 TO 2 TONS PER ACRE (70 TO 90 LBS. PER 1000 SQ.FT.) OF UNROTTED SMALL GRAIN STRAW IMMEDIATELY AFTER SEEDING. ANCHOR MULCH IMMEDIATELY AFTER APPLICATION USING MULCH ANCHORING TOOL OR 218 GAL. PER ACRE (5 GAL. PER 1000 SQ.FT.) OF EMULSIFIED ASPHALT ON FLAT AREAS. ON SLOPES, 8 FT. OR HIGHER, USE 347 GAL. PER ACRE (8 GAL. PER 1000 SQ.FT.) FOR ANCHORING.

21.0 STANDARD AND SPECIFICATIONS
FOR TOPSOIL

<u>DEFINITION</u>
PLACEMENT OF TOPSOIL OVER A PREPARED SUBSOIL PRIOR TO ESTABLISHMENT OF PERMANENT VEGETATION.

PURPOSE TO PROVIDE A SUITABLE SOIL MEDIUM FOR VEGETATIVE GROWTH. SOILS OF CONCERN HAVE LOW MOISTURE

--a. THE TEXTURE OF THE EXPOSED SUBSOIL/PARENT MATERIAL IS NOT ADEQUATE TO PRODUCE VEGETATIVE

-b. THE SOIL MATERIAL IS SO SHALLOW THAT THE ROOTING ZONE IS NOT DEEP ENOUGH TO SUPPORT PLANTS

II. FOR THE PURPOSE OF THESE STANDARDS AND SPECIFICATIONS, AREAS HAVING SLOPES STEEPER THAN 2:1

REQUIRE SPECIAL CONSIDERATION AND DESIGN FOR ADEQUATE STABILIZATION. AREAS HAVING SLOPES STEEPER

CONSTRUCTION AND MATERIAL SPECIFICATIONS
I. TOPSOIL SALVAGED FROM THE EXISTING SITE MAY BE USED PROVIDED THAT IT MEETS THE STANDARDS AS SET

FORTH IN THESE SPECIFICATIONS. TYPICALLY, THE DEPTH OF TOPSOIL TO BE SALVAGED FOR A GIVEN SOIL TYPE

CAN BE FOUND IN THE REPRESENTATIVE SOIL PROFILE SECTION IN THE SOIL SURVEY PUBLISHED BY USDA-SCS IN

-- I. TOPSOIL SHALL BE A LOAM, SANDY LOAM, CLAY LOAM, SILT LOAM, SANDY CLAY LOAM, LOAMY SAND, OTHER

-iii. WHERE SUBSOIL IS EITHER HIGHLY ACIDIC OR COMPOSED OF HEAVY CLAYS, GROUND LIMESTONE SHALL BE

PLACEMENT OF TOPSOIL. LIME SHALL BE DISTRIBUTED UNIFORMLY OVER DESIGNATED AREAS AND WORKED INTO

--a. PH FOR TOPSOIL SHALL BE BETWEEN 6.0 AND 7.5. IF THE TESTED SOIL DEMONSTRATES A PH OF LESS

--c. TOPSOIL HAVING SOLUBLE SALT CONTENT GREATER THAN 500 PARTS PER MILLION SHALL NOT BE USED.

--d. NO SOD OR SEED SHALL BE PLACED ON SOIL WHICH HAS BEEN TREATED WITH SOIL STERILANTS OR

CHEMICALS USED FOR WEED CONTROL UNTIL SUFFICIENT TIME HAS ELAPSED (14 DAYS MIN.) TO PERMIT

SOILS MAY BE USED IF RECOMMENDED BY AN AGRONOMIST OR SOIL SCIENTIST AND APPROVED BY THE

FRAGMENTS, GRAVEL, STICKS, ROOTS, TRASH, OR OTHER MATERIALS LARGER THAN 1-1/2" IN DIAMETER.

SPREAD AT THE RATE OF 4-8 TONS/ACRE (200-400 POUNDS PER 1,000 SQUARE FEET) PRIOR TO THE

THE SOIL IN CONJUNCTION WITH TILLAGE OPERATIONS AS DESCRIBED IN THE FOLLOWING PROCEDURES.

-i. PLACE TOPSOIL (IF REQUIRED) AND APPLY SOIL AMENDMENTS AS SPECIFIED IN 20.0 VEGETATIVE

IIII. FOR SITES HAVING DISTURBED AREAS OVER 5 ACRES:

-i. ON SOIL MEETING TOPSOIL SPECIFICATIONS, OBTAIN TEST RESULTS DICTATING FERTILIZER AND LIME

-ii. TOPSOIL MUST BE FREE OF PLANTS OR PLANT PARTS SUCH AS BERMUDA GRASS, QUACKGRASS,

APPROPRIATE APPROVAL AUTHORITY. REGARDLESS, TOPSOIL SHALL NOT BE A MIXTURE OF CONTRASTING

TEXTURED SUBSOILS AND SHALL CONTAIN LESS THAN 5% BY VOLUME OF CINDERS, STONES, SLAG, COARSE

CONTENT, LOW NUTRIENT LEVELS, LOW PH, MATERIALS TOXIC TO PLANTS, AND/OR UNACCEPTABLE SOIL

CONDITIONS WHERE PRACTICE APPLIES

I. THIS PRACTICE IS LIMITED TO AREAS HAVING 2:1 OR FLATTER SLOPES WHERE:

--d. THE SOIL IS SO ACIDIC THAT TREATMENT WITH LIMESTONE IS NOT FEASIBLE.

THAN 2:1 SHALL HAVE THE APPROPRIATE STABILIZATION SHOWN ON THE PLANS.

--c. THE ORIGINAL SOIL TO BE VEGETATED CONTAINS MATERIAL TOXIC TO PLANT GROWTH.

II. TOPSOIL SPECIFICATIONS - SOIL TO BE USED AS TOPSOIL MUST MEET THE FOLLOWING:

OR FURNISH CONTINUING SUPPLIES OF MOISTURE AND PLANT NUTRIENTS.

COOPERATION WITH MARYLAND AGRICULTURAL EXPERIMENTATION STATION.

JOHNSONGRASS, NUTSEDGE, POISON IVY, THISTLE, OR OTHERS AS SPECIFIED.

STABILIZATION - SECTION I - VEGETATIVE STABILIZATION METHODS AND MATERIALS.

AMENDMENTS REQUIRED TO BRING THE SOIL INTO COMPLIANCE WITH THE FOLLOWING:

THAN 6.0, SUFFICIENT LIME SHALL BE PRESCRIBED TO RAISE THE PH TO 6.5 OR HIGHER.

--b. ORGANIC CONTENT OF TOPSOIL SHALL BE NOT LESS THAN 1.5 PERCENT BY WEIGHT

III. FOR SITES HAVING DISTURBED AREAS UNDER 5 ACRES:

DISSIPATION OF PHYTO-TOXIC MATERIALS.

GRADING AND SEEDBED PREPARATION.

MAINTENANCE : INSPECT ALL SEEDED AREAS AND MAKE NEEDED REPAIRS. REPLACEMENTS AND RESEEDINGS.

HIGHLY VISIBLE FLAGGING ATTACHED ——— ANCHOR POSTS SHOULD BE TO TOPS OF ANCHOR POSTS MINIMUM 2" STEEL 'U' CHANNEL OR 2" X 2" TIMBER, 6' IN LENGTH - FENCING MATERIAL (SEE NOTE: -Maximum 8 Feet O.C.-BELOW) 'INIMUM 36" USE 8" WIRE "U" TO SECURE FENCE BOTTOM

- BLAZE ORANGE MESH OR SUPER SILT FENCE FOR TREE PROTECTION DEVICE. ONLY. BOUNDARIES OF PROTECTION AREA WILL BE ESTABLISHED PRIOR TO GRADING AND SEDIMENT CONTROL.
- AVOID DAMAGE TO CRITICAL ROOT ZONE. DO NOT DAMAGE OR SEVER LARGE ROOTS WHEN INSTALLING POSTS. . FENCING SHALL BE MAINTAINED THROUGHOUT CONSTRUCTION:

TREE PROTECTION FENCING

NOT TO SCALE

STANDARD SEDIMENT CONTROL NOTES

1. A MINIMUM OF 48 HOURS NOTICE MUST BE GIVEN TO THE HOWARD COUNTY DEPARTMENT OF INSPECTIONS, LICENSES AND PERMITS, SEDIMENT CONTROL DIVISION PRIOR TO THE START OF ANY CONSTRUCTION (313-1855).

- 2. ALL VEGETATIVE AND STRUCTURAL PRACTICES ARE TO BE INSTALLED ACCORDING TO THE PROVISIONS OF THIS PLAN AND ARE TO BE IN CONFORMANCE WITH THE 1994 MARYLAND STANDARDS AND SPECIFICATIONS FOR SOIL EROSION AND SEDIMENT CONTROL AND REVISIONS THERETO.
- 3. FOLLOWING INITIAL SOIL DISTURBANCE OR RE-DISTURBANCE, PERMANENT OR TEMPORARY STABILIZATION SHALL BE COMPLETED WITHIN: A)7 CALENDAR DAYS FOR ALL PERIMETER SEDIMENT CONTROL STRUCTURES, DIKES, PERIMETER SLOPES, AND ALL SLOPES STEEPER THAN 3:1, B) 14 DAYS AS TO ALL OTHER DISTURBED OR GRADED AREAS ON THE PROJECT SITE.
- . ALL SEDIMENT TRAPS/BASINS SHOWN MUST BE FENCED AND WARNING SIGNS POSTED AROUND THE PERIMETER IN ACCORDANCE WITH VOL. 1, CHAPTER 7, OF THE HOWARD COUNTY DESIGN MANUAL, STORM DRAINAGE.
- 5. ALL DISTURBED AREAS MUST BE STABILIZED WITHIN THE TIME PERIOD SPECIFIED ABOVE IN ACCORDANCE WITH THE 1994 MARYLAND STANDARDS AND SPECIFICATIONS FOR SOIL EROSION AND SEDIMENT CONTROL FOR PERMANENT SEEDING, SOD, TEMPORARY SEEDING, AND MULCHING (SEC. G.). TEMPORARY STABILIZATION WITH MULCH ALONE SHALL ONLY BE DONE WHEN RECOMMENDED SEEDING DATES DO NOT ALLOW FOR PROPER GERMINATION AND ESTABLISHED
- . ALL SEDIMENT CONTROL STRUCTURES ARE TO REMAIN IN PLACE AND ARE TO BE MAINTAINED IN OPERATIVE CONDITION UNTIL PERMISSION FOR THEIR REMOVAL HAS BEEN OBTAINED FROM THE HOWARD COUNTY SEDIMENT CONTROL INSPECTOR.
- . SITE ANALYSIS:

TOTAL AREA OF SITE AREA DISTURBED AREA TO BE ROOFED OR PAVED AREA TO BE VEGETATIVELY STABILIZED

1.67 ACRES 0.37 ACRES 1.30 ACRES 5000 CU, YARDS 5000 CU. YARDS

OFFSITE WASTE AREA LOCATION TO HAVE ACTIVE GRADING PERMIT

8. ANY SEDIMENT CONTROL PRACTICE WHICH IS DISTURBED BY GRADING ACTIVITY FOR PLACEMENT OF UTILITIES MUST BE REPAIRED ON THE SAME DAY OF DISTURBANCE

D. ADDITIONAL SEDIMENT CONTROLS MUST BE PROVIDED, IF DEEMED NECESSARY BY THE HOWARD COUNTY SEDIMENT CONTROL INSPECTOR.

ON ALL SITES WITH DISTURBED AREAS IN EXCESS OF 2 ACRES, APPROVAL OF THE INSPECTION AGENCY SHALL BE REQUESTED UPON COMPLETION OF INSTALLATION OF PERIMETER EROSION AND SEDIMENT CONTROLS, BUT BEFORE PROCEEDING WITH ANY OTHER EARTH DISTURBANCE OR GRADING. OTHER BUILDING OR GRADING INSPECTION APPROVALS MAY NOT BE AUTHORIZED UNTIL THIS INITIAL APPROVAL BY THE INSPECTION AGENCY IS MADE.

TRENCHES FOR THE CONSTRUCTION OF UTILITIES IS LIMITED TO THREE PIPE LENGTHS OR THAT WHICH SHALL BE BACK-FILLED AND STABILIZED WITHIN ONE WORKING DAY, WHICHEVER IS SHORTER.

2. SITE GRADING WILL BEGIN ONLY AFTER ALL PERIMETER SEDIMENT CONTROL MEASURES HAVE BEEN INSTALLED AND ARE IN A FUNCTIONING CONDITION.

. SEDIMENT WILL BE REMOVED FROM TRAPS WHEN ITS DEPTH REACHES CLEAN OUT ELEVATION SHOWN ON THE PLANS.

. CUT AND FILL QUANTITIES PROVIDED UNDER SITE ANALYSIS DO NOT REPRESENT BID QUANTITIES. THESE QUANTITIES DO NOT DISTINGUISH BETWEEN TOPSOIL, STRUCTURAL FILL OR EMBANKMENT MATERIAL, NOR DO THEY REFLECT CONSIDERATION OF UNDERCUTTING OR REMOVAL OF UNSUITABLE MATERIAL. THE

CONTRACTOR SHALL FAMILIARIZE HIMSELF WITH SITE CONDITIONS WHICH MAY

AFFECT THE WORK. NOTE: TOPSOIL SUBSTITUTES TO AMENDMENTS, AS RECOMMENDED BY A QUALIFIED AGRONOMIST OR SOIL

SCIENTIST AND APPROVED BY THE APPROPRIATE APPROVAL AUTHORITY MAY BE USED IN LIEU OF NATURAL -ii. PLACE TOPSOIL (IF REQUIRED) AND APPLY SOIL AMENDMENTS AS SPECIFIED IN <u>20.0 VEGETATIVE</u> <u>STABILIZATION</u> - SECTION I - VEGETATIVE STABILIZATION METHODS AND MATERIALS.

-i. WHEN TOPSOILING, MAINTAIN NEEDED EROSION AND SEDIMENT CONTROL PRACTICES SUCH AS DIVERSIONS GRADE STABILIZATION STRUCTURES, EARTH DIKES, SLOPE SILT FENCE AND SEDIMENT TRAPS AND BASINS. -ii. GRADES ON THE AREAS TO BE TOPSOILED, WHICH HAVE BEEN PREVIOUSLY ESTABLISHED, SHALL BE MAINTAINED, ALBEIT 4" - 8" HIGHER IN ELEVATION.

-iii. TOPSOIL SHALL BE UNIFORMLY DISTRIBUTED IN A 4" - 8" LAYER AND LIGHTLY COMPACTED TO A MINIMUM THICKNESS OF 4". SPREADING SHALL BE PERFORMED IN SUCH A MANNER THAT SODDING OR SEEDING CAN PROCEED WITH A MINIMUM OF ADDITIONAL SOIL PREPARATION AND TILLAGE. ANY IRREGULARITIES IN THE SURFACE RESULTING FROM TOPSOILING OR OTHER OPERATIONS SHALL BE CORRECTED IN ORDER TO PREVENT THE FORMATION OF DEPRESSIONS OR WATER POCKETS. -iv. TOPSOIL SHALL NOT BE PLACED WHILE THE TOPSOIL OR SUBSOIL IS IN A FROZEN OR MUDDY CONDITION WHEN THE SUBSOIL IS EXCESSIVELY WET OR IN A CONDITION THAT MAY OTHERWISE BE DETRIMENTAL TO PROPER

VI. ALTERNATIVE FOR PERMANENT SEEDING - INSTEAD OF APPLYING THE FULL AMOUNTS OF LIME AND COMMERCIAL FERTILIZER, COMPOSTED SLUDGE AND AMENDMENTS MAY BE APPLIED AS SPECIFIED BELOW: -i. COMPOSTED SLUDGE MATERIAL FOR USE AS A SOIL CONDITIONER FOR SITES HAVING DISTURBED AREAS OVER 5 ACRES SHALL BE TESTED TO PRESCRIBE AMENDMENTS AND FOR SITE HAVING DISTURBED AREAS UNDER 5 ACRES SHALL CONFORM TO THE FOLLOWING REQUIREMENTS: --a. COMPOSTED SLUDGE SHALL BE SUPPLIED BY, OR ORIGINATE FROM, A PERSON OR PERSONS THAT ARE PERMITTED (AT THE TIME OF ACQUISITION OF THE COMPOST) BY THE MARYLAND DEPARTMENT OF THE

ENVIRONMENT UNDER COMAR 26.04.06. --b. COMPOSTED SLUDGE SHALL CONTAIN AT LEAST 1 PERCENT NITROGEN, 1.5 PERCENT PHOSPHORUS, AND 0.2 PERCENT POTASSIUM AND HAVE A PH OF 7.0 TO 8.0. IF COMPOST DOES NOT MEET THESE REQUIREMENTS, THE APPROPRIATE CONSTITUENTS MUST BE ADDED TO MEET THE REQUIREMENTS PRIOR TO USE.

--c. COMPOSTED SLUDGE SHALL BE APPLIED AT A RATE OF 1 TON/1,000 SQUARE FEET --d. COMPOSTED SLUDGE SHALL BE AMENDED WITH A POTASSIUM FERTILIZER APPLIED AT THE RATE OF 4 LB/1,000 SQUARE FEET, AND 1/3 THE NORMAL LIME APPLICATION RATE. REFERENCES: GUIDELINE SPECIFICATIONS, SOIL PREPARATION AND SODDING. MD-VA, PUB. #1, COOPERATIVE EXTENSION SERVICE, UNIVERSITY OF MARYLAND AND VIRGINIA POLYTECHNIC INSTITUTES. " REVISED 1973.

TEMPORARY SEEDING NOTES

APPLY TO GRADED OR CLEARED AREAS LIKELY TO BE REDISTURBED WHERE A SHORT-TERM VEGETATIVE COVER IS NEEDED.

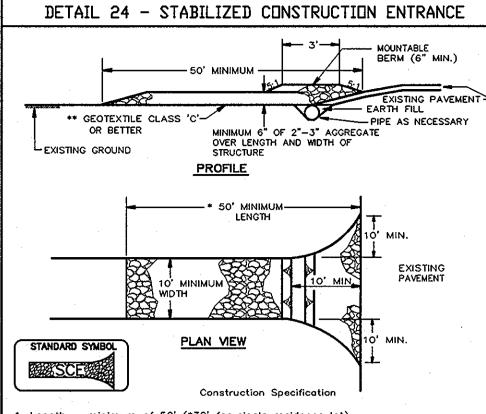
SEEDBED PREPARATION: LOOSEN UPPER THREE INCHES OF SOIL BY RAKING, DISCING OR OTHER ACCEPTABLE MEANS BEFORE SEEDING, IF NOT PREVIOUSLY

SOIL AMENDMENTS: APPLY 600 LBS. PER ACRE 10-10-10 FERTILIZER (14

SEEDING: FOR PERIODS MARCH 1 THRU APRIL 30 AND FROM AUGUST 15 THRU NOVEMBER 15, SEED WITH 2-1/2 BUSHELS PER ACRE OF ANNUAL RYE (3.2 LBS. PER 1000 SQ.FT.). FOR THE PERIOD MAY 1 THRU AUGUST 14, SEED WITH 3 LBS. PER ACRE ÓF WEEPING LOVEGRASS (0.07 LBS. PER 1000 SQ.FT.). FOR THE PERIOD NOVEMBER 16 THRU FEBRUARY 28, PROTECT SITE BY APPLYING 2 TONS PER ACRE OF WELL ANCHORED STRAW MULCH AND SEED AS SOON AS POSSIBLE IN THE SPRING, OR USE SOD.

 $\underline{\text{MULCHING}}$: APPLY 1–1/2 TO 2 TONS PER ACRE (70 TO 90 LBS. PER 1000 SQ.FT.) OF UNROTTED SMALL GRAIN STRAW IMMEDIATELY AFTER SEEDING. ANCHOR MULCH IMMEDIATELY AFTER APPLICATION USING MULCH ANCHORING TOOL OR 218 GAL. PER ACRE (5 GAL. PER 1000 SQ.FT.) OF EMULSIFIED ASPHALT ON FLAT AREAS. ON SLOPES, 8 FT. OR HIGHER, USE 347 GAL. PER ACRE (8 GAL. PER 1000 SQ.FT.) FOR ANCHORING.

REFER TO THE 1994 MARYLAND STANDARDS AND SPECIFICATIONS FOR SOIL EROSION AND SEDIMENT CONTROL FOR RATE AND METHODS NOT COVERED.



. Length - minimum of 50' (*30' for single residence lot).

radius. 3. Geotextile fabric (filter cloth) shall be placed over the existing ground prior to placing stone. **The plan approval authority may not require single family

2. Width - 10' minimum, should be flared at the existing road to provide a turning

4. Stone - crushed aggregate (2" to 3") or reclaimed or recycled concrete equivalent shall be placed at least 6" deep over the length and width of the

5. Surface Water — all surface water flowing to or diverted toward construction entrances shall be piped through the entrance, maintaining positive drainage. Pipe installed through the stabilized construction entrance shall be protected with a mountable berm with 5:1 slopes and a minimum of 6" of stone over the pipe. Pipe has to be sized according to the drainage. When the SCE is located at a high spot and has no drainage to convey a pipe will not be necessary. Pipe should be sized according to the amount of runoff to be conveyed. A 6" minimum will be required. 6. Location — A stabilized construction entrance shall be located at every point

where construction traffic enters or leaves a construction site. Vehicles leaving the site must travel over the entire length of the stabilized construction entran-U.S. DEPARTMENT OF AGRICULTURE MARYLAND DEPARTMENT OF ENVIRONME

U.S. DEPARTMENT OF AGRICULTURE MARYLAND DEPARTMENT OF ENVIRONMENT U.S. DEPARTMENT OF AGRICULTURE

DETAIL 30 - ERUSION CONTROL MATTING

CROSS-SECTION

STAPLE OUTSIDE -EDGE DF MATTING ON 2' CENTERS

NOTE: FENCE POST SPACING SHALL NOT EXCEED 10' CENTER TO CENTER 10' MAXIMUM 33" MINIMUM SURFACE 6" MINIMUN 21/2" DIAMETER ALVANIZED OR ALUMINUM LAYER OF SIX (6) GAUGE OR HEAVIER
CHAIN LINK FENCING GEOTEXTILE CLASS A FLOW FILTER CLOTH-2 1/2" DIA. GALVANIZED EMBED FILTER CLOTH 8"____ MINIMUM INTO GROUND STANDARD SYMBOL LAY FILTER IN BOTTOM Construction Specifications Fencing shall be 42" in height and constructed in accordance with the atest Maryland State Highway (SHA) Details for Chain Link Fencing. The SHA specifications for a 6 foot fence shall be used, substituting 42" fabric and 6 foot length posts. 2. The posts do not need to be set in concrete. 3. Chain link fence shall be fastened securely to the fence posts with wire ties or staples The lower tension wire, brace and truss rods, drive anchors and post caps are not required except on the ends of the fence. The chain link fencing shall be six (6) gauge or heavier . Filter cloth shall be fastened securely to the chain link fence with ties spaced every 24" at the top and mid section. 5. Filter cloth shall be embedded a minimum of 8" into the ground.

DETAIL 33 - SUPER SILT FENCE

6. When two sections of geotextile fabric adjoin each other, they shall be overlapped

. Maintenance shall be performed as needed and silt buildups removed when "bulges develop in the silt fence, or when silt reaches 50% of fence heigh

CONTROLLING DUST BLOWING AND MOVEMENT ON CONSTRUCTION SITES AND ROADS.

TO PREVENT BLOWING AND MOVEMENT OF DUST FROM EXPOSED SOIL SURFACES, REDUCE ON AND OFF-SITE DAMAGE, HEALTH HAZARDS, AND IMPROVE TRAFFIC SAFETY.

CONDITIONS WHERE PRACTICE APPLIES

SPECIFICATIONS

1. MULCHES — SEE STANDARDS FOR VEGETATIVE STABILIZATION WITH MULCHES ONLY. MULCH SHOULD BE CRIMPED OR TACKED TO PREVENT BLOWING.

3. TILLAGE — TO ROUGHEN SURFACE AND BRING CLODS TO THE SURFACE. THIS IS AN EMERGENCY MEASURE WHICH SHOULD BE USED BEFORE SOIL BLOWING STARTS. BEGIN PLOWING ON WINDWARD SIDE OF SITE. CHISEL—TYPE PLOWS SPACED ABOUT 12" APART, SPRING—TOOTHED HARROWS, AND SIMILIAR PLOWS ARE EXAMPLES OF EQUIPMENT WHICH MAY PRODUCE THE DESIRED EFFECT.

SPRINKLED WITH WATER UNTIL THE SURFACE IS MOIST. REPEAT AS NEEDED. AT NO TIME SHOULD THE SITE BE IRRIGATED TO THE POINT THAT RUNOFF BEGINS TO FLOW.

4. IRRIGATION - THIS IS GENERALLY DONE AS AN EMERGENCY TREATMENT. SITE IS

5. BARRIERS — SOLID BOARD FENCES, SILT FENCES, SNOW FENCES, BURLAP FENCES, STRAW BALES, AND SIMILAR MATERIAL CAN BE USED TO CONTROL AIR CURRENTS AND SOIL BLOWING. BARRIERS PLACED AT RIGHT ANGLES TO PREVAILING CURRENTS AT INTERVALS OF ABOUT 10 TIMES THEIR HEIGHT ARE EFFECTIVE IN CONTROLLING

6. CALCIUM CHLORIDE -- APPLY AT RATES THAT WILL KEEP SURFACE MOIST. MAY NEED RETREATMENT.

2. VEGATATIVE COVER - SEE STANDARDS FOR TEMPORARY VEGETATIVE COVER

THIS PRACTICE IS APPLICABLE TO AREAS SUBJECT TO DUST BLOWING AND MOVEMENT WHERE ON OFF-SITE DAMAGE IS LIKELY WITHOUT TREATMENT.

MARYLAND DEPARTMENT OF ENVIRONME

MARYLAND DEPARTMENT OF ENVIRONMEN

DETAIL 22 - SILT FENCE SEQUENCE OF CONSTRUCTION 30.0 - DUST CONTROL

TYPICAL STAPLES NO. 11 GAUGE WIRE

OBTAIN GRADING PERMIT.

residences to use geotextile

entrance.

. INSTALL PERIMETER CONTROLS, STABILIZED CONSTRUCTION ENTRANCE. SUPER SILT FENCE/SILT FENCE. (3 DAYS)

. BEGIN ROUGH GRADING. (3 DAYS)

4. AS SUBGRADE ELEVATIONS ARE ESTABLISHED, INSTALL WATER AND SEWER. (3 WEEKS).

5. INSTALL STORMWATER CULVERT UNDER NEW DRIVEWAY. STABILIZE CHANNEL WHEN COMPLETED. (1 WEEK)

6. BEGIN EXCAVATION FOR DRY SWALE AND RAINGARDENS. BE SURE ALL MATERIAL REMOVED DURING EXCAVATION REMAINS STABILIZED. (2 WEEKS)

7. INSTALL BITUMINOUS PAVEMENT. (3 WEEKS)

8. PERFORM FINE GRADING, LANDSCAPING. (2 WEEKS)

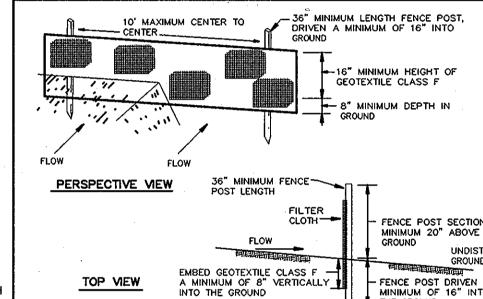
9. APPLY TOPSOIL AND STABILIZE DISTURBED AREAS IN ACCORDANCE WITH PERMANENT SEEDING NOTES. (2 DAYS)

10. COMPLETE BUILDING CONSTRUCTION. (6 MONTHS)

3:1 OR FLATTER -

. UPON PERMISSION OF COUNTY SEDIMENT CONTROL INSPECTOR, REMOVE ALL REMAINING SEDIMENT CONTROL DEVICES AND STABILIZE DISTURBED AREAS IN ACCORDANCE WITH PERMANENT SEEDING NOTES. (1 DAY)

TURF REINFORCEMENT NOTES:



FENCE SECTIONS

U.S. DEPARTMENT OF AGRICULTURE

SOIL CONSERVATION SERVICE

0% GRADE -

- FENCE POST DRIVEN A CROSS SECTION STANDARD SYMBOL ____SF ____ <u>JOINING TWO ADJACENT SILT</u>

Construction Specifications . Fence posts shall be a minimum of 36" long driven 16" minimum into the ground. Wood posts shall be $11/2" \times 11/2"$ square (minimum) cut, or 13/4" diameter (minimum) round and shall be of sound quality hardwood. Steel posts will be standard T or U section weighting not less than 1.00 pond per linear foot. . Geotextile shall be fastened securely to each fence post with wire ties or staples at top and mid—section and shall meet the following requirements

50 lbs/in (min.) 20 lbs/in (min.) Tensile Strength Test: MSMT 509 Test: MSMT 509 Tensile Modulus 0.3 gal ft // minute (max.) Test: MSMT 322 Flow Rate Filtering Efficiency 75% (min.) Test: MSMT 322

. Where ends of geotextile fabric come together, they shall be overlapped, folded and stapled to prevent sediment bypass.

. Silt Fence shall be inspected after each rainfall event and maintained when

bulges occur or when sediment accumulation reached 50% of the fabric height.

-#2 STONE

OR TURF

PROTECTION

REINFORCEMENT

MARYLAND DEPARTMENT OF ENVIRONMENT

PERMANENT VEGETATION — SEE STANDARDS FOR PERMANENT VEGETATIVE COVER, AND PERMANENT STABILIZATION WITH SOD. EXISTING TREES OR LARGE SHRUBS MAY AFFORD VALUABLE PROTECTION IF LEFT IN PLACE. 2. TOPSOILING — COVERING WITH LESS EROSIVE SOIL MATERIALS. SEE STANDARDS FOR TOPSOILING.

U.S. DEPARTMENT OF AGRICULTURE

3. STONE - COVER SURFACE WITH CRUSHED STONE OR COARSE GRAVEL.

1. AGRICULTURE HANDBOOK 346, WIND EROSION FORCES IN THE UNITED STATES AND 2. AGRICULTURE INFORMATION BULLETIN 354. HOW TO CONTROL WIND EROSION, USDA-ARS.

- RELOCATE TO ULTIMATE LOCATION (ABOVE OUTFALL) ←DRAINAGE, UTILITY & ACCESS EASMENT

SUPER SILT FENCE OUTFALL PROTECTION


ENGINEER'S CERTIFICATE

I CERTIFY THAT THIS PLAN FOR SEDIMENT AND EROSION CONTROL REPRESENTS A PRACTICAL AND WORKABLE PLAN BASED ON MY PERSONAL KNOWLEDGE OF THE SITE CONDITIONS AND THAT IT WAS PREPARED IN ACCORDANCE WITH THE REQUIREMENTS OF THE HOWARD SOIL CONSERVATION DISTRICT.

2/3/2010 SIGNATURE OF ENGINEER (PRINT NAME BELOW SIGNATURE)

DEVELOPER'S CERTIFICATE I/WE CERTIFY THAT ALL DEVELOPMENT AND CONSTRUCTION WILL BE DONE ACCORDING TO THIS PLAN FOR SEDIMENT

AND EROSION CONTROL, AND THAT ALL RESPONSIBLE PERSONNEL INVOLVED IN THE CONSTRUCTION PROJECT WIL HAVE A CERTIFICATE OF ATTENDANCE AT A DEPARTMENT OF THE ENVIRONMENT APPROVED TRAINING PROGRAM FOR THE CONTROL OF SEDIMENT AND EROSION BEFORE BEGINNING THE PROJECT. I ALSO AUTHORIZE PERIODIC ON-SITE INSPECTIONS BY THE HOWARD SOIL CONSERVATION DISTRICT



THIS DEVELOPMENT PLAN IS APPROVED FOR SOIL EROSION AND SEDIMENT CONTROL BY THE HOWARD SOIL CONSERVATION DISTRICT.



APPROVED: HOWARD COUNTY DEPARTMENT OF PLANNING AND

408/10

DATE

4/8/10

CHIEF, DEVELOPMENT ENGINEERING DIVISION

CHIEF, DIVISION OF LAND DEVELOPMENT

DATE NO. **REVISION** OWNER TROTTER POINT LLC ATTN: BRIAN BOY

11807 WOLLINGFORD CT CLARKSVILLE, MD 21029 T: 410.792.2565

DEVELOPER TROTTER POINT LLC ATTN: BRIAN BOY 9695 NORFOLK AVENUE LAUREL, MD 20723

T: 410.792.2565

TROTTER POINT A RESUBDIVISION OF FOREST HILLS LOT 15, PLAT BOOK 5, P. 4 AREA TAX MAP 35 GRID 2 PARCEL 8 ZONED R-20

5TH ELECTION DISTRICT HOWARD COUNTY, MARYLAND SINGLE FAMILY DETACHED HOMES

SEDIMENT AND **EROSION CONTROL DETAILS**

Patton Harris Rust & Associates, pc Engineers. Surveyors. Planners. Landscape Architects.



PROJECT

8818 Centre Park Drive Columbia, MD 21045 **T** 410.997.8900

F 410.997.9282



DESIGNED BY: RFP DRAWN BY: KAD

PROJECT NO SDP\C400SDP06.DWG

SCALE : AS SHOWN

DRAWING NO. <u>6</u> OF <u>12</u>

-ORIGINAL GROUND

1. INSTALL THE MATERIAL PER THE MANUFACTURER'S INSTRUCTIONS INCLUDING SURFACE

GOOD CONTACT WITH THE GROUND WITH NO WRINKLES OR VOID SPACES BELOW THE

2. FILL VOIDS IN THE MATERIAL WITH TOPSOIL BEFORE SODDING OR SEEDING. DO NOT PLACE

3. MATERIAL MUST BE ENKAMAT 7010, ENKAMAT 7020, TENSAR TM-3000, PYRAMAT, OR OTHER

4. TURF REINFORCEMENT IS NOT MEANT TO SERVE AS AN EROSION CONTROL MAT. IF

PREPARED SEED BED TO HOLD THE SEED IN PLACE. THE PURPOSE OF THE TURF

APPROVED EQUIVALENT. TO BE CONSIDERED AS AN EQUIVALENT, THE MATERIAL MUST BE

NECESSARY, A BIODEGRADABLE MATERIAL SUCH AS EXVELSIOR MAY BE PLACED OVER THE

REINFORCEMENT MATERIAL IS TO ADD STRENGTH TO THE ROOT SYSTEM AFTER GERMINATION.

BE WITHIN THE ROOT ZONE FOR IT TO FUNCTION PROPERLY.

A SINGLE BONDED TURF REINFORCEMENT MATERIAL.

PREPARATION AND STAPLING. IT IS VERY IMPORTANT THAT THE MATERIAL BE INSTALLED IN

FABRIC. STAPLES MUST BE PLACED IN A DIAMOND PATTERN APPROXIMATELY 18" APART.

MORE THAN ONE HALF INCH (1/2) OF TOPSOIL OVER THE MATERIAL. THE MATERIAL MUST

S" MIN.

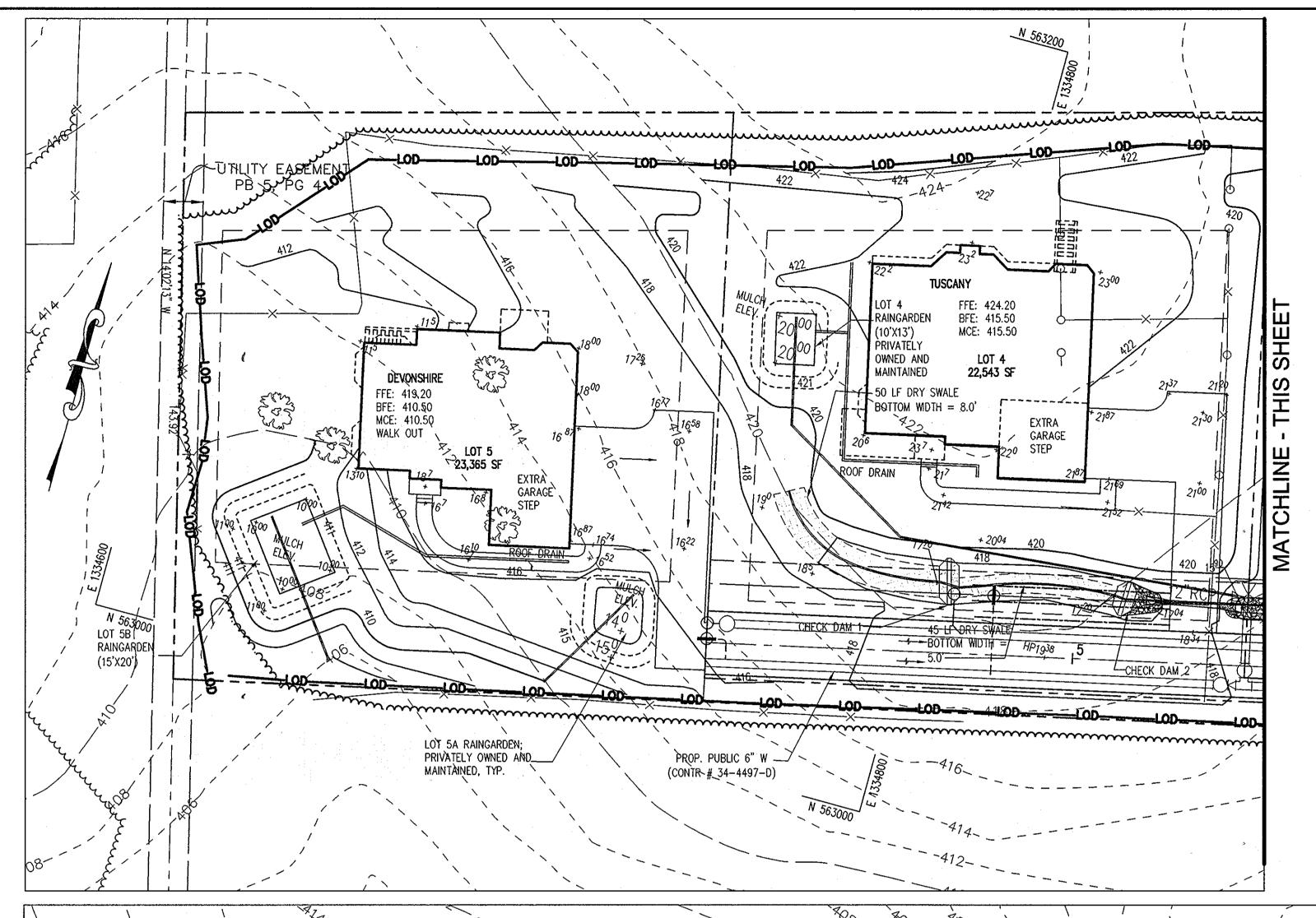
INITIAL LOCATION OF SUPER SILT FENCE & LOCATION (AS SHOWN ON PLAN)-

TYPICAL SUPER SILT FENCE INTALLATION AT PIPE OUTFALL

"PROFESSIONAL CERTIFICATION. I HEREBY CEYTIFY THAT
THESE DOCUMENTS WERE PROPARED OR APPROVED BY ME,
AND THAT I AM A DULY LICENSED PROFESSIONAL ENGINEER
UNDER THE LAWS OF THE STATE OF MARYLAND, LICENSE

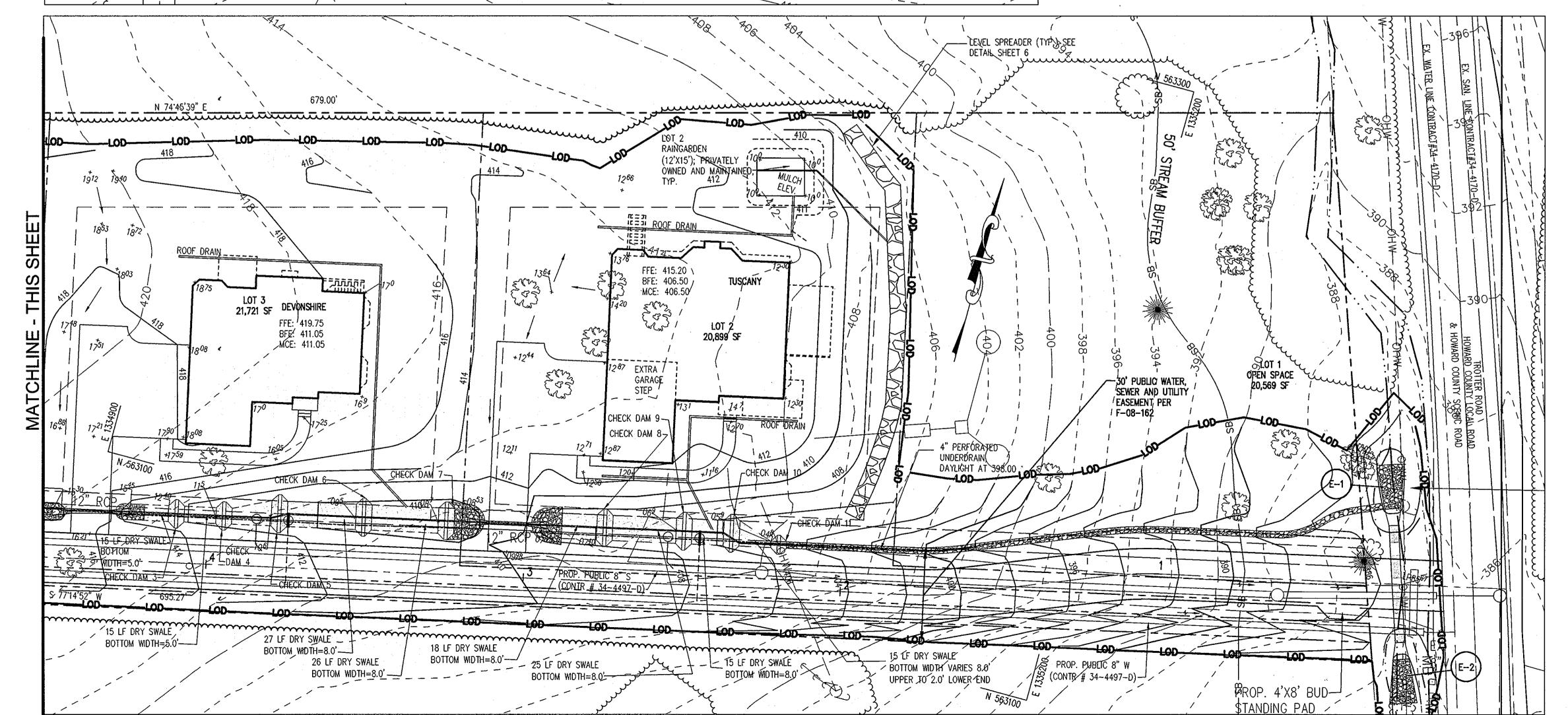
DATE: FEBRUARY 3, 2010

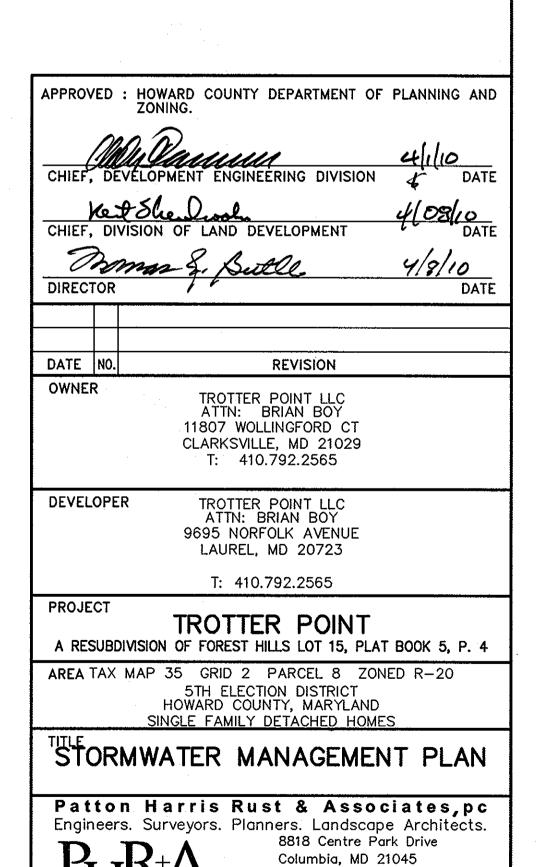
NO. 16956, EXPIRATION DATE: 6-9-2010.



	STO	RMWATER	R MANAGE	EMENT REQUIREMENTS
			REQL	JIRED
DRAINAGE AREA	Cpv (AC-FT)	WQ∨ (AC-FT)	Rev (AC-FT)	COMMENTS
Α	NOT REQD.	0.0094	0.0024	WQv & Rev PROVIDED BY RAINGARDEN
В	NOT REQD.	0.0373	0.0093	WQv & Rev PROVIDED BY 0-1 DRY SWALE
С	NOT REQD.	0.0053	0.0011	WQv & Rev PROVIDED BY RAINGARDEN
			PRO\	/IDED
DRAINAGE AREA	Cpv (AC-FT)	WQ∨ (AC-FT)	Rev (AC-FT)	COMMENTS
Α	NOT REQD.	0.0094	0.0024	WQv & Rev PROVIDED BY RAINGARDEN
В	NOT REQD.	0.0379	0.0093	WQv & Rev PROVIDED BY 0-1 DRY SWALE
С	NOT REQD.	0.0053	0.0011	WQv & Rev PROVIDED BY RAINGARDEN

	STOR	MWATER	MANAGE	MENT SU	MMARY TABLE							
	PRE-D	EVELOPM	ENT DRAI	NAGE AR	REAS (EXISTING)							
DRAINAGE AREA (AC)	Cpv (AC-FT)	Qp 1 (CFS)	Qp 10 (CFS)	Qp 100 (CFS)	COMMENTS							
A (3.07)	NOT REQD.	0.1	2.8	6.5								
B (1.17)	NOT REQD.	0.1	2.0	4.3								
C (1.05)	NOT REQD.	0.4	2.4	4.6								
TOTAL		0.5	6.2	13.4								
	POST-DEVELOPMENT DRAINAGE AREAS (PROPOSED)											
DRAINAGE AREA (AC)	Cpv (AC-FT)	Qp 1 (CFS)	Qp 10 (CFS)	Qp 100 (CFS)	COMMENTS							
A (3.06)	NOT REQD.	0.3	3.5	7.4	Cpv NOT REQUIRED (Qp1 < 2 CFS)							
B (1.35)	NOT REQD.	0.4	. 2.4	4.5	Cpv NOT REQUIRED (Qp1 < 2 CFS)							
C (1.02)	NOT REQD.	0.3	2.2	4.3	Cpv NOT REQUIRED (Qp1 < 2 CFS)							
TOTAL		0.4	4.9	13.1								





T 410.997.8900 **F** 410.997.9282

DESIGNED BY : JWC

PROJECT NO : 12880-1 ...

DATE : FEBRUARY 3, 2010

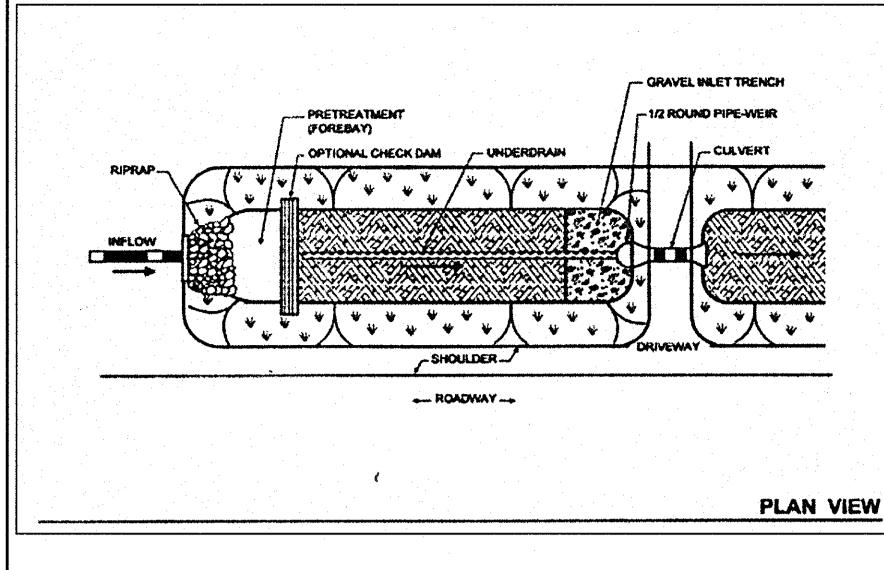
DRAWING NO. <u>7</u> OF <u>12</u>

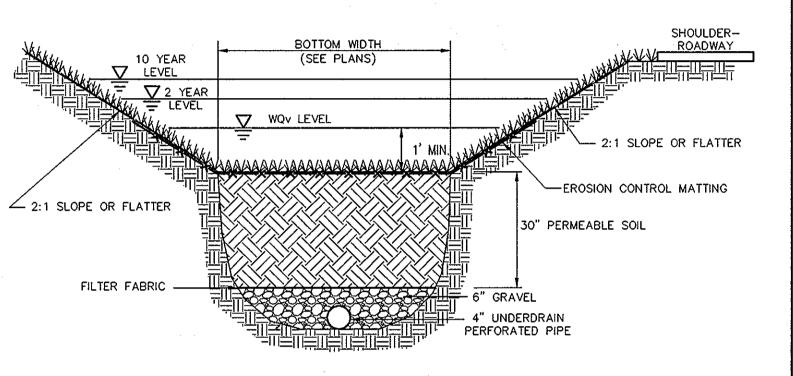
DRAWN BY: PJS

SCALE : 1"=20'

"PROFESSIONAL DERTIFICATION. I HEREBY CERTIFY THAT THESE DOCUMENTS WERE PREPARED OR APPROVED BY ME THAT THAT THAT THAT THAT I AM A DULY LICENSED PROFESSIONAL ENGINEE UNDER THE LAWS OF THE STATE OF MORYLAND, LICENSE NO. 16956, EXPIRATION DATE: 6–9–2010."

SDP-09-024





DRY SWALE DETAIL

CONSTRUCTION SPECIFICATIONS . THE SUBGRADE FOR THE FILTER, RIP-RAP, OR GABION SHALL BE PREPARED TO THE REQUIRED LINES AND GRADES. ANY FILL REQUIRED IN THE SUBGRADE SHALL BE COMPACTED TO A DENSITY OF APPROXIMATELY THAT OF THE SURROUNDING UNDISTURBED MATERIAL. INSTALLED RESPECTIVELY IN THE RIP-RAP OR FILTER.

SECTION

. THE ROCK OR GRAVEL SHALL CONFORM TO THE SPECIFIED GRADING LIMITS WHEN

. "SE" GEOTEXTILE OR BETTER SHALL BE PROTECTED FROM PUNCHING, CUTTING, OR TEARING. ANY DAMAGE OTHER THAN AN OCCASIONAL SMALL HOLE SHALL BE REPAIRED BY PLACING ANOTHER PIECE OF GEOTEXTILE FABRIC OVER THE DAMAGED SECTION, WHETHER FOR REPAIRS OR FOR JOINING TWO PIECES OF GEOTEXTILE FABRIC, IT SHALL BE A MINIMUM OF ONE FOOT.

STONE CHECK DAM

IN DRY SWALE

DITCH PROFILE

CROSS SECTION

418.7

418.20

413.40

412.50

411.60

410.50

409.70

408.40

407.90

406.9

405.8

Construction Specifications

1. Swales and ditches shall be prepared in accordance with the construction specifications described in Section A-2 of the MDE SWM Manual, Standards and Specifications for Temporary Swale.

2. The check dam shall be constructed of 4"-7" stone. The stone shall be

placed so that it completely covers the width of the channel and keyed into the channel banks.

4. The maximum height of the check dam at the center shall not exced 2'.

5. The upstream sideof the check dam shall be lined with approximately 1" of 3/4" to 11/2" crushed aggregate.

3. The top of the check dam shall be constructed so the the center is

approximately 6" lower than the outer edges, forming a weir that

PIPE (SEE TABLE)

4"

6"

6"

6"

GEOTEXTILE CLASS 'C'

BOTTOM

WIDTH

8.0

5.0

8.0

8.0

8.0

8.0

воттом

ELEV.

417.7

412.4

411.5

417.2

410.6

409.5

408.7

406.9

10

407.4

405.9

404.8

1' THICK LAYER 3/4" TO 11/2" CRUSHED AGGREGATE (WASHED)

STANDARD SYMBOL

OFFSET

18.0' RT

15.6' RT

15.5' RT

15.5' RT

17.0' RT

17.0' RT

17.0' RT

17.0' RT

17.0' RT

17.0' RT

14.0' RT

CL STA.

5+32

4+87

3+95

3+77

3+51

3+25

2+75

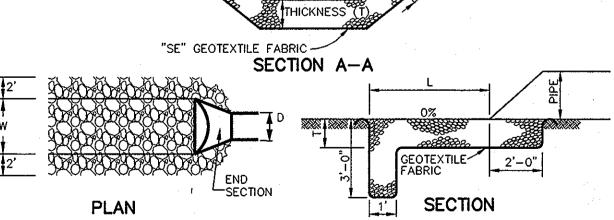
2+50

2+35

2+20

4. STONE FOR THE RIP-RAP OR GABION OUTLETS MAY BE PLACED BY EQUIPMENT. THEY SHALL BE CONSTRUCTED TO THE FULL COURSE THICKNESS IN ONE OPERATION AND AND IN SUCH A MANNER AS TO AVOID DISPLACEMENT OF UNDERLYING MATERIALS. THE STONE FOR RIP-RAP OR GABION OUTLETS SHALL BE DELIVERED AND PLACED IN A MANNER THAT WILL ENSURE THAT IT IS REASONABLY HOMOGENOUS WITH THE SMALLER STONES AND SPALLS FILLING THE VOIDS BETWEEN THE LARGER STONES. RIP-RAP SHALL BE PLACED IN A MANNER TO PREVENT DAMANGE TO THE FILTER BLANKET OR GEOTEXTILE FABRIC. HAND PLACEMENT WILL BE REQUIRED TO THE EXTENT NECESSARY TO PREVENT DAMAGE TO THE PERMANENT WORKS.

. THE STONE SHALL BE PLACED SO THAT IT BLENDS IN WITH THE EXISTING GROUND. IF THE STONE IS PLACED TOO HIGH THEN THE FLOW WILL BE FORCED OUT OF THE CHANNEL AND SCOUR ADJACENT TO THE STONE WILL OCCUR.



RIPRAP TO BE EMBEDDED IN PROPOSED TRANSITION SECTION

	<u>1-</u>	PLA	NN	END SEC	TION	3.		SECTIO	N	.*
		STRUCTURE	MEDIAN STONE DIA.	LENGTH (L)	WIDTH	(W)	THICKNESS (T)	Q ₁₀	V ₁₀	^d 10
l		E-1	9.5" CL I	14'	9'	9'	19"	22.30	6.64 *	1.23
ı		E-2	9.5" CL I	14'	9'	9'	19"	22.30	6.64*	1.23
İ		LOT 2	9.5" CL I	5'	8'	8'	19"	1.59	4.14	0.49
		LOT 3	9.5" CL I	5'	5°.	5'	19"	1.74	4.23	0.52
	•	LOT 4	9.5" CL I	5'	8'	5'	19"	0.37	2.77	0.23

NOTE: Q, V & DEPTH CALCULATED AT END OF RIPRAP OUTLET CHANNEL. * VALUES GIVEN FOR E-1 & E-2 ARE Q_{25} , V_{25} & d_{25} .

RIPRAP OUTLET PROTECTION DETAIL

OPERATION AND MAINTENANCE SCHEDULE FOR PRIVATELY OWNDED AND MAINTAINED OPEN CHANNEL SYSTEMS (O-1 AND O-2)

THE OPEN CHANNEL SYSTEM SHALL BE INSPECTED ANNUALLY AND AFTER MAJOR STORMS. INSPECTIONS SHALL BE PERFORMED DURING WET WEATHER TO DETERMINE IF THE FACILITY IS

THE OPEN CHANNEL SHALL BE MOWED A MINIMUM OF AS NEEDED DURING THE GROWING SEASON TO MAINTAIN A MAXIMUM GRASS HEIGHT OF LESS THAN 6 INCHES.

DEBRIS AND LITTER SHALL BE REMOVED DURING REGULAR MOWING OPERATIONS AND AS NEEDED. VISIBLE SIGNS OF EROSION IN THE OPEN CHANNEL SYSTEM SHALL BE REPAIRED AS SOON AS IT IS

7 4" PERF. PVC UNDERDRAIN @ 0.0%

4" NON-PERF. PVC UNDERDRAIN -

@ 0.5% OR

4" NON-PERF. PVC

OR GREATER

UNDERDRAIN @ 0.5% —

GREATER

TYPE I RAINGARDEN

LANDSCAPE PLAN

NOT TO SCALE

TYPE II RAINGARDEN

LANDSCAPE PLAN

NOT TO SCALE

4" PERF. PVC UNDERDRAIN @ 0.0%

RAINGARDEN PLANT LIST NOTES:

WOODY LANDSCAPE PLANTS

1. PLANT ONE JIM DANDY WINTERBERRY PER EVERY 5 RED SPRITE WINTERBERRIES

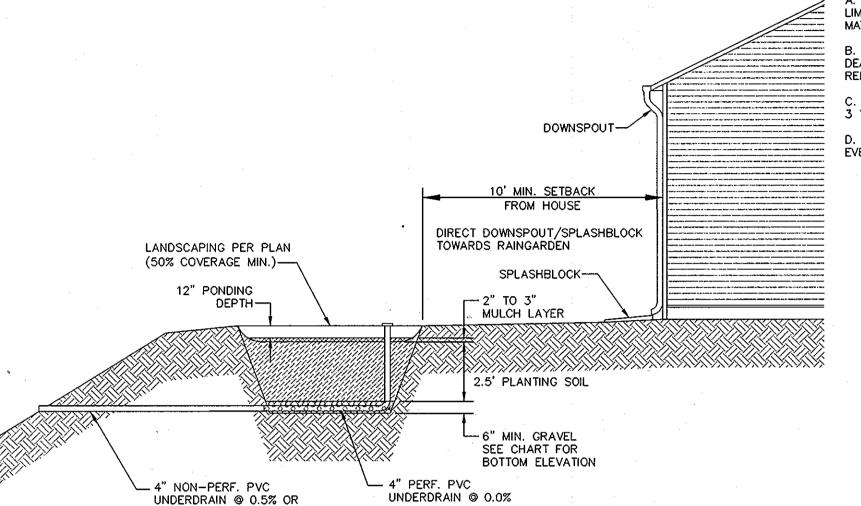
*** KNOWN TO TOLERATE INNUNDATION AS WELL AS DRY AREAS ACCORDING TO DIRR, MICHAEL A., MANUAL OF

TABLE A.4 IN APPENDIX A OF THE MARYLAND MODEL STORMWATER MANAGEMENT ORDINANCE JULY 2000.

* HYDROLOGIC ZONES ACCORDING TO APPENDIX A OF THE MARYLAND MODEL STORMWATER MANAGEMENT ORDINANCE JULY

**** COMMONLY USED BIORETENTION SPECIES ACCORDING TO

REMOVE SILT IN THE OPEN CHANNEL SYSTEM WHEN IT EXCEEDS 25% OF THE ORIGINAL WQ



TYPE I RAINGARDEN PROFILE

NOT TO SCALE

	· · · · · · · · · · · · · · · · · · ·	· · · · · · · · · · · · · · · · · · ·	
MATERIA	L SPECIFICATIONS FOR RA	INGARDENS	
MATERIAL	SPECIFICATION	SIZE	NOTES
PLANTING SOIL	SAND: 30% TO 60% SILT: 30% TO 55% CLAY: 0% TO 25%	N/A	USDA SOIL TYPES LOAMY SAND, SANDY LOAM, OR LOAM
MULCH	SHREDDED HARDWOOD	N/A	AGED SIX MONTHS MINIMUM
GEOTEXTILE	CLASS "C" (ASTM D-4751) GRAB TENSILE STRENGTH (ASTM D-4832) PUNCTURE RESISTANCE (ASTM D-4833)	N/A	USE AS NECESSARY BENEATH UNDERDRAINS ONLY.
GRAVEL	AASHTO M-43 #57 OR #67	3/8" TO 3/4"	
UNDERDRAIN PIPING	F 758, TYPE PS 28 OR AASHTO M-278	4" RIGID SCHEDULE 40 PVC, SDR 35, OR HDPE	3/8" PERF. @ 6" ON CENTER, 4 HOLES PER ROW; MIN. OF 2" GRAVEL OVER PIPES; GRAVEL NOT NECESSARY BENEATH PIPES.

OPERATION AND MAINTENANCE SCHEDULE FOR RAIN GARDENS

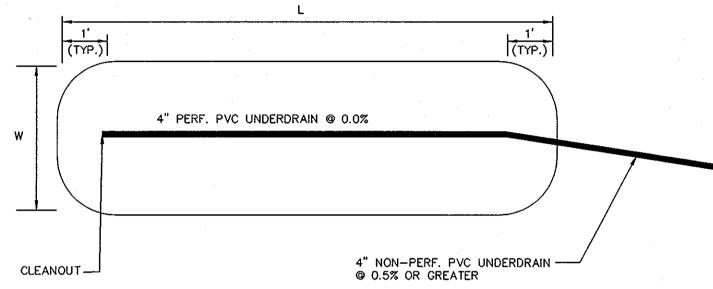
A. ANNUAL MAINTENANCE OF PLANT MATERIAL, MULCH LAYER AND SOIL LAYER IS REQUIRED. MAINTENANCE OF MULCH AND SOIL IS LIMITED TO CORRECTING AREAS OF EROSION OR WASH OUT. ANY MULCH REPLACEMENT SHALL BE DONE IN THE SPRING, PLANT MATERIAL SHALL BE CHECKED FOR DISEASE AND INSECT INFESTATION AND MAINTENANCE WILL ADDRESS DEAD MATERIAL AND PRUNING.

SCHEDULE OF PLANT INSPECTION WILL BE TWICE A YEAR IN SPRING AND FALL. THIS INSPECTION WILL INCLUDE REMOVAL OF DEAD AND DISEASED VEGETATION CONSIDERED BEYOND TREATMENT, TREATMENT OF ALL DISEASED TREES AND SHRUBS AND REPLACEMENT OF ALL DEFICIENT STAKES AND WIRES.

MULCH SHALL BE INSPECTED EACH SPRING. REMOVE PREVIOUS MULCH LAYER BEFORE APPLYING NEW LAYER ONCE EVERY 2 TO

SOIL EROSION SHALL BE ADDRESSED ON AN AS NEEDED BASIS, WITH A MINIMUM OF ONCE PER MONTH AND AFTER HEAVY STORM

LOT	#	SIZE	TYPE	TOP EL. AT MULCH LAYER	4" PERF. PIPE INV.	4" PIPE OUTFALL INV.	4" NON-PERF LINEAR FEET	Ľ*	W*	BOTTOM ELEVATION
2	1	180 SF	ī	410.0	406.75	406.50	51	15'	12'	406.75
4	1	130 SF	Ī	420.00	416.75	415.90	143	13'	10'	416.75
5	Α	130 SF	I ,	414.00	410.75	410.00	19	12'	12'	410.75
5	В	300 SF	. 11	410.00	406.75	406.00	16	20'	15'	406.75



RAINGARDEN SPECIFICATIONS

PLANTING SOIL SHOULD BE SANDY LOAM, LOAMY SAND, OR A LOAM/SAND MIX AND SHOULD CONTAIN A MINIMUM 35 TO 60% SAND BY VOLUME. THE CLAY CONTENT SHOULD BE LESS THAN 25%. THE SOIL SHOULD BE FREE OF STONES, STUMPS, ROOTS, OR OTHER WOODY MATERIAL OVER 1" IN DIAMETER. ONE SIMPLE METHOD OF FOR PRODUCING SUITABLE PLANTING SOIL IS TO MIX THREE PARTS OF COMMERCIALLY AVAILABLE WASHED SAND WITH TWO PARTS TOPSOIL TO PRODUCE A HOMOGENEOUS SOIL PLANTING SOIL SHOULD BE PLACED IN 12" TO 18" LAYERS TAHT ARE LOOSELY COMPACTED (TAMPED LIGHTLY WITH A BACKHOE BUCKET) TO A DEPTH OF 23 FEET.

RAINGARDEN MULCH SHOULD BE STANDARD LANDSCAPE STYLE, SINGLE OR DOUBLE SHREDDED HARDWOOD MULCH. THE MULCH SHOULD BE WELL AGED, UNIFORM IN COLOR, AND FREE OF OTHER MATERIALS SUCH AS WEEDS OR ROOTS. GRASS CLIPPINGS ARE UNACCEPTABLE AS A MULCH MATERIAL. MULCH SHOULD BE APPLIED TO A MAXIMUM DEPTH OF THREE INCHES, RAINGARDENS SHOULD BE REMULCHED ON AN ANNUAL BASIS.

UNDERDRAINS SHALL CONSIST OF A 4" DIAMTER RIGID SCHEDULE 40 (OR SDR 35) PVC PIPE (SLOTTED HDPE IS ALSO ACCEPTABLE) THAT IS PERFORATED WITHIN THE RAINGARDEN. PERFORATIONS SHALL BE 3/8" DIAMTER MINIMUM AT 6" ON CENTER WITHA MINIMUM OF 4 HOLES PER ROW. UNDERDRAINS SHALL BE PLACED ON A 3' WIDE SECTION OF FILTER CLOTH (CLASS "C" GEOTEXTILE). THE PIPE IS PLACED NEXT, FOLLOWED BY THE GRAVEL BEDDING. THE MAIN COLLECTOR PIPE FOR UNDERDRAIN SYSTEMS SHALL BE CONSTRUCTED AT A MINIMUM SLOPE OF 0.5%. AT LEAST ONE OBSERVATION WELL/CLEANOUT MUST BE PROVIDED PER RAINGARDEN. A RODENT GUARD SHOULD BE INSTALLED AT THE DOWNSTREAM END OF UNDERDRAINS TO PREVENT MICE AND LARGER RODENTS FROM ENTRY. A TYPICAL RODENT GUARD CONSISTS OF A 3/8" HEX-HEAD BOLT THROUGH THE PIPE HORIZONTALLY. NUTS ARE PLACED ON BOTH THE INSIDE AND OUTSIDE OF THE PIPE.

RAINGARDENS SHALL NOT BE CONSTRUCTED UNTIL ALL CONTRIBUTING DRAINAGE AREA HAS BEEN STABILIZED.

FOR PLANT INSTALLATION ROOT STOCK OF THE PLANT MATERIAL SHALL BE KEPT MOIST DURING TRANSPORT AND ON-SITE STORAGE. THE PLANT ROOT BALL SHOULD BE PLANTED SO THAT 1/8 OF THE BALL IS ABOVE THE FINAL GRADE SURFACE. THE DIAMTER OF THE PLANTING PIT SHOULD BE AT LEAST SIX INCHES LARGER THAN THE DIAMETER OF THE PLANTING BALL. SET AND MAINTAIN THE PLANT STRAIGHT (UPRIGHT) DURING THE PLANTING PROCESS. THOROUGHLY WATER GROUND BED COVER AFTER INSTALLATION. GRASSES AND LEGUME SEED SHOULD BE DRILLED INTO THE SOIL TO A DEPTH OF AT LEAST ONE INCH. GRASS AND LEGUME PLUGS SHALL BE PLANTED FOLLOWING THE NON-GRASS GROUND COVER SPECIFICATIONS.

THE TOPSOIL SPECIFICATIONS PROVIDE ENOUGH ORGANIC MATERIAL TO ADEQUATELY SUPPLY NUTRIENTS FROM NATURAL CYCLING. THE PRIMARY FUNCTION OF THE RAINGARDEN IS TO IMPROVE WATER QUALITY. ADDING FERTILIZERS DEFEATS, OR AT A MINIMUM, IMPEDES THIS GOAL. ONLY ADD FERTILIZER IF WOOD CHIPS OR MULCH IS USED TO AMEND THE SOIL.

KEY	QTY. PER GARDEN	SCIENTIFIC/ COMMON NAME	SIZE	ROOT	SPACING	ZONE*
IG	3	ILEX GLABRA INKBERRY	18"-24" HT.	CONT.	PLANT AS SHOWN	(2,3), 4
١٧	3	ITEA VIRGINICA 'HENRY'S GARNET' VIRGINIA SWEETSPIRE	2.5'-3' HT.	CONT.	PLANT AS SHOWN	***
СТ	8	CAREX TYPHINA CAT-TAIL SEDGE	1 QUART	CONT.	18" SPACING	(2,3), 4
IB	8	IRIS VERSICOLOR 'BLUE FLAG' BLUE FLAG IRIS	1 GAL.	CONT.	18" SPACING	(1 ,2), 3
LC	6	LOBELIA CARDINALIS CARDINAL FLOWER	1 GAL.	CONT.	18" SPACING	1, (2, 3), 4

		RAINGARDEN PI	ANT LIST	- TYF	PE II	
KEY	QTY. PER GARDEN	SCIENTIFIC/ COMMON NAME	SIZE	ROOT	SPACING	ZONE*
IG	5	ILEX GLABRA INKBERRY	18"—24" HT.	CONT.	PLANT AS SHOWN	(2,3), 4
IR	6	ILEX VERTICILLATA 'RED SPRITE' AND 'JIM DANDY' RED SPRITE AND JIM DANDY WINTERBERRY	18"-24" HT.	CONT.	SEE NOTE 1	1,(2,3)
IV	5	ITEA VIRGINICA 'HENRY'S GARNET' VIRGINIA SWEETSPIRE	2.5'-3' HT.	CONT.	PLANT AS SHOWN	***
СТ	8	CAREX TYPHINA CAT-TAIL SEDGE	1 QUART	CONT.	18" SPACING	(2,3), 4
IB ·	6	IRIS VERSICOLOR 'BLUE FLAG' BLUE FLAG IRIS	1 GAL.	CONT.	18" SPACING	(1 ,2), 3
JE	6	JUNCUS EFFUSUS SOFT RUSH	1 QUART	CONT.	18" SPACING	(2,3), 4
LC.	5.	LOBELIA CARDINALIS CARDINAL FLOWER	1 GAL.	CONT.	18" SPACING	1, (2, 3), 4

TYPICAL RAINGARDEN

PLAN NOT TO SCALE

APPRO\	∕ED :	HOWARD COUNTY DEPARTMENT OF ZONING.	PLANNING AND
CHIFF	<u>M</u>	ADULUULU DIVISION	4/1/10 DATE
	Ken	ISON OF LAND DEVELOPMENT	409(0
	non	nas J. Butles	4/8/10 DATE
DATE	NO.	REVISION	
OWNE	R	TROTTER POINT LLC ATTN: BRIAN BOY 11807 WOLLINGFORD CT CLARKSVILLE, MD 21029 T: 410.792.2565	
DEVEL	OPER	TROTTER POINT LLC ATTN: BRIAN BOY 9695 NORFOLK AVENUE	

9695 NORFOLK AVENUE LAUREL, MD 20723

T: 410.792.2565

PROJECT TROTTER POINT

A RESUBDIVISION OF FOREST HILLS LOT 15, PLAT BOOK 5, P. 4 AREA TAX MAP 35 GRID 2 PARCEL 8 ZONED R-20

5TH ELECTION DISTRICT HOWARD COUNTY, MARYLAND SINGLE FAMILY DETACHED HOMES

STORMWATER MANAGEMENT DETAILS

Patton Harris Rust & Associates,pc Engineers. Surveyors. Planners. Landscape Architects. 8818 Centre Park Drive Columbia, MD 21045



DESIGNED BY: RFP DRAWN BY: KAD

T 410.997.8900 **F** 410.997.9282

PROJECT NO 12888-1-1\PLAN SDP\C400SDP08.DWG DATE : FEBRUARY 3, 2010 SCALE : AS SHOWN

DRAWING NO. <u>8</u> OF <u>12</u> NO. 16958, EXPIRATION DATE: 6-9-2010."

24"x38" EL. RCP STORM SEWER PROFILE

LRIPRAP OUTLET PROTECTION SEE DETAIL

d50=9.5" (CL I)

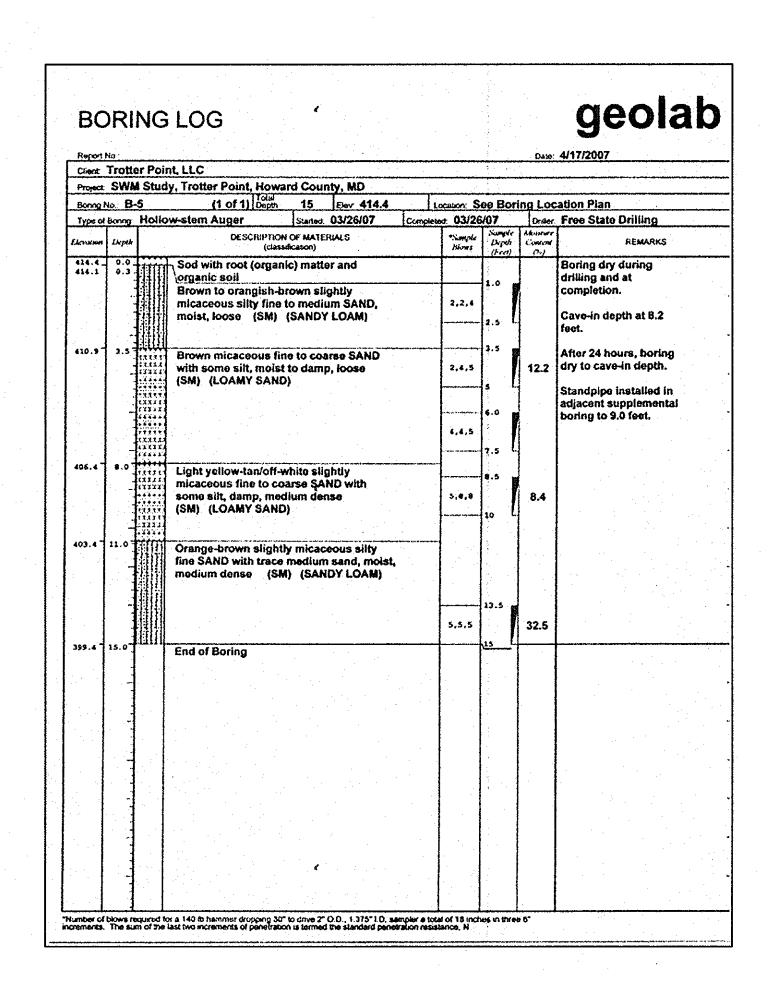
			STRUC	TURE S	CHEDULE	
NUMBER	Loc	CATION	PIPE	e inverts	SIZE	REMARKS
	NORTHING	EASTING	INV. IN	INV. OUT		
E-1	N 563184.0445	E 1335297.0186	-	381.59	24" X 38"	TO BE SUPPLIED BY PIPE MANUFACTURER
E-2	N: 563148.6114	E 1335308.7734	_	381.35	24" X 38"	TO BE SUPPLIED BY PIPE MANUFACTURER

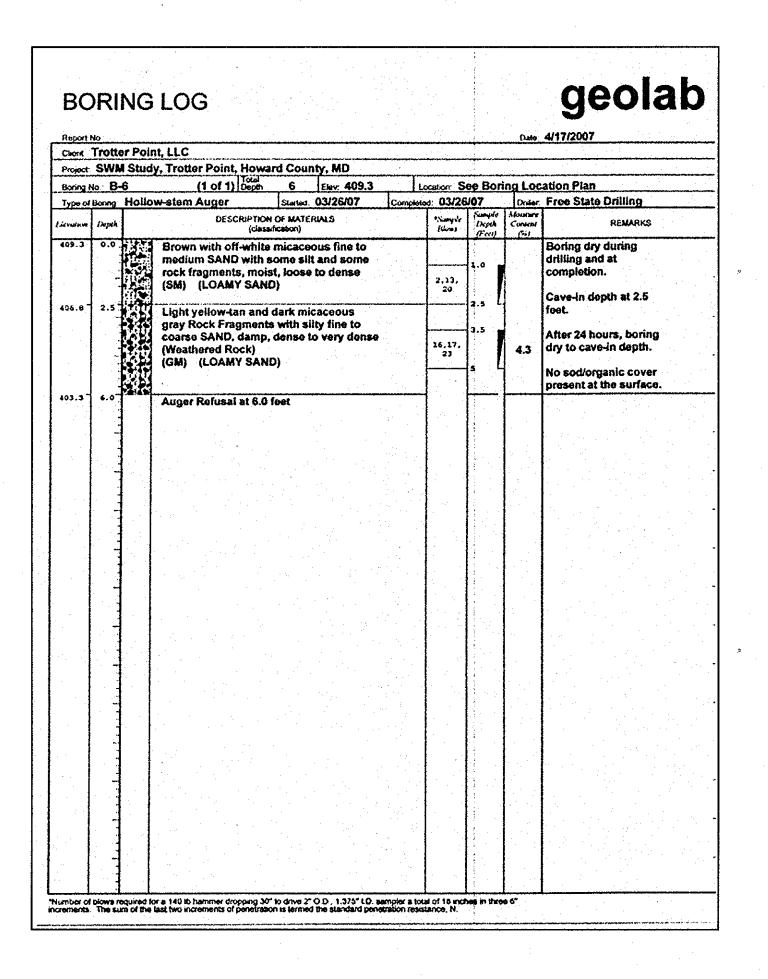
Bonng No : Type of Bo Elevative Di 413.8 0 413.7 0	rotter SWM S B-1	Stud	(1 of 1) Depth 12 Elev #-stem Auger Starled 03/2 DESCRIPTION OF MATERIALS (classification) Sod and forest litter with root (organic) matter and organic soil Brown to orangish-brown slightly micaceous sitty clayey fine to me SAND with traces coarse sand and fragments, moist, loose (SC) (LOAM) Dark orange-brown slightly micace clayey sitty fine to medium SAND, loose (SM-SC) (SANDY LOAM)	dium d rock	Location: repleted: 03/ *Ximp Nime 2,3,	26/07 Nample Depth (Feet) 1.0 4 2.5	ring Loc	
Bonng No. Type of Bon Elevation D. 413.9 C. 413.9 C. 410.8 3	B-1 Dorng H		(1 of 1) Tolking Tolking Tolking Televisian Auger Started 03/2 DESCRIPTION OF MATERIALS (classification) Sod and forest litter with root (organic) matter and organic soil Brown to orangish-brown slightly micaceous sity clayey fine to mer SAND with traces coarse sand an fragments, moist, loose (SC) (LOAM) Dark orange-brown slightly micace clayey sity fine to medium SAND, loose (SM-SC) (SANDY LOAM)	dium d rock	mpleted 03/ *:ump #:mm	26/07 Nample Depth (Feet) 1.0 4 2.5	Dester Musture Content (51)	REMARKS Boring dry during drilling and at completion. Cave-in depth at 6.0 feet. After 24 hours, boring
Type of Box Elevation Di 413.8 0 413.7 0 410.8 3	Orang H	ollo	DESCRIPTION OF MATERIALS (classification) Sod and forest litter with root (organic) matter and organic soil. Brown to orangish-brown slightly micaceous sity clayey fine to mer SAND with traces coarse sand and fragments, moist, loose (SC) (LOAM) Dark orange-brown slightly micac clayey sity fine to medium SAND, loose (SM-SC) (SANDY LOAM)	dium dium d rock	mpleted 03/ *:ump #:mm	26/07 Nample Depth (Feet) 1.0 4 2.5	Dester Musture Content (51)	REMARKS Boring dry during drilling and at completion. Cave-in depth at 6.0 feet. After 24 hours, boring
Elevation D. 413.8 0 413.0 410.8 3	0.0 0.0		DESCRIPTION OF MATERIALS (classification) Sod and forest litter with root (organic) matter and organic soil Brown to orangish-brown slightly micaceous silty clayey fine to mer SAND with traces coarse sand and fragments, moist, loose (SC) (LOAM) Dark orange-brown slightly micace clayey silty fine to medium SAND, loose (SM-SC) (SANDY LOAM)	dium d rock	*None Bion.	Nample Depth (Feet)	Mouture Content (51)	REMARKS Boring dry during drilling and at completion. Cave-in depth at 6.0 feet. After 24 hours, boring
413.8 0	0.0		(classification) Sod and forest litter with root (organic) matter and organic soil Brown to orangish-brown slightly micaceous sity clayey fine to me SAND with traces coarse sand and fragments, moist, loose (SC) (LOAM) Dark orange-brown slightly micace clayey sitty fine to medium SAND, loose (SM-SC) (SANDY LOAM)	dium d rock cous , moist,	2.3.	1.0 4 2.5	Gu.	Boring dry during drilling and at completion. Cave-in depth at 6.0 feet. After 24 hours, boring
410.8	0.0		(organic) matter and organic soil Brown to orangish-brown slightly micaceous sity clayey fine to me SAND with traces coarse sand an fragments, moist, loose (SC) (LOAM) Dark orange-brown slightly micac clayey sity fine to medium SAND, loose (SM-SC) (SANDY LOAM)	dium d rock cous , moist,	*****	2.5	240	drilling and at completion. Cave-in depth at 6.0 feet. After 24 hours, boring
410.8			Brown to orangish-brown slightly micaceous sitty clayey fine to mer SAND with traces coarse sand and fragments, moist, loose (SC) (LOAM) Dark orange-brown slightly micac clayey sitty fine to medium SAND, loose (SM-SC) (SANDY LOAM)	dium d rock cous , moist,	*****	2.5	240	Completion. Cave-in depth at 6.0 feet. After 24 hours, boring
	3.0		SAND with traces coarse sand and fragments, moist, loose (SC) (LOAM) Dark orange-brown slightly micac clayey sitty fine to medium SAND, loose (SM-SC) (SANDY LOAM)	d rock	*****	2.5 3.5	240	feet. After 24 hours, boring
	3.0 CXXXXXXXXXXXXXXXXXXXXXXXXXXXXXXXXXXXX		fragments, moist, loose (SC) (LOAM) Dark orange-brown slightly micac clayey sitty fine to medium SAND, loose (SM-SC) (SANDY LOAM)	coous	3,4,	3.5	24.0	feet. After 24 hours, boring
	CYCNON CONTROL TO THE CONTROL THE CONTROL TO THE CONTROL TO THE CONTROL TO THE CONTROL TO THE CO		Dark orange-brown slightly micac clayey sitty fine to medium SAND, loose (SM-SC) (SANDY LOAM)	, moist,	3,4,1		24.0	
407.*			clayey sitty fine to medium SAND, loose (SM-SC) (SANDY LOAM)	, moist,	3,4,	5	24.0	
407.*	* O THE				1	4	11 -7.0	I ary so aurum mapan
407.*		3.5			~	5	1	Standpipe installed in
		37.0	Ph			-6.0		adjacent supplemental boring to 8.0 feet.
			Brown with orangish/yellowish-brallghtly micaceous fine to medium		3,5,6	1		
	1::	} ;	with some silt, moist, medium den (SM) (LOAMY SAND)	180		7.5		
. 1	477		(SM) (LOAM! SAND)			6.5		
	- 1			•	5,7,1		17.4	
	- 13					10		
	- 41					70.5		
	- 13				12,12 12	•	16.1	
12	2 0 -	::. 	End of Boring			12	 	
	-							
]	.		4.5				
	-							
	-]							
	1							
	1							
	1						†	
	1							
	7							
	1							
	1						1	
	:]							
				· .				

Neport i	Na	+ 1 ,				_	geolal	
		r Poir	nt, LLC			(346)	4/17/2007	
			y, Trotter Point, Howard County, MD		+			
Bonng i	ю. В-	2	(1 of 1) Total 20 Elev 421.1 1	oceton S	ee Bor	ing Loc	ation Plan	
Type of	Bonng:	Hollo	w-stem Auger Started 03/26/07 Complet	ted: 03/26	/07	Draer.	Free State Drilling	
Livanor	Irranum Expth		DESCRIPTION OF MATERIALS (classification)	*Sample Blows	Sample Depth (foot)	Shistope Conent (%)	REMARKS	
421.1 420.6	0.0	144	Sod with root (organic) matter and organic soil				Boring dry during drilling and at	
	-		Brown to rod-brown slightly micaceous silty clayey fine to coarse SAND with	3,4,7			completion.	
418.6	2.5		some quartz (rock) fragments, moist, medium dense (SC) (LOAM)		2.5		Cave-in depth at 9.3 feet.	
			Orange-brown slightly micaceous fine to medium SAND with some sitt and trace		3.5		After 24 hours, boring	
	1		rock fragments, moist to damp, medium dense (SM) (LOAMY SAND)	6,7,9		12.6	dry to cave-in depth.	
					4.0		Standpipe installed in adjacent supplemental	
				6,6,7			boring to 13.0 feet.	
	1			 	1.5			
612.6	#.5 T		Yellow-brown and dark brown micaceous fine to coarse SAND with little to some	6,6,7	8.5			
	j		rock fragments and little slit, damp, medium dense to dense		10			
	-]		(SM) (LOAMY SAND)					
	-							
	-				13.5			
				10,25, 25		9.2		
		***			15 L			
603.6	17.5		Brown micaceous fine to medium SAND with some silt, moist, medium dense					
	1		(SM) (SANDY LOAM)	4,6,14	19.5	17.0		
01.1	20.0		End of Boring		20			
	1	-						
- 1		1		1	3		•	

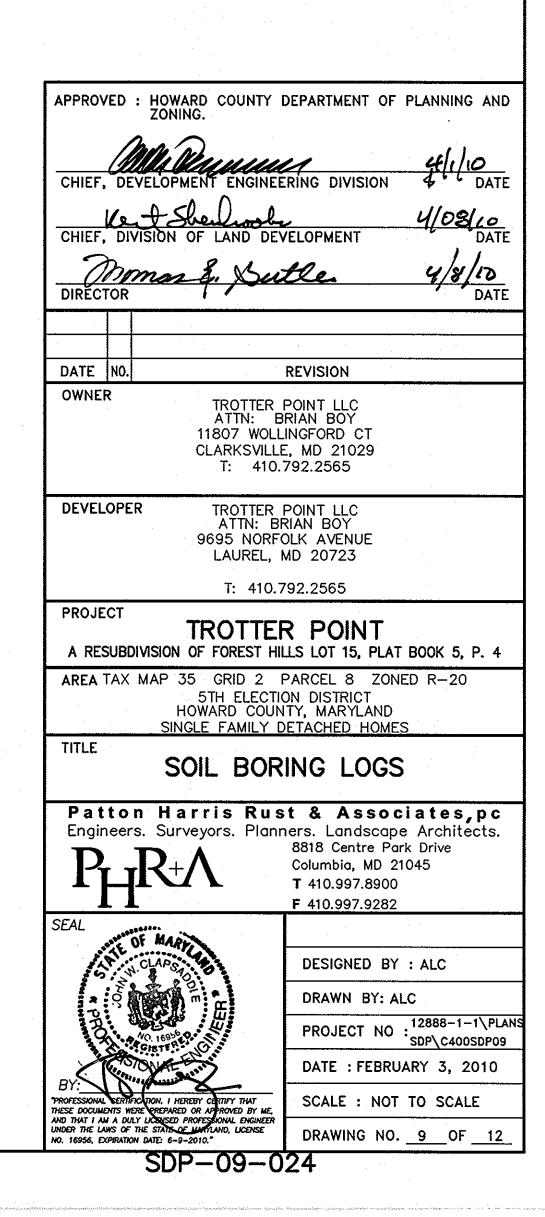
Report 1			<u> </u>		Date	4/17/2007
		r Point, LLC				
		Study, Trotter Point, Howard County, MD 3 (1 of 1) Depth 20 Eley, 421.4 Lo				
Boring N		3 (1 of 1) Depth 20 Elev. 421.4 Lo Hollow-stem Auger Started: 03/26/07 Completed				ation Plan
Ekcrostoon	Elepih	DESCRIPTION OF MATERIALS (classification)	*Sample Rlows	Sumple Depth (Feet)	Mounte Content	Free State Drilling REMARKS
421.4 420.6	0.0.	Sod with root (organic) matter and		(Feet)	6.0	Boring dry during drilling and at
		Light brown to orange-brown slightly	·	3.0		completion.
	1	micaceous silty clayey fine to medium SAND with trace rock fragments, moist, loose (SC) (LOAM)	3,3,5	2.5		Cave-in depth at 10.9
418.4	3.0	Orange-brown slightly micaceous fine to		3.5		feet.
	1	medium sandy clayey SILT, moist, medium stiff (ML-CL) (SILT LOAM)	3,5,4		36.4	After 24 hours, boring dry to cave-in depth.
				5 L		Standpipe installed in adjacent supplemental
	- 1			4.0		boring to 13.5 feet.
414.4	•••	Yellow-brown slightly micaceous fine to	3,3,3		12.2	
413.4	8.0	medium SAND with some silt, damp, loose		7.5 %		
	- 1	Brown slightly micaceous sitty fine SAND with little medium sand, moist,	3,4,6	1.3		
	J	medium dense to dense		10	1 A	
	4					
				100 m		
	j			13.5		
	1		5,2,9	···]	18.3	
	1			, [10.3	
	1					
	4					
	1					
	4		· [
			10.18.	37.5		
	-		19			
103.6	0.0	End of Boring		20		
	-			1		
	1					
	-					
			.		Ī	

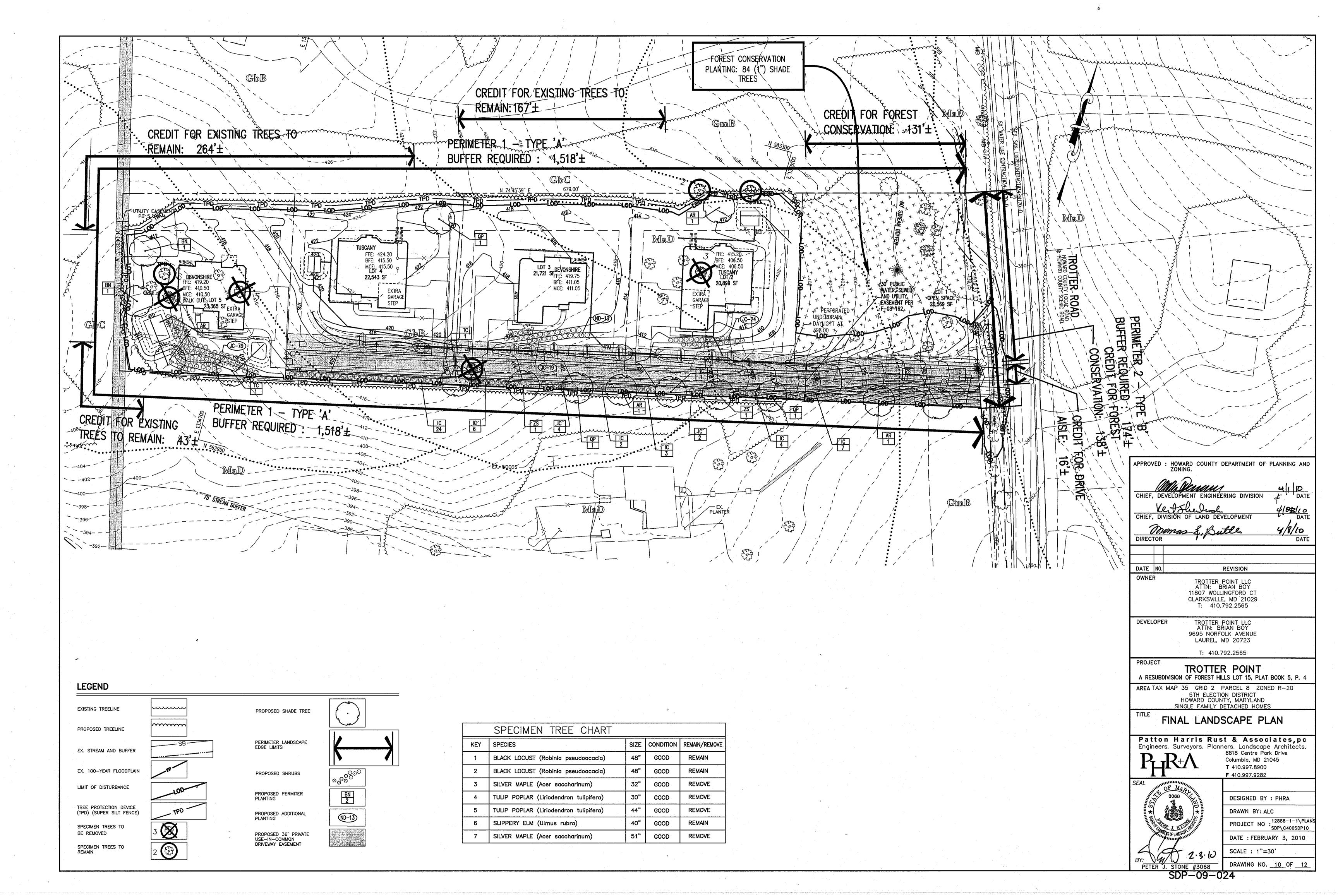
Report	No				Date	4/17/2007
		r Point, LLC				
		Study, Trotter Point, Howard County, MD			<u> </u>	
	<u>но В</u> -					ation Plan
		Hollow-stem Auger Started: 03/26/07 Comp	stated: 03/26	Simple	Mounte	Free State Drilling
Elevation	Dipih	(classification)	Hows	Depth (Fert)	Content	REMARKS
418.6 418.1	0.0	Sod with root (organic) matter and				Boring dry during
				1.0		drilling and at completion.
		micaceous silty fine to medium SAND,	2,2,2			
		moist, loose (SM) (SANDY LOAM)		2.5		Cave-in depth at 10.0
415.6	3.0	Light orange-tan slightly micaceous		3.5		
		fine to medium SAND with some slit and	3,4,4			After 24 hours, boring dry to cave-in depth.
		loose (SM) (LOAMY SAND)		, [
						Standpipe installed in adjacent supplemental
412.6	6.0	Light yellow-tan fine to coarse SAND		6.0		boring to 9.5 feet.
		with little silt, moist, loose (SM) (LOAMY SAND)	3,3,3		17.4	
12.12.4	-	ATTALL TOTAL COMMIT CAMES		7.5 L		
410.1		1111		8.5		
	~	解剖 Brown with orange-brown slightly (投稿) micaceous fine to medium SAND with	3,6,16		10.5	
	1	some silt, damp, medium dense		10		
		(SM) (SANDY LOAM)				
	- 1					
406.1	12.5	Light yellow-tan to grayish-brown with	-			
	-[titt off-white slightly micaceous fine to		13.5		
	- ‡	dense (Weathered Rock)	50/.5		10.9	
	[(SM) (BANDY LOAM)		15		
	- ‡					
1	-[13.51 13.51 13.51	ļ	16.5		
		(1) (1) (1) (1) (1) (1) (1) (1) (1) (1)	50/.5			
400.6	10.0			ا		
- 1		End of Boring				
	1					
.]	1					
	. 7				- 1	





Report				•		<u>.</u>		Date:	4/17/2007
			nt, LLC				<u> </u>	-	
			y, Trotter Point, Howard County, (1 of 1) Cooph 8.5 En						- 42 431
Boring !			(1 of 1) Depth 8.5 En	26M7		d: 03/26			ation Plan Free State Drilling
Elevation			DESCRIPTION OF MATERIAL		rs.	Sumple	Sample Depth	Mourard	REMARKS
403.1	0.0	2222	(classification) Sod with root (organic) matter as			Blees	(Fee)	(%)	
402.6	0.5		\organic soil				1.0		Boring dry during drilling and at
	-		Brown to dark brown slightly minime to medium SAND with some	caceous		3,2,3			completion.
			moist, loose (SM) (SANDY LO			2,2,3	2.5		Cave-in depth at 5.2
							2.5		feet.
							3,5		After 24 hours, boring
		11125. 11127.		1		2.2,4		17.6	dry to cave-in depth.
							, L		Standpipe installed in
397.1	آ سم بـ						5.0 -		adjacent supplemental
331.1		(1111)	Dark brown with off-white slightle micaceous fine to coarse SAND			4,6,12		10.2	boring to 4.0 feet.
		1107	silt, damp, medium dense	WILLI BOLLO		***************************************	7.	10.2	
395.1	8.0		(SM) (LOAMY SAND)						
394,6	9.5.	et diri	White, gray and black Rock Frag with some silty fine to coarse sa						
	-		damp, very dense (GM) (LOAM						
			Auger Refusal at 8.5 feet						
	7								
]								
İ	- 1								
				• •					
	- 1								
	\exists								
	- 1								
	-1						1.3 - 1.1		
l	- :								
	-								
]]								
	- 4								
	- 1			•					
	- 1								
	1								
	• •								
	7								





PLANTING SPECIFICATIONS

- 1. Plants, related material, and operations shall meet the detailed description, as given on the plans and as described herein. Where discrepancies exist between Standards & Guidelines referenced within these specifications and the Landscape Manual of the applicable jurisdiction, the latter takes precedence.
- 2. All plant material, unless otherwise specified, that is not nursery grown, uniformly branched, does not have a vigorous root system, and does not conform to the most recent edition of the American Association of Nurserymen (AAN) Standards will be rejected. Plant material that is not healthy, vigorous, free from defects, decay, disfiguring roots, sunscald injuries, abrasions of the bark, plant disease, insect pest eaas. borers and all forms of insect infestations or objectionable disfigurements will be rejected. Plant material that is weak or which has been cut back from larger grades to meet specified requirements will be rejected. Trees with forked leaders will be rejected. All B & B plants shall be freshly dug; no healed—in plants or plants from cold storage will be accepted.
- Unless otherwise specified, all general conditions, planting operations, details and planting specifications shall conform to the most recent edition of the "Landscape Specification Guidelines by the Landscape Contractors Association of MD, DC, & VA", (hereinafter "Landscape Guidelines") approved by the Landscape Contractors Association of Metropolitan Washington and the Potomac Chapter of the American Society
- 4. Contractor shall guarantee all plant material for a period of one year after date of acceptance in accordance with the appropriate section on the Landscape Guidelines. Contractor's attention is directed to the maintenance requirements found within the one year specifications including watering and replacement of specified plant material.
- Contractor shall be responsible for notifying all relevant and appropriate utility companies, utility contractors, and "Miss Utility" a minimum of 48 hours prior to the beginning of any work. Contractor may make minor adjustments in spacing and location of plant material to avoid conflicts with utilities. Major changes will require the approval of the landscape architect. Damage to existing structure and utilities shall be repaired at the expense of the Contractor.
- Protection of existing vegetation to remain shall be accomplished via the installation of tree protection fence at the l.o.d. and implement tree protection methods as shown. The area below the dripline of existing trees to remain/be saved should remain undisturbed from cutting and filling during the development process. No imperious material should be placed under the dripline of trees to remain. Tree protection fence is required to be installed around the trees at the limit of disturbance. Tree protection fence is also required around each specimen tree to remain. See plan for tree protection fence locations.
- 7. Contractor is responsible for installing all material in the proper planting season for each plant type. All planting is to be completed within growing season of completion of site construction. Do not plant Pinus strobus or XCupressacyparis leylandii between November 15 and March 15. Landscape plants are not to be installed before site is graded to final grade.
- 8. Contractor to regrade, fine grade, sod, hydroseed and straw mulch all areas disturbed by their work.
- 9. Bid shall be based on actual site conditions. No extra payment shall be made for work arising from actual site conditions differing from those indicated on drawings and specifications.
- 10. Plant quantities are provided for the convenience of the contractor only. If discrepancies exist between quantities shown on plan and those shown on the plant list, the quantities on the plan take precedence. Where discrepancies on the plan exist between the symbols and the callout leader, the number of symbols take precedence.
- 11. All shrubs and groundcover areas shall be planted in continuous planting beds, prepared as specified, unless otherwise indicated on plans. (See Specification 13). Beds to be mulched with minimum 2" and maximum 3" of composted, double—shredded hardwood mulch throughout.
- 12. Positive drainage shall be maintained on planting beds (minimum 2 percent slope).
- 13. Bed preparation shall be as follows: Till into a minimum depth of 6" 1 yard of Compro or Leafgro per 200 SF of planting bed, and 1 yard of topsoil per 100 SF of bed. Add 3 lbs of standard 5-10-5 fertilizer per cubic yard of planting mix and till. Ericaceous plants (Azaleas, Rhododendrons, etc.): top dress after planting with iron sulfate or comparable product according to package directions. Taxus baccata 'Repandens' (English weeping yews): Top dress after planting with 1/4 to 1/2 cup lime each.
- 14. Planting mix: For trees not in a prepared bed, mix 50% Compro or Leafgro with 50% soil from tree hole to use as backfill, see tree planting
- 15. Weed & insect control: Incorporate a pre-emergent herbicide into the planting bed following recommended rates on the label. For tree planting, apply a pre-emergent on top of soil and root ball before mulching. Caution: For areas to be planted with a ground cover, be sure to carefully check the chemical used to assure its adaptability to the specific groundcover to be treated. Maintain the mulch weed-free for the extent of the warranty period. Under no circumstances is a pesticide containing chlorpyrifos to be used as a means of pest control.
- 16. Water: All plant material planted shall be watered thoroughly the day of planting. All plant material not yet planted shall be properly protected from drying out until planted. At a minimum, water unplanted plant material daily and as necessary to avoid dessication.
- 17. Pruning: Do not heavily prune trees and shrubs at planting. Prune only broken, dead, or diseased branches.
- 18. All areas within contract limits disturbed during or prior to construction not designated to receive plants and mulch shall be fine graded, grass seed planted, and covered with straw mulch.

1. SEE PLANTING SPECIFICATIONS FOR PREPARATION OF PLANTING BED.

2. DO NOT HEAVILY PRUNE THE SHRUB AT PLANTING. PRUNE ONLY BROKEN, DAMAGED, OR Diseased BRANCHES.

NOT TO SCALE

SHRUB BED PLANTING DETAIL — B&B AND CONTAINER SHRUBS

	ER LANDSCAPE ED ADJACENT TO PERIMET PROPERTIES	ER ADJACENT TO ROADWAYS
PERIMETER	1	2
LANDSCAPE TYPE	Α .	В
LINEAR FEET OF ROADWAY FRONTAGE/ PERIMETER	1518'±	174'±
CREDIT FOR EXISTING VEGETATION (YES, NO, LINEAR FEET) (DESCRIBE BELOW IF NEEDED)	YES 605'	YES 138'
CREDIT FOR WALL, FENCE, BERM OR DRIVE AISLE (YES/NO/LINEAR FEET)	NO -	YES 16' ±
LINEAR FEET REMAINING	913'±	20'
NUMBER OF PLANTS REQUIRED SHADE TREES EVERGREEN TREES SHRUBS	15 0 52**	0 1 0
NUMBER OF PLANTS PROVIDED SHADE TREES EVERGREEN TREES SMALL FLOWERING TREES SHRUBS	15 0 0 52	0* 1* 0* 0*

SCHEDULE 'A' NOTES:

OO NOT COVER THE TOP OF THE ROOT BALL MTH SOIL: PLANT 1/8 OF ROOTBALL ABOVE

SCARIFY ROOT BALL TO A DEPTH OF 3/4" ON ALL SIDES OR BUTTERFLY CUT CONTAINER PLANTS.

-FINAL GRADE

LACE ROOT BALL ON UNEXCAVATED R COMPACTED SOIL.

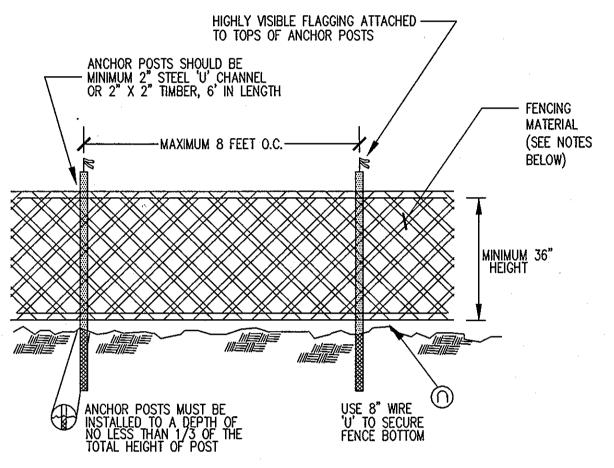
2 TO 3 INCHES OF MULCH, DO NOT PLACE MULCH IN CONTACT WITH SHRUB TRUNK OR BRANCHES.

- * PERIMETER 2 REQUIREMENTS WILL BE SATISIFIED BY AFFORESTATION PLANTINGS AND EXISTING VEGETATION (NEW AFFORESTATION PLANTINGS ALONG TROTTER ROAD WILL BE PLANTED WITH MATURE TREES OF AT LEAST 1"-2" CALIPER). THE REQUIRED PLANTINGS FOR PERIMETER 2 ARE NOT BONDED AS THE REFORESTATION PLANTINGS HAVE BEEN BONDED.
- ** 52 SHRUBS (HEDGE) ARE REQUIRED ALONG THE PORTION OF PERIMETER 1 WHERE THERE IS LESS THAN 10' BETWEEN THE DRIVEWAY AND THE PROPERTY LINE. SEE SECTION 16.120(b)(6)(vi)

SCENIC ROAD LANDSCAPING

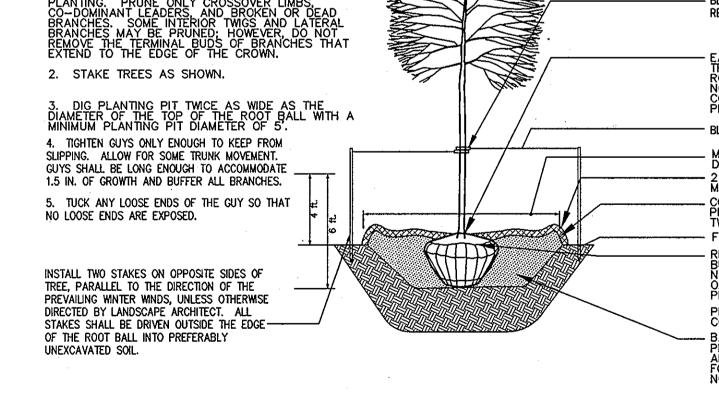
SCENIC ROAD PLANT REQUIREMENTS WILL BE FULFILLED BY THE AFFORESTATION PLANTINGS. SEE FINAL FOREST CONSERVATION PLAN.

	PLANT SCHEDULE								
SYMBOL	QTY.	SCIENTIFIC/ COMMON NAME	SIZE	ROOT	REMARKS				
AR	4	ACER RUBRUM 'RED SUNSET' RED SUNSET RED MAPLE	2.5-3" CAL.	B&B	AS SHOWN				
BN	2	BETULA NIGRA 'HERITAGE' HERITAGE RIVER BIRCH	10-12' HT.	B&B	MULTI-STEM				
QP	3	QUERCUS PHELLOS WILLOW OAK	2.5-3" CAL.	B&B	AS SHOWN				
TC	3	TILIA CORDATA 'GREENSPIRE' GREENSPIRE LITTLELEAF LINDEN	2.5-3" CAL.	B&B	AS SHOWN				
ZS	3	GINKGO BILOBA 'AUTOMN GOLD' AUTUMN GOLD GINKGO	2.5-3" CAL.	B&B	MALE ONLY				
10	1	ILEX OPACA AMERICAN HOLLY	5-6' HT.	B&B	AS SHOWN				
IC	52	ILEX CORNUTA 'BURFORDII NANA' DWARF BURFORD HOLLY	24-30" HT.	CONT.	AS SHOWN				
JC	122	JUNIPERUS CONFERTA 'BLUE PACIFIC' BLUE PACIFIC SHORE JUNIPER	1 GAL.	CONT.	AS SHOWN				
ND	13	COTONEASTER SALICIFOLIUS 'REPENS' WILLOWLEAF COTONEASTER	1 GAL.	CONT.	AS SHOWN				



- BLAZE ORANGE MESH OR SUPER SILT FENCE FOR TREE PROTECTION DEVICE, ONLY. 2. BOUNDARIES OF PROTECTION AREA WILL BE ESTABLISHED PRIOR TO GRADING
- AND SEDIMENT CONTROL.
- 3. AVOID DAMAGE TO CRITICAL ROOT ZONE. DO NOT DAMAGE OR SEVER
- LARGE ROOTS WHEN INSTALLING POSTS. 4. FENCING SHALL BE MAINTAINED THROUGHOUT CONSTRUCTION.

TREE PROTECTION FENCING



BLACK PLASTIC POLY CHAIN LOCK GUYING REMOVE STAKES AFTER ONE YEAR. MULCH RING 6 FOOT DIAMETER MINIMUM 8 FOOT DIAMETER PREFERRED 2 TO 3 INCHES OF MULCH. DO NOT PLACE MULCH IN CONTACT WITH TREE TRUNK. PLACE ROOT BALL ON UNEXCAVATED OR COMPACTED SOIL. BACKFILL WITH PLANTING MIX (SEE PLANTING SPECIFICATIONS). TAMP SOIL AROUND ROOT BALL BASE FIRMLY WITH FOOT PRESSURE SO THAT ROOT BALL DOES

DECIDUOUS B&B TREE PLANTING DETAIL (TREES 3" CAL. OR SMALLER)

DEVELOPER'S /BUILDER'S CERTIFICATE:

I/WE CERTIFY THAT THE LANDSCAPING SHOWN ON THIS PLAN WILL BE DONE ACCORDING TO THE PLAN, SECTION 16.124 OF THE HOWARD COUNTY CODE AND THE HOWARD COUNTY LANDSCAPE MANUAL. I/WE FURTHER CERTIFY THAT UPON COMPLETION, A CERTIFICATION OF LANDSCAPE INSTALLATION, ACCOMPANIED BY AN EXECUTED ONE YEAR GUARANTEE OF PLANT MATERIALS, WILL BE SUBMITTED TO THE DEPARTMENT OF PLANNING AND ZONING.

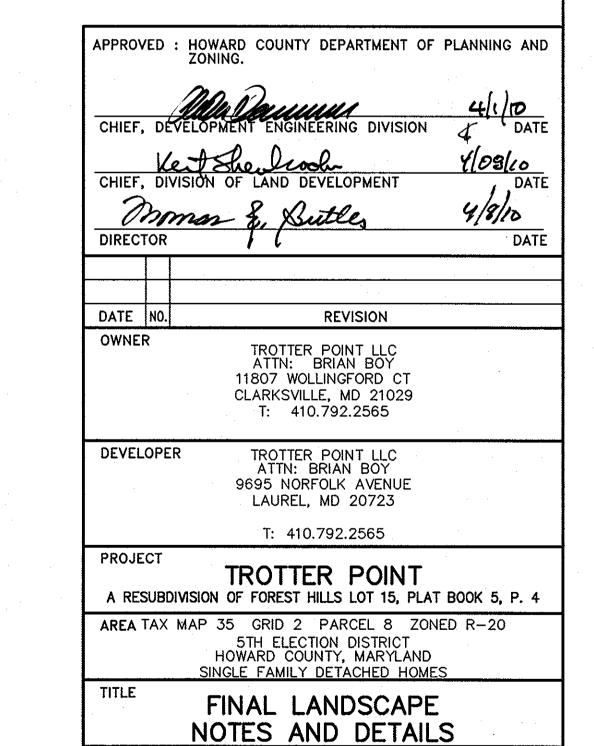
B_ 0	Box	2/3/10
SIGNATURE	0	DATE

GENERAL NOTES:

- 1. THIS PLAN HAS BEEN PREPARED IN ACCORDANCE WITH THE PROVISIONS OF SECTION 16.124 OF THE HOWARD COUNTY CODE AND THE LANDSCAPE MANUAL.
- 2. FINANCIAL SURETY FOR THE REQUIRED LANDSCAPING MUST BE POSTED AS PART
- OF THE DEVELOPER'S AGREEMENT IN THE AMOUNT OF \$6,060. 15 SHADE TREES @ \$300 = 4.500
- O ORNAMENTAL TREES @ \$150
- 0 EVERGREEN TREES @ \$150 52 SHRUBS @ \$30
- Landscape surely was addressed with Developer Agreement under 3. THIS PLAN IS FOR LANDSCAPING PURPOSES ONLY.
- 4. CONTRACTOR IS SOLELY RESPONSIBLE FOR CONSTRUCTION MEANS, METHODS, TECHNIQUES, SEQUENCES, PROCEDURES, AND SAFETY PRECAUTIONS AND
- 5. ALL MATERIAL SELECTED SHALL BE EQUAL TO OR BETTER THAN THE REQUIREMENTS OF THE "USA STANDARD FOR NURSERY STOCK", LATEST EDITION,

AS PUBLISHED BY THE AMERICAN ASSOCIATION OF NURSERYMEN.

- 6. ALL MATERIAL SHALL BE PLANTED IN ACCORDANCE WITH THE MINIMUM STANDARDS CITED IN THE LATEST EDITION OF "LANDSCAPE SPECIFICATION" GUIDELINES" PUBLISHED BY THE LANDSCAPE CONTRACTORS ASSOCIATION.
- 7. AT THE TIME OF INSTALLATION, ALL SHRUBS AND OTHER PLANTINGS SHALL BE OF THE PROPER HEIGHT AND/OR SPREAD REQUIREMENTS IN ACCORDANCE WITH THIS PLAN AND THE HOWARD COUNTY LANDSCAPE MANUAL.
- 8. NO SUBSTITUTIONS OR RELOCATION OF PLANTS MAY BE MADE WITHOUT PRIOR APPROVAL FROM THE DEPARTMENT OF PLANNING AND ZONING OF HOWARD COUNTY, ANY DEVIATION FROM THIS LANDSCAPE PLAN MAY RESULT IN A REQUIREMENT FOR SUBMITTAL OF AN OFFICIAL "REDLINE REVISION" TO THE SITE DEVELOPMENT PLAN(S) AND/OR DENIAL IN THE RELEASE OF LANDSCAPE SURETY.
- 9. PERIMETER LANDSCAPE OBLIGATIONS WILL BE FULFILLED BY NEW PLANTINGS AND EXISTING FOREST AREAS.
- 10. SHOULD ANY TREE DESIGNATED FOR PRESERVATION, FOR WHICH LANDSCAPING CREDIT IS GIVEN, DIE PRIOR TO RELEASE OF BONDS, THE OWNER WILL BE REQUIRED TO REPLACE THE TREE WITH THE EQUIVALENT SPECIES OR WITH A TREE WHICH WILL OBTAIN THE SAME HEIGHT, SPREAD AND GROWTH CHARACTERISTICS. THE REPLACEMENT TREE MUST BE A MINIMUM OF 3 INCHES IN CALIPER AND INSTALLED AS REQUIRED IN THE LANDSCAPE MANUAL.
- 11. DEVELOPER/BUILDER IS RESPONSIBLE FOR INSTALLATION OF SWM PLANTINGS, STREET TREES, PERIMETER LANDSCAPING AND SCENIC ROAD PLANTING. NO INTERNAL LANDSCAPING IS REQUIRED WITH THIS DEVELOPMENT.
- 12. ALL 2:1 SLOPES TO BE PERMANENTLY VEGETATED WITH PERENNIAL SEED MIXTURE SO REGULAR MOWING IS NOT REQUIRED.



PROJECT NO : SDP/C400SDP11.DWC DATE: FEBRUARY 3, 2010 SCALE : AS SHOWN

SEAL

DRAWING NO. __11__OF __12

Patton Harris Rust & Associates,pc Engineers. Surveyors. Planners. Landscape Architects.

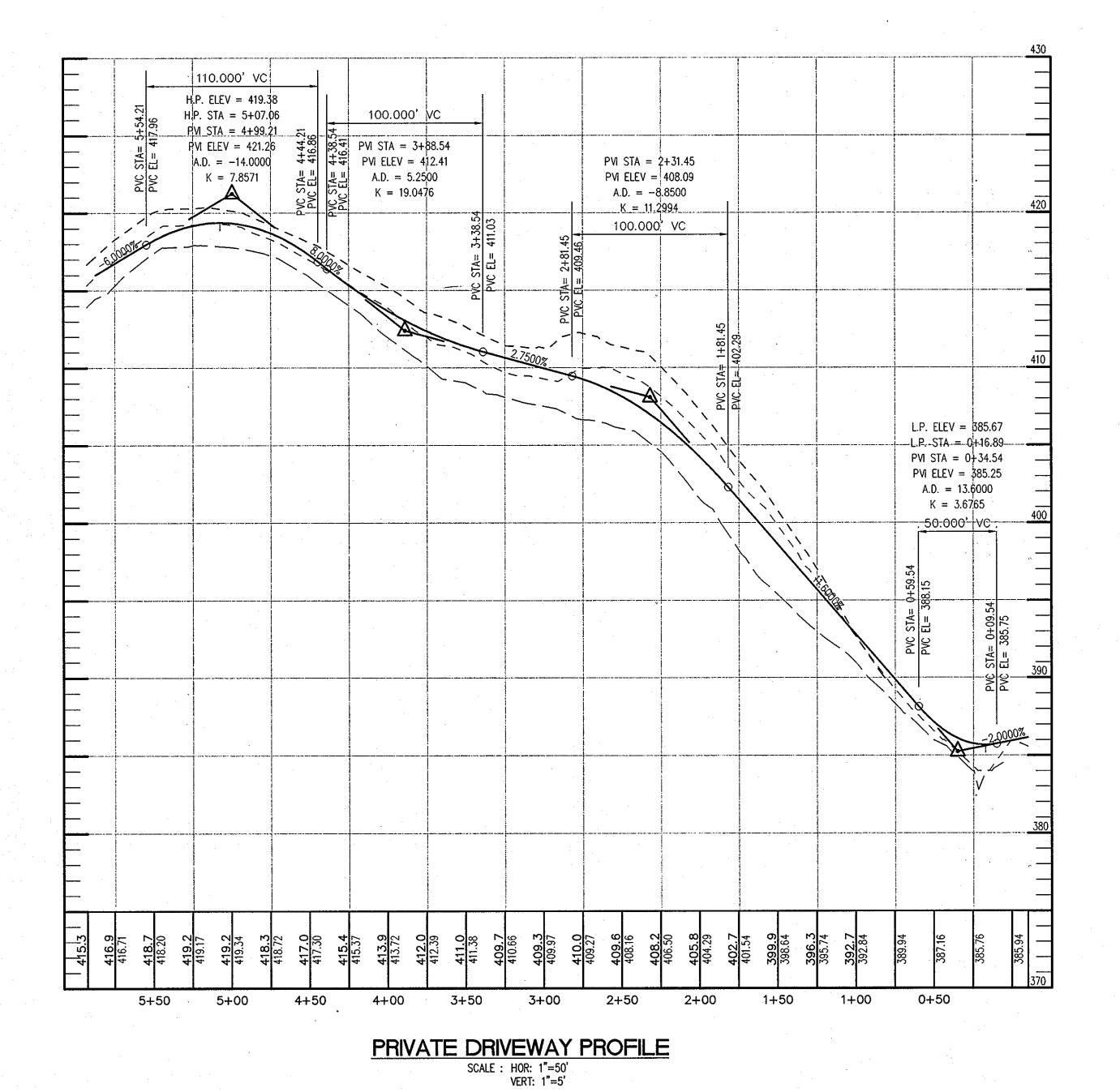
8818 Centre Park Drive

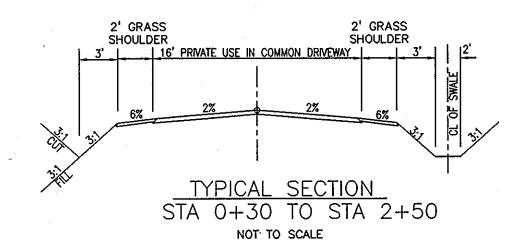
DESIGNED BY : ALC

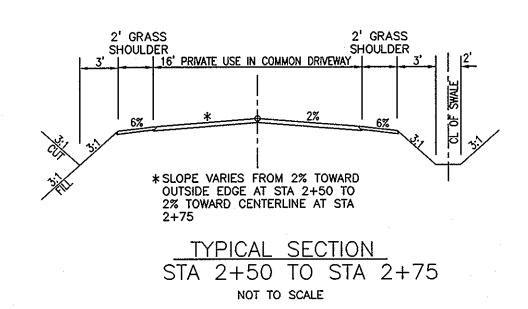
DRAWN BY: ALC

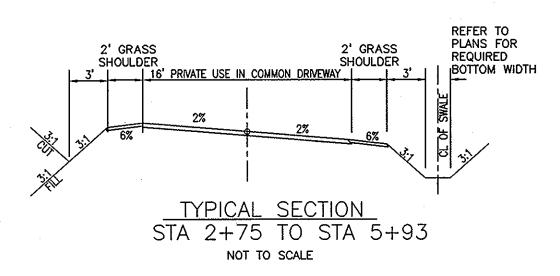
Columbia, MD 21045 **T** 410.997.8900

F 410.997.9282









L	EC	iΕ	ND									
EX.	GRND.	14'	RIGHT	_	_	_	_	_	_	_		
EX.	GRND.	ΑT	CENTER LINE		_	_	_	_	_	_	_	
EX.	GRND.	14'	LEFT		_	_	_			_		

PROP. GRADE AT CENTER LINE

APPROV	/ED :	HOWARD COUNTY DEPARTMENT OF ZONING.	PLANNING AND
CHIEF,	, DEVI	MA QUALLE ELOPMENT ENGINEERING DIVISION	4/1/10 DATE
CHIEF,	DIVIS	SION OF LAND DEVELOPMENT	402/10 DATE
DIREC	Montor	mas & Butle	4/8/10 DATE
DATE	NO.	REVISION	·
OWNE	R	TROTTER POINT LLC ATTN: BRIAN BOY 11807 WOLLINGFORD CT CLARKSVILLE, MD 21029 T: 410.792.2565	

T: 410.792.2565

TROTTER POINT A RESUBDIVISION OF FOREST HILLS LOT 15, PLAT BOOK 5, P. 4 AREA TAX MAP 35 GRID 2 PARCEL 8 ZONED R-20 5TH ELECTION DISTRICT HOWARD COUNTY, MARYLAND SINGLE FAMILY DETACHED HOMES

Patton Harris Rust & Associates,pc Engineers. Surveyors. Planners. Landscape Architects. 8818 Centre Park Drive



DESIGNED BY : RJ DRAWN BY: RJ

Columbia, MD 21045 **T** 410.997.8900 **F** 410.997.9282

PROJECT NO : 12888-1-1\PLANS DATE : FEBRUARY 3, 2010

DRAWING NO. <u>12</u> OF <u>12</u>

SCALE : 1"=50"