GENERAL NOTES

- 1. ALL CONSTRUCTION SHALL BE IN ACCORDANCE WITH THE LATEST STANDARDS AND SPECIFICATIONS OF HOWARD COUNTY PLUS MSHA STANDARDS AND SPECIFICATIONS IF APPLICABLE.
- 2. THE CONTRACTOR SHALL NOTIFY THE DEPARTMENT OF PUBLIC WORKS/BUREAU OF ENGINEERING/CONSTRUCTION INSPECTION DIVISION AT (410) 313-1880 AT LEAST FIVE (5) WORKING DAYS PRIOR TO START OF WORK.
- THE CONTRACTOR SHALL NOTIFY "MISS UTILITY" AT 1-800-257-7777 AT LEAST 48 HOURS PRIOR TO ANY EXCAVATION WORK 4. TRAFFIC CONTROL DEVICES, MARKINGS AND SIGNING SHALL BE IN ACCORDANCE WITH THE LATEST EDITION OF THE MANUAL OF UNIFORM TRAFFIC CONTROL DEVICES (MUTCD). ALL STREET AND REGULATORY SIGNS SHALL BE IN PLACE PRIOR TO THE
- 5. ALL PLAN DIMENSIONS ARE TO FACE OF CURB UNLESS OTHERWISE NOTED. ALL SPOT GRADES ARE FLOWLINE BOTTOM OF CURB GRADES UNLESS OTHERWISE INDICATED.
- NO GRADING, REMOVAL OF VEGETATIVE COVER OR TREES, PAVING AND NEW STRUCTURES SHALL BE PERMITTED OUTSIDE
- THE COORDINATES SHOWN HEREON ARE BASED UPON HOWARD COUNTY GEODETIC CONTROL WHICH IS BASED UPON THE MARYLAND STATE PLANE COORDINATE SYSTEM (HORIZ. NAD 83, VERT. NAVD 88). THE FOLLOWING HOWARD COUNTY MONUMENTS WERE USED FOR THIS PROJECT:
 - #1844001 R.B 27' +/- OFF N. SIDE OF BROCK BRIDGE RD. 1' BELOW SURFACE R.B. 14' +/- OFF CENTERLINE OF BROCK BRIDGE RD., 3' BELOW SURFACE ELEV. 174.606
- 8. SITE IS SERVED BY PUBLIC SEWER AND WATER. PROPOSED ONSITE SEWER IS PRIVATE.
- ONLY QUALITATIVE STORMWATER MANAGEMENT (SWM) IS REQUIRED FOR THESE PROPOSED SITE IMPROVEMENTS BECAUSE THESE IMPROVEMENTS ARE CONSIDERED REDEVELOPMENT PER HOWARD COUNTY DESIGN MANUAL: VOLUME 1. AN UNDERGROUND SAND FILTER (BMP GROUP 4, TYPE F-2) IS PROPOSED TO MEET THE WQV REQUIREMENTS FOR THIS SITE. THIS WILL BE A PRIVATE SWM FACILITY, WHICH WILL BE OWNED AND MAINTAINED BY THE PROPERTY OWNER (SEE OPERATION & MAINTENANCE NOTES
- 10. EXISTING UTILITIES LOCATIONS ARE BASED ON SDP-95-31 AND FIELD RUN SURVEYS PERFORMED BY MORRIS & RITCHIE ASSOCIATES, INC., AUGUST & SEPTEMBER 2007.
- 11. PER APPROVED SDP-95-31 THERE ARE NO FLOODPLAINS, WETLANDS OR STREAMS ON THIS SITE.

 12. BOUNDARY SHOWN HEREON IS BASED ON BOUDARY SURVEY PERFORMED BY MORRIS & RITCHIE ASSOCIATES, INC., JUNE 2007.
- 13. TOPOGRAPHY SHOWN HEREON IS BASED ON AN AERIAL SURVEY PERFORMED BY PICKETT MID-ATLANTIC LLC, JUNE 2007 AND IS SUPPLEMENTED WITH FIELD RUN SURVEYS PERFORMED BY MORRIS & RITCHIE ASSOCIATES, INC., JUNE & SEPTEMBER 2007. AND INFORMATION FROM SDP-95-31 AND HOWARD COUNTY GIS.
- 14. THE TRAFFIC STUDY FOR THIS PROJECT WAS PREPARED BY THE TRAFFIC GROUP, DATED OCTOBER, 2007 15. CONTRACTOR IS RESPONSIBLE FOR ALL SITE CONDITIONS, CONSTRUCTION REQUIREMENTS, AND SHALL CONFORM TO ALL STATE, FEDERAL, AND COUNTY CONSTRUCTION REGULATIONS. THE CONTRACTOR IS NOT RELIEVED OF RESPONSIBILITY SHOULD ANY REQUIRED ITEMS PERTAINING TO SITE CONSTRUCTION NOT BE INCLUDED ON THESE PLANS. CONTRACTOR IS RESPONSIBLE FOR ALL ITEMS NECESSARY TO COMPLETE THE SITE IMPROVEMENTS AS SHOWN ON THESE PLANS.
- 16. LOCATIONS OF EXISTING UTILITIES WERE OBTAINED FROM THE BEST AVAILABLE RECORDS. CONTRACTOR SHALL VERIFY TO HIS/HER SATISFACTION. THE FIELD LOCATIONS OF ALL UTILITIES PRIOR TO THE COMMENCEMENT OF ANY WORK. 17. ANY DAMAGE TO EXISTING UTILITIES, PAVEMENT, OR CURB AND GUTTER DUE TO CONSTRUCTION ACTIVITY OUTSIDE THE LIMITS
- OF DISTURBANCE IS TO BE REPLACED BY THE CONTRACTOR AT HIS OWN EXPENSE. 18. WHERE NECESSARY, THE CONTRACTOR SHALL TEST PIT ALL EXISTING UTILITIES AT LEAST FIVE (5) DAYS PRIOR TO STARTING
- ANY WORK SHOWN ON THESE DRAWINGS. 19. CONTRACTOR IS RESPONSIBLE FOR REPLACING ANY PROPERTY MONUMENTS, MARKERS, SIGNS, LIGHTS, OR ANY OTHER EXISTIN
- SITE FEATURES DISTURBED DURING CONSTRUCTION. 20. ALL WORK SHALL COMPLY WITH ALL APPLICABLE PROVISIONS OF THE "1994 STANDARDS AND SPECIFICATIONS FOR SOIL EROSION AND SEDIMENT CONTROLS" PUBLISHED JOINTLY BY THE WATER RESOURCES ADMINISTRATION, SOIL CONSERVATION
- SERVICE, AND STATE SOIL CONSERVATION COMMITTEE. THE SUBJECT PROPERTY IS ZONED TOD PER THE MARCH 2004 "ROUTE 1 MANUAL" ZONING REGULATIONS AMENDMENTS. 22. A GEO-TECHNICAL STUDY WAS CONDUCTED FOR THIS PROJECT BY GEO-TECHNOLOGY ASSOCIATES OCTOBER 2007.
- 23. TRENCH COMPACTION FOR STORM DRAINS WITHIN ROADWAYS AND PARKING AREAS SHALL BE IN ACCORDANCE WITH HOWARI COUNTY DESIGN MANUAL, VOL. IV, STANDARD NO. G-2.11.
- 24. ALL COMPACTED FILL SHALL BE IN ACCORDANCE WITH AASHTO T-180 REQUIREMENTS. 25. ALL EXTERIOR LIGHTING SHALL COMPLY WITH ZONING REGULATIONS SECTION 134. PROPOSED LIGHT LOCATIONS SHOWN ON
- SHEET 3 AND DETAILS ON SHEETS 5. 26. ALL EXTERIOR LIGHTING SHALL BE ORIENTED TO DIRECT OR REFLECT LIGHT INWARD AND DOWNWARD AWAY FROM ALL
- 27. THIS PLAN HAS BEEN PREPARED IN ACCORDANCE WITH THE PROVISIONS OF SECTION 16.124 OF THE HOWARD COUNTY CODE AND THE LANDSCAPE MANUAL. FINANCIAL SURETY FOR THE REQUIRED LANDSCAPING IN THE AMOUNT OF \$7,950 (19 SHADE TREES @ \$300 EA., 7 FLOWERING/ EVERGREEN TREES @ \$150.00 EA., 40 SHRUBS @ \$30.00 EA.) HAS BEEN POSTED AS A
- 28. THERE ARE NO NATURAL STEEP SLOPES (25% OR >), WITHIN THE PROJECT AREA.
- 29. TRASH DISPOSAL WILL CONTINUE UNDER THE CURRENT PROCEDURES. 30. PROPOSED BUILDING WILL NOT BE SPRINKLERED.
- 31. THIS PARCEL WAS ORIGINALLY DEVELOPED UNDER SDP-95-31 BY GEORGE WILLIAM STEPHENS, JR AND ASSOCIATES, INC. THE PLAN IS EXEMPT FROM COMPLIANCE WITH THE FOREST CONSERVATION ACT PER SUBDIVISION SECTION 16.1202(b)(1)(iii).
- 32. FOREST CONSERVATION IS NOT REQUIRED BECAUSE THE ENTIRE SITE WAS MASS GRADED UNDER THE DEVELOPMENT PLAN F-84-204, APPROVED BY HOWARD COUNTY IN 1984. THE SITE WAS THEN SHOWN AS "PARCEL A-1".
- 33. THE EXISTING UNDERGROUND WATERLINE FOR IRRIGATION IS TO BE ABANDONED. CONTRACTOR IS TO COORDINATE WITH A NO RELOCATION OR DISTURBANCE OF EXISTING UTILITIES IS TO TAKE PLACE WITHOUT THE COORDINATION OF A VERIZON
- 35. The additional site entrance from/corridor road is to be coordinated with the howard county department of
- STOCKPILING WILL NOT BE PERMITTED ON SITE.
- 37. THE FIRE ALARM SYSTEM SHALL BE TIED INTO THE CURRENT SYSTEM AND A FORM OF ACTIVE FIRE PROTECTION BE INSTALLED ACCEPTABLE BY THE FIRE DEPARTMENT. 38. ALL GATES SHALL HAVE AN OVERRIDE SYSTEM INSTALLED TO ALLOW FIRE DEPARTMENT ACCESS FOR EMERGENCY INCIDENTS
- AFTER HOURS. 39. A KNOX BOX IS REQUIRED TO BE PLACED ON THE FRONT OF THE BUILDING. IT SHALL BE PLACED AT A RANGE OF 4-5' IN
- HEIGHT AND NO MORE THAN 6' LATERALLY FROM THE FRONT DOOR. SEE PLAN FOR LOCATION. THE BOX SHALL BE ELECTRONICALLY SUPERVISED TO NOTIFY THE OWNER THAT IT IS BEING ACCESSED.
- 40. IF THIS FACILITY EVER CLOSES AND IS CONVERTED TO ANOTHER USE, THE EQUIPMENT YARD WILL BE REMOVED AND CONVERTED BACK TO PARKING LOT.
- SDP-08-045 WAS APPROVED AND ALL SITE IMPROVEMENTS WERE CONSTRUCTED EXCEPT THE 5,393 SF BUILDING EXPANSION. THE SDP EXPIRED BUT WAS REACTIVATED ON OCTOBER 24, 2016 WITH AN ALTERNATIVE COMPLIANCE APPLICATION. BUILDING PERMIT FOR THE EXPANSION MUST BE APPLIED FOR ON OR BEFORE APRIL 24, 2017.
- 42. COMPANION CASE AA-16-017, ADMINISTRATIVE ADJUSTMENT FROM SECTION 127.4.E.5A(1) TO REDUCE BLGG SETBACKS BY 20% AND FROM SECTION 127.4.E.5A(2) TO REDUCE THE PARKING AND FENCE SETBACK. APPROVED FEB. 28, 2017.

SITE ANALYSIS DATA CHART 2

TOTAL PROJECT AREA: AREA OF PLAN SUBMISSION LIMIT OF DISTRUBANCE: PRESENT ZONING: PROPOSED USE: FLOOR SPACE: MAXIMUM NUMBER OF EMPLOYEES:

MINIMUM NUMBER OF PARKING SPACES REQUIRED BY ZONING (71 SPACES REQURIED FOR EX. BUILDING PER SDP-95-31) (18 SPACES REQUIRED FOR BLDG. ADDITION FOR OFFICE @ 3.3 SPACES/1,000 SF)

PARKING SPACES PROVIDED: GREEN SPACE PROVIDED ON SITE: 10. EXISTING BUILDING COVERAGE: 11. PROPOSED BUILDING ADDITION COVERAGE: 12. TOTAL BUILDING COVERAGE* (INCLUDING CANOPIES & OVERHANGS): 13. DPZ FILE REFERENCES:

4.0356 ACRES OSSACRES REVISION #2

TELECOMMUNICATIONS CENTER (BUILDING ADDITION & TOWER RELOCATION) 5,393 S.F. (BUILDING ADDITION ONLY)

15 -62 MOST STAFF HAVE BEEN RELOCATED TO ANOTHER HOWARD COUNTY
89 FACILITY MAXIMUM NUMBER OF EMPLOYEES PROJECTED AT SHIFT
CHANGEOVER IS 15 EMPLOYEES. PARKING REQUIREMENT JUSTIFICATION
HAS BEEN PROVIDED UNDER SEPARATE COVER.

68 -115 (INCL. 6 HC SPACES, 5 REQUIRED)
1.18 -1.56-AC AND 39% OF GROSS AREA (29% AFTER BLDG-ADDITION AND LOT CHANGES) 0.83 AC. (35,961 SF) AND 20.6% OF GROSS AREA (PER SDP-95-31) 0.12 AC (5,393 SF) AND 3.0% OF GROSS AREA 0.95 AC (41,354 SF) AND 23.6% OF GROSS AREA

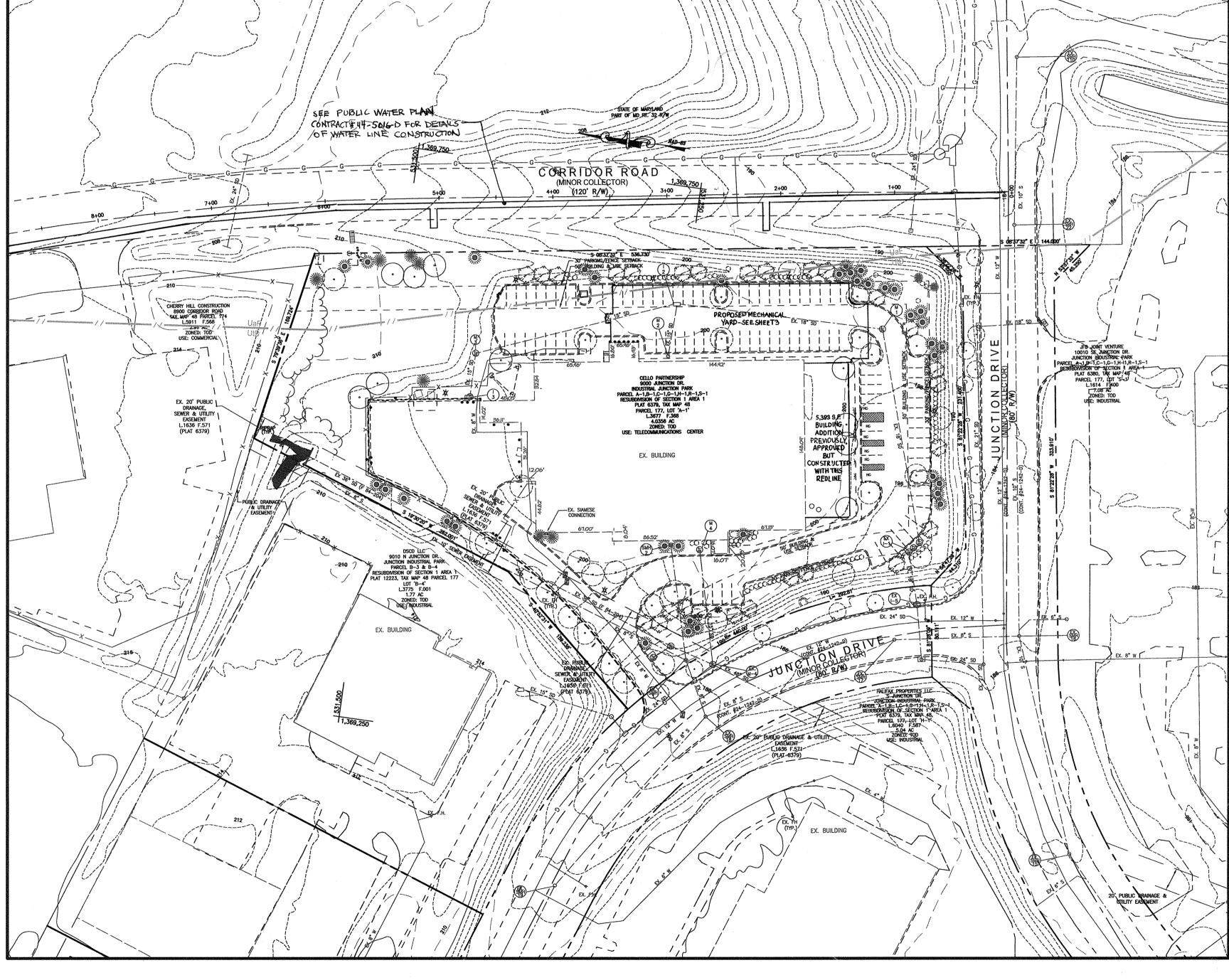
F-84-204 F-85-178 S-75-01 P-84-10 SDP-95-31

PUBLIC/PUBLIC

14. SANITARY SEWER/WATER SERVICE:

TE DEVELOPMENT PLAN VIERIZON WIRELIESS ANNAPOLIS JUNCTION OFFICE ADDITION THE JUNCTION INDUSTRIAL PARK PARCEL A-1

6th ELECTION DISTRICT HOWARD COUNTY, MARYLAND SDP-08-045



LOCATION MAP

SCALE: 1" = 60'

AS-BUILT PLAN

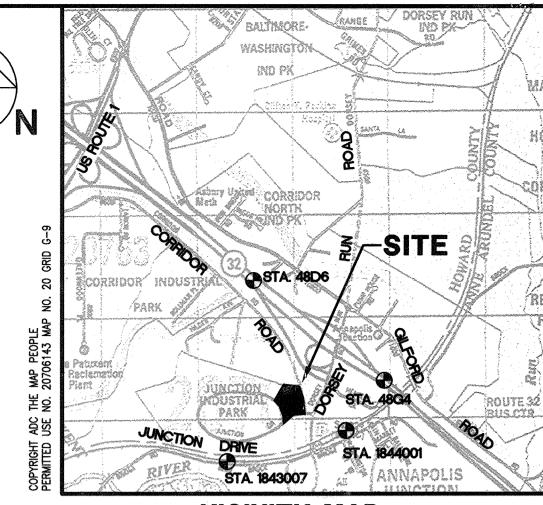
APPROVED: HOWARD COUNTY DEPARTMENT OF PLANNING AND ZONING CHIEF, DEVELOPMENT ENGINEERING DIVISION A. \$122108 CHIEF, DIVISION OF LAND DEVELOPMENT mal a come DIRECTOR, DEPARTMENT OF PLANNING AND ZONING

OPTION 2: EXEMPT/DOI FOREST CONSERVATION DATA SUMMARY Project/Subdivision Name: THE JUNCTION INDUSTRIAL PARK, PARCEL A-1 Comment: Addressed by Howard County Subdivision & Land Development Regulations, Sec. 16.1202.(b)(1)(iii) of the H.O. C.O. Forest Conservation Manual, chapter two, page two, item one. The entire site was cleared and mass graded under F-84-204. This development does not increase the limit of disturbance as approved under F-84-204. Final Plan F-84-204 was approved prior to The enactment of the 1993 Forest Conservation Act.

FOR REVISION #Z ONLY

HERERY CERTIFY THAT THESE OCUMENTS WERE PREPARED OR ROVED BY ME, AND THAT LAMA A VAICENSED PROFESSIONAL CANEER **(MO**ER THE LAWS OF T**HE** FATE OF MARYLAND. 29203 XPRATION DATE: 6-16-19

<u>DEVELOPER</u> VERIZON WIRELESS CELLO PARTNERSHIP 7600 MONTPELIER ROAD 180 WASHINGTON VALLEY ROAD FLOOR 2 SOUTH BEDMINISTER, NEW JERSEY 07921 LAUREL, MD 20723 C/O CELLO PARTNERSHIP C/O Mark Josefson PHONE: 410-707-1708 PHONE: 630-495-8400



VICINITY MAP

SHEET INDEX

	1	COVER SHEET
	2	EXISTING CONDITION & DEMOLITION PLAN
	3	SITE LAYOUT & MAINTENANCE OF TRAFFIC PLAN
	4	SITE GRADING & UTILITY PLAN
	5	SITE DETAILS & UTILITY PROFILES
	6	STORM DRAIN DRAINAGE AREA MAP
	7	BUILDING ELEVATIONS & DETAILS
	8	STORMWATER MANAGEMENT PLAN
	9	STORMWATER MANAGEMENT DRAINAGE AREA MAP
	10	SOIL BORINGS
	11	EROSION & SEDIMENT CONTROL PLAN
	12+12A	SEDIMENT CONTROL DETAILS
	13	LANDSCAPE PLAN
	14	LANDSCAPE DETAILS
	15	MISC. DETAILS & MOT PLAN
2		DETAILS AND PROFILES
	17	SITE DETAILS
LI	EGENL	The day was a second of the se

wine has done that you also past along that had been past and that had been that the man had the case that our case our case our case that the same than the case that the case the case that the case the case the case that the case	EX.	2' CONTOUR
Northern althoughts estimateurs hillschlants mindragen dollinsbrid hillschoon mellinde	EX.	10' CONTOUR
**************************************	EX.	RIGHT OF WAY
	EX.	PROPERTY LINE
	EX.	ADJ. PROPERTY LIN
	EX.	SETBACK LINE
Monteple description appropriate sensurines environment environment indicates indicate	EX.	BUILDING
WANTER WATER WATER STATES STATES STATES STATES ASSESS SECTION	EX.	PAVEMENT
STORE STORE AND ADDRESS AND STORE ST	EX.	CURB
	EX.	CONCERETE
Х Х Х	EX.	FENCE
//	EX.	SOILS

— он он EX. OVERHEAD LINE

	ADDRESS CHART
LOT/PARCEL #	STREET ADDRESS
LOT A-1/P-177	9000 JUNCTION DR


	P	ERMIT	INFORMATION	CHART	
	SUBI	DIVISION	NAME		PARCEL NO.
	JUNCTION	INDUST	RIAL PARK		PARCEL A-1
T # OR L/F	GRID #	ZONING	TAX MAP NO.	ELECT. DIS	T. CENSUS TRA
LAT #6379	19	TOD	48	6	6069.02

WATER CODE: SEWER CODE:



MORRIS & RITCHIE ASSOCIATES, INC. ENGINEERS, PLANNERS, SURVEYORS AND LANDSCAPE ARCHITECTS

14280 PARK CENTER DRIVE, SUITE A LAUREL, MARYLAND 20707 (410) 792-9792 or (301) 776-1690 FAX (410) 792-7395



VERIZON WIRELESS - ANNAPOLIS JUNCTION OFFICE ADDITION THE JUNCTION INDUSTRIAL PARK. PARCEL A-1 SITE DEVELOPMENT PLAN

COVER SHEET

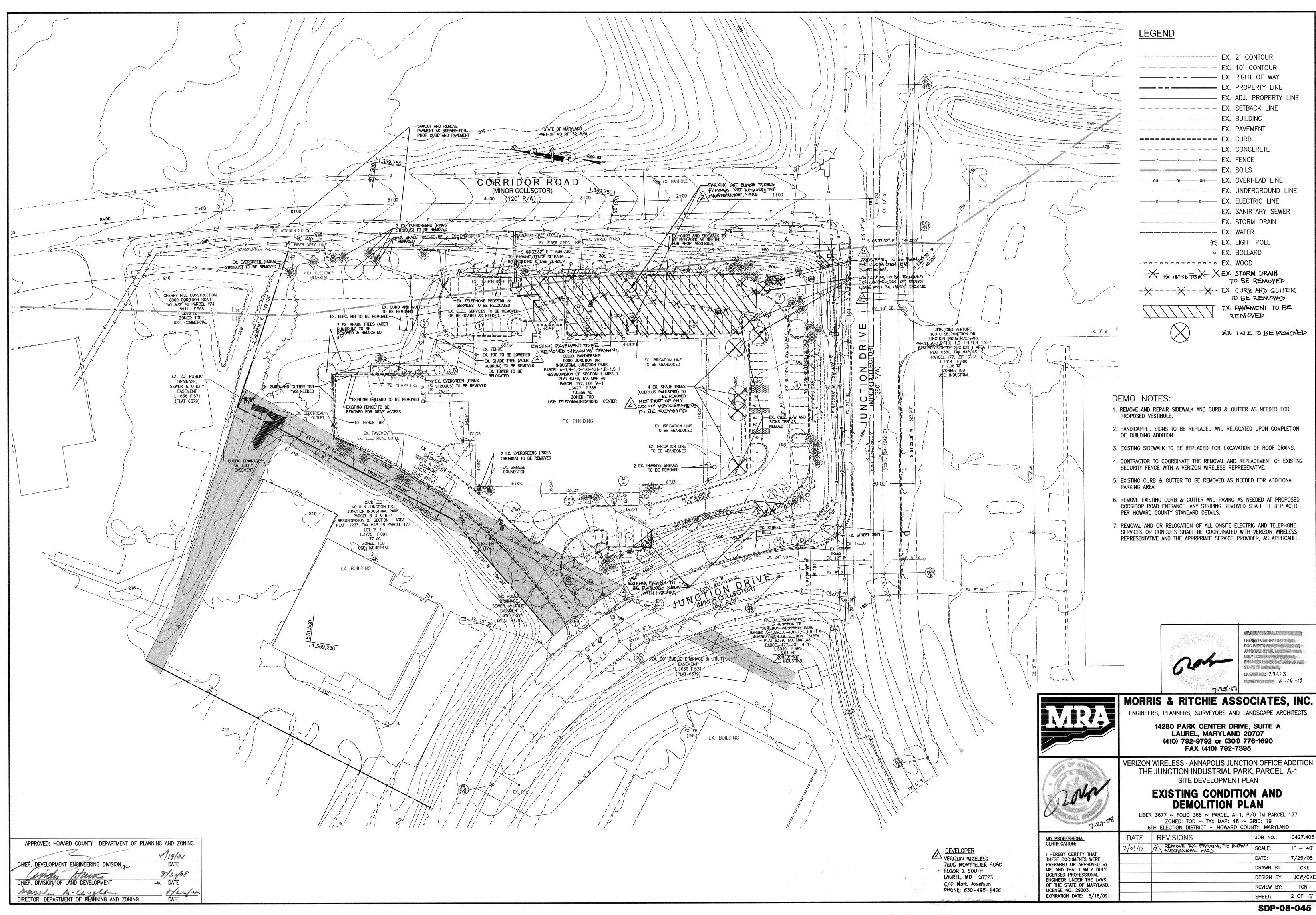
LIBER 3677 ~ FOLIO 368 ~ PARCEL A-1, P/O TM PARCEL 177 ZONED: TOD ~ TAX MAP: 48 ~ GRID: 19 6TH ELECTION DISTRICT ~ HOWARD COUNTY, MARYLAND

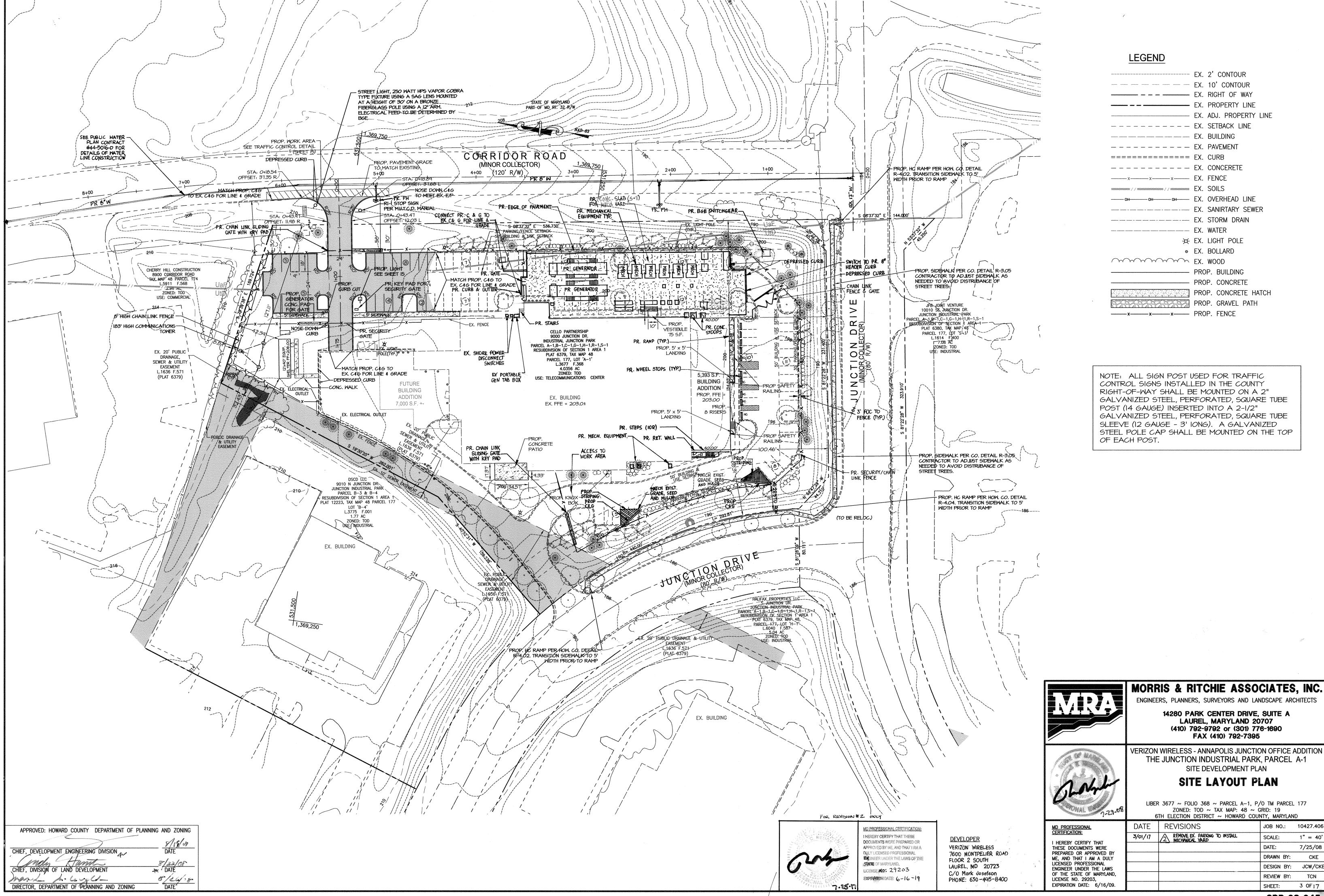
MD PROFESSIONAL	
<u>CERTIFICATION:</u>	
I HEREBY CERTIFY THAT	
THESE DOCUMENTS WERE	
PREPARED OR APPROVED BY	
ME, AND THAT I AM A DULY	
LICENSED PROFESSIONAL	
ENGINEER UNDER THE LAWS	
OF THE STATE OF MARYLAND,	
LICENSE NO. 29203,	

EXPIRATION DATE: 6/16/09.

REVISIONS 103/10 AS -BUILT INFORMATION ADDED TO PLAN. AS SHOWN REMOVE EX PARKING TO INSTALL MECHANICAL YARD 3/01/17 7/25/08 DRAWN BY: CKE/CMG 1/31/18 /3 AS-BUILT INFORMATION ADDED TO PLA DESIGN BY: JCW/CKE REVIEW BY:

SDP-08-045



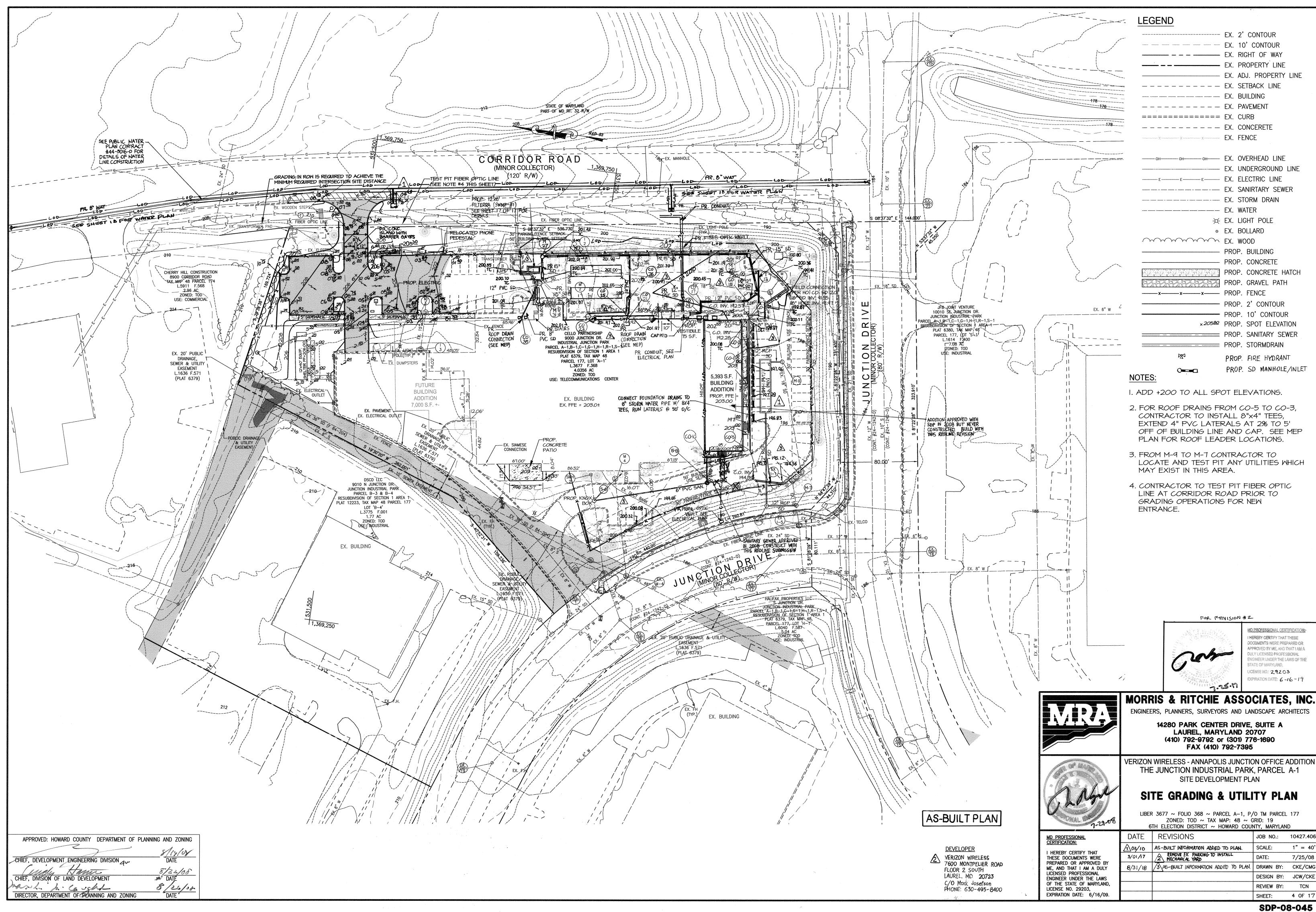


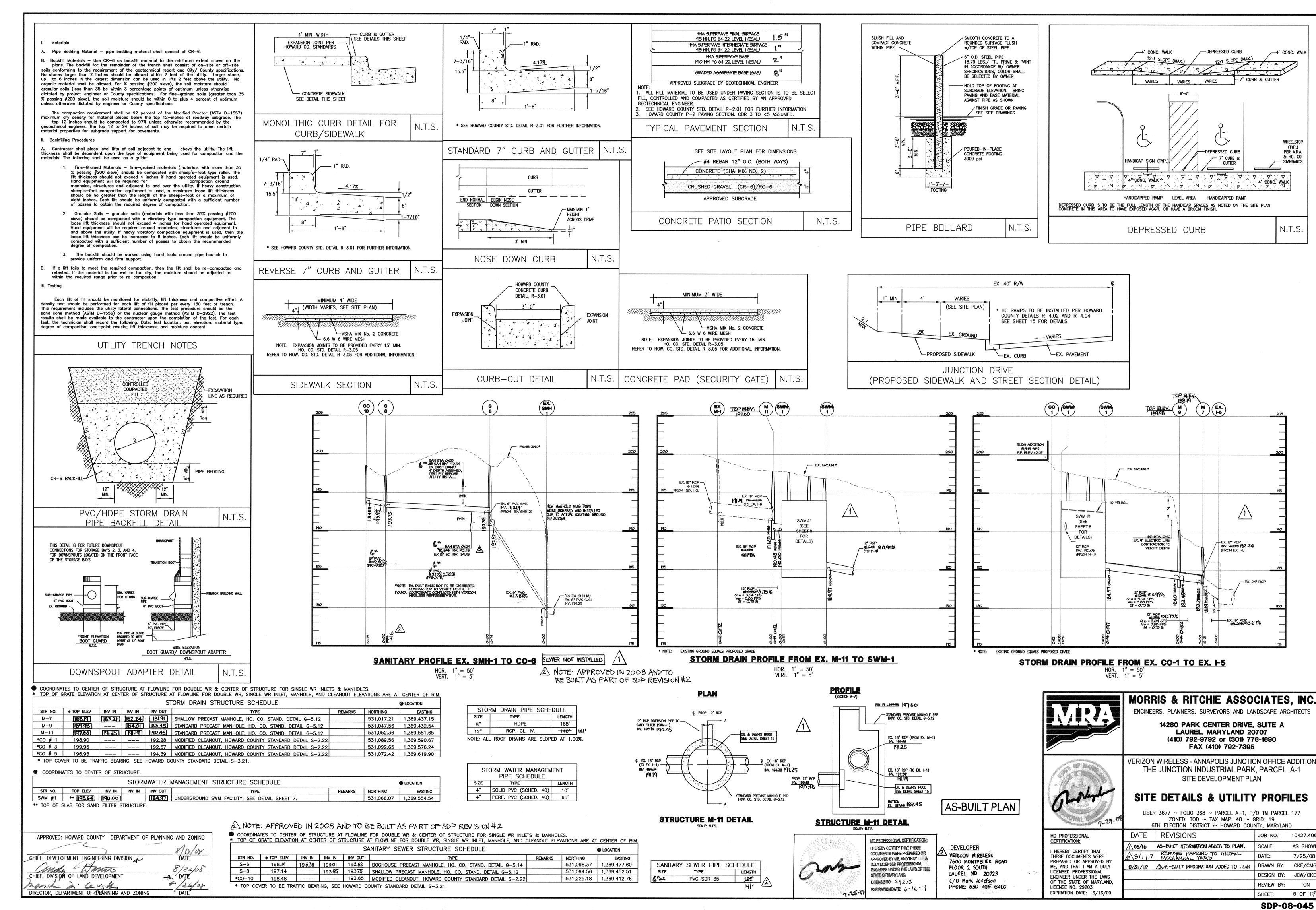
3 OF 17

1" = 40

7/25/08

CKE





CORRIDOR ROAD (MINOR COLLECTOR) (120' R/W) _SITE OUTFALL #1 DSCD LEC 9010 N JUNCTION DR. JUNCTION INDUSTRIAL PARK PARCEL B-3 & B-4 RESUBDIVISION OF SECTION 1 AREA 1PLAT 12223, TAX MAP 48 PARCEL 177 LOT 'B-4' L.3775 F.001 1.77 AC ZONED: TOD USE: INDUSTRIAL EX. BUILDING 1,369,250 EX. BUILDING STORM DRAIN DRAINAGE AREA MAP


SCALE: 1" = 50'

APPROVED: HOWARD COUNTY DEPARTMENT OF PLANNING AND ZONING

DIRECTOR, DEPARTMENT OF CLANNING AND ZONING

DATE DATE

FOR REVISION #2 ONLY



MD PROFESSIONAL CERTIFICATION; I HEREBY CERTIFY THAT THESE DOCUMENTS WERE PREPARED OR APPROVED BY ME, AND THAT I AM A DULY LICENSED PROFESSIONAL. ENGREER UNDER THE LAWS OF THE STATE OF MARYLAND, LICENSEND: 29203 EXPRATION DATE: 6-16-19

<u>DEVELOPER</u> VERIZON WIRELESS
7600 MONTPELIER ROAD 2
FLOOR 2 SOUTH
LAUREL, MD 20723
C/O Mark Josefson
PHONE: 630-495-8400

LEGEND

	EX. 2' CONTOUR
	EX. 10' CONTOUR
	EX. RIGHT OF WAY
	EX. PROPERTY LINE
	EX. ADJ. PROPERTY LINE
	EX. SETBACK LINE
	EX. BUILDING
	EX. PAVEMENT
=======================================	EX. CURB
	EX. CONCERETE
X X X	EX. FENCE
//	EX. SOILS
OH OH	EX. OVERHEAD LINE
	EX. STORM DRAIN
₩	EX. LIGHT POLE
0	EX. BOLLARD
$\cdots \cdots \cdots$	EX. WOOD
	PROP. BUILDING
	PROP. CONCRETE
	PROP. CONCRETE HATCH
RECEPTATION OF	PROP. GRAVEL PATH
	PROP. SD DRAINAGE AREA


	SOILS CHART	1
SOIL SYMBOL	SOIL NAME	SOIL TYPE
VaF	UDORTHENTS, HIGHWAY, 0-65% SLOPES	D
UtD	URBAN LAND UDORTHENTS, O-15% SLOPES	D



MORRIS & RITCHIE ASSOCIATES, INC.

ENGINEERS, PLANNERS, SURVEYORS AND LANDSCAPE ARCHITECTS

14280 PARK CENTER DRIVE, SUITE A LAUREL, MARYLAND 20707 (410) 792-9792 or (301) 776-1690 FAX (410) 792-7395



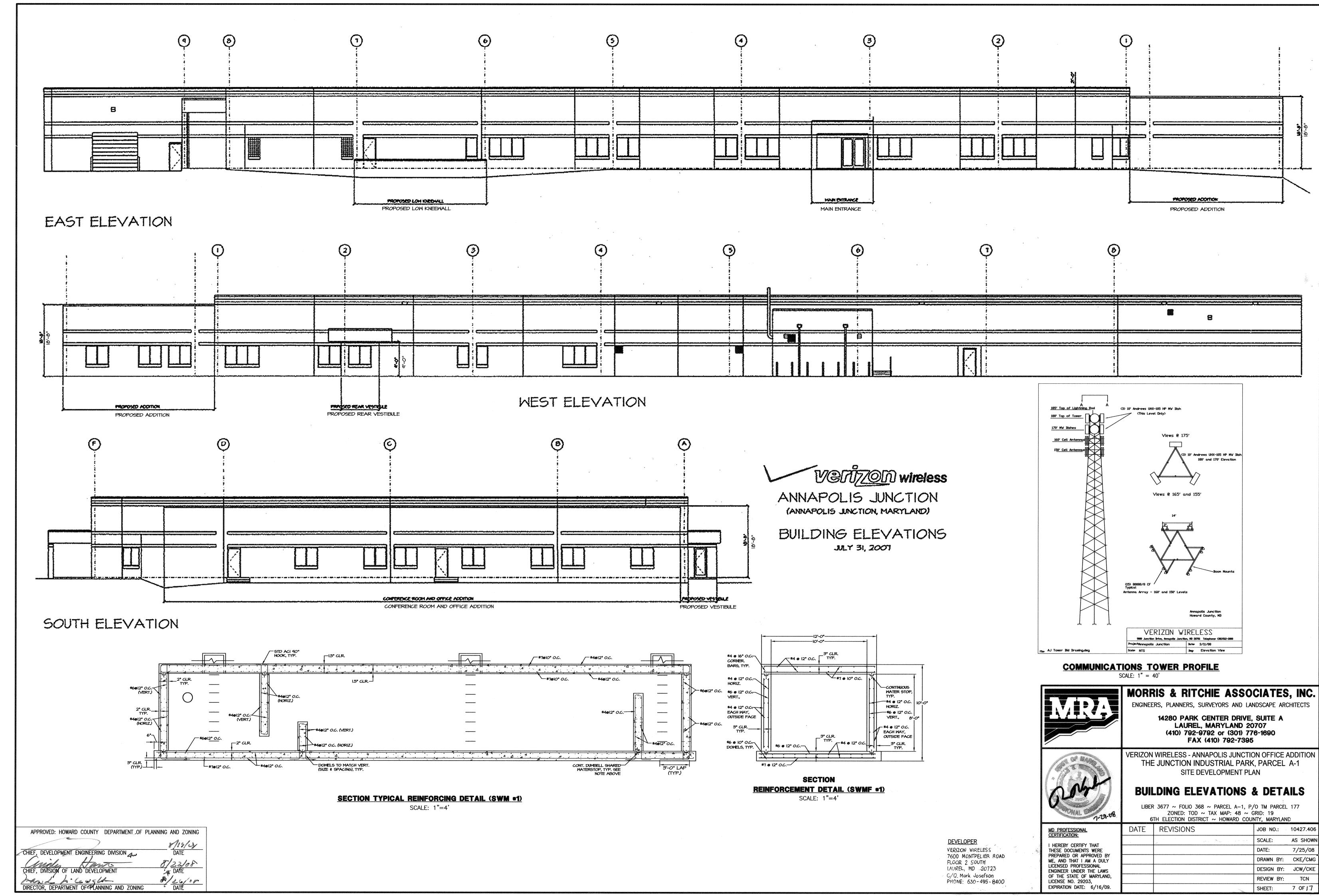
VERIZON WIRELESS - ANNAPOLIS JUNCTION OFFICE ADDITION THE JUNCTION INDUSTRIAL PARK, PARCEL A-1 SITE DEVELOPMENT PLAN

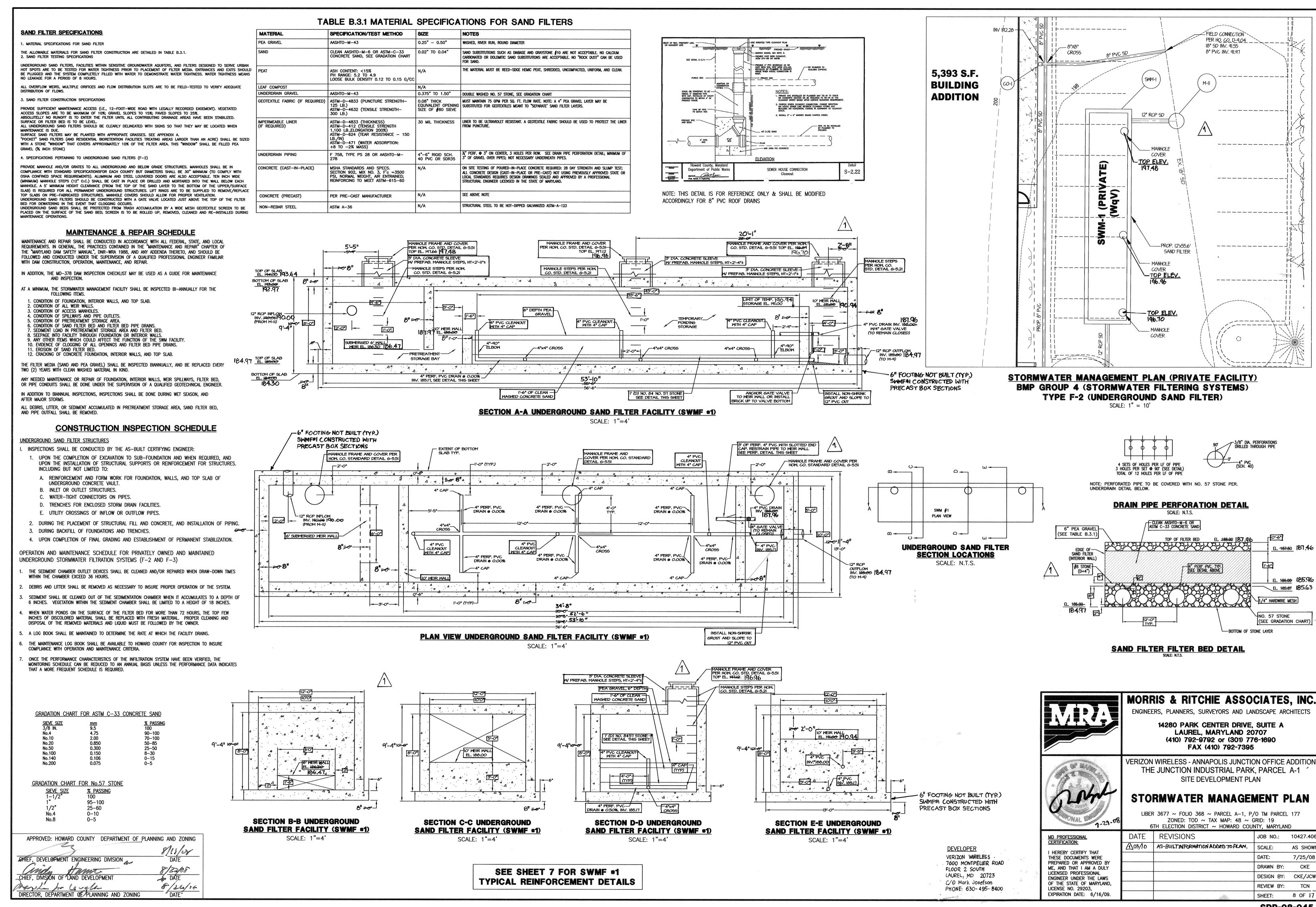
STORM DRAIN DRAINAGE AREA MAP

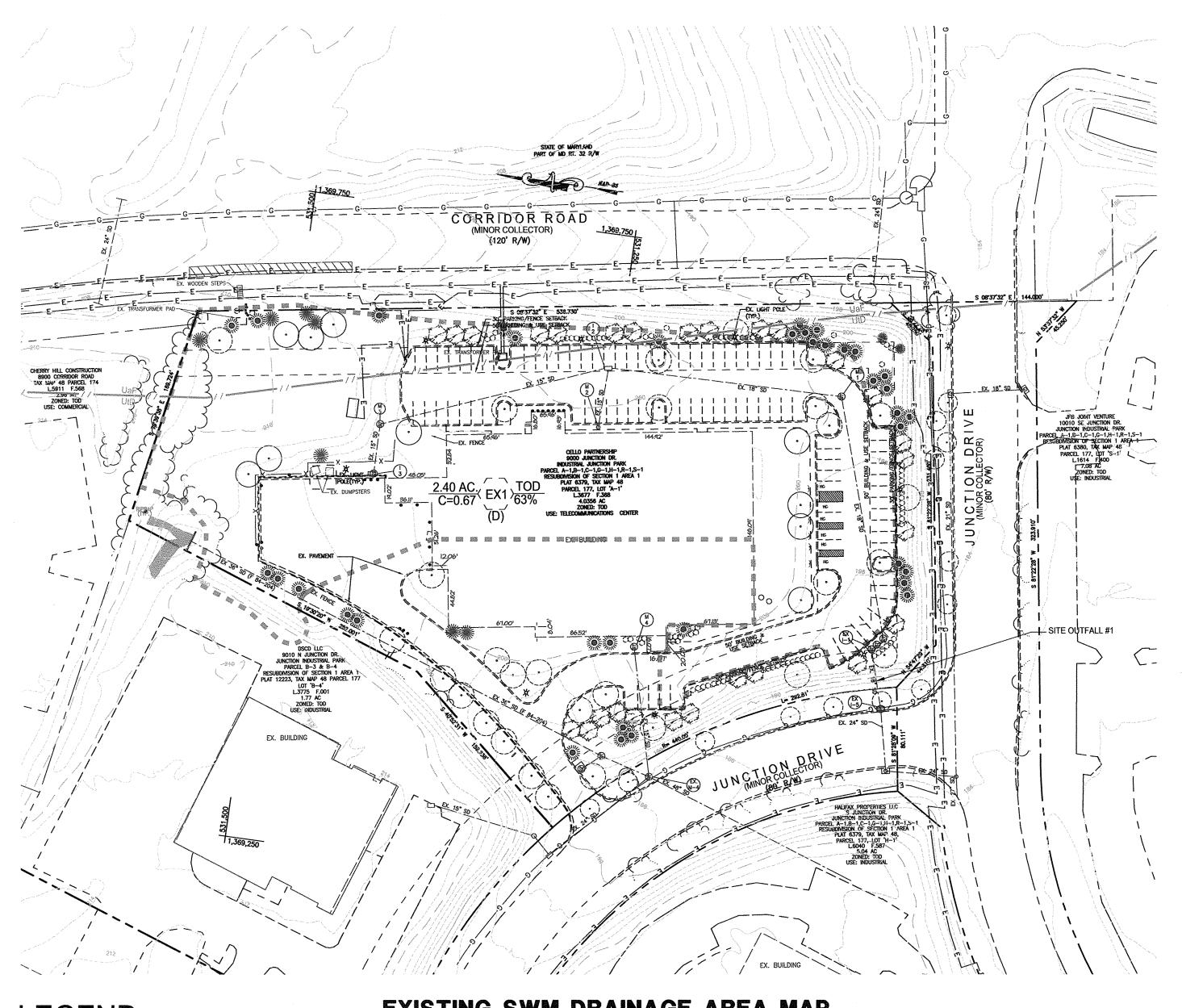
LIBER 3677 ~ FOLIO 368 ~ PARCEL A-1, P/O TM PARCEL 177 ZONED: TOD ~ TAX MAP: 48 ~ GRID: 19 6TH ELECTION DISTRICT ~ HOWARD COUNTY, MARYLAND

MD PROFESSIONAL	DATE	REVISIONS	JOB NO.:	10427.406
<u>CERTIFICATION:</u> I HEREBY CERTIFY THAT	3/01/17	REMOVE EX. PARKING TO INSTALL MECHANICAL YARD	SCALE:	AS SHOWN
THESE DOCUMENTS WERE			DATE:	7/25/08
PREPARED OR APPROVED BY ME, AND THAT I AM A DULY			DRAWN BY:	JCW/CKE
LICENSED PROFESSIONAL ENGINEER UNDER THE LAWS	,		DESIGN BY:	JCW/CKE
OF THE STATE OF MARYLAND, LICENSE NO. 29203,	6		REVIEW BY:	TCN
EXPIRATION DATE: 6/16/09.			SHEET:	6 OF 17

SDP-08-045







PROPOSED SWM DRAINAGE AREA MAP

LEGEND

EX. 10' CONTOUR

EX. RIGHT OF WAY

EX. PROPERTY LINE

EX. ADJ. PROPERTY LINE

EX. ADJ. PROPERTY LINE

EX. 2' CONTOUR

—————— EX. BUILDING

EX. WOOD

PROP. BUILDING

PROP. CONCRETE

PROP. CONCRETE HATCH

PROP. GRAVEL PATH
PROP. STORMDRAIN

EX & PROP SWM DRAINAGE AREA

APPROVED: HOWARD COUNTY DEPARTMENT OF PLANNING AND ZONING

CHIEF, DEVELOPMENT ENGINEERING DIVISION DATE

CHIEF, DIVISION OF LAND DEVELOPMENT

DIRECTOR, DEPARTMENT OF PLANNING AND ZONING

DATE

EXISTING SWM DRAINAGE AREA MAP

SCALE: 1" = 60'

SWM NOTES

1. THIS SITE IS CLASSIFIED AS A RE-DEVELOPMENT PER THE HOWARD COUNTY DESIGN MANUAL, VOLUME 1. IT IS ONLY REQUIRED THAT "QUALITATIVE" MANAGEMENT FOR TWENTY PERCENT OF THE EXISTING SITE IMPERVIOUS AREA AND ALL OF THE ADDITIONAL IMPERVIOUS AREA BE PROVIDED IN THE FORM OF WATER QUALITY (WqV). HOWEVER, AN EXISTING UNDERGROUND SWM FACILITY (EX I-1) IS PROVIDING WqV FOR THE EXISTING SITE. THEREFORE WqV IS ONLY NECESSARY FOR THE ADDED IMPERVIOUS AREA.

2. WATER QUALITY VOLUME (WqV) FOR THE SITE IS PROVIDED BY STRUCTURAL METHODS. WqV IS PROVIDED AS FOLLOWS: 0.035 AC.—FT. BY SWM FACILITY #1 BMP GROUP 4, TYPE F—2 UNDERGROUND SAND FILTER. THE REQUIRED WqV IS 0.034 AC.—FT.

3. RECHARGE VOLUME (ReV) IS NOT REQUIRED FOR THIS RE-DEVELOPMENT.

4. CHANNEL PROTECTION VOLUME (CpV) IS NOT REQUIRED FOR THIS RE-DEVELOPMENT.

5. FLOOD PROTECTION VOLUME (Q_p10) is not required for this <u>re-development</u>. Q_p10 provided by on site SWM facility, located in Junction industrial park, installed under F-84-204.

6. EXTREME FLOOD PROTECTION VOLUME (Qp100) IS NOT REQUIRED FOR THIS <u>Re-development</u>. Qp100 provided by on site SWM facility located in the Junction industrial park, installed under F-84-204

	GENERAL SWM STORAGE REQUIREMENTS				
STEP	REQUIREMENT	VOLUME REQUIRED (acft.)	NOTES		
1	WATER QUALITY VOLUME (WqV)	0.034 acft.	0.035 ac.—ft. PROVIDED BY SWM #1, PRIVATE SAND FILTER		
2	RECHARGE VOLUME (ReV)	N/A	RE-DEVELOPMENT DOES NOT REQUIRE ReV		
3	CHANNEL PROTECTION VOLUME (CpV)	N/A	RE-DEVELOPMENT DOES NOT REQUIRE CpV		
4	OVERBANK FLOOD PROTECTION VOLUME (Qp)	N/A	RE-DEVELOPMENT DOES NOT REQUIRE Qp10		
5	EXTREME FLOOD PROTECTION VOLUME (Qf)	N/A	RE-DEVELOPMENT DOES NOT REQUIRE Qp100		

SOILS CHART				
SOIL SYMBOL	SOIL NAME	SOIL TYPE		
VaF	UDORTHENTS, HIGHWAY, 0-65% SLOPES	D		
UtD	URBAN LAND UDORTHENTS, O-15% SLOPES	D		

SITE OUTFALL #1 DRAINAGE AREA: EX. DA. #1

DRAINAGE AREA: 2.40 AC

AREA LAWN: 0.89 AC
AREA IMPERVIOUS: 1.51 AC
WEIGHTED C-FACTOR: 0.67

TIME OF CONCENTRATION: 5 MIN
SITE RUNOFF: (10-YR.) 11.26 CFS

SITE OUTFALL #1 DRAINAGE AREA: PR. DA. #1

DRAINAGE AREA: 2.40 AC

AREA LAWN: 0.46 AC
AREA IMPERVIOUS: 1.94 AC
WEIGHTED C-FACTOR: 0.78

TIME OF CONCENTRATION: 5 MIN
SITE RUNOFF: (10-YR.) 13.10 CFS

FOR REVISION #2 ONLY



IMPROFESSIONAL CERTIFICATION.

I MEREBY CERTIFY THAT THESE
DOCUMENTS WERE PREPARED OR
APPROVED BY ME, AND THAT I AM A
DULY LICENSED PROFESSIONAL
ENGREZE UNDER THE LAWS OF THE
STATE OF MARYLAND.
LICENSE NO.: 29 203
EXPRATION DATE: 6-16-19

SCALE: 1" = 60'

NOTE: EXISTING AND PROPOSED SITE OUTFALL #1 IS AN 18" RCP STORM DRAIN LOCATED BETWEEN EXISTING I-1 AND EX I-5. PROPOSED M-7 WILL BE INSTALLED UPSTREAM OF EX I-5 AND WILL SERVE AS THE OUTFALL FOR THE UNDERGROUND SAND FILTER.


DEVELOPER
VERIZON WIRELESS
7600 MONTPELIER ROAD
FLOOR 2 SOUTH
LAUREL, MD 20723
C/O Mark Josefson
PHONE: 630-495-8400



MORRIS & RITCHIE ASSOCIATES, INC.

ENGINEERS, PLANNERS, SURVEYORS AND LANDSCAPE ARCHITECTS

14280 PARK CENTER DRIVE, SUITE A LAUREL, MARYLAND 20707 (410) 792-9792 or (301) 776-1690 FAX (410) 792-7395



VERIZON WIRELESS - ANNAPOLIS JUNCTION OFFICE ADDITION THE JUNCTION INDUSTRIAL PARK, PARCEL A-1 SITE DEVELOPMENT PLAN

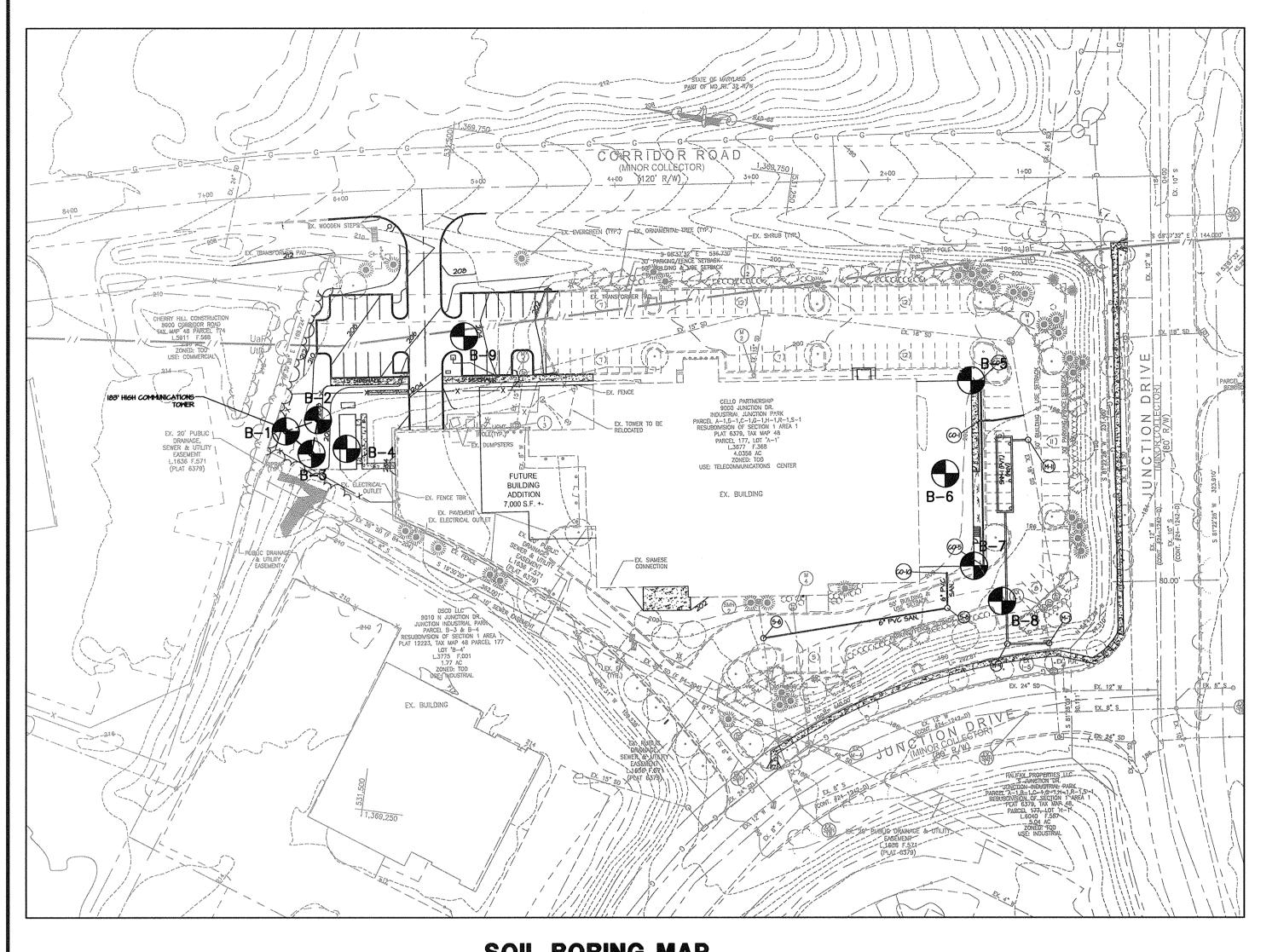
STORMWATER MANAGEMENT DRAINAGE AREA MAP

LIBER 3677 ~ FOLIO 368 ~ PARCEL A-1, P/O TM PARCEL 177

ZONED: TOD ~ TAX MAP: 48 ~ GRID: 19

6TH ELECTION DISTRICT ~ HOWARD COUNTY, MARYLAND

MD_PROFESSIONAL	DATE	REVISIONS	JOB NO.:	10427.406
CERTIFICATION: I HEREBY CERTIFY THAT	3/01/17	REMOVE EX PARKING TO INSTALL MECHANICALYARD	SCALE:	AS SHOWN
THESE DOCUMENTS WERE			DATE:	7/25/08
PREPARED OR APPROVED BY ME, AND THAT I AM A DULY			DRAWN BY:	JCW/CKE
LICENSED PROFESSIONAL ENGINEER UNDER THE LAWS OF THE STATE OF MARYLAND, LICENSE NO. 29203,			DESIGN BY:	JCW/CKE
			REVIEW BY:	TCN
EXPIRATION DATE: 6/16/09.			SHEET:	9 OF 17



SOIL BORING MAP

SCALE: 1" = 60'

American consequence of the selection of	SOILS CHART	
SOIL SYMBOL	SOIL NAME	SOIL TYPE
VaF	UDORTHENTS, HIGHWAY, O-65% SLOPES	D
UtD	URBAN LAND UDORTHENTS, O-15% SLOPES	D

GTA

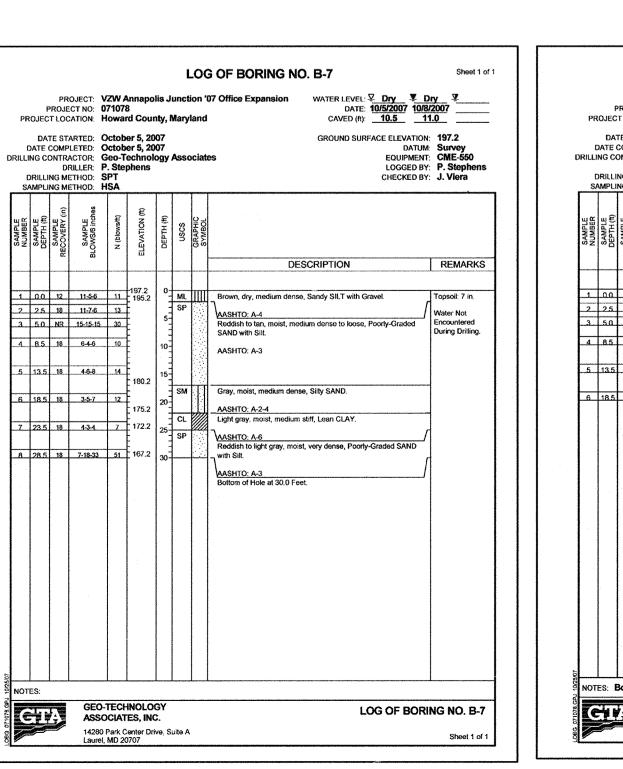
" F/24/04

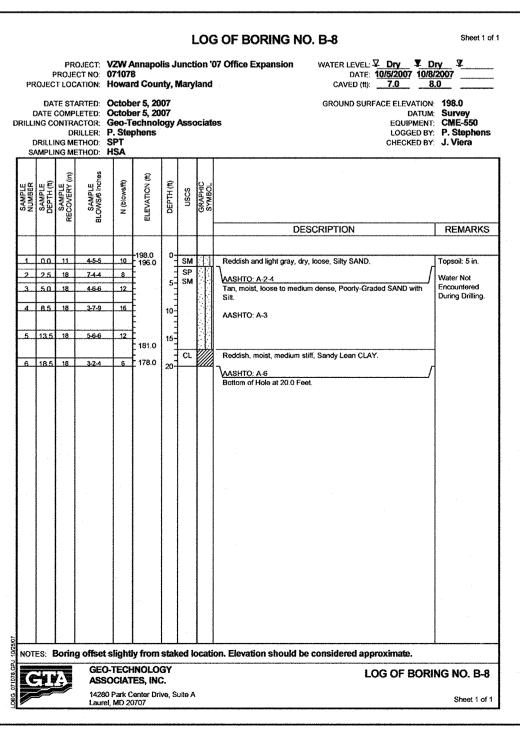
APPROVED: HOWARD COUNTY DEPARTMENT OF PLANNING AND ZONING

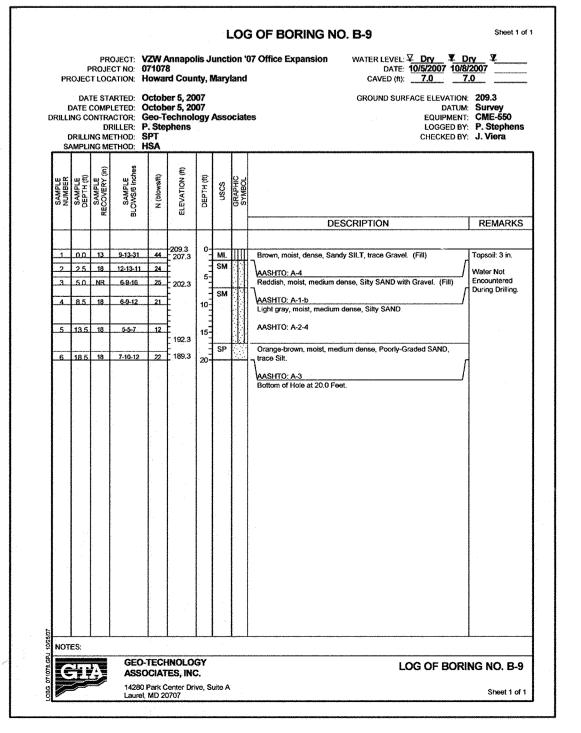
CHIEF, DEVELOPMENT ENGINEERING DIVISION

DIRECTOR, DEPARTMENT OF PLANNING AND ZONING

CHIEF, DIVISION OF LAND DEVELOPMENT







LOG OF BORING NO. B-4

Sheet 1 of 1

LOG OF BORING NO. B-1

AASHTO: A-1-b

AASHTO: A-2-4

AASHTO: A-2-6

AASHTO: A-6

LOG OF BORING NO. B-4

PROJECT: VZW Annapolis Junction '07 Office Expansion WATER LEVEL: \$\overline{\Pi}\$ Dry \$\overline{\Pi}\$ Dry \text{V_Droject No: 071078} \tag{Date: \frac{10/4/2007}{10/8/2007}}

DESCRIPTION

AASHTO: A-2-4 Light gray, dry to moist, dense Silty SAND.

AASHTO: A-2-4

Light gray, moist, medium dense, Silty SAND

Light gray, moist, medium dense to loose, Clayey SAND.

Light gray, moist, medium dense, Poorly-Graded Sand with Silt

AASHTO: A-3
Reddish, moist, very stiff to hard, Sandy Lean CLA

WATER LEVEL: \$\frac{\textbf{V}}{\text{Dry}} \frac{\textbf{V}}{\text{Dry}} \frac{\textbf{V}}{\text{Dry}} \frac{\textbf{V}}{\text{Dry}} \frac{\text{Dry}}{\text{2007}} \frac{\text{Dry}}{\text{27.0}} \frac{\text{27.0}}{\text{27.0}}

DESCRIPTION

Light brown to light gray, moist, very dense to dense, Silty SAND with Gravel.

GROUND SURFACE ELEVATION: 212.0

DATUM: Survey
EQUIPMENT: CME-550

Sheet 1 of 1

REMARKS

Topsoil: 8 in.

Water Not Encountered During Drilling.

GROUND SURFACE ELEVATION: 206.2
DATUM: Survey
EQUIPMENT: CME-550
LOGGED BY: P. Stephens

CHECKED BY: J. Viera

PROJECT: VZW Annapolis Junction '07 Office Expansion

PROJECT NO: 071078
PROJECT LOCATION: Howard County, Maryland

DRILLING CONTRACTOR: Geo-Technology Associates

DATE STARTED: October 3, 2007
DATE COMPLETED: October 3, 2007

DRILLER: P. Stephens

0.0 4 3-9-12 21 210.0 2.5 10 17-50/5 50/5

5.0 13 28-27-31 58

4 8.5 10 29-26-21 47

18.5 18 6-7-10 17

23.5 18 5-6-7 13

3 28.5 18 6-7-6 13

33.5 18 4-4-4 8

38.5 18 4-10-13 23

43.5 18 6-10-15 25

48.5 18 7-16-20 36

53.5 18 6-9-15 24

58 5 18 10-15-25 40

PROJECT NO: 071078

DATE STARTED: October 4, 2007
DATE COMPLETED: October 4, 2007
DRILLING CONTRACTOR: Geo-Technology

DRILLING METHOD: SPT

2.5 18 18-21-20 41

1 8.5 18 11-13-20 33

13.5 18 9-12-15 27

GIA

ASSOCIATES, INC.

14280 Park Center Drive, Suite A Laurel, MD 20707

SAMPLING METHOD:

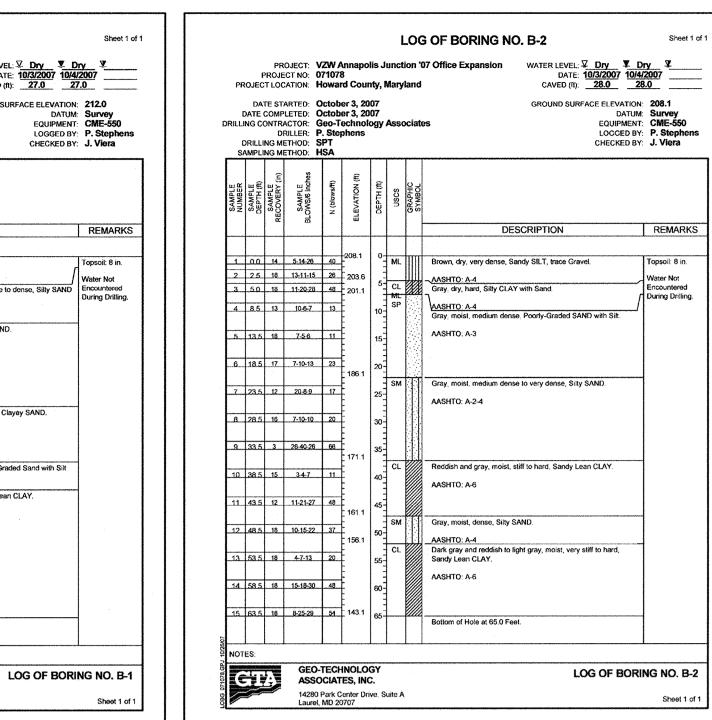
ASSOCIATES, INC.

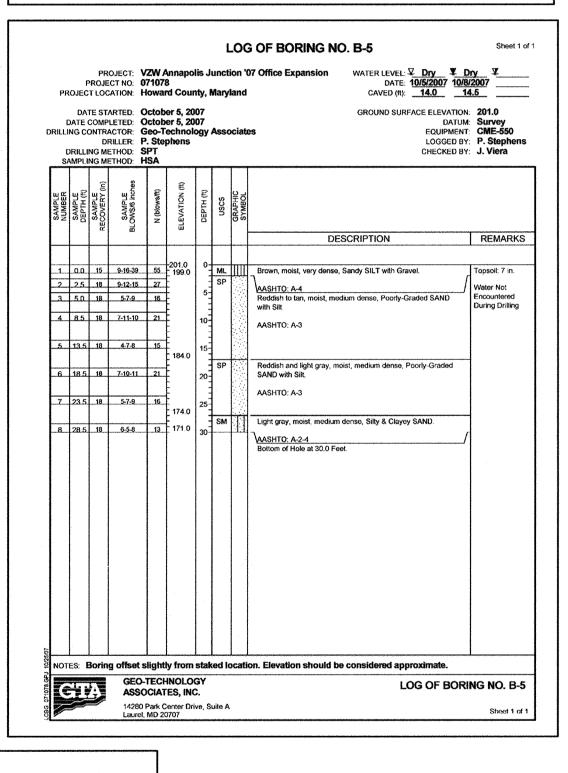
14280 Park Center Drive, Suite A

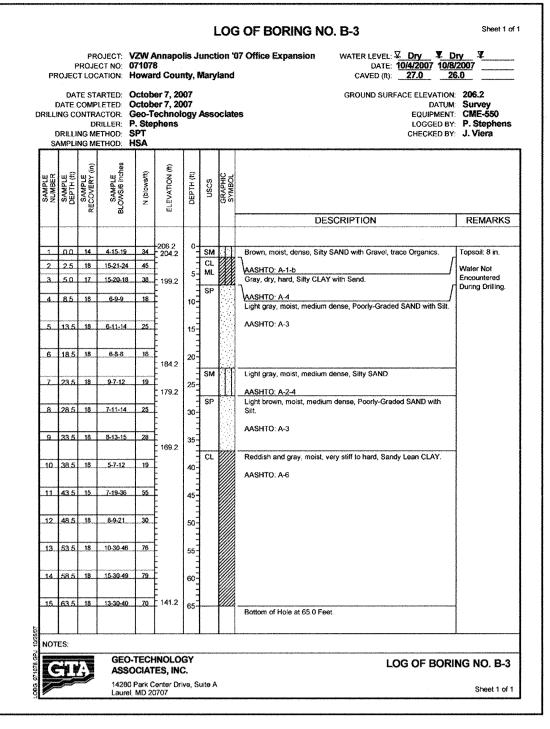
GTA

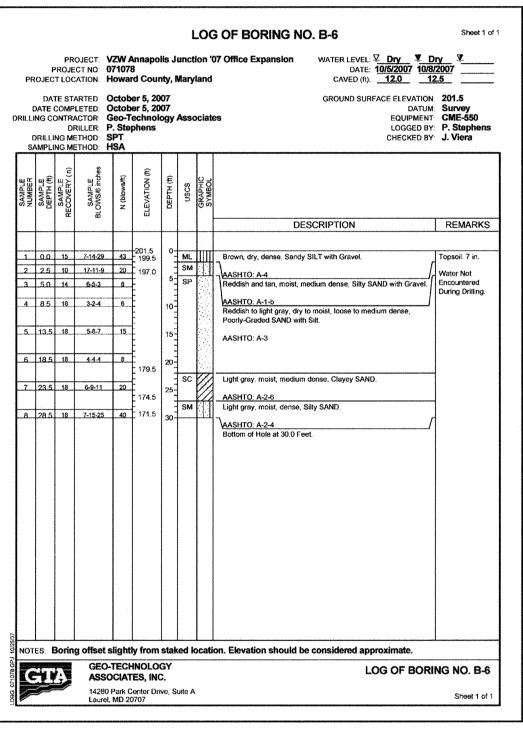
DRILLING METHOD: SPT

SAMPLING METHOD: HSA












MORRIS & RITCHIE ASSOCIATES, INC.

ENGINEERS, PLANNERS, SURVEYORS AND LANDSCAPE ARCHITECTS

14280 PARK CENTER DRIVE, SUITE A LAUREL, MARYLAND 20707 (410) 792-9792 or (301) 776-1690 FAX (410) 792-7395



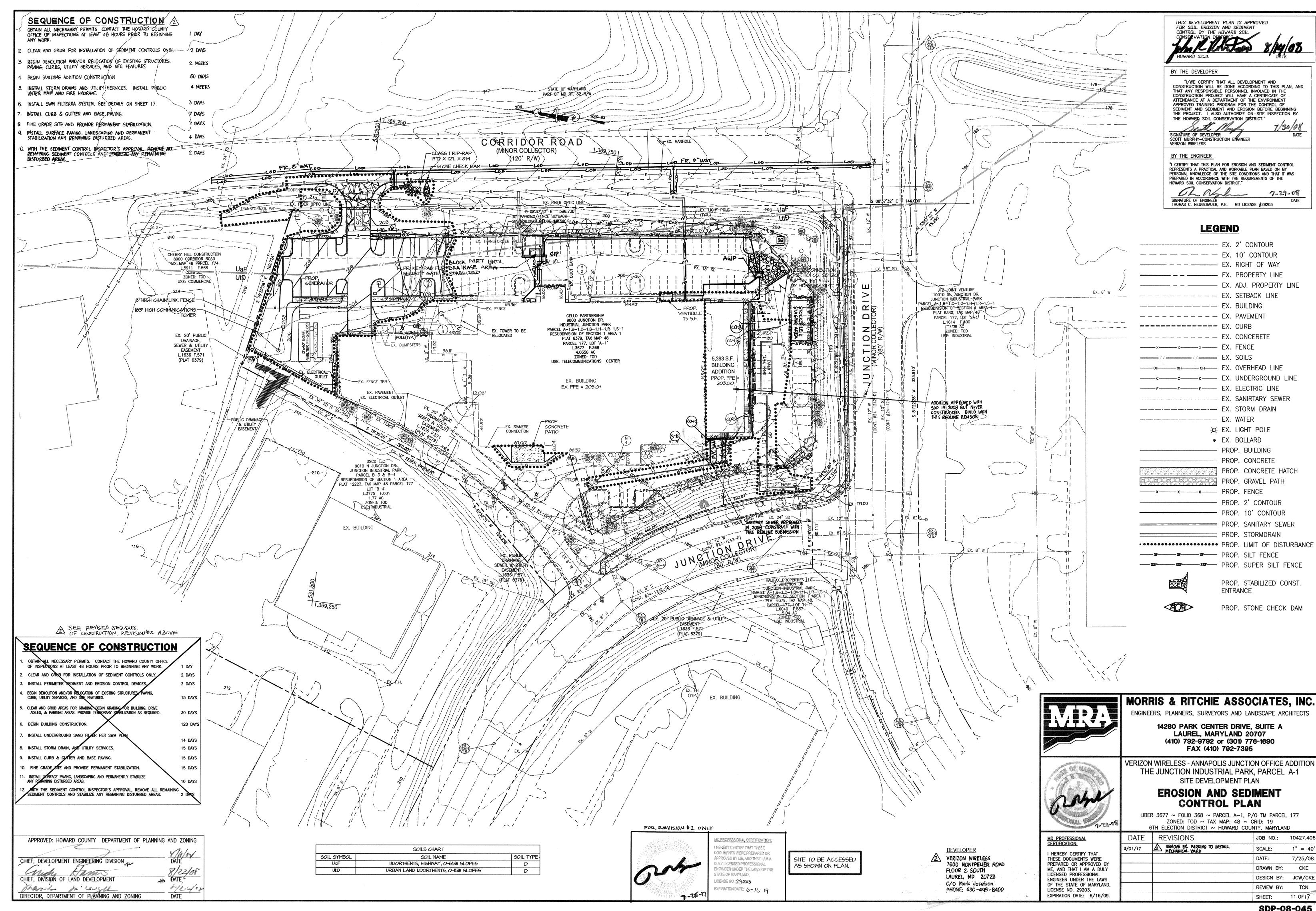
VERIZON WIRELESS - ANNAPOLIS JUNCTION OFFICE ADDITION THE JUNCTION INDUSTRIAL PARK, PARCEL A-1 SITE DEVELOPMENT PLAN

SOIL BORINGS

LIBER 3677 ~ FOLIO 368 ~ PARCEL A-1, P/O TM PARCEL 177 ZONED: TOD ~ TAX MAP: 48 ~ GRID: 19 6TH ELECTION DISTRICT ~ HOWARD COUNTY, MARYLAND

MD PROFESSIONAL CERTIFICATION:	DATE	REVISIONS	JOB NO.:	10427.406
		-	SCALE:	AS SHOWN
I HEREBY CERTIFY THAT THESE DOCUMENTS WERE			DATE:	7/25/08
PREPARED OR APPROVED BY ME, AND THAT I AM A DULY			DRAWN BY:	CKE
LICENSED PROFESSIONAL ENGINEER UNDER THE LAWS OF THE STATE OF MARYLAND, LICENSE NO. 29203,			DESIGN BY:	JCW/CKE
			REVIEW BY:	TCN
EXPIRATION DATE: 6/16/09.			SHEET:	10 OF 17

<u>DEVELOPER</u> VERIZON WIRELESS 7600 MONTPELIER ROAD FLOOR 2 SOUTH LAUREL, MD 20723 C/O Mark Josefson PHONE: 630-495-8400



The process of preparing the soils to sustain adequate vegetative stabilization.

To provide a suitable soil medium for vegetative growth.

parallel to the contour of the slope.

Conditions Where Practice Applies

Where vegetative stabilization is to be established.

A. Soil Preparation 1. Temporary Stabilization

- a. Seedbed preparation consists of loosening soil to a depth of 3 to 5 inches by means of suitable agricultural or construction equipment, such as disc harrows or chisel plows or rippers mounted on construction equipment. After the soil is loosened, it must not be rolled or dragged smooth but left in the roughened condition. Slopes 3:1 or flatter are to be tracked with ridges running
- b. Apply fertilizer and lime as prescribed on the plans.
- c. Incorporate lime and fertilizer into the top 3 to 5 inches of soil by disking or other suitable
- Permanent Stabilization
- a. A soil test is required for any earth disturbance of 5 acres or more. The minimum soil
- conditions required for permanent vegetative establishment are: i. Soil pH between 6.0 and 7.0.
- ii. Soluble salts less than 500 parts per million (ppm).
- iii. Soil contains less than 40 percent clay but enough fine grained material (greater than 30 percent silt plus clay) to provide the capacity to hold a moderate amount of moisture. Ar exception: if lovegrass will be planted, then a sandy soil (less than 30 percent silt plus clay)
- iv. Soil contains 1.5 percent minimum organic matter by weight.
- v. Soil contains sufficient pore space to permit adequate root penetration. b. Application of amendments or topsoil is required if on-site soils do not meet the above
- c. Graded areas must be maintained in a true and even grade as specified on the approved plan, then scarified or otherwise loosened to a depth of 3 to 5 inches.
- d. Apply soil amendments as specified on the approved plan or as indicated by the results of a soil
- e. Mix soil amendments into the top 3 to 5 inches of soil by disking or other suitable means. Rake lawn areas to smooth the surface, remove large objects like stones and branches, and ready the area for seed application. Loosen surface soil by dragging with a heavy chain or other equipment to roughen the surface where site conditions will not permit normal seedbed preparation. Track slopes 3:1 or flatter with tracked equipment leaving the soil in an irregular condition with ridges running parallel to the contour of the slope. Leave the top 1 to 3 inches of soil loose and friable. Seedbed loosening may be unnecessary on newly disturbed areas.

- 1. Topsoil is placed over prepared subsoil prior to establishment of permanent vegetation. The purpose is to provide a suitable soil medium for vegetative growth. Soils of concern have low moisture content, low nutrient levels, low pH, materials toxic to plants, and/or unacceptable soil gradation.
- 2. Topsoil salvaged from an existing site may be used provided it meets the standards as set forth in these specifications. Typically, the depth of topsoil to be salvaged for a given soil type can be found in the representative soil profile section in the Soil Survey published by USDA-NRCS.
- 3. Topsoiling is limited to areas having 2:1 or flatter slopes where: a. The texture of the exposed subsoit/parent material is not adequate to produce vegetative growth,
- b. The soil material is so shallow that the rooting zone is not deep enough to support plants or furnish continuing supplies of moisture and plant nutrients.
- c. The original soil to be vegetated contains material toxic to plant growth. The soil is so acidic that treatment with limestone is not feasible.
- 4. Areas having slopes steeper than 2:1 require special consideration and design.
- 5. Topsoil Specifications: Soil to be used as topsoil must meet the following criteria: a. Topsoil must be a loam, sandy loam, clay loam, silt loam, sandy clay loam, or loamy sand.
- Other soils may be used if recommended by an agronomist or soil scientist and approved by the appropriate approval authority. Topsoil must not be a mixture of contrasting textured subsoils and must contain less than 5 percent by volume of cinders, stones, slag, coarse fragments, gravel, sticks, roots, trash, or other materials larger than 11/2 inches in diameter.
- b. Topsoil must be free of noxious plants or plant parts such as Bermuda grass, quack grass, Johnson grass, nut sedge, poison ivy, thistle, or others as specified.
- c. Topsoil substitutes or amendments, as recommended by a qualified agronomist or soil scientist and approved by the appropriate approval authority, may be used in lieu of natural topsoil.
- 6. Topsoil Application Erosion and sediment control practices must be maintained when applying topsoil.
- b. Uniformly distribute topsoil in a 5 to 8 inch layer and lightly compact to a minimum thickness of 4 inches. Spreading is to be performed in such a manner that sodding or seeding can proceed with a minimum of additional soil preparation and tillage. Any irregularities in the surface esulting from topsoiling or other operations must be corrected in order to prevent the formation of depressions or water pockets.
- c. Topsoil must not be placed if the topsoil or subsoil is in a frozen or muddy condition, when the subsoil is excessively wet or in a condition that may otherwise be detrimental to proper grading

and seedbed preparatio

Soil Amendments (Fertilizer and Lime Specifications)

- 1. Soil tests must be performed to determine the exact ratios and application rates for both lime and fertilizer on sites having disturbed areas of 5 acres or more. Soil analysis may be performed by a recognized private or commercial laboratory. Soil samples taken for engineering purposes may also be used for chemical analyses
- 2. Fertilizers must be uniform in composition, free flowing and suitable for accurate application by appropriate equipment. Manure may be substituted for fertilizer with prior approval from the appropriate approval authority. Fertilizers must all be delivered to the site fully labeled according to the applicable laws and must bear the name, trade name or trademark and warranty of the producer.
- 3. Lime materials must be ground limestone (hydrated or burnt lime may be substituted except when hydroseeding) which contains at least 50 percent total oxides (calcium oxide plus magnesium oxide). Limestone must be ground to such fineness that at least 50 percent will pass through a #100 mesh sieve and 98 to 100 percent will pass through a #20 mesh sieve.
- 4. Lime and fertilizer are to be evenly distributed and incorporated into the top 3 to 5 inches of soil by disking or other suitable means.
- 5. Where the subsoil is either highly acidic or composed of heavy clays, spread ground limestone at the rate of 4 to 8 tons/acre (200-400 pounds per 1,000 square feet) prior to the placement of topsoil.

HOWARD SOIL CONSERVATION DISTRICT

THIS PLAN IS APPROVED FOR SOIL EROSION AND

SEDIMENT CONTROL BY THE HOWARD SOIL

CONSERVATION DISTRICT

APPROVED: HOWARD COUNTY DEPARTMENT OF PLANNING AND ZONING

B-4-3 STANDARDS AND SPECIFICATIONS FOR

SEEDING AND MULCHING

Definition

The application of seed and mulch to establish vegetative cover.

To protect disturbed soils from erosion during and at the end of construction,

Conditions Where Practice Applies

To the surface of all perimeter controls, slopes, and any disturbed area not under active grading.

- a. All seed must meet the requirements of the Maryland State Seed Law. All seed must be subject to re-testing by a recognized seed laboratory. All seed used must have been tested within the 6 months immediately preceding the date of sowing such material on any project. Refer to Table B.4 regarding the quality of seed. Seed tags must be available upon request to the inspector to verify type of seed and seeding rate.
- b. Mulch alone may be applied between the fall and spring seeding dates only if the ground is frozen. The appropriate seeding mixture must be applied when the ground thaws
- c. Inoculants: The inoculant for treating legume seed in the seed mixtures must be a pure culture of nitrogen fixing bacteria prepared specifically for the species. Inoculants must not be used later than the date indicated on the container. Add fresh inoculants as directed on the package. Use four times the recommended rate when hydroseeding. Note: It is very important to keep inoculant as cool as possible until used. Temperatures above 75 to 80 degrees Fahrenheit can weaken bacteria and make the inoculant less effective.
- d. Sod or seed must not be placed on soil which has been treated with soil sterilants or chemicals used for weed control until sufficient time has elapsed (14 days min.) to permit dissipation of phyto-toxic materials.

- a. Dry Seeding: This includes use of conventional drop or broadcast spreaders.
- i. Incorporate seed into the subsoil at the rates prescribed on Temporary Seeding Table B.1, Permanent Seeding Table B.3, or site-specific seeding summarie
- ii. Apply seed in two directions, perpendicular to each other. Apply half the seeding rate in each direction. Roll the seeded area with a weighted roller to provide good seed to soil

B.15

- b. Drill or Cultipacker Seeding: Mechanized seeders that apply and cover seed with soil.
- i. Cultipacking seeders are required to bury the seed in such a fashion as to provide at least /4 inch of soil covering. Seedbed must be firm after planting.
- ii. Apply seed in two directions, perpendicular to each other. Apply half the seeding rate in c. Hydroseeding: Apply seed uniformly with hydroseeder (slurry includes seed and fertilizer).
- i. If fertilizer is being applied at the time of seeding, the application rates should not exceed the following: nitrogen, 100 pounds per acre total of soluble nitrogen; P₂O₅ (phosphorous), 200 pounds per acre; K₂O (potassium), 200 pounds per acre.
- ii. Lime: Use only ground agricultural limestone (up to 3 tons per acre may be applied by hydroseeding). Normally, not more than 2 tons are applied by hydroseeding at any one time. Do not use burnt or hydrated lime when hydroseeding.
- iii. Mix seed and fertilizer on site and seed immediately and without interruption.
- iv. When hydroseeding do not incorporate seed into the soil.

- 1. Mulch Materials (in order of preference)
- a. Straw consisting of thoroughly threshed wheat, rye, oat, or barley and reasonably bright in color. Straw is to be free of noxious weed seeds as specified in the Maryland Seed Law and not musty, moldy, caked, decayed, or excessively dusty. Note: Use only sterile straw mulch in areas where one species of grass is desired.
- b. Wood Cellulose Fiber Mulch (WCFM) consisting of specially prepared wood cellulose processed into a uniform fibrous physical state.
- i. WCFM is to be dyed green or contain a green dye in the package that will provide an
- appropriate color to facilitate visual inspection of the uniformly spread slurry. ii. WCFM, including dye, must contain no germination or growth inhibiting factors
- iii. WCFM materials are to be manufactured and processed in such a manner that the wood cellulose fiber mulch will remain in uniform suspension in water under agitation and will blend with seed, fertilizer and other additives to form a homogeneous slurry. The mulch and percolation properties and must cover and hold grass seed in contact with the soil without inhibiting the growth of the grass seedlings
- iv. WCFM material must not contain elements or compounds at concentration levels that will
- v. WCFM must conform to the following physical requirements: fiber length of approximately 10 millimeters, diameter approximately 1 millimeter, pH range of 4.0 to 8.5, ash content of 1.6 percent maximum and water holding capacity of 90 percent minimum.

- 2. Application a. Apply mulch to all seeded areas immediately after seeding.
- b. When straw mulch is used, spread it over all seeded areas at the rate of 2 tons per acre to a uniform loose depth of 1 to 2 inches. Apply mulch to achieve a uniform distribution and depth so that the soil surface is not exposed. When using a mulch anchoring tool, increase the application rate to 2.5 tons per acre.
- c. Wood cellulose fiber used as mulch must be applied at a net dry weight of 1500 pounds per acre. Mix the wood cellulose fiber with water to attain a mixture with a maximum of 50 pounds of wood cellulose fiber per 100 gallons of water.

- a. Perform mulch anchoring immediately following application of mulch to minimize loss by wind or water. This may be done by one of the following methods (listed by preference), depending upon the size of the area and erosion hazard:
- i. A mulch anchoring tool is a tractor drawn implement designed to punch and anchor mulch into the soil surface a minimum of 2 inches. This practice is most effective on large areas. but is limited to flatter slopes where equipment can operate safely. If used on sloping land
- this practice should follow the contour. ii. Wood cellulose fiber may be used for anchoring straw. Apply the fiber binder at a net dry weight of 750 pounds per acre. Mix the wood cellulose fiber with water at a maximum of
- 50 pounds of wood cellulose fiber per 100 gallons of water. iii. Synthetic binders such as Acrylic DLR (Agro-Tack), DCA-70, Petroset, Terra Tax II, Terra Tack AR or other approved equal may be used. Follow application rates as specified by the manufacturer. Application of liquid binders needs to be heavier at the edges where wind catches mulch, such as in valleys and on crests of banks. Use of asphalt binders is strictly
- iv. Lightweight plastic netting may be stapled over the mulch according to manufacture recommendations. Netting is usually available in rolls 4 to 15 feet wide and 300 to 3,000

B.17

B-4-4 STANDARDS AND SPECIFICATIONS

FOR

TEMPORARY STABILIZATION

To stabilize disturbed soils with vegetation for up to 6 months.

To use fast growing vegetation that provides cover on disturbed soils.

Conditions Where Practice Applies

Exposed soils where ground cover is needed for a period of 6 months or less. For longer duration of time, permanent stabilization practices are required.

- 1. Select one or more of the species or seed mixtures listed in Table B.1 for the appropriate Plant Hardiness Zone (from Figure B.3), and enter them in the Temporary Seeding Summary below along with application rates, seeding dates and seeding depths. If this Summary is not put on the plan and
- completed, then Table B.1 plus fertilizer and lime rates must be put on the plan. 2. For sites having soil tests performed, use and show the recommended rates by the testing agency.
- Soil tests are not required for Temporary Seeding. 3. When stabilization is required outside of a seeding season, apply seed and mulch or straw mulch alone as prescribed in Section B-4-3.A.1.b and maintain until the next seeding season.

Temporary Seeding Summary

		Hardiness Zone (from Figure B.3): 6B Seed Mixture (from Table B.1): 9					
Species	Application Rate (lb/ac)	Seeding Dates	Seeding Depths	Rate (10-20-20)	Lime Rate		
T. FESC.	60	3/1-5/15	0.5"		2 tons/ac		
K. BLUE.	40	3/1-5/15	0.5"	436 lb/ac			
			· · · · · · · · · · · · · · · · · · ·	(10 10/1000 SI)	(90 lb/1000 sf)		
	FESC.	. FESC. 60	FESC. 60 3/I-5/I5	. FESC. 60 3/1-5/15 0.5"	Species Rate (lb/ac) Dates Depths		

Table B.1: Temporary Seeding for Site Stabilization

Plant Species	Seeding Rate 1/		Seeding Depth ^{2/}	Recommended Seeding Dates by Plant Hardiness Zone 3/			
Frant Species	lb/ac	lb/1000 ft²	(inches)	5b and 6a	6b	7a and 7b	
Cool-Season Grasses				•			
Annual Ryegrass (Lolium perenne ssp. multiflorum)	40	1.0	0.5	Mar 15 to May 31; Aug 1 to Sep 30	Mar 1 to May 15; Aug 1 to Oct 15	Feb 15 to Apr 30; Aug 15 to Nov 30	
Barley (Hordeum vulgare)	96	2.2	1.0	Mar 15 to May 31; Aug 1 to Sep 30	Mar 1 to May 15; Aug 1 to Oct 15	Feb 15 to Apr 30; Aug 15 to Nov 30	
Oats (Avena sativa)	72	1.7	1.0	Mar 15 to May 31; Aug 1 to Sep 30	Mar 1 to May 15; Aug 1 to Oct 15	Feb 15 to Apr 30; Aug 15 to Nov 30	
Wheat (Triticum aestivum)	120	2.8	1.0	Mar 15 to May 31; Aug 1 to Sep 30	Mar 1 to May 15; Aug 1 to Oct 15	Feb 15 to Apr 30; Aug 15 to Nov 30	
Cereal Rye (Secale cereale)	112	2.8	1.0	Mar 15 to May 31; Aug 1 to Oct 31	Mar 1 to May 15; Aug 1 to Nov 15	Feb 15 to Apr 30; Aug 15 to Dec 15	
Warm-Season Grasses							
Foxtail Millet (Setaria italica)	30	0.7	0.5	Jun 1 to Jul 31	May 16 to Jul 31	May I to Aug 14	
Pearl Millet (Pennisetum glaucum)	20	0.5	0.5	Jun 1 to Jul 31	May 16 to Jul 31	May I to Aug 14	
NOTES:							

Seeding rates listed above are for temporary seedings, when planted alone. When planted as a nurse crop with permanent seed mixes, use 1/3 of the seeding rate listed above seeding mix. Cereal rve generally should not be used as a nurse crop, unless planting will occur in very late fall beyond the seeding dates for other temporary seeding Cereal rye has allelopathic properties that inhibit the germination and growth of other plants. If it must be used as a nurse crop, seed at 1/3 of the rate listed above.

For sandy soils, plant seeds at twice the depth listed above. The planting dates listed are averages for each Zone and may require adjustment to reflect local conditions, especially near the boundaries of the zone.

Seeding rates for the warm-season grasses are in pounds of Pure Live Seed (PLS). Actual planting rates shall be adjusted to reflect percent seed germination and purity, as

Oats are the recommended nurse crop for warm-season grasses

Hardiness Zone (from Figure B.3): 6B Seed Mixture (from Table B.3): 6				Fertilizer Rate (10-20-20)			Lime Rate	
No.	Species	Application Rate (lb/ac)	Seeding Dates	Seeding Depths	N	P ₂ O ₅	K ₂ 0	- Lime Kate
1	FOX. MILL	30	5/16-7/31	1/4- 1/2 in	45 pounds	inds 90 lb/ac 90	90 lb/ac	2 tons/ac
				1/4- 1/2 in	per acre (1.0 lb/	(2 lb/	(2 lb/	(90 lb/
				1/4- 1/5 in	1000 sf)	1000 sf)	1000 sf)	1000 sf)

B-4-5 STANDARDS AND SPECIFICATIONS

PERMANENT STABILIZATION

Conditions Where Practice Applies

a. Select one or more of the species or mixtures listed in Table B.3 for the appropriate Plant

b. Additional planting specifications for exceptional sites such as shorelines, stream banks, or

c. For sites having disturbed area over 5 acres, use and show the rates recommended by the soil

d. For areas receiving low maintenance, apply urea form fertilizer (46-0-0) at 3 ½ pounds per

a. Areas where turfgrass may be desired include lawns, parks, playgrounds, and commercial sites

b. Select one or more of the species or mixtures listed below based on the site conditions or

purpose. Enter selected mixture(s), application rates, and seeding dates in the Permanent

i. Kentucky Bluegrass: Full Sun Mixture: For use in areas that receive intensive

ii. Kentucky Bluegrass/Perennial Rye: Full Sun Mixture: For use in full sun areas where

management. Irrigation required in the areas of central Maryland and Eastern Shore.

Recommended Certified Kentucky Bluegrass Cultivars Seeding Rate: 1.5 to 2.0 pounds per

1000 square feet. Choose a minimum of three Kentucky bluegrass cultivars with each

rapid establishment is necessary and when turf will receive medium to intensive

management. Certified Perennial Ryegrass Cultivars/Certified Kentucky Bluegrass Seeding

Rate: 2 pounds mixture per 1000 square feet. Choose a minimum of three Kentucky

bluegrass cultivars with each ranging from 10 to 35 percent of the total mixture by weight.

for areas receiving low to medium management in full sun to medium shade.

Recommended mixture includes; Certified Tall Fescue Cultivars 95 to 100 percent.

Certified Kentucky Bluegrass Cultivars 0 to 5 percent. Seeding Rate: 5 to 8 pounds per

lawns. For establishment in high quality, intensively managed turf area. Mixture includes;

Certified Kentucky Bluegrass Cultivars 30 to 40 percent and Certified Fine Fescue and 60

Select turfgrass varieties from those listed in the most current University of Maryland

Publication, Agronomy Memo #77, "Turfgrass Cultivar Recommendations for Maryland"

Choose certified material. Certified material is the best guarantee of cultivar purity. The

certification program of the Maryland Department of Agriculture, Turf and Seed Section,

provides a reliable means of consumer protection and assures a pure genetic line

Western MD: March 15 to June 1, August 1 to October 1 (Hardiness Zones: 5b, 6a)

Central MD: March 1 to May 15, August 15 to October 15 (Hardiness Zone: 6b)

d. Till areas to receive seed by disking or other approved methods to a depth of 2 to 4 inches, level

e. If soil moisture is deficient, supply new seedings with adequate water for plant growth (1/2 to 1

and rake the areas to prepare a proper seedbed. Remove stones and debris over 11/2 inches in

diameter. The resulting seedbed must be in such condition that future mowing of grasses will

inch every 3 to 4 days depending on soil texture) until they are firmly established. This is

specially true when seedings are made late in the planting season, in abnormally dry or hot

(Hardiness Zones: 7a, 7b)

Southern MD, Eastern Shore: March 1 to May 15, August 15 to October 15

iii. Tall Fescue/Kentucky Bluegrass: Full Sun Mixture: For use in drought prone areas and/or

iv. Kentucky Bluegrass/Fine Fescue: Shade Mixture: For use in areas with shade in Bluegrass

1000 square feet (150 pounds per acre) at the time of seeding in addition to the soil amendments

USDA-NRCS Technical Field Office Guide, Section 342 - Critical Area Planting

Hardiness Zone (from Figure B.3) and based on the site condition or purpose found on Table

B.2. Enter selected mixture(s), application rates, and seeding dates in the Permanent Seeding

dunes or for special purposes such as wildlife or aesthetic treatment may be found in

To use long-lived perennial grasses and legumes to establish permanent ground cover on disturbed soils.

Summary. The Summary is to be placed on the plan.

shown in the Permanent Seeding Summary.

which will receive a medium to high level of maintenance

Seeding Summary. The summary is to be placed on the plan

ranging from 10 to 35 percent of the total mixture by weight.

1000 square feet. One or more cultivars may be blended.

c. Ideal Times of Seeding for Turf Grass Mixtures

pose no difficulty.

to 70 percent. Seeding Rate: 1½ to 3 pounds per 1000 square feet.

B.21

To stabilize disturbed soils with permanent vegetation.

Seed Mixtures

General Use

Exposed soils where ground cover is needed for 6 months or more.

Sod: To provide quick cover on disturbed areas (2:1 grade or flatter).

- 1. General Specifications a. Class of turfgrass sod must be Maryland State Certified. Sod labels must be made available to
- b. Sod must be machine cut at a uniform soil thickness of ¼ inch, plus or minus ¼ inch, at the time of cutting. Measurement for thickness must exclude top growth and thatch. Broken pads and tom or uneven ends will not be acceptable.
- Standard size sections of sod must be strong enough to support their own weight and retain their size and shape when suspended vertically with a firm grasp on the upper 10 percent of the
- d. Sod must not be harvested or transplanted when moisture content (excessively dry or wet) may e. Sod must be harvested, delivered, and installed within a period of 36 hours. Sod not transplanted within this period must be approved by an agronomist or soil scientist prior to its

2. Sod Installation

- a. During periods of excessively high temperature or in areas having dry subsoil, lightly irrigate the subsoil immediately prior to laying the sod.
- b. Lay the first row of sod in a straight line with subsequent rows placed parallel to it and tightly wedged against each other. Stagger lateral joints to promote more uniform growth and strength. Ensure that sod is not stretched or overlapped and that all joints are butted tight in order to prevent voids which would cause air drying of the roots.
- c. Wherever possible, lay sod with the long edges parallel to the contour and with staggering joints. Roll and tamp, peg or otherwise secure the sod to prevent slippage on slopes. Ensure solid contact exists between sod roots and the underlying soil surface.
- d. Water the sod immediately following rolling and tamping until the underside of the new sod pad and soil surface below the sod are thoroughly wet. Complete the operations of laying, tamping and irrigating for any piece of sod within eight hours.

OWNER:

CELLO PARTNERSHIP

C/O CELLO PARTNERSHIP

PHONE:410-707-1708

YERIZON WIRELESS

FLOOR 2 SOUTH

LAUREL, MD 20723

C/O Mark Josefson

7600 MONTPELIER ROAD

PHONE: 630-495-8400

180 WASHINGTON VALLEY ROAD

BÉDMINISTER, NEW JERSEY 0792!

DEVELOPER/APPLICANT

- a. In the absence of adequate rainfall, water daily during the first week or as often and sufficiently as necessary to maintain moist soil to a depth of 4 inches. Water sod during the heat of the day
- c. Do not mow until the sod is firmly rooted. No more than 1/2 of the grass leaf must be removed by the initial cutting or subsequent cuttings. Maintain a grass height of at least 3 inches unless

b. After the first week, sod watering is required as necessary to maintain adequate moisture

B-4-8 STANDARDS AND SPECIFICATIONS

STOCKPILE AREA

FOR

Definition

A mound or pile of soil protected by appropriately designed erosion and sediment control measures

To provide a designated location for the temporary storage of soil that controls the potential for erosion, sedimentation, and changes to drainage patterns

Conditions Where Practice Applies

Stockpile areas are utilized when it is necessary to salvage and store soil for later use.

1. The stockpile location and all related sediment control practices must be clearly indicated on the erosion and sediment control plan.

- 2. The footprint of the stockpile must be sized to accommodate the anticipated volume of material and based on a side slope ratio no steeper than 2:1. Benching must be provided in accordance with Section B-3 Land Grading.
- 3. Runoff from the stockpile area must drain to a suitable sediment control practice.
- 4. Access the stockpile area from the upgrade side.
- 5. Clear water runoff into the stockpile area must be minimized by use of a diversion device such as an earth dike, temporary swale or diversion fence. Provisions must be made for discharging
- concentrated flow in a non-erosive manner 6. Where runoff concentrates along the toe of the stockpile fill, an appropriate erosion/sediment
- control practice must be used to intercept the discharge 7. Stockpiles must be stabilized in accordance with the 3/7 day stabilization requirement as well as
- Standard B-4-1 Incremental Stabilization and Standard B-4-4 Temporary Stabilization 8. If the stockpile is located on an impervious surface, a liner should be provided below the stockpile to facilitate cleanup. Stockpiles containing contaminated material must be covered with impermeable

Maintenance

The stockpile area must continuously meet the requirements for Adequate Vegetative Establishment in accordance with Section B-4 Vegetative Stabilization. Side slopes must be maintained at no steeper than a 2:1 ratio. The stockpile area must be kept free of erosion. If the vertical height of a stockpile exceeds 20 feet for 2:1 slopes, 30 feet for 3:1 slopes, or 40 feet for 4:1 slopes, benching must be provided in accordance with Section B-3

B.43

Design Certification: "I hereby certify that this plan has been designed in accordance with current Maryland erosion and sediment control laws, regulations, and standards, that it represents a

practical and workable plan based on my personal knowledge of the site, and that it was

prepared in accordance with the requirements of the Howard Soil Conservation District.'

THEHAS NEUGEBAUCR

MD Registration No. 29703 (P.E.)R.L.S., or R.L.A. (circle one)

Professional Certification:

"I hereby certify these documents were prepared or approved by me, and that I am a duly licensed professional engineer under the laws of the State Of Maryland,

License No. 79703, Expiration Date: 6-16-19"

(Title block, certification, seal, and signature shall appear close to each other)

County, the Howard Soil Conservation District and/or MDE."

Owners/Developer Certification:

"I/We hereby certify that any clearing, grading, construction, or development will be done pursuant to this approved erosion and sediment control plan, including inspecting and maintaining controls, and that the responsible personnel involved in the construction project will have a Certificate of Training at a Maryland Department of the Environment (MDE) approved training program for the control on erosion and sediment prior to beginning the project. I certify right-of-entry for periodic on-site evaluation by Howard

SDP-12

MORRIS & RITCHIE ASSOCIATES, INC ENGINEERS, PLANNERS, SURVEYORS AND LANDSCAPE ARCHITECTS 14280 PARK CENTER DRIVE LAUREL, MD 20707 (410) 792-9792 / (301) 776-1690

FAX: (410) 792-7395

Copyright 2016 Morris & Ritchie Associates, Inc.

MRAGTA.COM

VERIZON WIRELESS-ANNAPOLIS JUNCTION OFFICE



THE LAWS OF THE STATE OF

MARYLAND, LICENSE NO. 2920

EXPIRATION DATE: 06/16/2019.

THE JUNCTION INDUSTRIAL PARK, PARCEL A-1 SITE DEVELOPMENT PLAN

LIBER 3677 ~ FOLIO 368 ~ PARCEL A-1, P/O TM PARCEL 177

ZONED: TOD ~ TAX MAP: 48 ~ GRID: 19

SEDIMENT CONTROL DETAILS

6TH ELECTION DISTRICT ~ HOWARD COUNTY, MARYLAND DATE REVISIONS MD PROFESSIONAL CERTIFICATION: HEREBY CERTIFY THAT THESE DOCUMENTS WERE PREPARED OR APPROVED BY ME, AND THAT I AM A DULY LICENSED PROFESSIONAL ENGINEER UNDER

8/9/17 DRAWN BY: MZR DESIGN BY: ATS REVIEW BY: TCN

DATE:

SCALE:

JOB NO.: 10427.1880

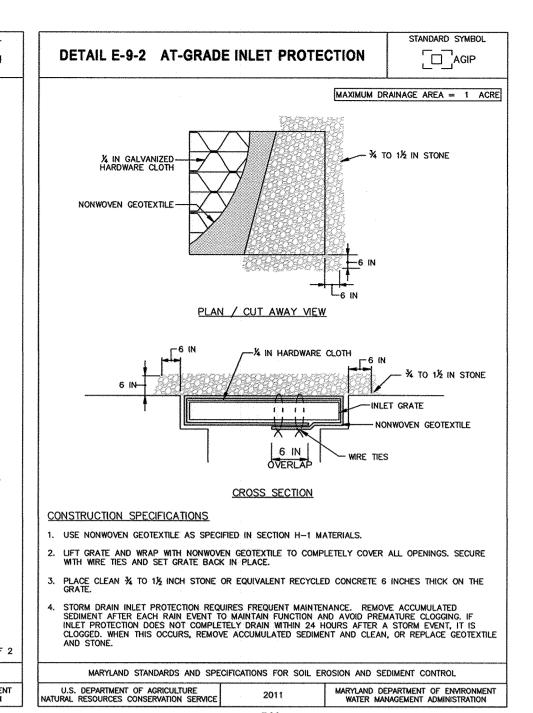
AS SHOWN

SHEET: 12 OF 17

FACE OF THE DAM WITH A 1 FOOT THICK LAYER OF WASHED AGGREGATE (1/4 TO 1/2 INCH).

MARYLAND STANDARDS AND SPECIFICATIONS FOR SOIL EROSION AND SEDIMENT CONTROL

DETAIL E-1 SILT FENCE ⊢---SF-----I CENTER TO CENTER _36 IN MIN. FENCE POST LENGTH DRIVEN MIN. 16 IN INTO GROUND "16 IN MIN. HEIGHT OF WOVEN SLIT FILM GEOTEXTILE **ELEVATION** EMBED GEOTEXTILE -MIN. OF 8 IN VERTICALLY INTO THE GROUND, BACKFILL CROSS SECTION 2. PLACE NONWOVEN GEOTEXTILE, AS SPECIFIED IN SECTION H-1 MATERIALS, UNDER THE BOTTOM AND SIDES OF THE DAM PRIOR TO PLACEMENT OF STONE. CONSTRUCT THE CHECK DAM WITH WASHED 4 TO 7 INCH STONE OR EQUIVALENT RECYCLED CONCRETE (WITHOUT REBAR) WITH SIDE SLOPES OF 2:1 OR FLATTER AND A MINIMUM TOP WIDTH OF 12 INCHES. PLACE THE STONE SO THAT IT COMPLETELY COVERS THE WIDTH OF THE CHANNEL AND CHANNEL BANKS. FORM THE WEIR SO THAT TOP OF THE OUTLET CREST IS APPROXIMATELY 6 INCHES LOWER THAN THE OUTER EDGES. LINE THE UPSTREAM TWIST POSTS TOGETHER SET THE HEIGHT FOR THE WEIR CREST EQUAL TO ONE—HALF THE DEPTH OF THE CHANNEL OR DITCH. TO AVOID SCOUR THE MAXIMUM HEIGHT OF THE WEIR CREST MUST NOT EXCEED 2.0 FEET. REMOVE ACCUMULATED SEDIMENT WHEN IT REACHES ONE—HALF OF THE HEIGHT OF THE WEIR CREST. MAINTAIN LINE, GRADE, AND CROSS SECTION. STAPLE-JOINING TWO ADJACENT SILT FENCE SECTIONS (TOP VIEW) MARYLAND STANDARDS AND SPECIFICATIONS FOR SOIL EROSION AND SEDIMENT CONTROL



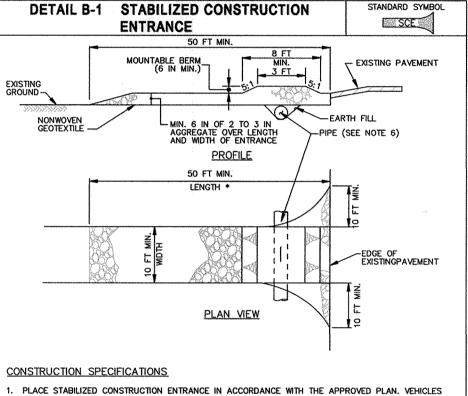
DETAIL E-2 SILT FENCE ON PAVEMENT ----SFOP------1 ISOMETRIC VIEW SILT FENCE JOINING ADJACENT SECTIONS
OF GEOTEXTILE WOVEN SLIT FILM GEOTEXTILE ---MASTIC SEAL CONSTRUCTION SPECIFICATIONS SECTION A-A . USE NOMINAL 2 INCH X 4 INCH LUMBER. 2. USE WOVEN SLIT FILM GEOTEXTILE, AS SPECIFIED IN SECTION H-1 MATERIALS. 5. PROVIDE MANUFACTURER CERTIFICATION TO THE AUTHORIZED REPRESENTATIVE OF THE INSPECTION/ENFORCEMENT AUTHORITY SHOWING THAT THE GEOTEXTILE USED MEETS THE REQUIREMENTS IN SECTION H-1 MATERIALS. . SPACE UPRIGHT SUPPORTS NO MORE THAN 10 FEET APART. 5. PROVIDE A TWO FOOT OPENING BETWEEN EVERY SET OF SUPPORTS AND PLACE STONE IN THE OPENING OVER GEOTEXTILE. KEEP SILT FENCE TAUT AND SECURELY STAPLE TO THE UPSLOPE SIDE OF UPRIGHT SUPPORTS. EXTEND GEOTEXTILE UNDER 2x4.

DETAIL E-9-3 CURB INLET PROTECTION [L]CIP MAXIMUM DRAINAGE AREA = 1/4 ACRE — 2 FT MIN. LENGTH OF 2 IN x 4 IN 2 IN x 4 IN WEIR-1/2 STONE -2 IN x 4 IN SPACE - GALVANIZED 2 IN x 4 IN SPACER -2 IN x 4 IN WEIR SECTION A-A LEDGE OF GUTTER PAN ISOMETRIC CONSTRUCTION SPECIFICATIONS USE NOMINAL 2 INCH x 4 INCH LUMBER

- 2. USE NONWOVEN GEOTEXTILE AS SPECIFIED IN SECTION H-1 MATERIALS.
- NAIL THE 2x4 WEIR TO 9 INCH LONG VERTICAL SPACERS (MAXIMUM 6 FEET APART).
- ATTACH A CONTINUOUS PIECE OF % INCH GALVANIZED HARDWARE CLOTH, WITH A MINIMUM WIDTH OF 30 INCHES AND A MINIMUM LENGTH OF 4 FEET LONGER THAN THE THROAT OPENING, TO THE 2×4 WEIR, EXTENDING IT 2 FEET BEYOND THROAT ON EACH SIDE.
- PLACE A CONTINUOUS PIECE OF NONWOVEN GEOTEXTILE OF THE SAME DIMENSIONS AS THE HARDWARD CLOTH OVER THE HARDWARE CLOTH AND SECURELY ATTACH TO THE 2×4 WEIR.
- PLACE THE ASSEMBLY AGAINST THE INLET THROAT AND NAIL TO 2x4 ANCHORS (MINIMUM 2 FEET LENGTH). EXTEND THE ANCHORS ACROSS THE INLET TOP AND HOLD IN PLACE BY SANDBAGS OR OTHER APPROVED ANCHORING METHOD.
- INSTALL END SPACERS A MINIMUM OF 1 FOOT BEYOND THE ENDS OF THE THROAT OPENING.
- FORM THE HARDWARE CLOTH AND THE GEOTEXTILE TO THE CONCRETE GUTTER AND FACE OF CURB TO SPAN THE INLET OPENING. COVER THE HARDWARE CLOTH AND GEOTEXTILE WITH CLEAN ¾ TO 1½ INCH STONE OR EQUIVALENT RECYCLED CONCRETE. . WHERE TWO SECTIONS OF GEOTEXTILE ADJOIN: OVERLAP, FOLD, AND STAPLE TO POST IN ACCORDANCE WITH THIS DETAIL. ATTACH LATHE. AT NON-SUMP LOCATIONS, INSTALL A TEMPORARY SANDBAG OR ASPHALT BERM TO PREVENT INLET
- PROVIDE A MASTIC SEAL BETWEEN PAVEMENT, GEOTEXTILE, AND 2x4 TO PREVENT SEDIMENT-LADEN WATER FROM ESCAPING BENEATH SILT FENCE INSTALLATION.
- 10. STORM DRAIN INLET PROTECTION REQUIRES FREQUENT MAINTENANCE. REMOVE ACCUMULATED SEDIMENT AFTER EACH RAIN EVENT TO MAINTAIN FUNCTION AND AVOID PREMATURE CLOGGING. IF INLET PROTECTION DOES NOT COMPLETELY DRAIN WITHIN 24 HOURS AFTER A STORM EVENT, IT IS CLOGGED. WHEN THIS OCCURS, REMOVE ACCUMULATED SEDIMENT AND CLEAN, OR REPLACE CENTERING STONE SECURE BOARDS TO PAVEMENT WITH 40D 5 INCH MINIMUM LENGTH NAILS.

IO. REMOVE ACCUMULATED SEDIMENT AND DEBRIS WHEN BULGES DEVELOP IN SILT FENCE OR WHEN SEDIMENT REACHES 25% OF FENCE HEIGHT. REPLACE GEOTEXTILE IF TORN, MAINTAIN WATER TIGHT SEAL ALONG BOTTOM. REPLACE STONE IF DISPLACED. MARYLAND STANDARDS AND SPECIFICATIONS FOR SOIL EROSION AND SEDIMENT CONTROL

MARYLAND STANDARDS AND SPECIFICATIONS FOR SOIL EROSION AND SEDIMENT CONTROL E.27



- PLACE STABILIZED CONSTRUCTION ENTRANCE IN ACCORDANCE WITH THE APPROVED PLAN. VEHICLES MUST TRAVEL OVER THE ENTIRE LENGTH OF THE SCE. USE MINIMUM LENGTH OF 50 FEET (*30 FEET FOR SINGLE RESIDENCE LOT). USE MINIMUM WIDTH OF 10 FEET. FLARE SCE 10 FEET MINIMUM AT THE EXISTING ROAD TO PROVIDE A TURNING RADIUS.
- PIPE ALL SURFACE WATER FLOWING TO OR DIVERTED TOWARD THE SCE UNDER THE ENTRANCE, MAINTAINING POSITIVE DRAINAGE. PROTECT PIPE INSTALLED THROUGH THE SCE WITH A MOUNTABLE BERM WITH 5:1 SLOPES AND A MINIMUM OF 12 INCHES OF STONE OVER THE PIPE. PROVIDE PIPE AS SPECIFIED ON APPROVED PLAN. WHEN THE SCE IS LOCATED AT A HIGH SPOT AND HAS NO DRAINAGE TO CONVEY, A PIPE IS NOT NECESSARY. A MOUNTABLE BERM IS REQUIRED WHEN SCE IS NOT LOCATED AT A HIGH SPOT.
- . PREPARE SUBGRADE AND PLACE NONWOVEN GEOTEXTILE, AS SPECIFIED IN SECTION H-1 MATERIALS. . PLACE CRUSHED AGGREGATE (2 TO 3 INCHES IN SIZE) OR EQUIVALENT RECYCLED CONCRETE (WITHOUT REBAR) AT LEAST 6 INCHES DEEP OVER THE LENGTH AND WIDTH OF THE SCE.
- MAINTAIN ENTRANCE IN A CONDITION THAT MINIMIZES TRACKING OF SEDIMENT. ADD STONE OR MAKE OTHER REPAIRS AS CONDITIONS DEMAND TO MAINTAIN CLEAN SURFACE, MOUNTABLE BERM, AND SPECIFIED DIMENSIONS. IMMEDIATELY REMOVE STONE AND/OR SEDIMENT SPILLED, DROPPED, OR TRACKED ONTO ADJACENT ROADWAY BY VACUUMING, SCRAPING, AND/OR SWEEPING. WASHING ROADWAY TO REMOVE MUD TRACKED ONTO PAVEMENT IS NOT ACCEPTABLE UNLESS WASH WATER IS DIRECTED TO AN APPROVED SEDIMENT CONTROL PRACTICE.

MARYLAND STANDARDS AND SPECIFICATIONS FOR SOIL EROSION AND SEDIMENT CONTROL U.S. DEPARTMENT OF AGRICULTURE TURAL RESOURCES CONSERVATION SERVICE MARYLAND DEPARTMENT OF ENVIRONMENT WATER MANAGEMENT ADMINISTRATION

B.2

ELEVATION WOVEN SLIT FILM GEOTEXTILE-FLOW _ CROSS SECTION CONSTRUCTION SPECIFICATIONS INSTALL 2% INCH DIAMETER GALVANIZED STEEL POSTS OF 0.095 INCH WALL THICKNESS AND SIX FOOT LENGTH SPACED NO FURTHER THAN 10 FEET APART. DRIVE THE POSTS A MINIMUM OF 36 INCHES INTO THE GROUND. FASTEN 9 GAUGE OR HEAVIER GALVANIZED CHAIN LINK FENCE (2% INCH MAXIMUM OPENING) 42 INCHES IN HEIGHT SECURELY TO THE FENCE POSTS WITH WIRE TIES OR HUG RINGS.

DETAIL E-3 SUPER SILT FENCE

STANDARD SYMBOL

----SSF----I

- FASTEN WOVEN SLIT FILM GEOTEXTILE AS SPECIFIED IN SECTION H-1 MATERIALS, SECURELY TO THE UPSLOPE SIDE OF CHAIN LINK FENCE WITH TIES SPACED EVERY 24 INCHES AT THE TOP AND MID SECTION. EMBED GEOTEXTILE AND CHAIN LINK FENCE A MINIMUM OF 8 INCHES INTO THE GROUND.
- WHERE ENDS OF THE GEOTEXTILE COME TOGETHER, THE ENDS SHALL BE OVERLAPPED BY 6 INCHES, FOLDED, AND STAPLED TO PREVENT SEDIMENT BY PASS.
- EXTEND BOTH ENDS OF THE SUPER SILT FENCE A MINIMUM OF FIVE HORIZONTAL FEET UPSLOPE AT 45 DEGREES TO THE MAIN FENCE ALIGNMENT TO PREVENT RUNOFF FROM GOING AROUND THE ENDS OF THE SUPER SILT FENCE.
- PROVIDE MANUFACTURER CERTIFICATION TO THE INSPECTION/ENFORCEMENT AUTHORITY SHOWING THAT GEOTEXTILE USED MEETS THE REQUIREMENTS IN SECTION H-1 MATERIALS.
- REMOVE ACCUMULATED SEDIMENT AND DEBRIS WHEN BULGES DEVELOP IN FENCE OR WHEN SEDIMENT REACHES 25% OF FENCE HEIGHT. REPLACE GEOTEXTILE IF TORN. IF UNDERMINING OCCURS, REINSTALL CHAIN LINK FENCING AND GEOTEXTILE.

MARYLAND STANDARDS AND SPECIFICATIONS FOR SOIL EROSION AND SEDIMENT CONTROL

U.S. DEPARTMENT OF AGRICULTURE FURAL RESOURCES CONSERVATION SERVICE MARYLAND DEPARTMENT OF ENVIRONMENT
WATER MANAGEMENT ADMINISTRATION

HOWARD SOIL CONSERVATION DISTRICT (HSCD) STANDARD SEDIMENT CONTROL NOTES

- 1. A pre-construction meeting must occur with the Howard County Department of Public Works, Construction Inspection Division (CID), 410-313-1855 after the future LOD and protected areas are marked clearly in the field. A minimum of 48 hour notice to CID must be given at the following stages:
 - a. Prior to the start of earth disturbance,
 - b. Upon completion of the installation of perimeter erosion and sediment controls, but before proceeding with any other earth disturbance or grading,
 - c. Prior to the start of another phase of construction or opening of another grading unit, d. Prior to the removal or modification of sediment control practices.

Other building or grading inspection approvals may not be authorized until this initial approval by the inspection agency is made. Other related state and federal permits shall be referenced, to ensure coordination and to avoid conflicts with this plan.

- All vegetative and structural practices are to be installed according to the provisions of this plan and are to be in conformance with the 2011 MARYLAND STANDARDS AND SPECIFICATIONS FOR SOIL EROSION AND SEDIMENT CONTROL, and revisions thereto.
- Following initial soil disturbance or re-disturbance, permanent or temporary stabilization is required within three (3) calendar days as to the surface of all perimeter controls, dikes, swales, ditches, perimeter slopes, and all slopes steeper than 3 horizontal to 1 vertical (3:1); and seven (7) calendar days as to all other disturbed areas on the project site except for those areas under active grading.
- 4. All disturbed areas must be stabilized within the time period specified above in accordance with the 2011 MARYLAND STANDARDS AND SPECIFICATIONS FOR SOIL EROSION AND SEDIMENT CONTROL for topsoil (Sec. B-4-2), permanent seeding (Sec. B-4-5), temporary seeding (Sec. B-4-4) and mulching (Sec. B-4-3). Temporary stabilization with mulch alone can only be applied between the fall and spring seeding dates if the ground is frozen. Incremental stabilization (Sec. B-4-1) specifications shall be enforced in areas with >15' of cut and/or fill. Stockpiles (Sec. B-4-8) in excess of 20 ft. must be benched with stable outlet. All concentrated flow, steep slope, and highly erodible areas shall receive soil stabilization matting (Sec. B-4-6).
- All sediment control structures are to remain in place, and are to be maintained in operative condition until permission for their removal has been obtained from the CID.

Site Analysis:

Total Area of Site Area Disturbed Area to be roofed or paved: Area to be vegetatively stabilized:

0.82 AC. Acres 0.56 AC. Acres 0.05 AC. Acres 250 CU. YDSCu. Yds. 50 CU. YDSCu. Yds. 75 CU. YDS.

Total Fill: Offsite waste/borrow area location:


Total Cut:

- 7. Any sediment control practice which is disturbed by grading activity for placement of utilities must be repaired on the same day of disturbance.
- 8. Additional sediment control must be provided, if deemed necessary by the CID. The site and all controls shall be inspected by the contractor weekly; and the next day after each rain event. A written report by the contractor, made available upon request, is part of every inspection and should include:
 - Inspection date
 - Inspection type (routine, pre-storm event, during rain event)
 - Name and title of inspector
 - Weather information (current conditions as well as time and amount of last recorded
 - Brief description of project's status (e.g., percent complete) and/or current activities Evidence of sediment discharges
 - Identification of plan deficiencies
 - Identification of sediment controls that require maintenance
 - Identification of missing or improperly installed sediment controls • Compliance status regarding the sequence of construction and stabilization requirements
 - Photographs Monitoring/sampling
 - Maintenance and/or corrective action performed
 - Other inspection items as required by the General Permit for Stormwater Associated with Construction Activities (NPDES, MDE).
- Trenches for the construction of utilities is limited to three pipe lengths or that which can and shall be
- back-filled and stabilized by the end of each workday, whichever is shorter.
- Any major changes or revisions to the plan or sequence of construction must be reviewed and approved list of HSCD-approved field changes.
- 11. Disturbance shall not occur outside the L.O.D. A project is to be sequenced so that grading activities
- begin on one grading unit (maximum acreage of 20 ac. per grading unit) at a time. Work may proceed to a subsequent grading unit when at least 50 percent of the disturbed area in the preceding grading unit has been stabilized and approved by the CID. Unless otherwise specified and approved by the HSCD, no more than 30 acres cumulatively may be disturbed at a given time.
- 12. Wash water from any equipment, vehicles, wheels, pavement, and other sources must be treated in a sediment basin or other approved washout structure.
- 13. Topsoil shall be stockpiled and preserved on-site for redistribution onto final grade.
- 14. All Silt Fence and Super Silt Fence shall be placed on-the-contour, and be imbricated at 25' minimum intervals, with lower ends curled uphill by 2' in elevation.
- Stream channels must not be disturbed during the following restricted time periods (inclusive):
 - Use I and IP March 1 June 15 Use III and IIIP October 1 - April 30 Use IV March 1 - May 31

the site is active.

16. A copy of this plan, the 2011 MARYLAND STANDARDS AND SPECIFICATIONS FOR SOIL EROSION AND SEDIMENT CONTROL, and associated permits shall be on-site and available when

SDP-12A



MORRIS & RITCHIE ASSOCIATES, INC. ENGINEERS, PLANNERS, SURVEYORS AND LANDSCAPE ARCHITECTS 14280 PARK CENTER DRIVE

LAUREL, MD 20707 (410) 792-9792 / (301) 776-1690 FAX: (410) 792-7395

Copyright 2016 Morris & Ritchie Associates, Inc. MRAGTA.COM

VERIZON WIRELESS-ANNAPOLIS JUNCTION OFFICE



HEREBY CERTIFY THAT THESE

PROFESSIONAL ENGINEER UNDER

THE LAWS OF THE STATE OF MARYLAND, LICENSE NO. 29203,

DOCUMENTS WERE PREPARED

OR APPROVED BY ME. AND THAT I AM A DULY LICENSED

MD PROFESSIONAL CERTIFICATION:

EXPIRATION DATE:

06/16/2019.

THE JUNCTION INDUSTRIAL PARK, PARCEL A-1 SITE DEVELOPMENT PLAN

SEDIMENT CONTROL DETAILS

LIBER 3677 ~ FOLIO 368 ~ PARCEL A-1, P/O TM PARCEL 177 ZONED: TOD ~ TAX MAP: 48 ~ GRID: 19 6TH ELECTION DISTRICT ~ HOWARD COUNTY, MARYLAND

	OTH ELECTION DISTRICT " HOWARD COUNTY,	MANTLAND	
DATE	REVISIONS	JOB NO.:	10427.1880
		SCALE:	AS SHOWN
		DATE:	8/9/17
		DRAWN BY:	MZR
		DESIGN BY:	ATS
		REVIEW BY:	TCN
		SHEET: 12A	OF 17
	The second secon		

THIS PLAN IS APPROVED FOR SOIL EROSION AND SEDIMENT CONTROL BY THE HOWARD SOIL CONSERVATION DISTRICT APPROVED: HOWARD COUNTY DEPARTMENT OF PLANNING AND ZONING 8.30.17 DATE CHIEF, DEVELOPMENT ENGINEERING DIVISION 4. DIRECTOR, DEPARTMENT OF PLANNING AND ZONING


HOWARD SOIL CONSERVATION DISTRICT

CELLO PARTNERSHIP C/OCELLO PARTNERSHIP 180 WASHINGTON VALLEY ROAD BEDMINISTER, NJ 07921 PHONE: 410-707-1708 DEVELOPER/APPLICANT;

OWNER:

VERIZON WIRELESS 7600 MONTPEHER RD FLOOR 2 SOUTH LAUREL MA 20723 C/O MARK JOSEFSON PHONE: 630-495-8400 EMALL: mark.josefson@vzw.com

5D0 05F-08-045



DIRECTOR, DEPARTMENT OF PLANNING AND ZONING

GENERAL NOTES:

- 1. PROPOSED BUILDING ADDITIONS, EQUIPMENT SHELTER AND CELL TOWER RELOCATION GENERATE NO LANDSCAPE REQUIREMENTS.
- 2. PROPOSED PARKING GENERATES LANDSCAPE REQUIREMENTS. SEE SCHEDULES A & B THIS SHEET FOR LANDSCAPE CALCULATIONS.
- 3. THERE IS AN APPROVED LANDSCAPE PLAN (SDP-95-31) THAT ADDRESSES LANDSCAPE REQUIREMENTS FOR EXISTING SITE CONDITIONS.
- 4. SITE IMPROVEMENTS REQUIRE THE REMOVAL OF TEN (10) SHADE TREES (4 QUERCUS PALUSTRIS, 3 ACER RUBRUM, AND 3 - FRAXINUS PENNSYLVANICA), SEVEN (7) EVERGREENS (5 - PINUS STROBUS AND 2 - PICEA OMORIKA) AND THE REMOVAL OF TWO (2) INVASIVE SHRUBS. THE TEN (10) SHADE TREES AND SEVEN (7) EVERGREENS ARE TO BE REPLACED WITH NEW PLANT MATERIAL AS SHOWN ON THE PLANTING PLAN AND IN THE PLANT SCHEDULE ON THIS SHEET.
- 5. NO SUBSTITUTIONS OF PLANT MATERIAL SHALL BE PERMITTED WITHOUT WRITTEN AUTHORIZATION OF THE LANDSCAPE ARCHITECT AND/OR HOWARD COUNTY PLANNING AND ZONING. THIS SHALL APPLY TO SUBSTITUTIONS OF SPECIES, SIZE, QUANTITY, AND LOCATION.
- 6. TREES SHALL BE LOCATED A MINIMUM OF 5' FROM SEWER/WATER CONNECTIONS. CONTRACTOR SHALL BE LIABLE FOR DAMAGE TO ANY AND ALL PUBLIC AND PRIVATE UTILITIES, WATER AND SEWER LINES.
- 7. CONTRACTOR SHALL SLIGHTLY ADJUST PLANT LOCATIONS IN THE FIELD AS NECESSARY TO BE CLEAR OF DRAINAGE SWALES AND UTILITIES. FINISHED PLANTING BEDS SHALL BE GRADED SO AS NOT TO IMPEDE DRAINAGE AWAY FROM BUILDINGS.
- 8. SEEDED AREAS THAT WASH OUT MUST BE FILLED AND GRADED AS NECESSARY AND THE RESEEDED. SOME TYPE OF ANCHORING METHOD SHOULD THEN BE USED TO HOLD SEED AND MULCH IN PLACE; THIS IS ESPECIALLY IMPORTANT AROUND WATER COURSED, IN SWALES AND AREAS OF CONCENTRATED FLOWS, AND ON SLOPES.
- 9. THIS PLAN HAS BEEN PREPARED IN ACCORDANCE WITH THE PROVISIONS OF SECTION 16.124 OF THE HOWARD COUNTY CODE AND THE LANDSCAPE MANUAL.
- 10. FINANCIAL SURETY FOR THE REQUIRED LANDSCAPING IN THE AMOUNT OF \$7,950 (19 SHADE TREES @ \$300.00 EA., 7 EVERGREENS @ \$150.00 EA., AND 40 SHRUBS @ \$30.00) HAS BEEN POSTED AS A PART OF THE DEVELOPER'S AGREEMENT.
- 11. THERE ARE NO SPECIMEN TREES ONSITE.

PLANT SCHEDULE

Shade Trees

Key	Quantity	Botantical Name / Common Name	Size	Root	Remarks
Ar	18	Acer rubrum 'October Glory' 'October Glory' Red maple	2 1/2" - 3" cal. min.	B&B	specimen
Qp	4	Quercus palustris Pin oak	2 1/2" - 3" cal. min.	B&B	specimen

Evergreens

Ро	2	Picea omorika Siberian spruce	6' - 8'	B&B	12' O.C.
Ps	13)	Pinus strobus Eastern white pine	6' - 8'	B & B	12' O.C.

Tm	40	Taxus x media 'Densiformis' 'Densiformis' Yew	24" - 30"	B&B	3' O.C.		
ORNAM	ORNAMENTAL TREE (IN FILTERRA BOX)						
, Li	1	Lagerstræmið indica Crapemyrtle	8'-10' TALL	B&B	AS SHOWN		

SCHEDULE A PERIMETER LANDSCAPE EDGE

SCHEDULE B PARKING LOT INTERNAL LANDSCAPING

GENERAL NOTES CONT:

G17000263.

LEGEND:

- EX. 2' CONTOUR

EX. PROPERTY LINE

— – – EX. ADJ. PROPERTY LINE

——————— EX. 10' CONTOUR

---- EX. SETBACK LINE

---- EX. BUILDING

---- EX. PAVEMENT

---- EX. CONCERETE

—— он—— он—— EX. OVERHEAD LINE

——ε——ε—— EX. ELECTRIC LINE

------ EX. UNDERGROUND LINE

- EX. SANIRTARY SEWER

EX. STORM DRAIN

EX. WATER

EX. BOLLARD

PROP. GRAVEL PATH

PROP. SANITARY SEWER

PROP. STORMDRAIN

12. THIS PLAN HAS BEEN PREPARED IN ACCORDANCE WITH THE

PROJISIONS OF SECTION 16.124 OF THE HOWARD COUNTY CODE

AND LANDSCAPE MANUAL. FINANCIAL SURETY FOR REVISION # Z

PROPOSED ADDITIONAL LANDSCAPING IN THE A MOUNT OF \$2,100 (3 NEW SHADE TREES @ \$300 EACH AND 8 NEW EVERGREENS @ \$150.00 EA.) HAS BEEN POSTED AS PART OF GRADING PERMIT

2

PROP. BUILDING

— PROP. CONCRETE

- PROP. 2' CONTOUR

- PROP. 10' CONTOUR

PROP. CONCRETE HATCH

EX. SOILS

--- EX. RIGHT OF WAY

					_
CATEGORY	PARKING ADJACENT TO	ADJACENT TO PERIMETER	MAINTENANCE YARD TO		
	ROADWAY	PROPERTIES	RIGHT-OF-WAY	NUMBER OF LANDSCAPE ISLANDS REQUIRED (I ISLAND/20 SPACES)	
CAPE TYPE- NON-RESIDENTIAL	E	A	С	NUMBER OF LANDSCAPE ISLANDS PROVIDED	
R FEET OF ROADWAY AGE/ PERIMETER	154'	170'	290	NUMBER OF TREES REQUIRED	
T FOR EXISTING VEGETATION (YES, TEAR FEET) RIBE BELOW IF NEEDED)	NO	NO NO	Мо	NUMBER OF TREES PROVIDED SHADE TREES OTHER TREES (2:1 SUBSTITUTION)	
T FOR WALL, FENCE OR BERM IO, LINEAR FEET) RIBE BELOW IF NEEDED)	NO NO	NO NO	НО		
R <i>O</i> F PLANTS REQUIRED TREES REEN TREES S	4 SHADE TREE 39 SHRUBS	3 SHADE TREE	8 SHADE TREE 15 EVERGREEN	<u> </u>	
R OF PLANTS PROVIDED	4 SHADE TREE	3 SHADE TREE	H SHADE TREE 8 ORNAMENTAL	-	

(2:1 FOR SHADE)
13 EVER (REEN*

20 SHRNBS (10.1 SHADE

OP EVERGREEN)

*2 PROP. EYERGREENS REPLACE EVERGREENS REMOVED FOR INSTALLATION OF BGE SWITCHGEAR

40 SHRUBS


Scale 1" = 40

STANDARD LANDSCAPE PLAN NOTE

"AT THE TIME OF PLANT INSTALLATION, ALL SHRUBS AND TREES LISTED AND APPROVED ON THE LANDSCAPE PLAN, SHALL COMPLY WITH THE PROPER HEIGHT REQUIREMENT IN ACCORDANCE WITH THE HOWARD COUNTY LANDSCAPE MANUAL. IN ADDITION, NO SUBSTITUTIONS OR RELOCATIONS OF THE REQUIRED PLANTINGS MAY BE MADE WITHOUT PRIOR REVIEW AND APPROVAL FROM THE DEPARTMENT OF PLANNING AND ZONING. ANY DEVIATION FROM THE APPROVED LANDSCAPE PLAN MAY RESULT IN DENIAL OR DELAY IN THE RELEASE OF LANDSCAPE SURETY UNTIL SUCH TIME AS ALL REQUIRED MATERIALS ARE PLANTED AND/OR REVISIONS ARE MADE TO THE APPLICABLE PLANS."

"THE OWNER, TENANTS AND/OR THEIR AGENTS SHALL BE RESPONSIBLE FOR MAINTENANCE OF THE REQUIRED LANDSCAPING INCLUDING BOTH PLANT MATERIALS AND BERMS, FENCES AND WALLS. ALL PLANT MATERIALS SHALL BE MAINTAINED IN GOOD GROWING CONDITION, AND WHEN NECESSARY, REPLACED WITH NEW MATERIALS TO ENSURE CONTINUED COMPLIANCE WITH APPLICABLE REGULATIONS. ALL OTHER REQUIRED LANDSCAPING SHALL BE PERMANENTLY MAINTAINED IN GOOD CONDITION, AND WHEN NECESSARY, REPAIRED OR REPLACED."

FOR REVISION #2 ONLY




MD PROFESSIONAL CERTIFICATION: HEREBY CERTIFY THAT THESE DOCUMENT**S WER**E PREPARED OR PPROVED BY ME, AND THAT I AM A DULY LICENSED PROFESSIONAL INGINEER UNDER THE LAWS OF THE STATE OF MARYLAND, LICENSENO: 3111 EXPRATE 41-21-2017

DEVELOPER (2) VERIZON WIRELESS 7600 MONTPELIER ROAD FLOOR 2 SOUTH LAUREL, MD 20723 C/O Mark Josefson PHONE: 630-405-8400



MORRIS & RITCHIE ASSOCIATES, INC. ENGINEERS, PLANNERS, SURVEYORS AND LANDSCAPE ARCHITECTS

14280 PARK CENTER DRIVE, SUITE A LAUREL, MARYLAND 20707 (410) 792-9792 or (301) 776-1690 FAX (410) 792-7395



VERIZON WIRELESS - ANNAPOLIS JUNCTION OFFICE ADDITION THE JUNCTION INDUSTRIAL PARK, PARCEL A-1 SITE DEVELOPMENT PLAN

LANDSCAPE PLAN

LIBER 3677 ~ FOLIO 368 ~ PARCEL A-1, P/O TM PARCEL 177 ZONED: TOD ~ TAX MAP: 48 ~ GRID: 19 6TH ELECTION DISTRICT ~ HOWARD COUNTY, MARYLAND

MD PROFESSIONAL CERTIFICATION:	DATE	REVISIONS	JOB NO.:	10427.406
I HEREBY CERTIFY THAT THESE	3/1/17	2 REMOVE EX. PARKING TO INSTALL MECHANICAL YARD	SCALE:	1" = 40'
DOCUMENTS WERE PREPARED OR APPROVED BY ME, AND THAT I AM			DATE:	7/25/08
A DULY LICENSED PROFESSIONAL REGISTERED LANDSCAPE ARCHITECT			DRAWN BY:	CMG
UNDER THE LAWS OF THE STATE OF MARYLAND, LICENSE NO. 3457,			DESIGN BY:	CMG/KSK
EXPIRATION DATE: 03/18/10.			REVIEW BY:	KSK
			SHEET:	13 OF 1 7

PLANTING SPECIFICATIONS

PART 1 GENERAL:

1.01 DESCRIPTION:

A. Work consists of all labor, materials, equipment and services necessary for and incidental to the execution and completion of THE FINAL LANDSCAPE PLAN as indicated on the Drawings and specified herein.

B. Include:

- 1. Layout.
- 2. Furnishing of tree protection and planting materials. 3. Preparation, planting operations, mulching and
- stakina.

4. Maintenance.

1.02 REFERENCES AND QUALITY ASSURANCE

- A. Landscape Contractors Association MD-DC-VA (LCA), Landscape Specification Guidelines, latest edition except where superseded by specific requirements herein.
- B. American Association of Nurserymen (A.A.N.): American Standard for Nursery Stock, A.N.S.I. Z60.1, latest edition.
- C. Nomenclature: In accordance with Hortus Third, latest edition, by the staff of the L. H. Bailey Hortorium, Cornell
- D. Federal Specification: Q-P-166e as applicable to Peat
- E. National Arborist Association, Standard for Pruning of Shade Trees, Guying of Shade Trees, Fertilizing Shade and Ornamental Trees and Pesticides Application Operations, latest edition.
- F. Maryland Department of Transportation, State Highway Administration (MSHA) Standard Specifications for Construction and Materials, October 1993, as amended to date. Delete references to "Measurement and Payment"

1.03 STANDARD OF COMPARISON:

- A. When requested by the Owner's Representative, the Contractor shall obtain approval of a "standard" of comparison, prior to the delivery of plant material to the
 - 1. Contact the Owner's Representative to schedule an inspection for approval of the "standards" for plant material to be installed at the project site.
 - 2. "Standards" shall be assembled at the project site for review and approval, or at the Contractor's principal business location, as determined by the Owner's Representative. Approved "standards" may be planted at the project site.

1.04 SUBMITTALS:

- A. Source: Notify the Owner's Representative, in writing, of the source of all material at least ten (10) working days prior to delivery at the project site.
- B. Samples and Certifications:
 - 1. If requested, a mulch sample shall be provided at the site for approval by the Owner's Representative (1 C.F. minimum).
 - 2. Submit certification of peat moss compliance with referenced specifications.

1.05 DELIVERY, STORAGE AND HANDLING:

- A. Store plants that cannot be planted within 8 hours in a sheltered place. Water and maintain as required until
- B. Transport and handle plants so that foliage and roots are protected from breakage, sun and wind. Tops or roots of plants allowed to dry out or which have been damaged or disturbed root systems may be rejected.
- C. B & B (balled and burlapped) plants: Firm, natural balls of soil, with size and depth of ball in accordance with A.A.N. Standards.

1.06 QUANTITIES AND SUBSTITUTIONS:

- A. Quantities of plant material are based upon the plant lists shown on the Drawings.
- B. Substitutions
 - 1. Bidders shall notify the Owner's Representative if specified plants are not available from sources within 100 miles of the project site, giving the names of all sources contacted.
 - 2. If an acceptable source cannot be located for the specified plants, the Owner's Representative will select a substitute and notify the Bidders of the approved substitution for the Bid to be based upon, or provide a source for the originally specified plant.
 - 3. Substituted plants shall be of the same size and condition as the original plant specified.

1.07 PROJECT CONDITIONS:

- A. Plantina Season: 1. Primary planting season: September 15 to May 15. 2. Other periods with written approval from the Owner's
- Representative. B. Existing Conditions: Notify Miss Utility (1-800-257-7777), and the Owner's Representative prior to planting

operations. Verify the location of underground utilities.

APPROVED: HOWARD COUNTY DEPARTMENT OF PLANNING AND ZONING 8/13/04 DATE CHIEF, DEVELOPMENT ENGINEERING DIVISION CHIEF, DIVISION OF LAND DEVELOPMENT S/SS/08 B/26/35 DATE DIRECTOR, DEPARTMENT OF PLANNING AND ZONING

1.08 DEFINITIONS:

- A. Diameter at Breast Height (DBH): The diameter of a tree measured at a point on the trunk 4.5 feet above the ground.
- B. Initial Acceptance: Occurs when all plant material is in place in accordance with the specifications and approved by the Owner's Representative.
- C. Maintenance Period: From initial acceptance of the plantings, and continuing thereafter for a period of 12 months.
- D. Owner's Representative: The Landscape Architect or other Qualified Professional designated by the Owner or Developer of the Project.
- E. Retention: The deliberate holding and protecting of existing trees. shrubs or herbaceous plants on the site.
- F. Specimen Tree: A tree which exists on the project site prior to construction or planting having a 30 inch or greater DBH, or tree having 75 percent or more of the diameter of the current state or county champion tree of that same species.
- G. Start of Planting: Installation of plant material into excavated pits
- H. Final Acceptance: Occurs after Contractor has completed all outstanding items, as determined by the Owner's Representative, at the end of the maintenance period.

1.09 SURVIVAL REQUIREMENT AND REPLACEMENTS:

- A. The minimum survival rate shall be 100 percent of the total number of trees and shrubs planted at the end of the 12-month maintenance period.
- B. Replacement materials shall be the same size as the original plant material taking into account any growth that has occurred since original installation.
- C. Methods of installation shall be identical to the original.

1.10 PENALTY FOR VIOLATION:

- A. Immediately following the completion of construction and installation of the plantings, the owner or owner's representative will be notified for an inspection of the entire project site.
- B. If, upon Final Acceptance Inspection, trees and other vegetation designated as retention plant material are found to be damaged or dead due to mechanical intrusion or related construction activities associated with the landscape contractors installation and maintenance of the said plan, then replacement equivalent will be required.

PART 2 PRODUCTS:

2.01 PLANTS:

- A. Plant materials shall meet or exceed the requirements of A.A.N. standards, or as amended herein.
- B. Plants shall be typical of the species and variety, and have a normal habit of growth with well established root systems.
- C. Sound, healthy, vigorous, free from plant diseases, insect pests or their eggs and without suckers or evidence of suckerina.
- D. Trees and shrubs shall be freshly dug and nursery grown. They shall have been grown under climatic conditions similar to those in the locality of the project or properly acclimated to conditions of the project locality.
- E. Plants cut back from larger sizes or pruned prior to delivery will not be accepted, of the project or properly acclimated to conditions of the project locality. All container grown plants shall be well rooted & established in the container in which they are
- . Measurements: The caliper of deciduous trees (except seedlings and whips) shall be measured 6-inches above ground level for trees up to and including 4 inch caliper and 12 inches above ground level for material larger than 4 inch caliper. Seedlings and whips shall be measured at the root collar.

2.02 DECIDUOUS SHADE TREES:

- A. Single straight leader, well branched, and symmetrical, without suckers or evidence of suckering, according to their normal habit.
- B. Trees planted within five (5) feet of pedestrian ways, parking lots or roads shall be free from branches up to eight (8) feet in height from finish grade.

2.03 EVERGREENS:

Sheared evergreen plant material shall not be acceptable.

2.04 SHRUBS:

At least 75% of the individual branches or canes of a shrub shall be to the height specified.

2.05 HERBICIDES:

A. Contact herbicide shall be "Round-up" or approved equal. B. Pre-emergence herbicide shall be "Snapshot" or approved equal.

2.06 TOPSOIL FOR AMENDING EXISTING SOIL:

- A. General Requirements (only where required by details on the Drawinas)
 - 1. Natural, friable sand loam topsoil which is free of subsoil. clay lumps, stones, stumps, roots or similar objects larger
 - 2. Free of brush, objectionable weeds and litter or other
- substance which is harmful to plant growth B. In accordance with M.S.H.A. Item 920.01.02 for Furnished Topsoil if borrow topsoil is required from an off-site location.

2.07 FERTILIZER FOR POST PLANTING:

Specification Q-P-166e.

- A. 5-10-5 (Plant food by minimum percentages.) Total Nitrogen Available Phosphoric Acid
- Soluble Potash B. Fertilizer shall be slow release over a minimum 3 year period Fertilizer shall be delivered to the site with formulas attached.

2.08 PEAT MOSS: Baled sphagnum peat moss, Type I—A, conforming to Federal

2.09 MULCH:

- A. Mulch shall be the following as indicated on the Drawings. 1. Shredded hardwood.
- 2. Pine Straw. B. Mulch shall have been prepared within the last four (4) months.

2.10 WATER:

Potable: if not available at the site from a public water supply, the Contractor shall provide water at no additional cost to the Owner.

2.11 ANTI-TRANSPIRANT:

Shall be the following or approved equal: "Wilt-Pruf"

Wilt-Pruf Products Inc. P. O. Box 469

Essex, CT 06426 (203) 767-7033 or approved equal.

2.12 ACCESSORIES:

- A. Tree guying: 1. Stakes: 2 inch x 2 inch rough sawn oak stakes, notched to hold wire, length as required to secure the tree.
 - 2. Wire: Galvanized steel wire, doubled
- 3. Sleeves: Nylon reinforced green vinyl hose.
- B. Tree shelters, netting and stakes: Extruded twin-walled polypropylene with ultra-violet stabilizer and anti-abrasion rim as manufactured by:
- Tubex P.O. Box 7097 Saint Paul, MN 55107 (612) 228-0535

or approved equal.

1. Stake shall be oak, pointed, 1 inch x 1 inch x 3 feet nominal 2. Protective netting: Flexible plastic mesh capable of covering the top opening of the tube to prevent entry by birds.

PART 3 EXECUTION:

3.01 INITIAL INSPECTIONS:

- A. Pre-construction meeting:
 - 1. Prior to the beginning of any clearing, grading or disturbance of the site, a meeting at the project site shall be held with the Contractor and Owner's Representative.
 - 2. The following items, and others as deemed necessary, will be reviewed as applicable to the Project:
 - a) Staked limits of required retention areas and protection fencing, proposed limits of clearing and grubbing, the proposed location of sediment control devices, and the sequence of operations.
 - b) Staking and flagging shall be completed by the Contractor prior to the pre-construction meeting
 - 3. Designated adjustments to the proposed limits and locations of items reviewed in the field during the pre-construction meeting shall be incorporated prior to beginning

B. Pre-planting meeting:

- . Prior to the beginning of planting operations, a meeting shall be held at the project site with the Contractor and Owner's Representative to review the following, as applicable to the project:
- a) Staked limits, of proposed planting areas, completed prior to the meeting.
- b) Areas to receive selective application of herbicides prior to planting, if applicable. c) Proposed location of temporary and permanent
- d) Proposed schedule, sequence of planting operations

and other requirements. 3.02 PREPARATION:

- A. Tree protection fencing, signage and other pre-construction activities noted on the Drawings for retention areas shall be installed prior to any on-site clearing or grading operations.
- B. Additional temporary, and permanent fencing, shall be installed in conjunction with or prior to planting operations as shown on the C. Plant Locations: As shown on the Drawings, to dimensions if
- shown, or as detailed if not specifically labeled. Locations subject to review by the Owner's Representative prior to planting. D. Utilities: The Contractor shall locate existing and proposed utilities
- prior to excavation of planting holes. 1. If a conflict is identified between the location of utilities and proposed planting locations, the Owner's Representative shall establish an alternate location for plants as required to
- avoid the conflict. 2. Bidders shall notify the Owner's Representative of potential conflicts identified prior to submission of a Bid.
- E. No plant material shall be installed until the Owner's Representative has approved the finish grade of areas to receive

3.03 EXCAVATION:

- A. Unclassified: Excavate and remove surplus materials encountered, without additional cost to the Owner. Retain only sufficient soil to form soil wells as shown on the Drawings. Disposal of surplus material may be on-site if approved by the Owner's
- B. Underground obstruction, rock or other obstructions too massive to remove: Notify Owner's Representative for further direction. Alternate locations will be selected. Make such relocations without additional compensation.

3.04 PLANTING PROCEDURES:

- A. Do not plant when ground is frozen or excessively wet. B. Set plants straight and plumb and at such a level, that after settlement the first lateral root is flush with the adjacent ground
- C. When B&B or container plants are set, planting soil shall be carefully tamped around the base of the balls to prevent voids. All burlap, rope, wires, etc., shall be removed from the tops of balls. Plastic/nylon cords or cloth shall not be left in place on balled materials.
- D. Backfill plants and tamp to two-thirds depth of pit and thoroughly water before bringing backfill up to proper grade. Thoroughly water the plant again after the soil well has been completely formed in-place.
- E. Wells Around Trees and Shrubs: After planting is complete, form a soil well around designated plants, extending to the outer limit of the plant pit in accordance with the planting details shown on the
- F. Designated Planting Beds: All vegetative growth shall be removed to a sufficient depth to insure a weed-free bed. Till the existing soil to a depth of 8-inches throughout the designated bed areas. The edge of all planting beds shall be cut vertically and the soil recessed within 1 foot of the bed edge so that the mulch is flush with adjacent grade when the installation has been completed.

3.05 MULCHING:

- A. Plants and beds shall receive a 2 to 4 inch cover of mulch. Mulch shall be installed within 8 hours after planting has been
- B. Mulch, surrounding planting mass areas, shall provide a uniform and contiguous surface, and appearance between and around all plant material, buildings and paved areas.

3.06 STAKING, WRAPPING AND GUYING:

- A. Stake trees, which require staking as shown on the Drawings, during the same day as planting.
 - 1. Guying shall be in accordance with the Details. 2. Stakes shall be securely driven in ground and plants guyed to provide and maintain adequate support.

3.07 PRUNING AND ANTI-TRANSPIRANT APPLICATION:

- A. Pruning: Any broken or damaged branches shall be removed. Damage, removal or pruning of tree leaders shall be cause for
- B. Anti-transpirant: Deciduous plants, installed from May 1st to September 15th shall receive application in accordance with the manufacturer's recommendations.

3.08 POST-PLANTING FERTILIZATION:

- A. Notify Owner's Representative prior to fertilizing operations B. Approximately 1 year after planting, but prior to the maintenance agreement's expiration, the Contractor shall fertilize all plant material. Plant foliage shall be completely dry at the time of application. Fertilizer adhering to plant foliage after application
- shall be removed. Water thoroughly after application. C. Rate of application shall be in accordance with the fertilizer manufacturer's recommendations or the following:

1. Shrubs: 4 pounds of 5-10-5 per 100 square feet.

uniformly in planting well.

3.09 CLEAN-UP: A. Excess and waste materials shall be removed from the site before or upon completion of planting operations, or daily if required by

2. Trees: 2 pounds of 5-10-5 per inch of caliper distributed

the Owner's Representative. B. Repair turf areas and other existing conditions damaged during planting operations, including regrading, seeding and mulching to the satisfaction of the Owner's Representative.

3.10 WARRANTY: A. Contractor shall warranty all plant material for a period of one (1) full year after the date of substantial completion against defects.

- 3.11 MAINTENANCE: A. Contractor shall inspect and provide necessary services throughout
 - the 12-month maintenance period.

unsatisfactory growth, disease or death.

- 1. Watering as required for local conditions.
- 2. Inspection for pests and disease shall be performed a minimum of two (2) times within the initial year, after spring leaf-out and at mid-summer, or more frequently if necessary to control problems
- 3. Weeding and removal of invasive plants shall be performed a minimum of four (4) times per year, during the first two weeks of the months of May, June, July and August. 4. Plant material shall be re-mulched, just prior to the
- maintenance agreement's expiration, with a minimum 1-inch depth of new mulch. 5. Fencing, signs, stakes and guys shall be tightened, repaired or replaced as necessary throughout the maintenance period
- requirements. Ensure trees to remain plumb and upright. B. Remove and replace dead or damaged plant material to comply with the Minimal Survival requirement in accordance with Item 1.09

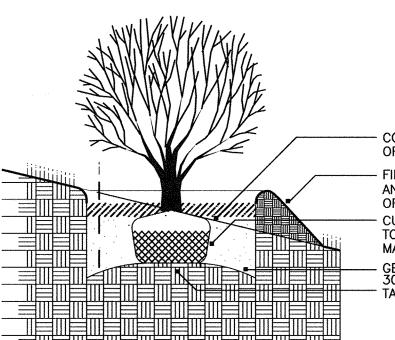
in accordance with original details and installation

C. Notify Owner's Representative prior to initiating maintenance

3.12 ACCEPTANCE:

Contractor must contact the Owner at least ten working days in advance to schedule acceptance inspection(s).

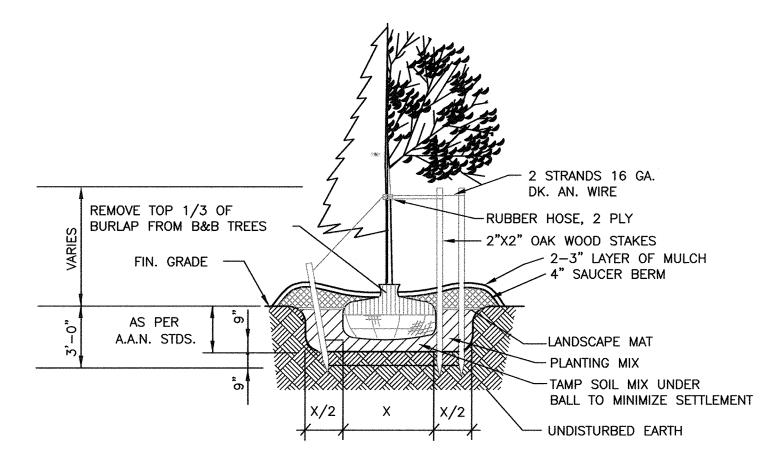
> **DEVELOPER** VERIZON WIRELESS 7600 MONTPELIER ROAD FLOOR 2 SOUTH LAUREL, MD 20723 C/O Mark Josefson PHONE: 630-495-8400



CORNER OF ROOT SYSTEM TO BE AT LINE OF ORIGINAL GRADE FIRMLY COMPACTED SAUCER (USE TOPSOIL) ANGLE OF REPOSE VARIES WITH STEEPNESS OF SLOPE AND SOIL TYPE. CUT THE ROPES AT TOP OF BALL. REMOVE TOP 1/3 OF BURLAP. NON-BIODEGRADABLE MATERIAL SHALL BE TOTALLY REMOVED. GENTLY COMPACTED TOPSOIL MIXTURE, 300mm (12") ALL AROUND BALL, MIN. TAMPED ADMIXTURE BACKFILL

SHRUB PLANTING DETAIL (BALL & BURLAP OR CONTAINER)


NOT TO SCALE



SHADE, FLOWERING OR EVERGREEN TREE PLANTING DETAIL

NOT TO SCALE

14280 PARK CENTER DRIVE, SUITE A



MD PROFESSIONAL CERTIFICATION:

HEREBY CERTIFY THAT THESE

DOCUMENTS WERE PREPARED OR

APPROVED BY ME, AND THAT I AN A DULY LICENSED PROFESSIONAL

REGISTERED LANDSCAPE ARCHITECT

UNDER THE LAWS OF THE STATE

OF MARYLAND, LICENSE NO. 3457

EXPIRATION DATE: 03/18/10.

MORRIS & RITCHIE ASSOCIATES, INC. ENGINEERS, PLANNERS, SURVEYORS AND LANDSCAPE ARCHITECTS

LAUREL. MARYLAND 20707 (410) 792-9792 or (301) 776-1690 FAX (410) 792-7395

/ERIZON WIRELESS - ANNAPOLIS JUNCTION OFFICE ADDITION

THE JUNCTION INDUSTRIAL PARK, PARCEL A-1

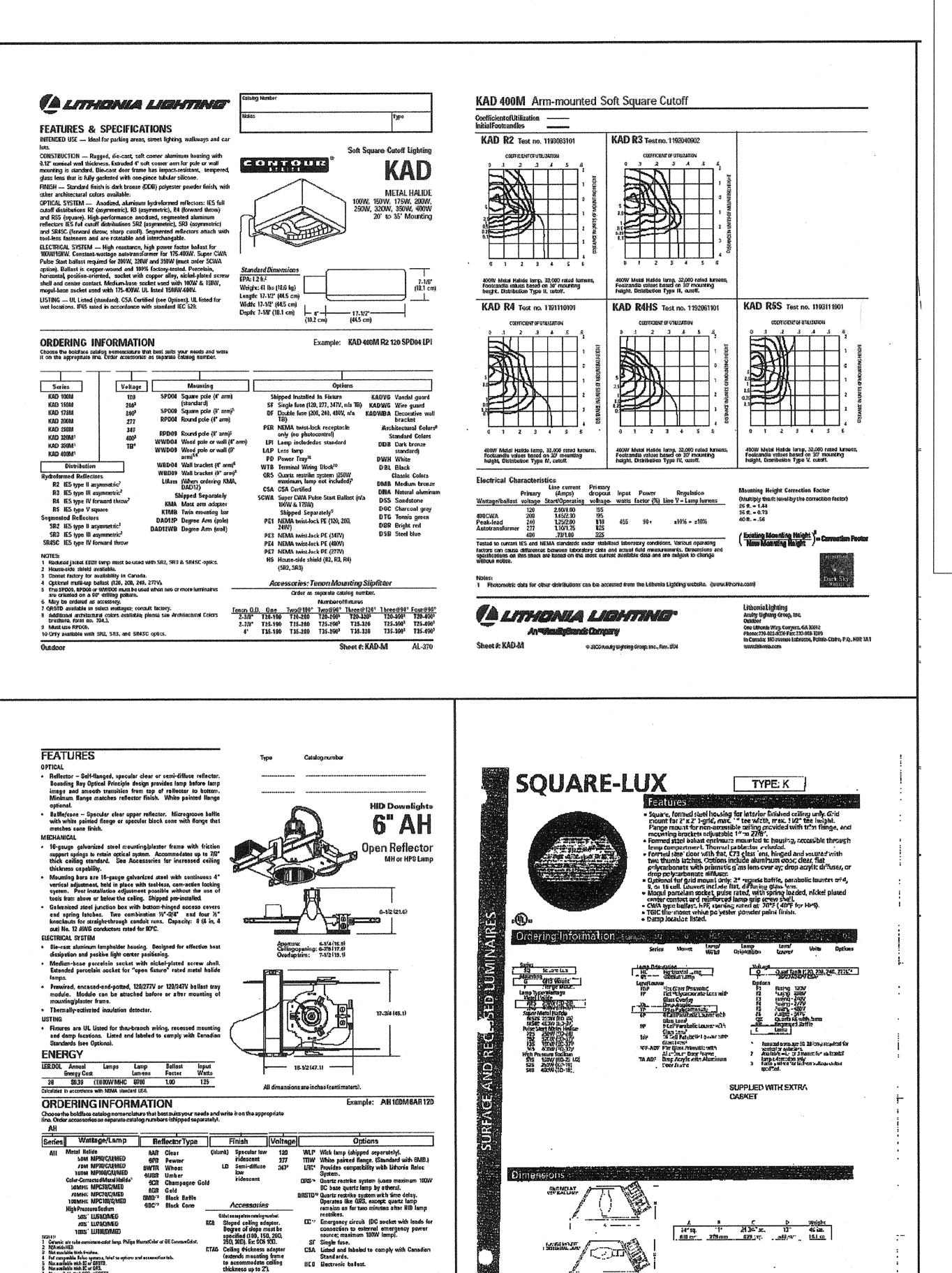
SITE DEVELOPMENT PLAN LANDSCAPE DETAILS

LIBER 3677 ~ FOLIO 368 ~ PARCEL A-1, P/O TM PARCEL 177 ZONED: TOD ~ TAX MAP: 48 ~ GRID: 19

DATE	REVISIONS	JOB NO.:	10427.406
		SCALE:	N/A
		DATE:	7/25/08
		DRAWN BY:	CG
		DESIGN BY:	CG
		REVIEW BY:	DRB
		SHEET:	14 OF 17

6TH ELECTION DISTRICT ~ HOWARD COUNTY, MARYLAND

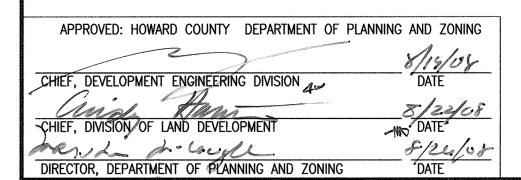
SDP-08-045



PARKING LOT LIGHT DETAIL

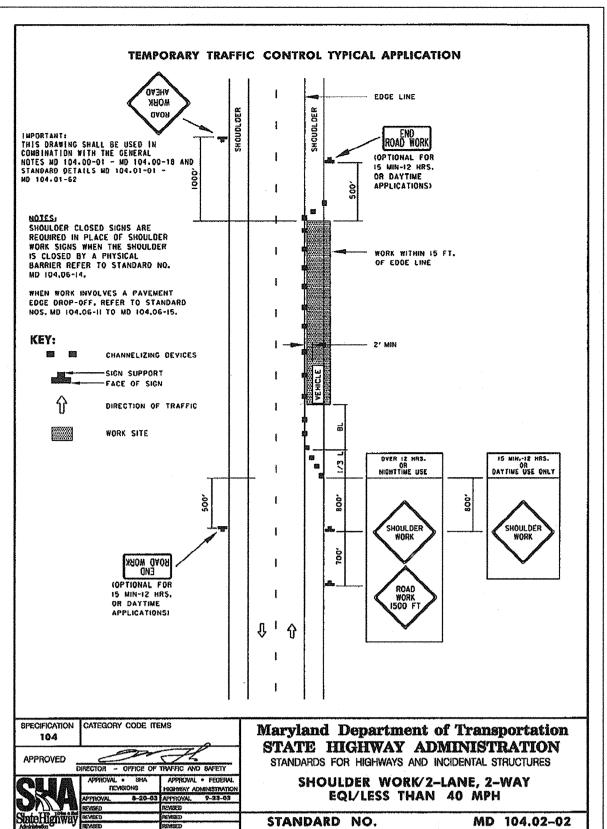
IICO Bectronic balast.

AH 6 OPEN DHID-110



For computable labor system for a missile with EZ or GIS Not a missile with EZ or GIS

gotham' (2)



CORRIDOR ROAD MAINTENANCE OF TRAFFIC PLAN

1" PVC ANTI-SIPHON

10.25"

MOUNTING FLANGE -

5.50"

FRONT

<u>PLAN</u>

REMOVEABLE WATERTIGHT

ACCESS PORT, 6" OPENING

18.00"

7.75"

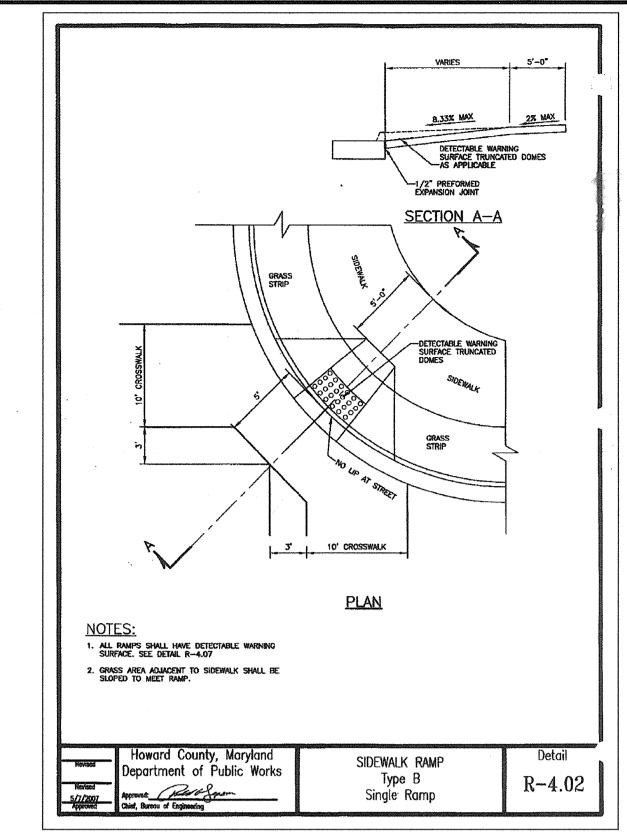
SIDE

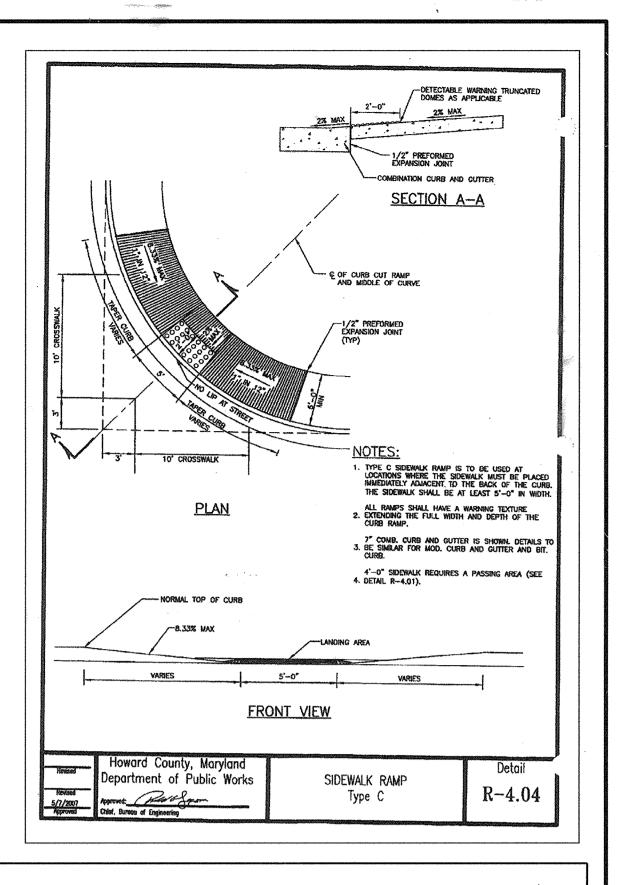
US PATENT #6126817 ADDITIONAL PATENTS PEROS

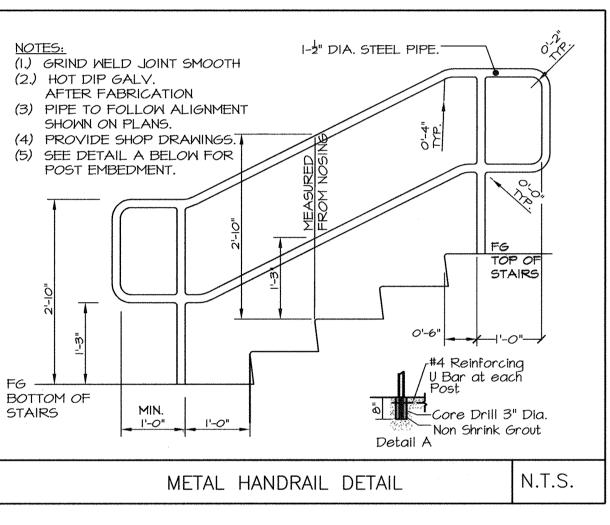
BMP, INC. 53 MT. ARCHER ROAD, LYME, CT. 06371

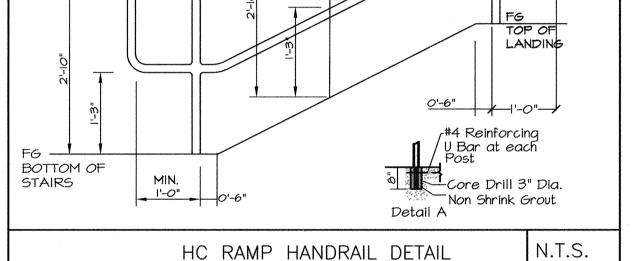
(800) 504-8008 FAX: (860)434-3195

12F SNOUT OIL 09/01/99 NONE









** COLOR OF RAIL TO BE SELECTED BY OWNER

(I.) GRIND WELD JOINT SMOOTH

(3) PIPE TO FOLLOW ALIGNMENT

(4) PROVIDE SHOP DRAWINGS.

(5) SEE DETAIL A BELOW FOR

AFTER FABRICATION

SHOWN ON PLANS.

POST EMBEDMENT.

(2.) HOT DIP GALV.

1-2" DIA. STEEL PIPE."

** COLOR OF RAIL TO BE SELECTED BY OWNER

TYPICAL INSTALLATION CONFIGURATION DETAIL ШШП ANTI-SIPHON DEVI OIL AND DEERIS FRONT VIEW SNOUT OIL-WATER-DEBRIS SEPARATOR "NOTE- SUMP DEPTH OF 35" MIN. FOR < OR= 12" DIAM.
OUTLET. FOR OUTLETS > OR= 15", DEPTH = 2.5-3X DIAM. INSTALLATION DETAIL 1. ALL HOODS AND TRAPS FOR CATCH BASIN! AS MANUFACTURED BY: BEST MANAGEMENT PRODUCTS, INC. S3 MT. ARCHER RD. LYME, CT 0637! (680) 43-40271, (680) 434-9195 FAX TOLL PREE: (680) 504-8008 OR (688) 364-7885 WES 8172: 1484-1 FOAM GASKET W/ PSA BACKING-(TRIM TO LENGTH) WEB SITE: www.bestmp.com OR PRE-APPROVED EQUAL ANCHOR WIBOLT MOUNTING . ALL HOODS SHALL BE CONSTRUCTED OF A GLASS REINFORCED RESIN COMPOSITE WITH ISO GEL COAT EXTERIOR FINISH WITH A MINIMUM 0.125 LAMINATE THICKNESS. . THE SIZE AND POSITION OF THE HOOD SHALL BE DETERMINED BY OUTLET PIPE SIZE AS DETAILA . THE SURFACE OF THE STRUCTURE WHERE THE HOOD IS MOUNTED SHALL BE FINISHED SMOOTH AND FREE OF LOOSE MATERIAL. DRILLED ANCHOR SHELD STAINLES . THE HOOD SHALL BE SECURELY ATTACHED TO STRUCTURE WALL WITH 3/8' STAINLESS STEEL BOLTS AND OIL-RESISTANT GASKET AS SUPPLIED BY MANUFACTURER. (SEE INSTALLATION DETAIL) EXPANSION CONE (NARROW END OUT) 9. INSTALLATION INSTRUCTIONS SHALL BE FURNIS INSTALLATION KIT. INSTALLATION KIT SHALL INCLUDE: A. INSTALLATION INSTRUCTIONS B. PVC ANTI-SIPHON VENT PIPE AND ADAPTER C. OIL RESISTANT CRUSHED CELL FOAM GASKE D. 36° STAINLESS STEEL BOLTS HOOD SPECIFICATION FOR CATCH BASINS AND WATER QUALITY STRUCTURES OIL- DEBRIS HOOD SPECIFICATION AND INSTALLATION (TYPICAL) 09/08/00 NONE

OIL AND DEBRIS HOOD

& DEBRIS STOP 12F **STORM DRAIN STRUCTURE M-11** DRAWING NUMBER SP-SN

DEVELOPER

VERIZON WIRELESS

LAUREL, MD 20723

C/O Mark Josefson

FLOOR 2 SOUTH


7600 MONTPELIER ROAD

PHONE: 630-495-8400

MORRIS & RITCHIE ASSOCIATES, INC.

ENGINEERS, PLANNERS, SURVEYORS AND LANDSCAPE ARCHITECTS

14280 PARK CENTER DRIVE, SUITE A LAUREL, MARYLAND 20707 (410) 792-9792 or (301) 776-1690 FAX (410) 792-7395



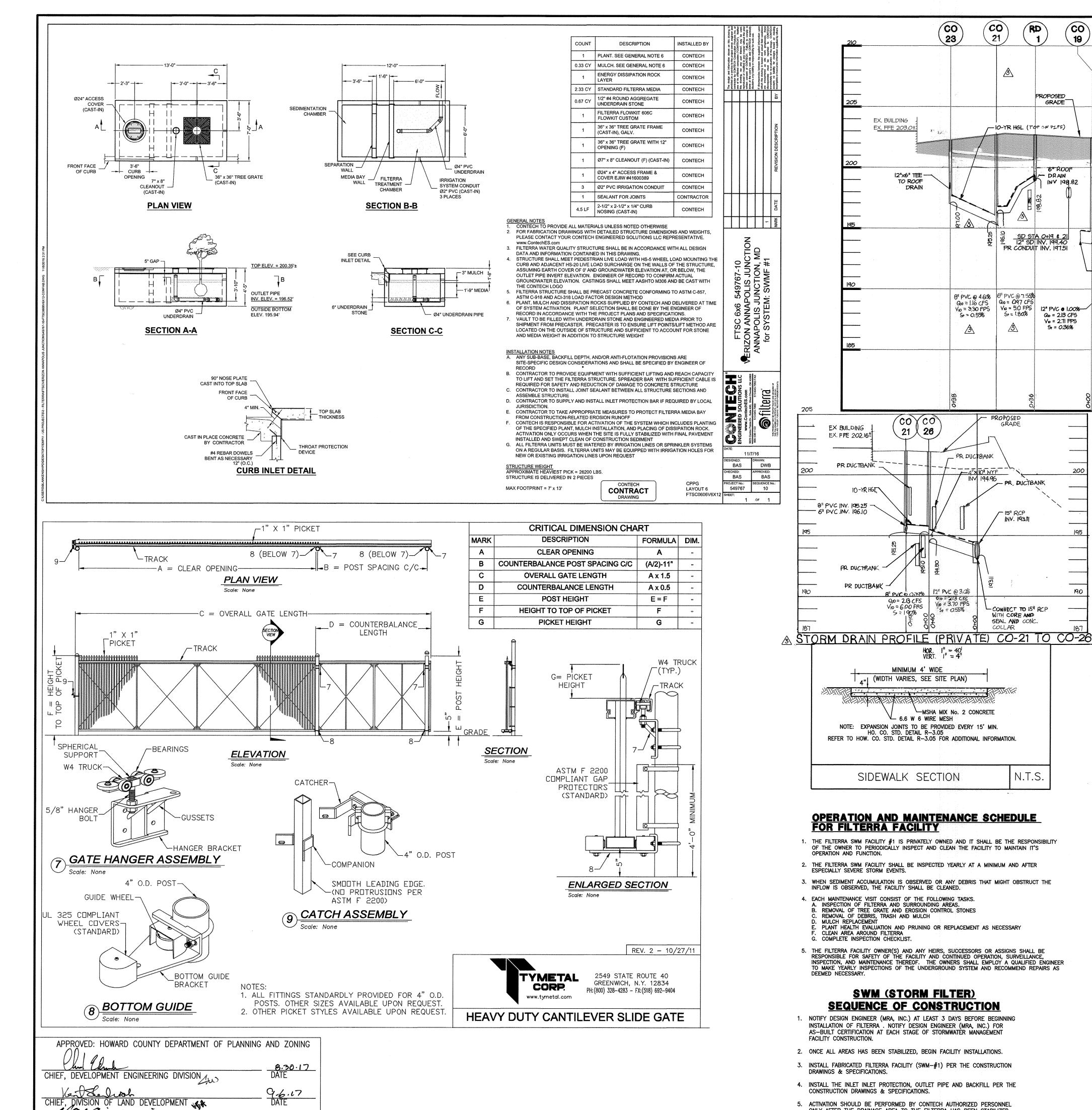
VERIZON WIRELESS - ANNAPOLIS JUNCTION OFFICE ADDITION THE JUNCTION INDUSTRIAL PARK, PARCEL A-1 SITE DEVELOPMENT PLAN

MISC. DETAILS AND MOT PLAN

LIBER 3677 ~ FOLIO 368 ~ PARCEL A-1, P/O TM PARCEL 177 ZONED: TOD ~ TAX MAP: 48 ~ GRID: 19

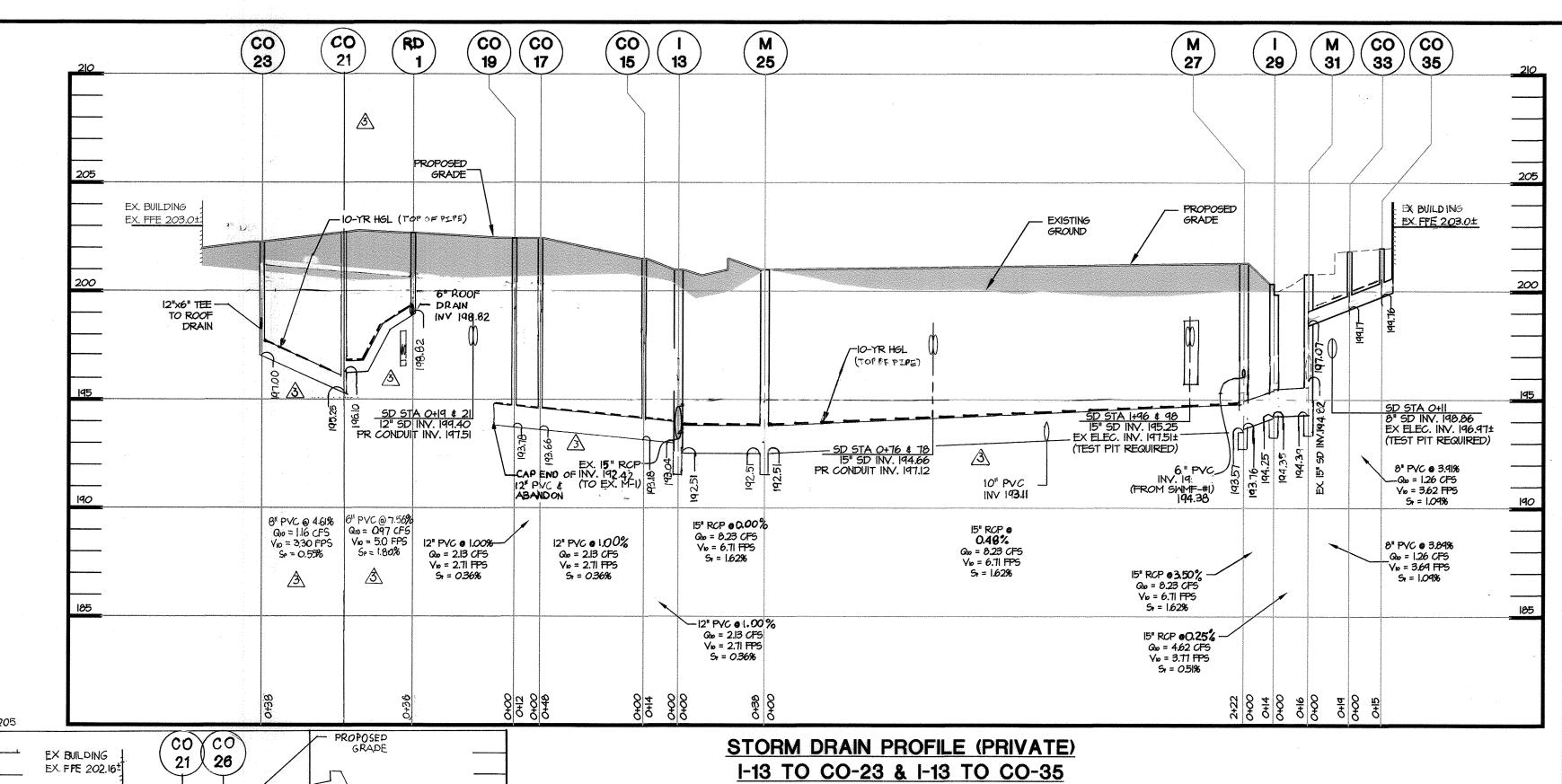
6TH ELECTION DISTRICT ~ HOWARD COUNTY, MARYLAND

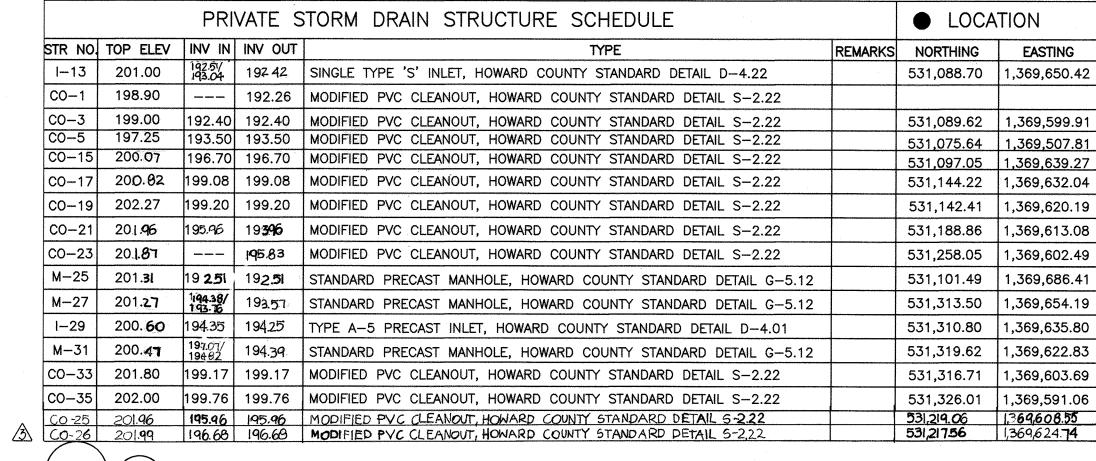
				ACCOUNT OF A STREET, S	
***************************************	PROFESSIONAL TIFICATION:	DATE	REVISIONS	JOB NO.:	10427.406
				SCALE:	AS SHOWN
THES	REBY CERTIFY THAT SE DOCUMENTS WERE		,	DATE:	7/25/08
ME,	PARED OR APPROVED BY AND THAT I AM A DULY			DRAWN BY:	JCW/CKE
	NSED PROFESSIONAL NEER UNDER THE LAWS			DESIGN BY:	JCW/CKE
	THE STATE OF MARYLAND, NSE NO. 29203,			REVIEW BY:	TCN
	RATION DATE: 6/16/09.			SHEET:	15 OF 1 7

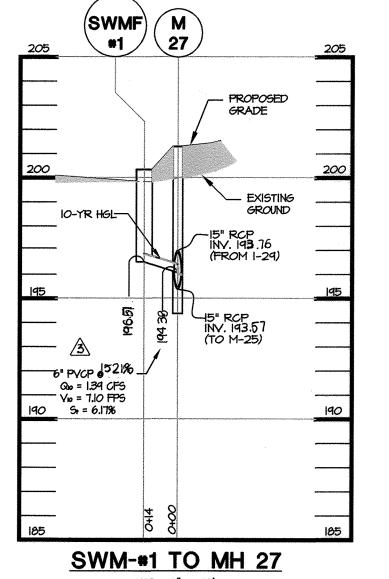


9-6-17

DIRECTOR, DEPARTMENT OF PLANNING AND ZONING







OWNER:

CELLO PARTNERSHIP

VERIZON WIRELESS

C/O CELLO PARTNERSHIP

PHONE:410-707-1708

7600 MONTPELIER ROAD

FLOOR 2 SOUTH

LAUREL, MD 20723

C/O MARK JOSEFSON

PHONE: 630-495-8400

Email: mark.josefson@vzw.com

180 WASHINGTON VALLEY ROAD

BEDMINISTER, NEW JERSEY 07921

DEVELOPER/APPLICANT

PRIVATE	STORM DRAIN P	IPE SCHEDUL
SIZE	TYPE	LENGTH
6"	PVC, SCHD 40	14 FT
8"	PVC, SCHD 40	34 FT
12"	PVC, SCHD 40	191 FT
15"	RCP, CL. IV	290 FT

AS-BUILT PLAN

SDP-16

MORRIS & RITCHIE ASSOCIATES, INC. ENGINEERS, PLANNERS, SURVEYORS AND LANDSCAPE ARCHITECTS 14280 PARK CENTER DRIVE LAUREL, MD 20707

(410) 792-9792 / (301) 776-1690 FAX: (410) 792-7395

Copyright 2016 Morris & Ritchie Associates, Inc. MRAGTA.COM



MD PROFESSIONAL CERTIFICATION:

EXPIRATION DATE:

06/16/2019.

HEREBY CERTIFY THAT THESE

DOCUMENTS WERE PREPARED

THAT I AM A DULY LICENSED

PROFESSIONAL ENGINEER UNDER

MARYLAND, LICENSE NO. 29203,

THE LAWS OF THE STATE OF

OR APPROVED BY ME, AND

VERIZON WIRELESS-ANNAPOLIS JUNCTION OFFICE THE JUNCTION INDUSTRIAL PARK, PARCEL A-1 SITE DEVELOPMENT PLAN

DETAILS AND PROFILES

LIBER 3677 ~ FOLIO 368 ~ PARCEL A-1, P/O TM PARCEL 177 ZONED: TOD ~ TAX MAP: 48 ~ GRID: 19 6TH ELECTION DISTRICT ~ HOWARD COUNTY, MARYLAND

DATE	REVISIONS	JOB NO.: 10427.1880	
8/11/17	ADDED THIS SHEET TO PLAN SET	SCALE: AS SHOWN	
8/31/18	3 AS-BUILT INFORMATION ADDED TO PLAN.	DATE: 7-25-17	
		DRAWN BY: MAM/MK	
		DESIGN BY: MK	
		REVIEW BY: TM	
		SHEET: 16 OF 17	

SWM (STORM FILTER)

SEQUENCE OF CONSTRUCTION 1. NOTIFY DESIGN ENGINEER (MRA, INC.) AT LEAST 3 DAYS BEFORE BEGINNING INSTALLATION OF FILTERRA . NOTIFY DESIGN ENGINEER (MRA, INC.) FOR AS-BUILT CERTIFICATION AT EACH STAGE OF STORMWATER MANAGEMENT FACILITY CONSTRUCTION.

PR DUCTBANK

B" PVC 0 0.79% | 12" PVC @ 3.0%

Qio = 2.13 CFS Vio = 3.70 FPS

MINIMUM 4' WIDE

,,, (WIDTH VARIES, SEE SITE PLAN)

6.6 W 6 WIRE MESH

OPERATION AND MAINTENANCE SCHEDULE FOR FILTERRA FACILITY

OF THE OWNER TO PERIODICALLY INSPECT AND CLEAN THE FACILITY TO MAINTAIN IT'S

REMOVAL OF DEBRIS, TRASH AND MULCH
MULCH REPLACEMENT
PLANT HEALTH EVALUATION AND PRUNING OR REPLACEMENT AS NECESSARY

THE FILTERRA FACILITY OWNER(S) AND ANY HEIRS, SUCCESSORS OR ASSIGNS SHALL BE

RESPONSIBLE FOR SAFETY OF THE FACILITY AND CONTINUED OPERATION, SURVEILLANCE, INSPECTION, AND MAINTENANCE THEREOF. THE OWNERS SHALL EMPLOY A QUALIFIED ENGINEER TO MAKE YEARLY INSPECTIONS OF THE UNDERGROUND SYSTEM AND RECOMMEND REPAIRS AS

NOTE: EXPANSION JOINTS TO BE PROVIDED EVERY 15' MIN. HO. CO. STD. DETAIL R-3.05 REFER TO HOW. CO. STD. DETAIL R-3.05 FOR ADDITIONAL INFORMATION.

SIDEWALK SECTION

INFLOW IS OBSERVED, THE FACILITY SHALL BE CLEANED.

A. INSPECTION OF FILTERRA AND SURROUNDING AREAS.

F. CLEAN AREA AROUND FILTERRA
G. COMPLETE INSPECTION CHECKLIST.

REMOVAL OF TREE GRATE AND EROSION CONTROL STONES

5=190%

°S≠ = 0.55%

MSHA MIX No. 2 CONCRETE

PR. DUCTBANK

CONNECT TO 1511 RCP

N.T.S.

SEAL AND CONC.

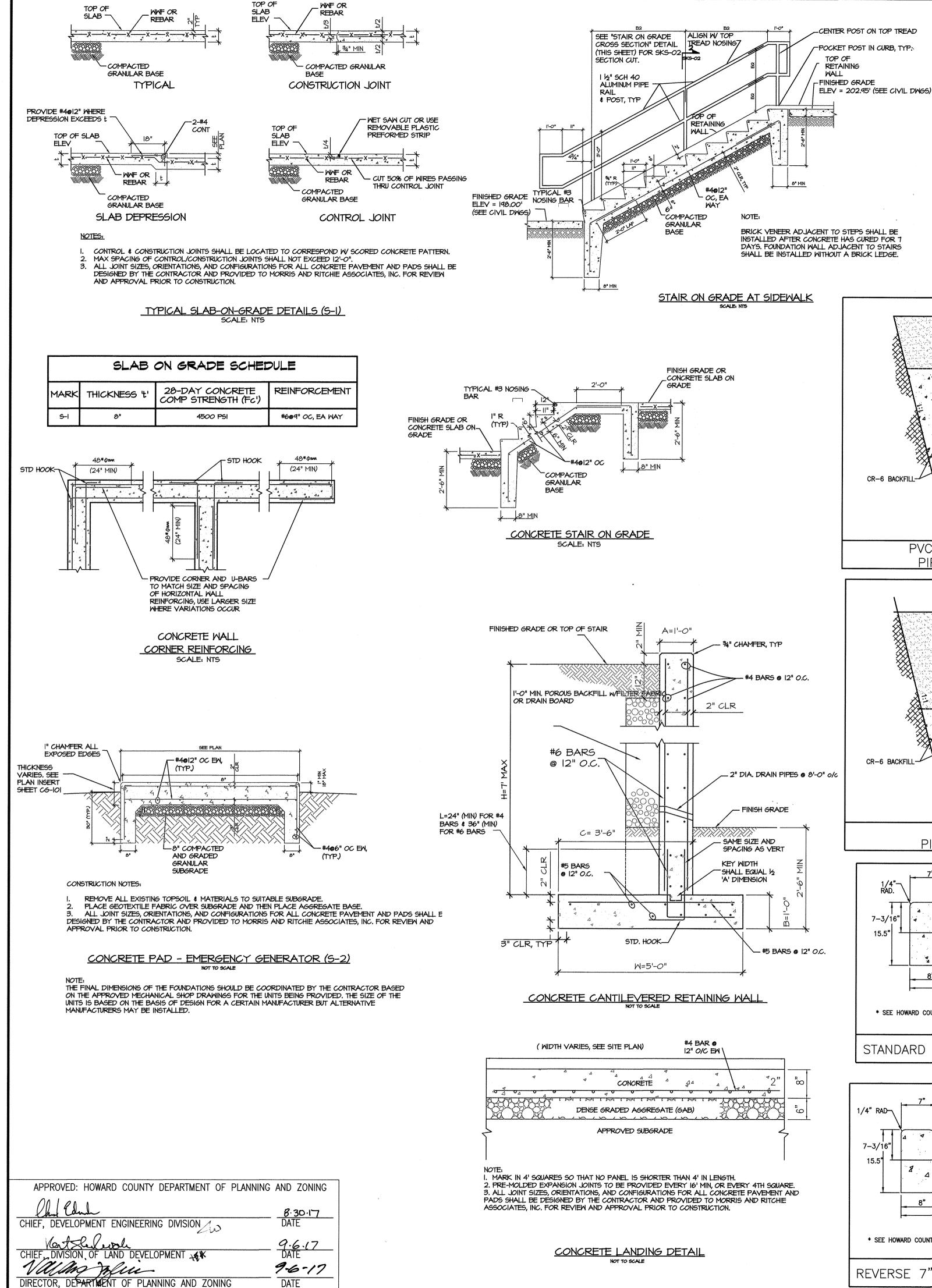
PR DUCTBANK

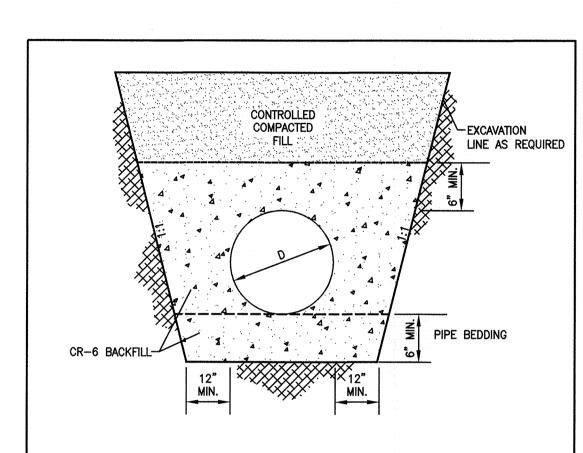
PR DUCTBANK

- 6" PVC INV. 196.10

10-YR HGT

- 2. ONCE ALL AREAS HAS BEEN STABILIZED, BEGIN FACILITY INSTALLATIONS
- 3. INSTALL FABRICATED FILTERRA FACILITY (SWM-#1) PER THE CONSTRUCTION DRAWINGS & SPECIFICATIONS.
- 4. INSTALL THE INLET INLET PROTECTION, OUTLET PIPE AND BACKFILL PER THE CONSTRUCTION DRAWINGS & SPECIFICATIONS.
- 5. ACTIVATION SHOULD BE PERFORMED BY CONTECH AUTHORIZED PERSONNEL ONLY AFTER THE DRAINAGE AREA TO THE FILTERRA HAS BEEN STABILIZED.





PVC/HDPE STORM DRAIN

(2) #4 (CONT) ATEQ

TOP OF CURB -

FINISHED\

GRADE

-HANDRAIL & POST, TYP.

POCKET.

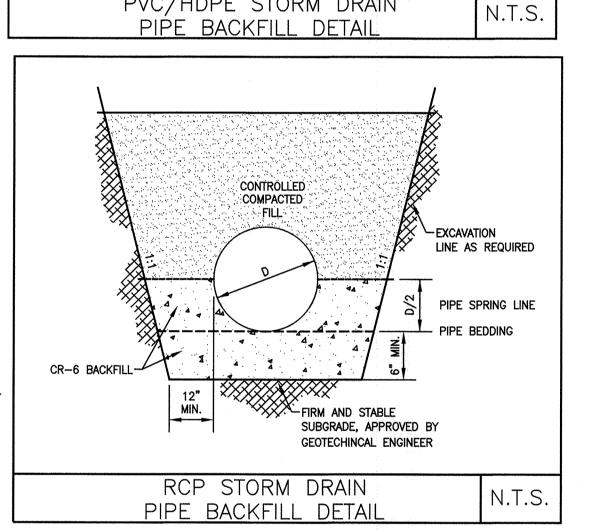
CHRISTONIA REPRESENTATION OF THE PROPERTY OF T

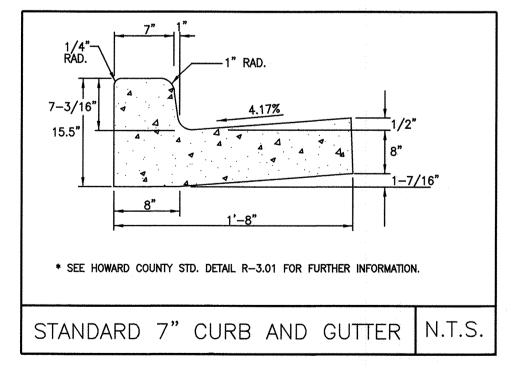
STAIR ON GRADE CROSS-SECTION (SKS-02

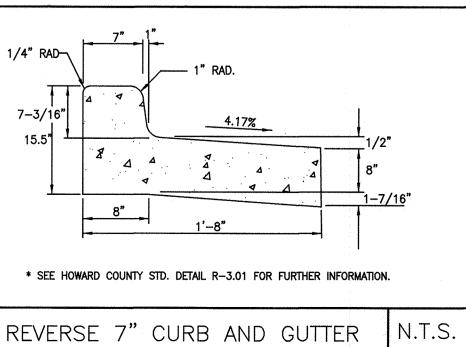
3" DIA x 5" LONG

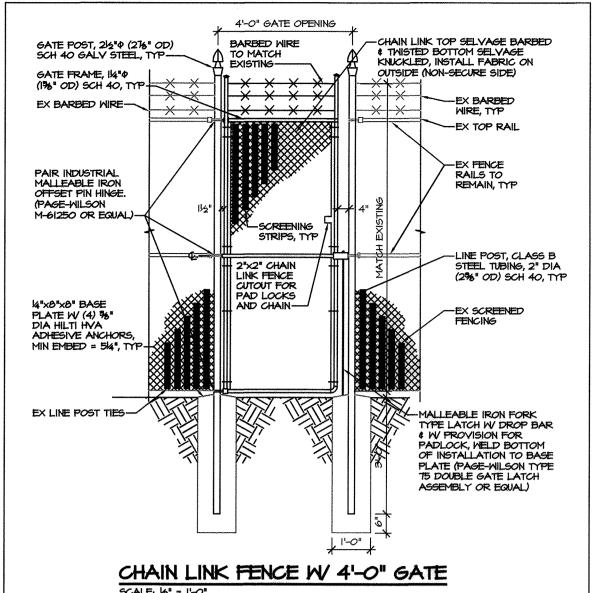
TOP OF CURB

GROUTED SOLID,





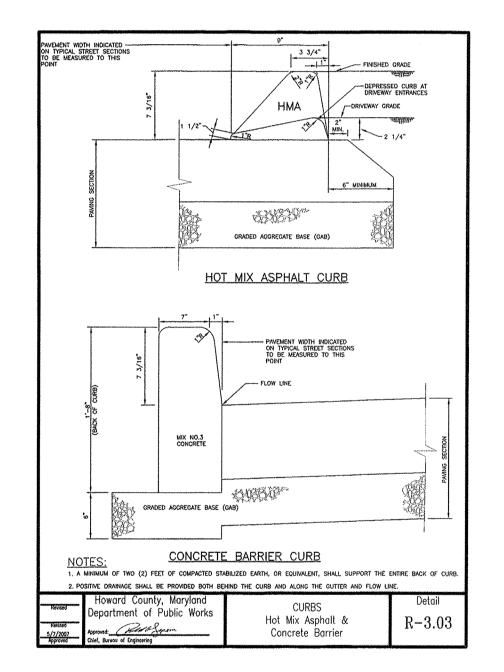


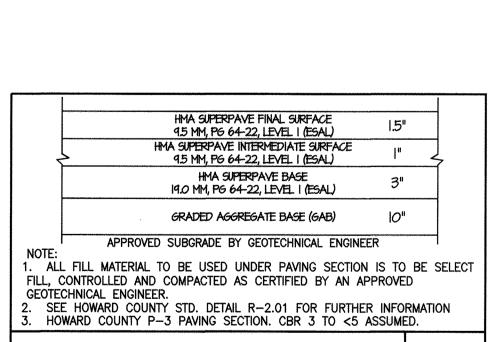


TYPICAL MOVEN WIRE FENCE NOTES.

GATE POST, CORNER, TERMINAL OR PULL POST 2½" DIA (236" OD) SCHEDULE 40 FOR GATE MIDTHS UP THRU 6 FEET OR 12 FEET FOR DOUBLE SMING GATE PER ASTM-FI083.
LINE POST: 2" DIA (236" OD) SCHEDULE 40 PIPE PER ASTM-FI083.

- GATE FRAME: 14" DIA (19%" OD) SCHEDULE 40 PIPE PER ASTM-FI088 TOP RAIL & BRACE RAIL: 14" DIA (1%" OD) SCHEDULE 40 PIPE PER ASTM-FI083.
 FABRIC: 9 GA. CORE WIRE SIZE, 2" MESH, CONFORMING TO ASTM-A392.
 TIE WIRE: MINIMUM II GA. GALVANIZED STEEL AT POSTS AND RAILS, A SINGLE WRAP OF FABRIC TIE AND
- AT TENSION WIRE BY HOG RINGS SPACED MAX. 24" INTERVALS. TENSION WIRE: 7 GA. GALVANIZED STEEL. BARBED MIRE, DOUBLE STRAND 12-2½" OD TWISTED WIRE TO MATCH WITH FABRIC, 14 GA. 4 PT. BARBS SPACED ON APPROXIMATELY 4" CENTERS.
- GATE LATCH: 196" OD PLUNGER ROD WITH MUSHROOM TYPE CATCH AND LOCK, KEYED ALIKE FOR ALL
- LOCAL ORDINANCE OF BARBED WIRE PERMIT REQUIREMENT SHALL BE COMPLIED WITH, IF REQUIRED.
 FENCE POSTS & BASE PLATES SHALL BE SHOP WELDED TOGETHER AND THEN HOT DIPPED GALVANIZED





LAUREL, MD 20723

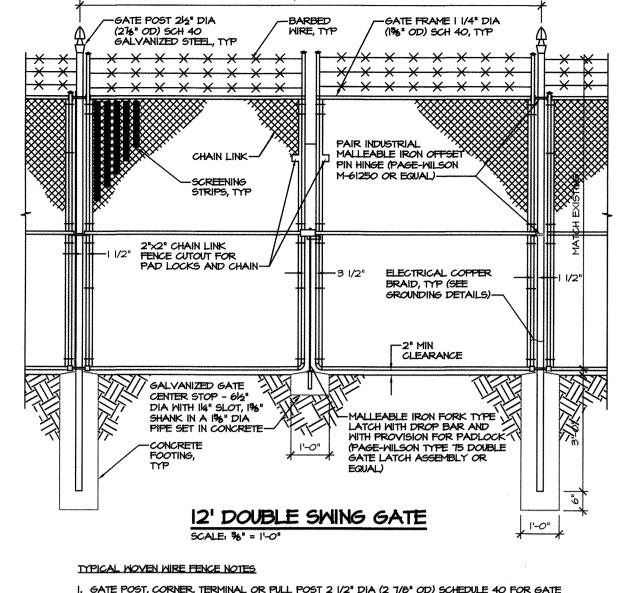
C/O MARK JOSEFSON

PHONE: 630-495-8400

Email: mark.josefson@vzw.com

TYPICAL PAVEMENT SECTION





12'-O" GATE OPENING, UNLESS NOTED OTHERWISE

- I. GATE POST, CORNER, TERMINAL OR PULL POST 2 1/2" DIA (2 7/6" OD) SCHEDULE 40 FOR GATE WIDTHS UP THRU 6 FEET OR 12 FEET FOR DOUBLE SWING GATE PER ASTM-FI083.
- 3. GATE FRAME: | I/4" DIA (I 5/6" OD) SCHEDULE 40 PIPE PER ASTM-FI083. 1. TOP RAIL & BRACE RAIL: 1 1/4" DIA (1 5/8" OD) SCHEDULE 40 PIPE PER ASTM-F1083.
 5. FABRIC: 9 GA. CORE WIRE SIZE, 2" MESH, CONFORMING TO ASTM-A392.
 6. TIE WIRE: MINIMUM II GA. GALVANIZED STEEL AT POSTS AND RAILS, A SINGLE WRAP OF FABRIC TIE

- AND AT TENSION WIRE BY HOG RINGS SPACED MAX. 24" INTERVALS.

 T. TENSION WIRE: 7 GA. GALVANIZED STEEL.

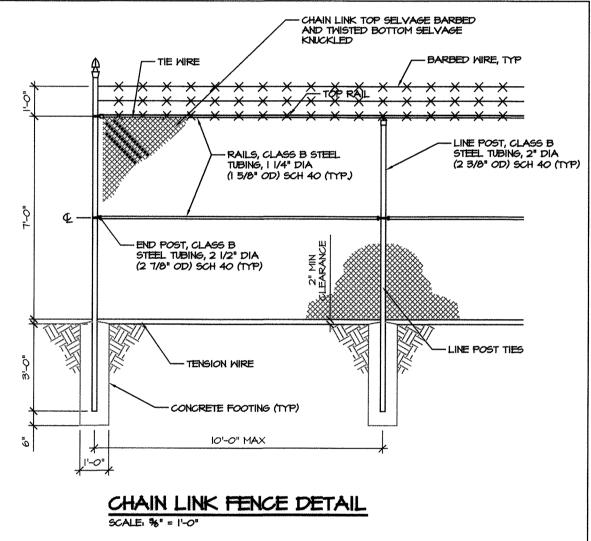
 BARBED WIRE: DOUBLE STRAND 12-2 1/2" OD TWISTED WIRE TO MATCH WITH FABRIC, 14 GA. 4 PT.
 BARBS SPACED ON APPROXIMATELY 4" CENTERS.

 GATE LATCH: 1-3/6" OD PLUNGER ROD WITH MUSHROOM TYPE CATCH AND LOCK, KEYED ALIKE FOR

2. LINE POST: 2" DIA (2 3/6" OD) SCHEDULE 40 PIPE PER ASTM-FI083.

ALL SITES IN A GIVEN MTA

IO. LOCAL ORDINANCE OF BARBED WIRE PERMIT REQUIREMENT SHALL BE COMPLIED WITH, IF REQUIRED



TYPICAL MOVEN WIRE FENCE NOTES

- GATE POST, CORNER, TERMINAL OR PULL POST 2 1/2" DIA (2 7/6" OD) SCHEDULE 40 FOR GATE WIDTHS UP THRU 6 FEET OR 12 FEET FOR DOUBLE SWING GATE PER ASTM-F1083.
 LINE POST: 2" DIA (2 3/6" OD) SCHEDULE 40 PIPE PER ASTM-F1083.
- 3. GATE FRAME: 1 1/4" DIA (1 5/8" OD) SCHEDULE 40 PIPE PER ASTM-F1083.

- GATE FRANE: I I/4" DIA (I 5/8" OD) SCHEDULE 40 PIPE PER ASTM-FI083.
 TOP RAIL 4 BRACE RAIL: I I/4" DIA (I 5/8" OD) SCHEDULE 40 PIPE PER ASTM-FI083.
 FABRIC: 9 GA CORE WIRE SIZE; 2" MESH, CONFORMING TO ASTM-A342.
 TIE WIRE: MINIMUM II GA GALVANIZED STEEL AT POSTS AND RAILS, A SINGLE WRAP OF FABRIC TIE AND AT TENSION WIRE BY HOG RINGS SPACED MAX 24" INTERVALS.
 TENSION WIRE: 7 GA GALVANIZED STEEL.
 BARDED WIRE: DOUBLE STRAND 12-2 I/2" OD TWISTED WIRE TO MATCH WITH FABRIC, I4 GA. 4 PT BARBS SPACED ON APPROXIMATELY 4" CENTERS.
 GATE LATCH: I-3/8" OD PLINGER ROD WITH MUSHROOM TYPE CATCH AND LOCK, KEYED ALIKE FOR ALL SITES IN A GIVEN MTA.
- IO. LOCAL ORDINANCE OF BARBED WIRE PERMIT REQUIREMENT SHALL BE COMPLIED WITH, IF



LAUREL, MD 20707 (410) 792-9792 / (301) 776-1690 FAX: (410) 792-7395

Copyright 2016 Morris & Ritchie Associates, Inc. MRAGTA.COM



VERIZON WIRELESS-ANNAPOLIS JUNCTION OFFICE THE JUNCTION INDUSTRIAL PARK, PARCEL A-1 SITE DEVELOPMENT PLAN

SITE DETAILS

LIBER 3677 ~ FOLIO 368 ~ PARCEL A-1, P/O TM PARCEL 177 ZONED: TOD ~ TAX MAP: 48 ~ GRID: 19
6TH ELECTION DISTRICT ~ HOWARD COUNTY, MARYLAND

	6TH ELECTION DISTRICT ~ HOWARD COUNTY, MARTLAND			
MD_PROFESSIONAL CERTIFICATION: I HEREBY CERTIFY THAT THESE DOCUMENTS WERE PREPARED OR APPROVED BY ME, AND THAT I AM A DULY LICENSED PROFESSIONAL ENGINEER UNDER THE LAWS OF THE STATE OF MARYLAND, LICENSE NO. 29203, EXPIRATION DATE: 06/16/2019.	DATE	REVISIONS	JOB NO.: 10427.1880	
	8/11/17	ADDED THIS SHEET TO PLAN SET	SCALE: AS SHOWN	
			DATE: 3-01-17	
			DRAWN BY: MAM/MK	
			DESIGN BY: MK	
			REVIEW BY: TM	
			SHEET: 17 OF 17	

SDP-17