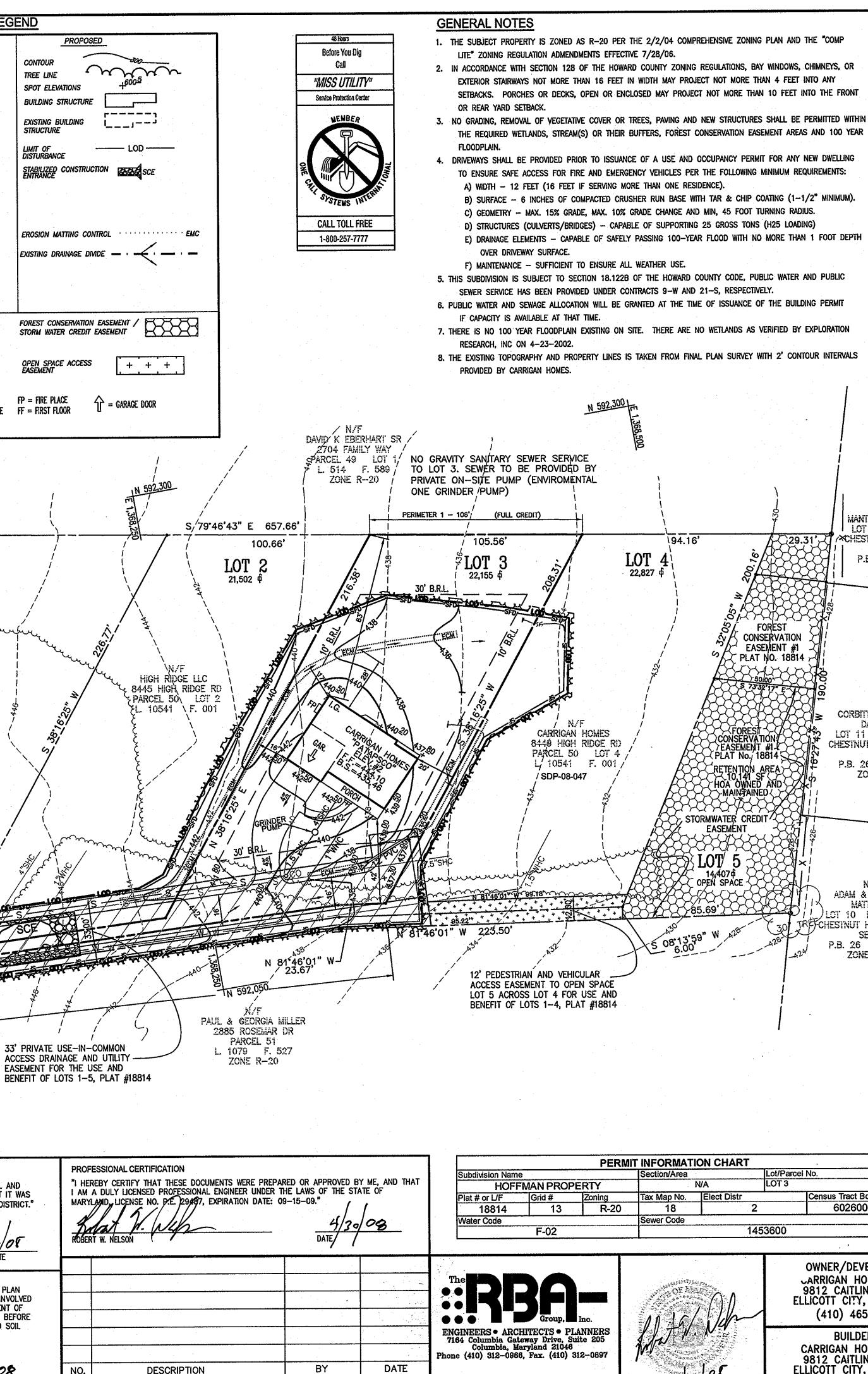
LEGEND EXISTING FIRST FLOOR BAY CONTOUR WINDOW OVERHANG m_{m} TREE LINE ____EX. 12* W____ WATER LINE O----EX. 8* S..... FIRST FLOOR SEWER LINE FIREPLACE 40.62 STORM SEWER CARRIGAN HOMES "PATAPSCO" EXISTING TREE ***** GAR -------EXISTING ELECTRIC EXISTING SIGN EXISTING FENCE PORCH EXISTING STORM SEWER MANHOLE ELEV. #2 EXISTING STREET LIGHT 7.79% TOTAL LOT COVERAGE PATAPSCO CARRIGAN HOMES. 8° SEWER ______S _____(S XISTING SANITARY SEWER 8" WATER XISTING WATER MAIN _____ ₩ _____ 18 RCP XISTING STORM DRAIN ____ EXISTING FIRE HYDRANT PRIVATE USE IN COMMON DRIVEWAY EASEMENT PUBLIC SEWER & UTILITY EASEMENT CD = CONC. DRIVE I.C. = INGROUND Brl = Building Restriction Line FF = First Floor CW = CONC. WALKTF = TOP OF FOOTING GAR = GARAGE E EXISTING BUILDING C LOCAL COUNTY ROAD EXISTING DRIVE LOT 58,971 EXPAV. Kummun munnin ひる H DAVID K EBERHART SR EXISTING 8441 HIGH RIDGE RD PARCEL 50 LOT BUILDING L. 10649 F. 385 ZONE R-20 ____~ EXISTING ----mannen MODIFICATIONS TO EXISTING DRIVEWAY PER F-03-124 " LOW PRESSURE 82°50'45" W_1 WATER HOUSE-/ 117.81 CONNECTION N 82'50'45" 128.87' **TEXISTING DRIVE** DDRESS SIGN / 25' PUBLIC SEWER & UTILITY SDP-08-059 EASEMENT PLAT #18814 _____ WATER METER INSTALLTION (SEE DETAILS SHEET 3) F-03-124 ENGINEER'S CERTIFICATE THIS DEVELOPMENT PLAN IS APPROVED FOR SOL ERSION AND SEDIMENT "I CERTIFY THAT THIS PLAN FOR SEDIMENT AND EROSION CONTROL REPRESENTS A PRACTIAL AND CONTROL BY HOWA WORKABLE PLAN BASED ON MY PERSONAL KNOWLEDGE OF THE SITE CONDITIONS AND THAT IT WAS PERPARED IN ACCORDANCE WITH THE REQUIREMENTS OF THE HOWARD SOIL CONSERVATION DISTRICT." 1/30/08 Wan ENGINEER (PRINT NAME BELOW SIGNATURE) DEPARTMENT OF PLANNING AND ZONING SIGNATURE O APPRO /ED: hert W. NELSO **DEVELOPER'S CERTIFICATE** "I CERTIFY THAT ALL DEVELOPMENT AND CONSTRUCTION WILL BE DONE ACCORDING TO THIS PLAN <u>28/08</u> FOR SEDIMENT CONTROL AND EROSION CONTROL, AND THAT ALL RESPONSIBILE PERSONNEL INVOLVED IN THE CONSTRUCTION PROJECT WILL HAVE A CERTIFICATE OF ATTENDANCE AT A DEPARTMENT OF CHIEF. DEVELOPMENT ENGINEERING ENVIRONMENT APPROVED TRAINING PROGRAM FOR THE CONTROL OF SEDIMENT AND EROSION BEFORE BEGINING THE PROJECT. I ALSO AUTHORIZE PERIODIC ON-SITE INSPECTION BY THE HOWARD SOIL 5/29/08 CONSERVATION DISTRICT." MUG 6/2/05 4-30-08 SIGNATURE OF DEVELOPER (PRINT NAME BELOW SIGNATURE) Owen J Kelly



REVISIONS

N/f

MANTEL & HAZEL HOOD

LOT 12 PARCEL 271 /XCHESINUT HILL ESTATES

SEC 6

P.B. 8 FOLIO 90

ZONE R-20

N /

CORBITT & DECOMA

DAUGHIRY

LOT 11 PARCEL 328

CHESINUT HILL ESTATES

SEC 6

P.B. 26 FOLIO 14

ZONE R-20

N/F

ADAM & MAKEBA

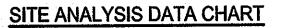
MATTOCKS

SEC 6 P.B. 26 FOLIO 14

ZONE R-20

REFCHESINUT HILL ESTATES

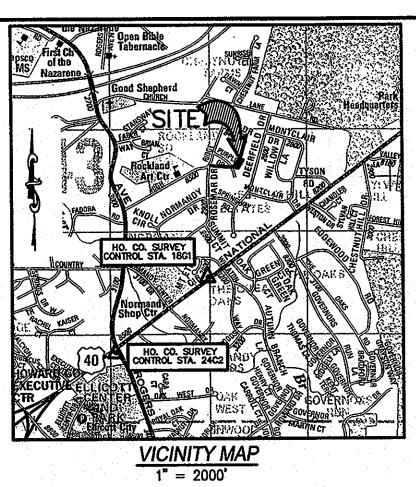
10 PARCEL 328



A) TOTAL PROJECT AREA: 22,827 SQ. FT. $(0.52 \text{ AC}.\pm)$ B) AREA OF PLAN SUBMISSION: 22,827 SQ. FT. (0.52 AC.±) C) TOTAL DISTURBED AREA: 22,546 SQ. FT. (0.52 AC.+) D) ZONING DESIGNATION: R-20

E) PROPOSED USE FOR SITE AND STRUCTURES: RESIDENTIAL SINGLE FAMILY DETACHED

F) TOTAL # OF UNITS ALLOWED PER FINAL PLAT: 1 G) TOTAL NUMBER OF UNITS PROPOSED ON SUBMISSION: 1 H) BUILDING COVERAGE OF SITE: 2052 SQ. FT. (0.047 AC.±)=8.9% 1) IMPERVIOUS COVERAGE OF SITE: 6,954 SQ. FT. (0.16 AC.±)=31% J) OFF STREET PARKING SPACES PROPOSED/REQUIRED = 2. K) PREVIOUS DPZ FILE REF F-03-124 AND WP-03-95.



COPYRIGHT ADC THE MAP PEOPLE PERMIT USE NUMBER 20611192 ADC MAP COORD. MAP 12 GRID F5

GENERAL NOTES CONT.

9. THE COORDINATES SHOWN HEREON ARE BASED ON NAD 83, MARYLAND COORDINATE SYSTEM AS PROJECTED BY HOWARD COUNTY GEODETIC MONUMENTS NO. 18G1 AND NO. 24C2.

10.	NO FINANCIAL SU	RETY FOR LANDS	CAPE REQUIRED.		
	• •	• •	N 588,648.312 (FT)	E 1,366,038.195 (FT)	ELEV. 354.760 (FT)
	STA.	24C2	N 179,420.3646 (M)	E 416,369.2748 (M)	ELEV. 108.1311 (M)
			N 589,984.951 (FT)	E 1,367,750.255 (FT)	ELEV. 408.491 (FT)
	STA.	18G1		E 416,891.1116 (M)	

11. A DRIVEWAY MAINTENANCE AGREEMENT FOR THE USE-IN-COMMON DRIVEWAY WAS RECORDED AMONG THE

LAND RECORDS OF HOWARD COUNTY, MARYLAND IN LIBER 10508/FOLIO 030. 12. FOR FLAG OR PIPESTEM LOTS, REFUSE COLLECTION, SNOW REMOVAL AND ROAD MAINTENANCE ARE PROVIDED

TO THE JUNCTION OF THE FLAG OR PIPESTEM AND THE ROAD RIGHT-OF-WAY LINE AND NOT TO THE PIPESTEM LOT DRIVEWAY.

13. EXISTING UTILITIES ARE BASED ON FIELD SURVEY AND AS-BUILT DRAWINGS FOR WATER AND SEWER CONTRACTS # 9-W-D & 21-S.

- 14. THE CONTRACTOR WILL NOTIFY "MISS UTILITY" AT 1-800-257-7777 AT LEAST 48 BUSINESS-WORKING HOURS IN ADVANCED PRIOR TO ANY CONSTRUCTION AND EXCAVATION.
- 15. THE CONTRACTOR WILL NOTIFY THE HOWARD COUNTY DEPARTMENT OF PUBLIC WORKS/BUREAU OF ENGINEERING/CONSTRUCTION INSPECTION DIVISION AT (410) 313-1880 AT LEAST FIVE WORKING DAYS PRIOR TO PROCEEDING WITH ANY EXCAVATION WORK.

16. THIS PLAN HAS BEEN PREPARED IN ACCORDANCE WITH THE PROVISIONS OF SECTION 16.124 OF THE HOWARD COUNTY CODE, THE LANDSCAPE MANUAL AND THE CERTIFIED LANDSCAPE PLAN ON-FILE WITH THE RECORDED

PLAT #18814. LANDSCAPING FOR LOT 3 IS BEING ADDRESSED ON THE SITE PLAN FOR LOT 4, SDP-08-047. 17. THIS PROJECT COMPLIES WITH THE REQUIREMENTS OF SECTION 16.1.200 OF THE HOWARD COUNTY CODE FOR FOREST CONSERVATION. THE TOTAL REQUIRED OBLIGATION IS 0.830 ACRES WITH 0.230 ACRES OF RETENTION WITHIN FOREST CONSERVATION EASEMENT #1 AND THE REMAINING 0.600 ACRES BEING PAID FOR BY A FEE-IN-LIEU PAYMENT OF \$13,068.00 TO THE HOWARD COUNTY FOREST CONSERVATION F-03-124.

18. NO BURIAL GROUNDS OR CEMETERIES EXIST ON THIS SITE.

19. DRIVEWAY IS BY OTHERS AND TO BE CONSTRUCTED PRIOR TO ISSUANCE OF U & O PERMIT FOR HOUSE ON LOT 3. 20. SHC SHALL HAVE MINIMUM 4' COVER.

21. THE WHC'S MUST BE INSTALLED WITH A MINIMUM 1.5' HORIZONTAL CLEARENCE AND 1' VERTICAL CLEARENCE ABOVE THE SHC'S.

22. THIS SUBDIVISION PLAT IS SUBJECT TO THE CONDITIONS OF APPROVED WAIVER PETITION WP-03-125. ON 6/13/03 THE PLANNING DIRECTOR APPROVED FROM SECTION 16.121.(e).(I) WHICH REQUIRES OPEN SPACE LOTS TO HAVE A MINIMUM 40' FRONTAGE ON A PUBLIC ROAD AND 16.120.(b).(4) WHICH REQUIRES THAT RESIDENTIAL LOTS NOT BE EMCUMBERED BY ACCESS EASEMENTS TO OPEN SPACE. THE WAIVER IS SUBJECT TO THE FOLLOWING CONDITIONS: 1. APPROVAL OF THE FINAL PLAT UNDER F-03-124

- 2. PROVIDE 12-FEET OF PEDESTRAIN AND VEHICULAR ACCESS TO OPEN SPACE LOT 5
- 3. THE 12-FOOT ACCESS WILL REMAIN OPEN, VIABLE FOR PEDESTRAIN AND VEHICULAR ACCESS.
- 4. COMPLIANCE WITH SECTION 16.120.(b).(60.(v) OF THE SUBDIVISION REGULATIONS, THE SHARED DRIVEWAY SHALL BE LOCATED AT LEAST 10' FROM THE PROJECT BOUNDARY TO PROVIDE SPACE FOR THE REQUIRED. PERIMETER LANDSCAPING.

23. THIS PLAN IS SUBJECT TO A WAIVER OF SECTION 1.8.7 OF VOLUME II OF THE HOWARD COUNTY DESIGN MANUAL REQUIRING GRAVITY SEWER SERVICE TO THE CELLAR OF LOWEST FLOOR OF LOTS CREATED THROUGH THE SUBDIVISION PROCESS. THE REQUEST FOR A WAIVER OF GRAVITY SEWER SERVICE TO LOTS 3 AND 4 WAS APPROVED ON 6-19-03.

24. PER F-03-124, CpV IS NOT REQUIRED AND:

WATER QUALITY (Wqv) AND RECHARGE (Rev) FOR LOT 3 IS PROVIDED BY DISCONNECTING THE ROOF AND DRIVEWAY AND UTILIZING THE PERCENT AREA METHOD.

25. ARTICLES OF INCORPORATION FOR THE HOMEOWNERS ASSOCIATION WERE ACCEPTED BY THE STATE DEPARTMENT OF ASSESSMENT AND TAXATION ON 9-21-2006, INCORPORATION NUMBER D11519949.

<u>28</u>

	· · . ·					9-11-7- 2 -10-10-10-0		
·						RESS CH	ART EET ADDRESS	
	· ·				LOT/PARCEL # Lot 3 / P. 50		High Ridge Road	
No.				Sheet Index				
	Sh	eet Title	an <u>ann an </u>				Sheet No.	
Census Tract Book 602600	Sit	e Development,	Landscape,	Sediment and Er	osion Control	Plan	1 of 3	
	Se	diment and Eros	sion Control N	lotes			2 of 3	
	Dra	ainage Area Ma	p, Sediment a	and Erosion Cont	rol Details		3 of 3	
OWNER/DEVELOPER:		SCALE:	R4; ''C SCALE 1"=30'		SITE P	LAN		
ARRIGAN HOMES, INC. 9812 CAITLINS COURT	•	10'	0' 30'	LOT 3.	HOFFMA	N PF	ROPERT	
LICOTT CITY, MD 2104 (410) 465-7755	2	DRAWN BY:	KG/DW	LOT 3-	LOT 3- DEED #10806/454 PLA1 # 18814			
BUILDER: CARRIGAN HOMES, INC. 9812 CAITLINS COURT ELLICOTT CITY, MD 21042		CHECKED BY:	KH/RN	SINGLE FAM'LY DETACHED HOMES PLANS PREPARED FOR:				
		DATE: 04/30/08 Carrigan 40m				iome	S	
		JOB NO.	M3997.00	FINAL PLAN APPRO 1L DATE: 2/5/07 TAX MAP 18 GRID ELECTION			/5/07 CTION	
(410) 465-7755	- <u></u>	SHEET NO.	1 OF 3	Н	JISTRIC N OWARD COUNTY		AND	
							SDP-08-	

or water and

21.0 STANDARD	AND SPECIFICATIO	INS FOR TOPSOIL

PLACEMENT OF TOPSOIL OVER A PREPARED SUBSOIL PRIOR TO ESTABLISHMENT OF PERMANENT VEGETATION.

PURPOSE. TO PROVIDE A SUITABLE SOIL MEDIUM FOR VEGETATIVE GROWTH. SOILS OF CONCERN HAVE LOW MOISTURE CONTENT, LOW NUTRIENT LEVELS, LOW PH, MATERIALS TOXIC TO PLANTS, AND/OR UNACCEPTABLE SOIL GRADATION.

CONDITIONS WHERE PRACTICE APPLIES.

I. THIS PRACTICE IS LIMITED TO AREAS HAVING 2:1 OR FLATTER SLOPES WHERE: A. THE TEXTURE OF THE EXPOSED SUBSOIL/PARENT MATERIAL IS NOT ADEQUATE TO PRODUCE

VEGETATIVE GROWTH. B. THE SOIL MATERIAL IS SO SHALLOW THAT THE ROOTING ZONE IS NOT DEEP ENOUGH TO SUPPORT PLANTS OR FURNISH CONTINUING SUPPLIES OF MOISTURE AND PLANT NUTRIENTS. C. THE ORIGINAL SOIL TO BE VEGETATED CONTAINS MATERIAL TOXIC TO PLANT GROWTH. D. THE SOIL IS SO ACIDIC THAT TREATMENT WITH LIMESTONE IS NOT FEASIBLE.

IL FOR THE PURPOSE OF THESE STANDARDS AND SPECIFICATIONS, AREAS HAVING SLOPES STEEPER THAN 2:1 REQUIRE SPECIAL CONSIDERATION AND DESIGN FOR ADEQUATE STABILIZATION. AREAS HAVING SLOPES STEEPER THAN 2:1 SHALL HAVE THE APPROPRIATE STABILIZATION SHOWN ON THE PLANS.

CONSTRUCTION AND MATERIAL SPECIFICATIONS. 1. TOPSOIL SALVAGED FROM THE EXISTING SITE MAY BE USED PROVIDED THAT IT MEETS THE STANDARDS AS SET FORTH IN THESE SPECIFICATIONS. TYPICALLY, THE DEPTH OF TOPSOIL TO BE SALVAGED FOR A GIVEN SOIL TYPE CAN BE FOUND IN THE REPRESENTATIVE SOIL PROFILE SECTION IN THE SOIL SURVEY PUBLISHED BY USDA-SCS IN COOPERATION WITH MARYLAND AGRICULTURAL EXPERIMENTAL STATION.

II. TOPSOIL SPECIFICATIONS - SOIL TO BE USED AS TOPSOIL MUST MEET THE FOLLOWING: I. TOPSOIL SHALL BE A LOAM, SANDY LOAM, SILT LOAM, SANDY CLAY LOAM, LOAMY SAND. OTHER SOILS MAY BE USED IF RECOMMENDED BY AN AGRONOMIST OR SOIL SCIENTIST AND APPROVED BY THE APPROPRIATE APPROVAL AUTHORITY. REGARDLESS, TOPSOIL SHALL NOT BE A MIXTURE OF CONTRASTING TEXTURED SUBSOILS AND SHALL CONTAIN LESS THAN 5% BY VOLUME OF CINDERS, STONES, SLAG, COARSE FRAGMENTS, GRAVEL, STICKS, ROOTS, TRASH, OR OTHER MATERIALS LARGER THAN 1 1/2" IN DIAMETER.

II. TOPSOIL MUST BE FREE OF PLANTS OR PLANT PARTS SUCH AS BERMUDA GRASS, QUACKGRASS, JOHNSONGRASS, NUTSEDGE, POISON IVY, THISTLE, OR OTHERS AS SPECIFIED.

III. FOR SITES HAVING DISTURBED AREAS UNDER 5 ACRES:

III. WHERE THE SUBSOIL IS EITHER HIGHLY ACIDIC OR COMPOSED OF HEAVY CLAYS, GROUND LIMESTONE SHALL BE SPREAD AT THE RATE OF 4-8 TONS/ACRE (200-400 POUNDS PER 1,000 SQUARE FEET) PRIOR TO THE PLACEMENT OF TOPSOIL. LIME SHALL BE DISTRIBUTED UNIFORMLY OVER DESIGNATED AREAS AND WORKED INTO THE SOIL IN CONJUNCTION WITH TILLAGE OPERATIONS AS DESCRIBED IN THE FOLLOWING PROCEDURES.

I. PLACE TOPSOIL (IF REQUIRED) AND APPLY SOIL AMENDMENTS AS SPECIFIED IN %%U20.0 VEGETATIVE STABILIZATION 770 - SECTION I - VEGETATIVE STABILIZATION METHODS AND MATERIALS.

IV. FOR SITES HAVING DISTURBED AREAS OVER 5 ACRES: I. ON SOIL MEETING TOPSOIL SPECIFICATIONS, OBTAIN TEST RESULTS DICTATING FERTILIZER AND LIME AMENDMENTS REQUIRED TO BRING THE SOIL INTO COMPLIANCE WITH THE FOLLOWING:

A. PH FOR TOPSOIL SHALL BE BETWEEN 6.0 AND 7.5. IF THE TESTED SOIL DEMONSTRATE A PH OF LESS THAN 6.0, SUFFICIENT LIME SHALL BE PRESCRIBED TO RAISE THE PH TO 6.5 OR HIGHER.

B. ORGANIC CONTENT OF TOPSOIL SHALL BE NOT LESS THAN 1.5 PERCENT BY WEIGHT.

C. TOPSOIL HAVING SOLUBLE SALT CONTENT GREATER THAN 500 PARTS PER MILLION SHALL NOT BE USED. D. NO SOD OR SEED SHALL BE PLACED ON SOIL WHICH HAS BEEN TREATED WITH SOIL STERILANTS OR CHEMICALS USED FOR WEED CONTROL UNTIL SUFFICIENT TIME HAS ELAPSED (14 DAYS MIN.) TO PERMIT DISSIPATION OF PHYTO-TOXIC MATERIALS.

NOTE: TOPSOIL SUBSTITUTES OR AMENDMENTS, AS RECOMMENDED BY A QUALIFIED AGRONOMIST OR SOIL SCIENTIST AND APPROVED BY THE APPROPRIATE APPROVAL AUTHORITY, MAY BE USED IN LIEU OF NATURAL TOPSOIL.

II. PLACE TOPSOIL (IF REQUIRED) AND APPLY SOIL AMENDMENTS AS SPECIFIED IN 20.0 VEGETATIVE STABILIZATION - SECTION I - VEGETATIVE STABILIZATION METHODS AND MATERIALS.

V. TOPSOIL APPLICATION.

- I. WHEN TOPSOILING, MAINTAIN NEEDED EROSION AND SEDIMENT CONTROL PRACTICES SUCH AS DIVERSIONS, GRADE STABILIZATION STRUCTURES, EARTH DIKES, SLOPE SILT FENCE AND SEDIMENT TRAPS AND BASINS.
- II. GRADES ON THE AREAS TO BE TOPSOILED, WHICH HAVE BEEN PREVIOUSLY ESTABLISHED, SHALL BE MAINTAINED. ALBEIT 4" - 8" HIGHER IN ELEVATION.

III. TOPSOIL SHALL BE UNIFORMLY DISTRIBUTED IN A 4" - 8" LAYER AND LIGHTLY COMPACTED TO A MINIMUM THICKNESS OF 4". SPREADING SHALL BE PERFORMED IN SUCH A MANNER THAT SODDING OR SEEDING CAN PROCEED WITH A MINIMUM OF ADDITIONAL SOIL PREPARATION AND TILLAGE. ANY IRREGULARITIES IN THE SURFACE RESULTING FROM TOPSOILING OR OTHER OPERATIONS SHALL BE CORRECTED IN ORDER TO PREVENT THE FORMATION OF DEPRESSIONS OR WATER POCKETS.

- IV. TOPSOIL SHALL NOT BE PLACED WHILE THE TOPSOIL OR SUBSOIL IS IN A FROZEN OR MUDDY CONDITION, WHEN THE SUBSOIL IS EXCESSIVELY WET OR IN A CONDITION THAT MAY OTHERWISE BE DETRIMENTAL TO PROPER GRADING AND SEEDBED PREPARATION.
- VI. ALTERNATIVE FOR PERMANENT SEEDING INSTEAD OF APPLYING THE FULL AMOUNTS OF LIME AND COMMERCIAL FERTILIZER, COMPOSTED SLUDGE AND AMENDMENTS MAY BE APPLIED AS SPECIFIED BELOW:
- I. COMPOSTED SLUDGE MATERIAL FOR USE AS A SOIL CONDITIONER FOR SITES HAVING DISTURBED AREAS OVER 5 ACRES SHALL BE TESTED TO PRESCRIBE AMENDMENTS AND FOR SITES HAVING DISTURBED AREAS UNDER 5 ACRES SHALL CONFORM TO THE FOLLOWING REQUIREMENTS:
- A. COMPOSTED SLUDGE SHALL BE SUPPLIED BY, OR ORIGINATE FROM, A PERSON OR PERSONS THAT ARE PERMITTED (AT THE TIME OF ACQUISITION OF THE COMPOST) BY THE MARYLAND DEPARTMENT OF THE ENVIRONMENT UNDER COMAR 26.04.06.
- B. COMPOSTED SLUDGE SHALL CONTAIN AT LEAST 1 PERCENT NITROGEN, 1.5 PERCENT PHOSPHORUS, AND 0.2 PERCENT POTASSIUM AND HAVE A PH OF 7.0 TO 8.0. IF COMPOST DOES NOT MEET THESE REQUIREMENTS, THE APPROPRIATE CONSTITUENTS MUST BE ADDED TO MEET THE REQUIREMENTS PRIOR TO USE.
- C. COMPOSTED SLUDGE SHALL BE APPLIED AT A RATE OF 1 TON/1,000 SQUARE FEET.

II. COMPOSTED SLUDGE SHALL BE AMENDED WITH A POTASSIUM FERTILIZER APPLIED AT THE RATE OF 4 LB/1,000 SQUARE FEET, AND 1/3 THE NORMAL LIME APPLICATION RATE. REFERENCES: GUIDELINE SPECIFICATIONS, SOIL PREPARATION AND SODDING. MD-VA, PUB.#1, COOPERATIVE EXTENSION SERVICE, UNIVERSITY OF MARYLAND AND VIRGINIA POLYTECHNIC INSTITUTES.

REVISED 1970.	· · · · · · · · · · · · · · · · · · ·
THIS-DEVELOPMENT PLAN IS APPROVED FOR SOIL CONTROL BY-HOWARD SOIL CONSERVATION DISTRIC	ERSION AND SEDIMENT
HOWARD SCD	DATE
APPROVED: DEPARTMENT OF PLANNING	AND ZONING
Man Re mun	5 beloe
CHIEF, DEVELOPMENT ENGINEERING DIVISION	/ CDATE

DEVICED 1073

CHIEF, DIVISION

DEVELOPER'S / BUILDER'S CERTIFICATE

I/WE CERTIFY THAT THE LANDSCAPING SHOWN ON THIS PLAN WILL BE DONE ACCORDING TO PLAN, SECTION 16.124 OF THE HOWARD COUNTY SUBDIVISION AND LAND DEVELOPMENT REGULATIONS AND THE LANDSCAPE MANUAL. I/WE FURTHER CERTIFY THAT UPON COMPLETION. A LETTER OF NOTICE ACCOMPANIED BY AN EXECUTED ONE YEAR GUARANTEE OF PLANT MATERIALS, WILL BE SUBMITTED TO THE DEPARTMENT OF PLANNING AND ZONING. 5-13-08

PERMANENT SEEDING NOTES

SOIL AMENDMENTS: IN LIEU OF SOIL TESTS RECOMMENDATIONS. USE ONE OF THE FOLLOWING SCHEDULES:

1. PREFERRED - APPLY 2 TONS PER ARCE DOLOMITIC LIMESTONE (92 LBS/1000 SQ. FT.) AND 600 LBS PER ACRE 10-10-10 FERTILIZER (14 LBS/1000 SQ. FT.) BEFORE SEEDING. HARROW OR DISK INTO UPPER THREE INCHES OF SOIL AT THE TIME OF SEEDING APPLY 400 LB. PER ACRE 30-0-0 UREAFORM FERTILIZER (9 LBS/1000 SQ FT.)

2. ACCEPTABLE - APPLY 2 TONS PER ACRE DOLOMETRIC LIMESTONE (2 LBS/1000 SQ. FT.) BEFORE SEEDING. HARROW OR DISC INTO UPPER THREE INCHES OF SOIL.

SEEDING- FOR THE PERIODS MARCH 1 THRU APRIL 30, AND AUGUST 1 THRU OCTOBER 15, SEED WITH 60 LBS. PER ACRE (1.4 LBS/1000 SQ. FT.) OF KENTUCKY 31 TALL FESCUE. FOR THE PERIOD MAY 1 THRU JULY 31, SEED WITH 60 LBS KENTUCKY 31 TALL FESCUE PER ACRE AND 2 LBS PER ACRE (.05 LBS/100 SQ. FT.) OF WEEPING LOVEGRASS . DURING THE PERIOD OF OCTOBER 16 THRU FEBRUARY 28, PROTECT SITE BY: OPTION (1) 2 TONS PER ACRE OF WELL ANCHORED STRAW MULCH AND SEED AS SOON AS POSSIBLE IN THE SPRING. OPTION (2) USE SOD. OPTION (3) SEED WITH 60 LBS/ACRE KENTUCKY 31 TALL FESCUE AND MULCH WITH 2 TONS/ACRE WELL ANCHORED STRAW.

MULCHING - APPLY 1 1/2 TO 2 TONS PER ACRE (70 TO 90 LBS /1000 SQ. FT.) OF UNROTTED SMALL GRAN STRAW IMMEDIATELY AFTER SEEDING. ANCHOR MULCH IMMEDIATELY AFTER APPLICATION USING MULCH ANCHORING TOOL OR 218 GALLONS PER ACRE (5 GAL/ 1000 SQ. FT.) OF EMULSIFIED ASPHALT ON FLAT AREAS. ON SLOPES 8 FEET OR HIGHER, USE 348 GALLONS PER ACRE (8 GAL/1000 SQ. FT.) FOR ANCHORING.

MAINTENANCE - INSPECT ALL SEEDED AREAS AND MAKE NEEDED REPAIRS, REPLACEMENTS AND RESEEDINGS.

TEMPORARY SEEDING NOTES

VEGETATIVE COVER IS NEEDED.

SEEDBED PREPARATION: LOOSEN UPPER THREE INCHES OF SOIL BY RAKING, DISKING OR OTHER ACCEPTABLE MEANS BEFORE SEEDING, IF NOT PREVIOUSLY LOOSENED.

SOIL AMENDMENTS: APPLY 600 LBS PER ACRE 10-10-10 FERTILIZER (14 LBS/1000 SQ. FT.)

SEEDING: FOR THE PERIODS MARCH 1 THRU APRIL 30, AND AUGUST 15 THRU NOVEMBER 15, SEED WITH 2 1/2 BUSHEL PER ACRE OF ANNUAL RYE (3.2 LBS/1000 SQ. FT.) FOR THE PERIOD OF MAY 1 THRU AUGUST 14, SEED WITH 3 LBS PER ACRE OF WEEPING LOVEGRASS (.07 LBS/1000 SQ. FT.) FOR THE PERIOD OF NOVEMBER 16 THRU FEBRUARY 28. PROTECT SITE BY APPLYING 2 TONS PER ACRE OF WELL ANCHORED STRAW MULCH AND SEED AS SOON AS POSSIBLE IN THE SPRING OR USE SOD.

MULCHING - APPLY 1 1/2 TO 2 TONS PER ACRE (70 TO 90 LBS /1000 SQ. FT.) OF UNROTTED SMALL GRAN STRAW IMMEDIATELY AFTER SEEDING. ANCHOR MULCH IMMEDIATELY AFTER APPLICATION USING MULCH ANCHORING TOOL OR 218 GALLONS PER ACRE (5 GAL /1000 SQ. FT. OF EMULSIFIED ASPHALT ON FLAT AREAS. ON SLOPES 8 FEET OR HIGHER, USE 348 GALLONS PER ACRE (8 GAL/1000 SQ. FT.) FOR ANCHORING.

	н 1917 - Элер Алар	FOREST CONSERV	ATION D
File Number: SDP-08-036	Project/Subdivision N	ame: The Hoffman P	roperty, I
Land Use: R-20	Subwatershed	On-site MD Grid N	On-site
	Number: 2131105A	(1): 13	(1):
Priority	% of Priority	Existing Forest	On-site
Disturbance w/l Total Disturbed Area (2): 0	Disturbance (3): 0	(Acs.) (4): 0.49	(Acs.):
On-site	Off-site Reforestation	On-site Afforestation	Off-site

On-site Reforestation (Acs.): 0

(Acs.): 0 (Acs.): 0

DATE

Total Acres in Easement: 0.23

Amount of fee-in- Cash Receipt No. Off-site Total Acres of % of Priority Area Amount of Surety w/I Total Easement: Posted: lieu: \$13,068.00 for fee (6): --Substormshed Priority Area w/l Number: --Total Easement: 0% 0%

Afforestation (Acs.) (1): -

APPLY TO GRADED OR CLEARED AREAS NOT SUBJECT TO IMMEDIATE FURTHER DISTURBANCE WHERE A PERMANENT LONG-LIVED VEGETATIVE COVER IS NEEDED.

SEEDBED PREPARATION: LOOSEN UPPER THREE INCHES OF SOIL BY RAKING, DISKING OR OTHER ACCEPTABLE MEANS BEFORE SEEDING, IF NOT PREVIOUSLY LOOSENED.

APPLY TO GRADED OR CLEARED AREAS LIKELY TO BE REDISTURBED WHERE A SHORT-TERM

REFER TO THE 1983 MARYLAND STANDARDS AND SPECIFICATIONS FOR SOIL EROSION AND SEDIMENT CONTROL FOR RATE AND METHODS NOT COVERED.

FOREST CONSERVATION DATA SUMMARY

(5): 0

ame: The Hoffman P	e: The Hoffman Property, Lot 3						
On-site MD Grid N	On-site MD Grid E	Net Tract Area	Total Site Disturbance (Acs.): 0.51				
(1): 13	(1):	(Acs.): 0.51					
Existing Forest	On-site Retention	Off-site Retention	Cleared Forest (Acs.) (4): 0.39				
(Acs.) (4): 0.49	(Acs.): 0.10	(Acs.) (5): 0					

Off-site MD Grid N Off-site MD Grid E (1): --

SEDIMENT AND EROSION CONTROL NOTES

- 1. A MINIMUM OF 48 HOURS NOTICE MUST BE GIVEN TO THE HOWARD COUNTY DEPARTMENT OF INSPECTIONS, LICENSES AND PERMITS, SEDIMENT CONTROL DIVISION PRIOR TO THE START OF ANY CONSTRUCTION (313-1855).
- 2. ALL VEGETATIVE AND STRUCTURAL PRACTICES ARE TO BE INSTALLED ACCORDING TO THE PROVISIONS OF THIS PLAN AND ARE TO BE INCONFORMANCE WITH THE MOST CURRENT "MD STANDARDS AND SPECIFICATIONS FOR SOIL EROSION AND SEDIMENT CONTROL", AND REVISIONS HERETO.

3. FOLLOWING THE INITIAL SOIL DISTURBANCE OR REDISTURBANCE, PERMANENT OR TEMPORARY STABILIZATION SHALL BE COMPLETE WITHIN: A) SEVEN (7) CALENDAR DAYS FOR ALL PERIMETER SEDIMENT CONTROL STRUCTURES, DIKES, PERIMETER SLOPES AND ALL SLOPES GREATER THAN 3:1, B) 14 DAYS AS TO ALL OTHER DISTURBED OR GRADED AREAS ON THE PROJECT SITE.

4. ALL SEDIMENT TRAPS/BASINS SHOWN MUST BE FENCED AND WARNING SIGNS POSTED AROUND THEIR PERIMETER IN ACCORDANCE WITH VOL. 1, CHAPTER 12, OF THE HOWARD COUNTY DESIGN MANUAL, STORM DRAINAGE

5. ALL DISTURBED AREAS MUST BE STABILIZED WITHIN THE TIME PERIOD SPECIFIED ABOVE IN ACCORDANCE WITH THE MOST CURRENT MARYLAND STANDARDS AND SPECIFICATIONS FOR SOIL AND SEDIMENT CONTROL FOR PERMANENT SEEDINGS (SEC. 51), SOD (SEC. 54), TEMPORARY SEEDING (SEC. 50), AND MULCHING (SEC. 52). TEMPORARY STAB ILIZATION WITH MULCH ALONE CAN ONLY BE DONE WHEN RECOMMENDED SEEDING DATES DO NOT ALLOW FOR PROPER GERMINATION AND ESTABLISHMENT OF GRASSES.

6. ALL SEDIMENT CONTROL STRUCTURES ARE TO REMAIN IN PLACE AND ARE TO BE MAINTAINED IN OPERATIVE CONDITION UNTILL PERMISSION FOR THEIR REMOVAL HAS BEEN OBTAINED FROM THE HOWARD COUNTY SEDIMENT CONTROL INSPECTOR.

7.	SITE ANALYSIS:	
	TOTAL AREA OF THE SITE:	0.59 ACRES
	AREA DISTRUBED:	0.57 ACRES
	AREA TO BE ROOFED OR PAVED:	0.07 ACRES
	AREA TO BE VEGETATIVELY STABILIZED:	0.52 ACRES
	TOTAL CUT:	150 CU. YDS.
	TOTAL FILL:	N/A CU, YDS.
	OFFSITE WASTE/BORROW AREA LOCATION: APPROVED	HOWARD COUNTY SITE
	TOTAL AMOUNT OF SILT FENCE:	400 LF
	TOTAL AMOUNT OF SUPER SILT FENCE:	N/A LF
	TOTAL AMOUNT OF SUPER DIVERSION FENCE:	288 LF
	TOTAL AMOUNT OF EARTH DIKE:	N/A LF

232 LF

8. ANY SEDIMENT CONTROL PRACTICE WHICH IS DISTURBED BY GRADING ACTIVITY FOR PLACEMENT OF UTILITIES MUST BE REPAIRED ON THE SAME DAY OF DISTURBANCE

TOTAL AMOUNT OF EROSION CONTROL MATTING:

9. ADDITIONAL SEDIMENT CONTROLS MUST BE PROVIDED IF DEEMED NECESSARY BY THE HOWARD COUNTY DEPT. OF PUBLIC WORKS SEDIMENT CONTROL INSPECTOR.

10. ON ALL SITES, DISTURBED AREAS IN EXCESS OF 2 ACRES, APPROVAL OF THE INSPECTION AGENCY SHALL BE REQUESTED UPON COMPLETION OF INSTALLATION OF PERIMETER EROSION AND SEDIMENT CONTROLS, BUT BEOFRE PROCEEDING WITH ANY OTHER EARTH DISTURBANCE OR GRADING. OTHER BUILDING OR GRADING INSPECTION APPROVALS MAY NOT BE AUTHORIZED UNTIL THIS INITIAL APPROVAL BY THE INSPECTION AGENCY IS MADE.

11. TRENCHES FOR THE CONSTRUCTION OF UTILITIES IS LIMITED TO THREE PIPE LENGTHS OR THAT WHICH CAN BE BACKFILLED AND STABILIZED WITHIN ONE WORKING DAY, WHICHEVER IS SHORTER.

12. WITH THE APPROVAL OF THE SEDIMENT CONTROL INSPECTOR, MINOR FIELD ADJUSTMENTS CAN AND WILL BE MADE TO INSURE THE CONTROL OF ANY SEDIMENT. CHANGES IN THE SEDIMENT CONTROL PRACTICES REQUIRE PRIOR APPROVAL OF THE SEDIMENT CONTROL INSPECTOR AND THE HOWARD COUNTY SOIL CONSERVATION DISTRICT.

13. ANY CHANGE TO THE GRADING PROPOSED ON THIS PLAN REQUIRES RE-SUBMISSION TO HOWARD COUNTY SOIL CONSERVATION DISTRICT FOR APPROVAL.

14. ANY VARIATION FROM THE SEQUENCE OF OPERATIONS STATED ON T HIS PLAN REQUIRES THE APPROVAL OF THE SEDIMENT CONTROL INSPECTOR AND THE HOWARD COUNTY SOIL CONSERVATI ON DISTRICT PRIOR TO THE INITIATION OF THE CHANGE.

15. AT THE END OF EACH WORK DAY ALL SEDIMENT CONTROL PRACTICE WILL BE INSPECTED AND LEFT IN THE OPERATIONAL CONDITION.

16. ALL SEDIMENT AND EROSION CONTROL SHALL BE IN ACCORDANCE WITH THE AGREEMENT MADE BETWEEN COLUMBIA ASSOCIATION AND HSCD AND AS AMENDED 8/1/ 90.

17. THE DEVELOPER IS RESPONSIBLE FOR THE ACQUISITION OF ALL EASEMENTS, RIGHTS, AND/OR RIGHTS-OF-WAYS THAT MAY BE REQUIRED FOR THE SEDIMENT AND EROSION CONTROL PRACTICES, STORMWATER MANAGEMENT PRACTICES AND THE DISCHARGE OF STORMWATER ONTO OR ACROSS ADJACENT OR DOWNSTREAM PROPERTIES INCLUDED IN THIS PLAN. HE IS ALSO RESPONSIBLE FOR THE ACQUISITION OF ALL EASEMENTS, RIGHTS AND/OR RIGHTS-OF-WAYS THAT MAY BE REQUIRED FOR GRADING AND/OR WORK ON ADJACENT PROPERTIES INCLUDED IN THIS PLAN.

18. THE SEDIMENT CONTROL APPROVALS ON THIS PLAN EXTEND ONLY TO AREAS AND PRACTICES IDENTIFIED AS PROPOSED WORK AND SHALL APPLY AS IF SHOWN ON ALL PLANS.

19. THE APPROVAL OF THE PLAN FOR SEDIMENT AND EROSION CONTROL DOES NOT RELIEVE THE COUNTY REQUIREMENTS PERTAINING TO ENVIRONMENTAL ISSUES. IT IS THE RESPONSIBILITY OF THE CONTRACTOR TO IDENTIFY THE SPOIL/BORROW SITE AND NOTIFY AND GAIN APPROVAL FROM TEH SEDIMENT CONTROL INSPECTOR OF THE SITE AND IT'S GRADING NUMBER AT THE TIME FO CONSTRUCTION.

				-	• • • • • • • • • • • • • • • • • • •		
					OWNER/DEVELOPER:	SCALE: GRAPHIC SCALE 1"=30"	SEDIMENT CONTROL PLAN
				A CONTRACT OF A	CARRIGAN HOMES, INC. 9812 CAITLINS COURT	10' 0' 30'	LOT 3, HOFFMAN PROPERTY
				MIALLA	ELLICOTT CITY, MD 21042 (410) 465-7755	DRAWN BY: KG/DW	LOT 3 - DEED #10806/454 / PLAT #18814
			Group, Inc. ENGINEERS • ARCHITECTS • PLANNERS	Mar Nen		CHECKED BY: KH/RN	SINGLE FAMILY DETACHED HOMES PLANS PREPARED FOR:
		· · · · · · · · · · · · · · · · · · ·	7164 Columbia Gateway Drive, Suite 205 Columbia, Maryland 21046	KAPP P.	BUILDER: CARRIGAN HOMES, INC.	DATE: 05/13/08	Carrigan Homes
NO. DESCRIPTION	BY	DATE	Phone (410) 312-0966, Fax. (410) 312-0897		9812 CAITLINS COURT ELLICOTT CITY, MD 21042	JOB NO. M3997.00	FINAL PLAN APPROVAL DATE: 2/05/07 TAX MAP 18 GRID 13 PARCEL 50
REVISIONS	······ I	<u> </u>		5/13/08	(410) 465-7755	SHEET NO. 2 OF 3	ELECTION DISTRICT NO. 2 HOWARD COUNTY, MARYLAND
				· · · · · · · · · · · · · · · · · · ·			SDP-08-036

SEQUENCE	OF CONSTRUCTION	

1. OBTAIN ALL NECESSARY PERMITS AND HAVE ALL

EXISTING UTILITIES MARKED IN THE FIELD. 2. SCHEDULE AND ATTEND A PRE-CONSTRUCTION MEETING WITH THE ASSIGNED COUNTY INSPECTOR AND RESOLVE ALL SITE RELATED ISSUES.

INSTALL STABILIZED CONSTRUCTION ENTRANCE AS SHOWN AND SUPER SILT FENCE AND OBTAIN INSPECTOR

APPROVAL OF INSTALLATION BEFORE PROCEEDING. 4. SEE DUST CONTROL SPECIFICATIONS ON SHT 3 PRIOR TO BEGINNING GRADING OPPERATIONS. CLEAR AND GRUB AREAS TO BE GRADED AND BEGIN GRADING OPERATIONS. MAINTAIN ALL SEDIMENT CONTROL DEVICES

	AS NECESS	 			
5.	AS ROUGH		BEGIN	UTILITY AND	

- BUILDING CONSTRUCTION. UPON COMPLETION OF WORK IN A GIVEN AREA,
- STABILIZE AREA IMMEDIATELY. UPON COMPLETION OF BUILDING CONSTRUCTION AND REMOVAL OF ALL HEAVY EQUIPMENT FROM SITE. INSTALL SURFACE COURSE PAVING.

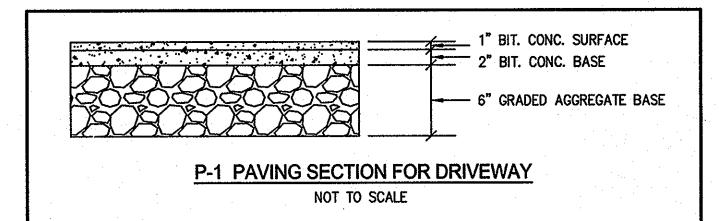
UPON COMPLETION OF ALL WORK, STABILIZE ALL 8. REMAINING AREAS. UPON COMPLETE STABILIZATION OF ALL AREAS, INSTALL INFILTRATION TRENCH AND REMOVE SEDIMENT CONTROL DEVICES ONLY UPON APPROVAL OF THE COUNTY INSPECTOR.

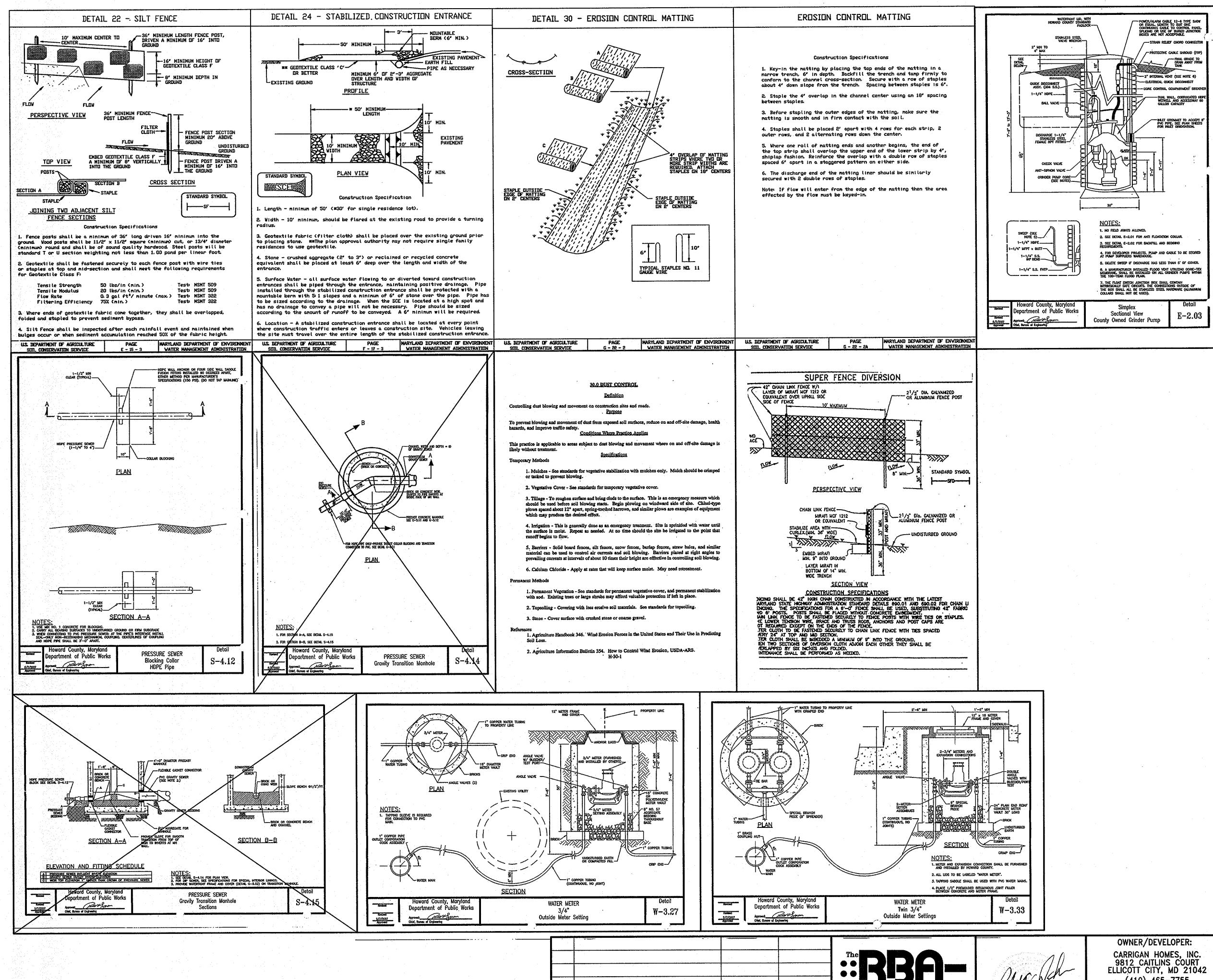
	110
4 WEEKS	5
1 DAY	
3 DAYS	
2 WEEKS	\$
	· · · ·
16 WEEK	S
1 DAY	
1 DAY	
	·

----1 WEEK

SCHEDULE A - PERIMETER LANDSCAPE EDGE

Category	Adjacent to Roadways	Adjacent to Perimeter Properties	Adjacent to Perimeter Properties
Landscape Edge Type/ Perimeter	N/A	Type A / 1	Type A / 2
Linear Feet of Roadway Frontage / Perimeter	-	106'	475'
Credit for Existing Vegetation/L.F.	-	*Yes /106'	*NO/475'
Credit for Wall, Fence or Berm	-	-	-
Number of Plants Required			
Shade Trees (1/60 LF) Evergreen Trees Shrubs		0 0 0	0 0 0
Number of Plants Provided			
Shade Trees Evergreen Trees Other Trees (2:1 substitution) Shrubs (10:1 substitution) *Existing Trees to remain (Describe plant substitutions credits below it needed.)		0 0 0 0 0	0 0 0 0





OPERITYSHTS/Hoffman Lot 3 St

.

DESCRIPTION REVISIONS

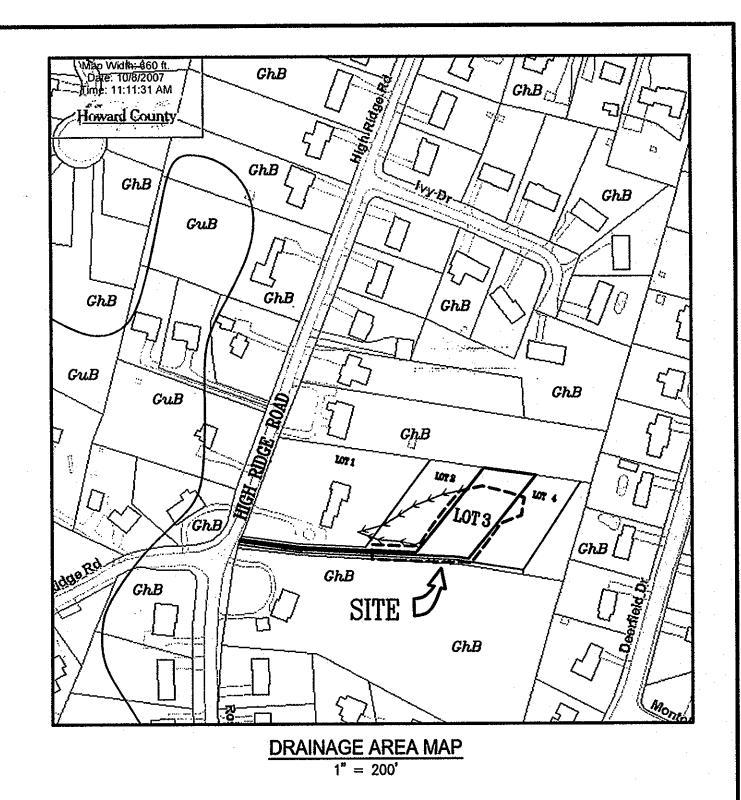
NO.

Group, Finc. ENGINEERS • ARCHITECTS • PLANNERS 7164 Columbia Gateway Drive, Suite 205 Columbia, Maryland 21046 Phone (410) 312-0866, Fax. (410) 312-0897

DATE

BY

5/13/08



THIS DEVELOPMENT PLAN IS APPROVED FOR SOIL ERSION AND SEDIMENT CONTROL BY HOWARD SOIL CONSERVATION DISTRICT		
HOWARD SCD	DATE	
APPROVED: DEPARTMENT OF PLANN	NING AND ZONING	
Olo Denne	5/20/2 e	
CHIEF, DEVELOPMENT ENGINEERING DIVISION AW	DATE	
CHIEF, DIVISION OF LAND DEVELOPMENT	- <u>S'29/00</u> MW DATE	
Jand de-ush	6/2/07	
DIRECTOR	DATE	

OWNER/DEVELOPER: CARRIGAN HOMES, INC. 9812 CAITLINS COURT ELLICOTT CITY, MD 21042 (410) 465-7755	SCALE:	GRAPHIC SCALE 1"=30" 0' 30'	DETAILS LOT 3, HOFFMAN PROPERTY
	DRAWN BY:	KG/DW	LOT 3 - DEED #10806/454 / PLAT #18814 SINGLE FAMILY DETACHED HOMES
BUILDER: CARRIGAN HOMES, INC. 9812 CAITLINS COURT ELLICOTT CITY, MD 21042 (410) 465-7755	CHECKED BY:	KH/RN	PLANS PREPARED FOR: Carrigan Homes
	DATE: JOB NO.	05/13/08 M3997.00	FINAL PLAN APPROVAL DATE: 2/05/07 TAX MAP 18 GRID 13 PARCEL 50
	SHEET NO.	3 OF 3	ELECTION DISTRICT NO. 2 HOWARD COUNTY, MARYLAND

SDP 08 036