ROADWAYS, STORM DRAINS AND STORMWATER MANAGEMENT

SHEET INDEX			
NO	DESCRIPTION		
1	TITLE SHEET		
2	PLAN AND PROFILE OF RIVER RUN STA. 4+00 - STA. 15+00		
3	PLAN AND PROFILE OF RIVER RUN STA. 15+00 - STA. 27+00		
4	PLAN AND PROFILE OF RIVER RUN STA. 27+00 - END		
5	PLAN AND PROFILE OF GLEAMING SAND CHASE AND RANGING HILLS GATE		
6	PLAN AND PROFILE OF RISING WAVES WAY		
7	PLAN AND PROFILE OF OCEAN SHORE LANE		
8	PLAN AND PROFILE OF EARLY LILY ROW AND FOLDED LEAF SQUARE		
9	PLAN AND PROFILE OF SUNDOWN TRAIL STA. 0+00 - STA. 9+00		
10	PLAN AND PROFILE OF SUNDOWN TRAIL STA. 9+00 - END		
11	PLAN AND PROFILE OF DISTANT MELODY PLACE & EVENSONG MEWS		
12	DETAIL SHEET		
13	DRAINAGE AREA MAP		
14	GRADING AND SEDIMENT CONTROL PLAN		
15	GRADING AND SEDIMENT CONTROL PLAN		
16	GRADING AND SEDIMENT CONTROL PLAN		
17	GRADING AND SEDIMENT CONTROL PLAN		
18	STORM DRAIN PROFILES		
19	STORM DRAIN PROFILES		
20	STORM DRAIN PROFILES		
21	SEDIMENT CONTROL DETAILS AND NOTES		

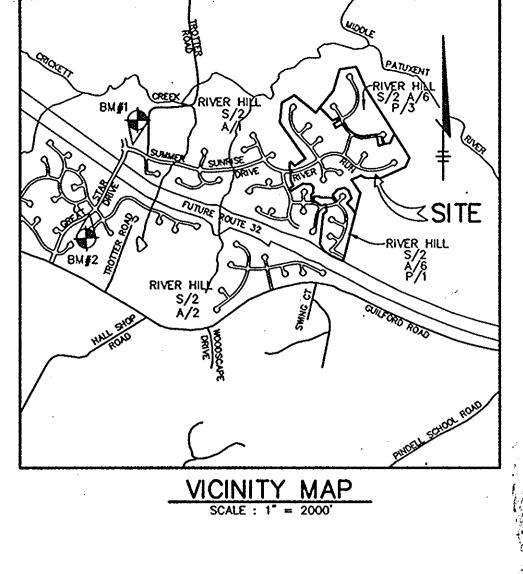
VIIIAGE OF RIVER SECTION 2 AREA 6 PHASE 2

LOTS 67 - 200 5th ELECTION DISTRICT HOWARD COUNTY, MARYLAND

THE HOWARD RESEARCH AND

L. 1535, F. 193

DEVELOPMENT CORPORATION



BENCHMARKS

BM#1 RAILROAD SPIKE IN POLE #525680 TRÖTTER ROAD ELEV. 393.27 N 496697.02 E 822026.81

RAILROAD SPIKE IN POPLAR ELEV. 438.92

N 495551.90 E 820727.80

APPROVED: HOWARD COUNTY DEPARTMENT OF PUBLIC TITLE BIO-RETENTION AREAS OPERATION AND MAINTENANCE GUIDELINES FOR COLUMBIA ASSOC AUGUAL MAINTENANCE OF PLANT MATERIAL, MULCH LAYER AND BOIL LAYER SCHEDULE OF PLANT INSPECTION WILL BE TWICE A YEAR IN GERING AND FALL

- STREET LIGHT PLACEMENT AND THE TYPE OF FIXTURE AND POLE SHALL BE IN ACCORDANCE WITH THE HOWARD COUNTY DESIGN MANUAL, VOLUME B (1993) AND AS MODIFIED BY "GUIDELINES FOR STREET LIGHTS IN RESIDENTIAL DEVELOPMENTS, (JUNE 1993)."
- MICH IS BASED UPON THE MARYLAND STATE PLANE COORDINATE SYSTEM, HOWARD COUNTY
- 8. WATER IS PUBLIC, CONTRACT NO. TO BE ASSIGNED

SECILIENT CONTROL PROFILES AND DETAILS

- 9. SEWER IS PUBLIC. SEWER DRAINAGE AREA: MODILE PATUXENT CONTRACT NO. TO BE ASSIGNED
- STORMWATER MANAGEMENT QUANTITY CONTROL IS PROMOED BY THE MO RTE 32 STREAM CROSSINGS. WATER QUALITY IS PROMOED BY PUBLICLY OWNED DIORCITENTION AREAS. COLUMBIA ASSOCIATION WILL PROVIDE ROUTING MAINTENANCE OF MOUNTS FROM AN FORMAL CONTROL OF PROVIDED BY HOWARD COUNTY. SEE THIS SHEET FOR 0 &M GUIDEUNES. APPROXIMATE LOCATION OF EXISTING UTILITIES ARE SHOWN. THE CONTRACTOR SHALL TAKE ALL NECCESSARY PRECAUTIONS TO PROTECT THE EDISTING UTILITIES AND MAINTAN UNINTERRUPTED SERVICE. ANY DAMAGE INCURRED DUE TO CONTRACTOR'S OPERATION SHALL BE REPAIRED INVEDIATELY AT THE CONTRACTOR'S EXPENSE. EXISTING UTILITIES ARE SHOWN BASED ON THE BEST AVAILABLE INFORMATION.
- 12. THERE IS NO 100- YEAR FLOODPLAIN AFFECTING THIS PROJECT.
- WETLANDS DELINEATION FOR THIS PROJECT WAS PREPARED BY GEO-TECHNOLOGY ASSOCIATES INC. AND WAS APPROVED BY ARMY CORPS OF ENGINEERS ON 9-20-93.
- 14. THE TRAFFIC STUDY FOR THIS PROJECT WAS PREPARED BY GOROVE/SLADE ASSOCIATES AND WAS APPROVED UNDER S-91-03 ON 12-17-91.
- 15. THE NOISE STUDY FOR THIS PROJECT WAS PREPARED BY STAJANO ENGINEERING, INC. AND WAS APPROVED UNDER P-92-13 AND P-92-15 ON 6-26-92 AND 1-6-93 RESPECTIVELY.
- 16. THE GEOTECHNICAL STUDIES FOR THIS PROJECT WERE PREPARED BY
- 17. THE BOUNDARY SURVEY FOR THIS PROJECT WAS PREPARED BY KO, INC. DATED AUGUST 28, 1991.
- 18. SUBJECT PROPERTY ZONED (NEW TOWN) PER 10-18-93 COMPREHENSIVE ZONING PLAN.
- 19. ALL ELEVATIONS SHOWN ARE BASED ON THE U.S.C. AND G.S. MEAN SEA LEVEL DATUM, 1929. 20. SEE DEPARTMENT OF PLANNING AND ZONING FILE NO'S. S-91-03, P-95-17, F-96-98
- THE CONTRACTOR SHALL TEST PIT EXISTING UTILITIES AT LEAST (5) DAYS BEFORE STARTING WORK SHOWN ON THESE DRAWNOS.
- 22. CONTRACTOR IS SOLELY RESPONSIBLE FOR CONSTRUCTION MEANS, METHODS, TECHNOMES, SEQUENCES, PROCEDURES, AND SAFETY PRECAUTIONS AND PROGRAMS. 23. PIPE SHALL NOT BE INSTALLED BY THE CONTRACTOR UNTIL THE LENGTH CALLED FOR AT EACH STATION HAS BEEN APPROVED BY THE ENGINEER IN THE FELD.
- 24. NO PIPE SHALL BE LAID UNTIL UNES OF EXCAVATION HAVE BEEN BROUGHT WITHIN 6* OF FINISHED GRADE.
- 25. ALL STORM DRAIN PIPE BEDDING SHALL BE CLASS 'C' AS SHOWN IN FIG. 11.4, YOU'VE 1 OF HOWARD COUNTY DESIGN MANUAL URLESS OTHERWISE NOTED.
- 26. ALL INLETS SHALL BE CONSTRUCTED IN ACCORDANCE WITH HOWARD COUNTY STANDARDS. 27. ALL PIPE ELEVATIONS SHOWN ARE INVERT OF ELEVATIONS.
- 28. STORM DRA'N TRENCHES WITCH ROAD RIGHT OF WAY SHALL BE BACKFILLED AND COMPACTED IN ACCORDANCE WITH THE HOWARD COUNTY DESIGN MANUAL, VOLUME IV, L.O., STANDARD SPECIFICATIONS AND DETAILS FOR CONSTRUCTION, LATEST AMENOMENTS.
- 29. PROFILES STATIONS SHALL BE ADJUSTED AS NECESSARY TO CONFORM TO PLAN DIVENSIONS.
- 30. DESIGNED TRAFFIC SPEED IN ACCORDANCE WITH THE HOWARD COUNTY DESIGN MANUAL : ALL 50' RIGHT OF WAYS ALL 60' RIGHT OF WAYS
- ALL FILL AREAS WITHIN ROADWAY AND UNDER STRUCTURES TO BE COMPACTED TO A MINIMUM OF 95% COMPACTION OF AASHTO TIBO.
- 32. ALL STREET CURB RETURNS SHALL HAVE 25' RADA UNLESS OTHERWISE NOTED. 33. ALL STREET LIGHTS SHALL BE LOCATED BETWEEN 2'-0" AND 4'-0" BEHIND FACE OF CURB.
- 34. STREET TREES (333) THE LOCATION, TYPE AND NUMBER OF TREES SHOWN ON THIS PLAN ARE TENTATIVE AND ARE USED FOR BOND PURPOSES ONLY. THE FINAL LOCATION AND VARIETY OF TREES MAY VARY TO ACCOMMONATE FIELD CONDITIONS INCLUDING 20' CLEARANCE OF ANY STREET LIGHT AND BUILDERS LANDSCAPE PROGRAMS. BOND RELEASE IS CONTINGENT UPON SECTION 15.131 OF THE HOWARD COUNTY SUBDIVISION REGULATIONS, AS APPROVED BY THE DEPARTMENT OF PLANKING AND ZONING.
- 35. PERIMETER LANDSCAPING REQUIREMENTS WILL BE FULFILLED VIA THE RETENTION OF EXISTING TREES ON THE SITE OR ON THE ADJACENT MIDDLE PATUXENT ENVIRONMENTAL AREA.

FUTURE VRH 2/6 PROPERTY OF THE HOWARD RESEARCH AND DEVELOPMENT CORPORATION \$01°27'52°W~ 153.66' EVENSONG MEWS **COLUMBIA** VILLAGE OF RIVER HILL SECTION 2 AREA 1 149.81 LOTS 1 THRU 130 PLAT NO. 10846 N 824800 PROPERTY OF VILLAGE OF RIVER HILL W.R. GRACE & COMPANY L. 273, FOLIO 186 SECTION 2 AREA 2 WAVING LOTS 128 THRU 236 & 240 THRU 241 ZONED PEC PLAT NO. 10941 -NOT INCLUDED IN THIS PHASE STATE ROADS COMMISSION L. 455, FOUO 417 ZONED PEC .

16 REQUIRED. MAINTENANCE OF MULCH AND BOIL IS LIMITED TO CORRECTING AREAS OF EROSION OR WASH OUT. ANY MULCH REPLACEMENT SHALL BE DONE in the spring. Plant waterial shall be checked for disease and insect INFESTATION AND WAINTENANCE WILL ADDRESS DEAD MATERIAL AND PRUNING!

THIS INSPECTION WILL INCLUDE REMOVAL OF DEAD AND DISEASED VEGETATION CONSIDERED BEYOND TREATMENT, TREATMENT OF ALL DISEASED TREES AND SHRUSS "XUO REPLACEMENT OF ALL DEFICIENT STAKES AND WIRES."

MULCH SHALL BE INSPECTED EACH SPRING, REMOVE PREVIOUS MULCH LATER. before applying new layer once every 2 to 3 years.

. SOIL EPPORO OF CONTROL OF CONTR OF ONCE A MONTH AND AFTER HEAVY STORMS.

CHIEF, BUREAU OF HIGHWAYS #3 HOWARD COUNTY DEPARTMENT OF PLANNING CHIEF. DIVISION OF LAND DEVELOPMENT AND RESEARCH MUSaumen CHIEF. DEVELOPMENT ENGINÉERING DIVISION LON STAD REVISION OWNER / DEVELOPER THE HOWARD RESEARCH AND DEVELOPMENT CORPORATION THE ROUSE BUILDING 10275 LITTLE PATUXENT PARKWAY COLUMBIA, MARYLAND 21044

AS BUILT CERTIFICATE

VILLAGE OF RIVER HILL SECTION 2 AREA 6 PHASE 2 LOTS 67 THRU 200

AREA TAX MAP 35 BLOCKS 15 & 21 ZONED NEW TOWN PART OF PARCEL 70 5th ELECTION DISTRICT HOWARD COUNTY, MARYLAND

TITLE SHEET

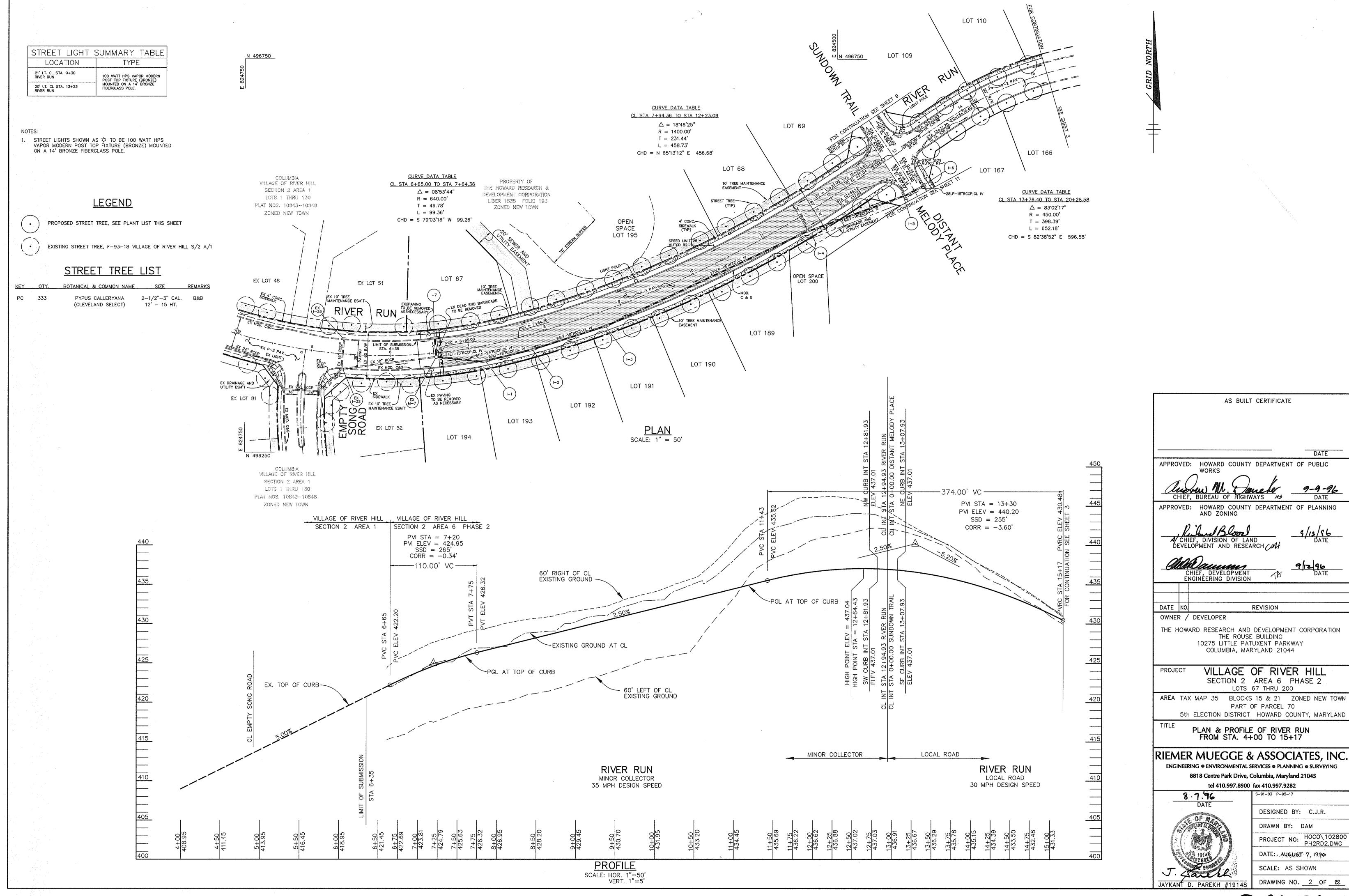
RIEMER MUEGGE & ASSOCIATES, INC ENGINEERING ● ENVIRONMENTAL SERVICES ● PLANNING ● SURVEYING 8818 Centre Park Drive, Columbia, Maryland 21045

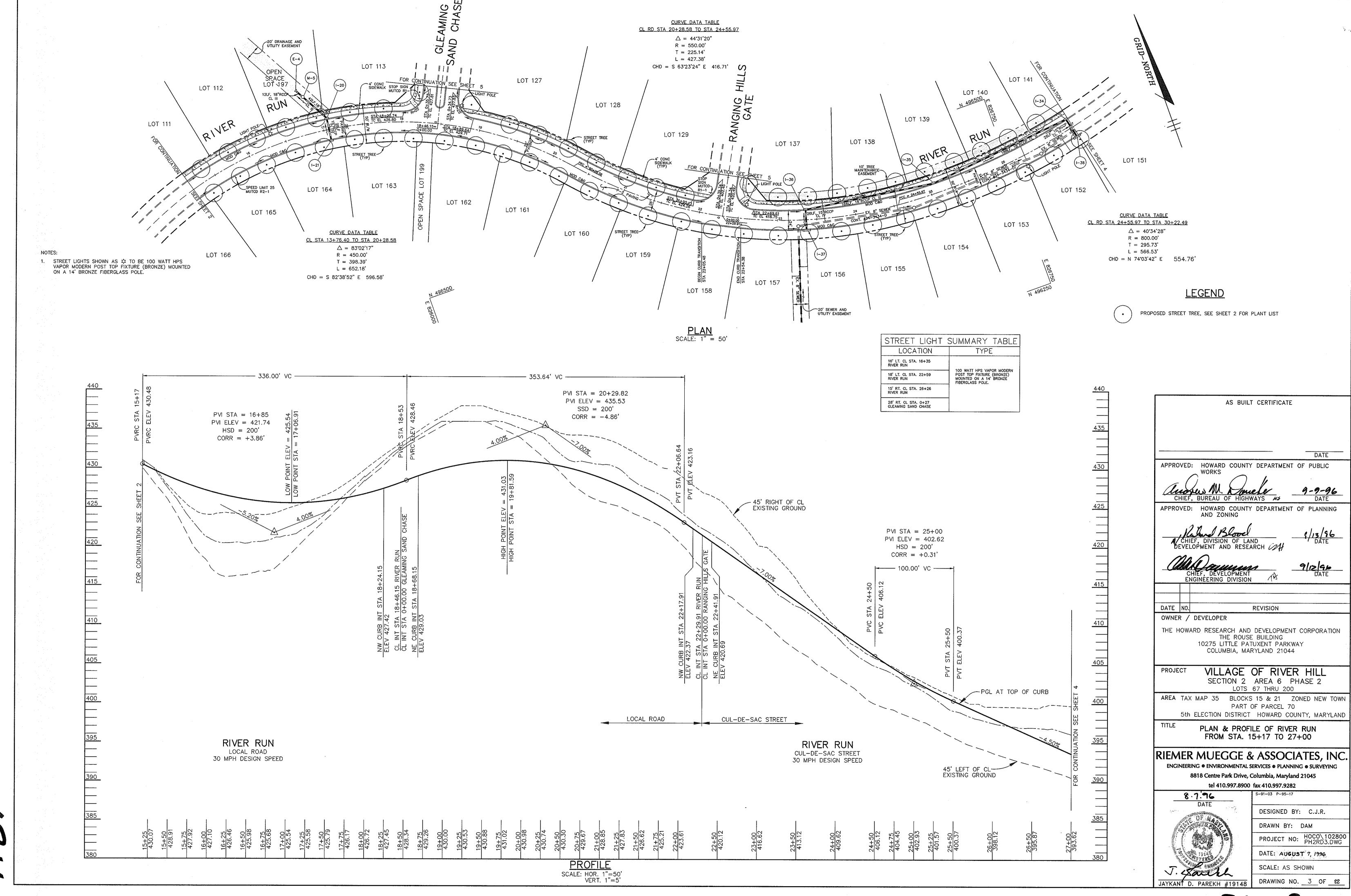
tel 410.997.8900 fax 410.997.9282

DESIGNED BY: C.J.R. PROJECT NO: HOCO 10280 PH2RD1.DWG DATE: AUGUST 7, 1996

SCALE: AS SHOWN

DRAWING NO. 1 OF 22





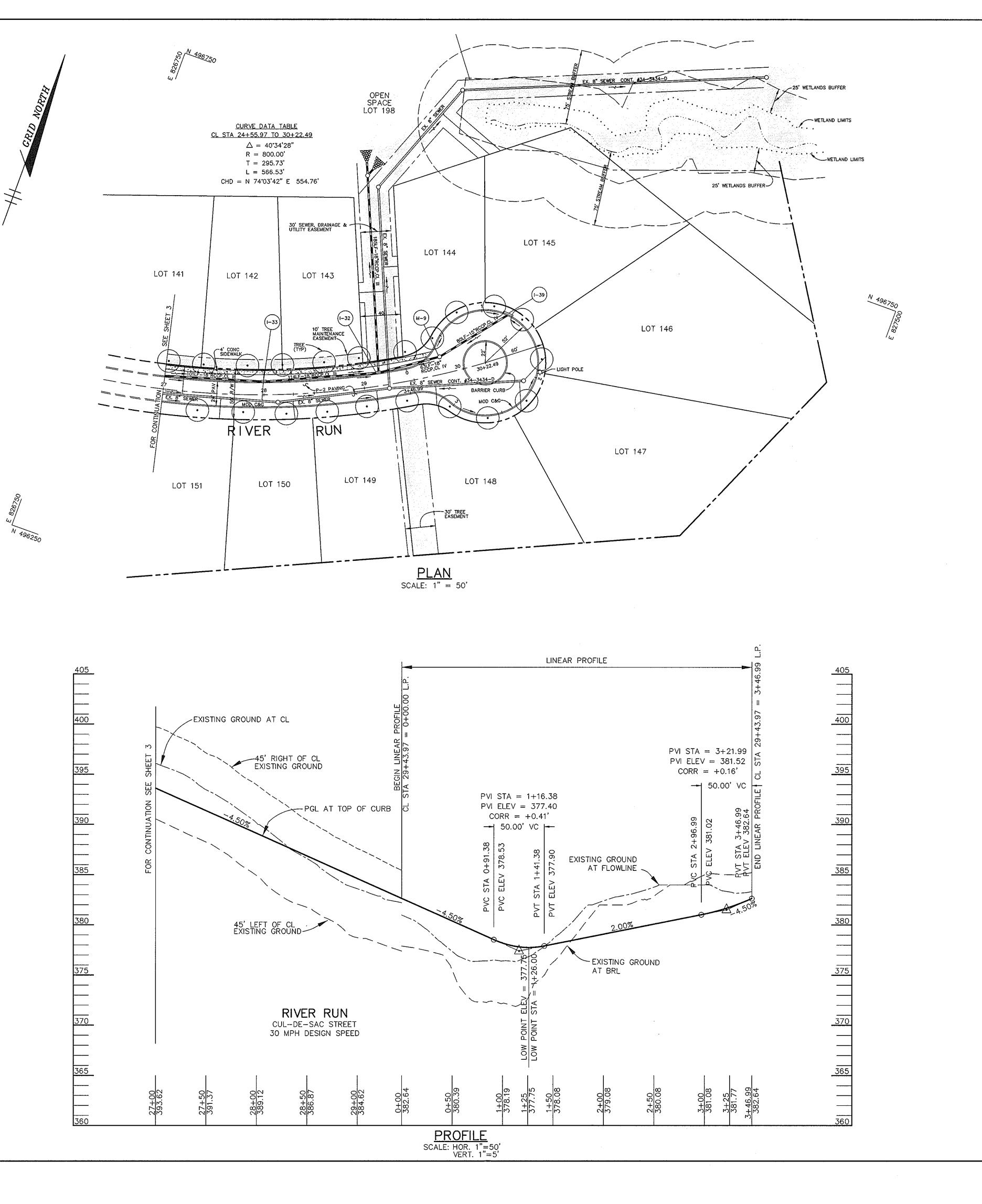
STREET LIGHT	SUMMARY TABLE
LOCATION	TYPE
3' LT. LP STA. 1+94 RIVER RUN	100 WATT HPS VAPOR MODERN POST TOP FIXTURE (BRONZE) MOUNTED ON A 14' BRONZE FIBERGLASS POLE.

NOTES:

1. STREET LIGHTS SHOWN AS \$\phi\$ TO BE 100 WATT HPS VAPOR MODERN POST TOP FIXTURE (BRONZE) MOUNTED ON A 14' BRONZE FIBERGLASS POLE.

LEGEND

PROPOSED STREET TREE, SEE SHEET 2 FOR PLANT LIST



AS BUILT CERTIFICATE APPROVED: HOWARD COUNTY DEPARTMENT OF PUBLIC APPROVED: HOWARD COUNTY DEPARTMENT OF PLANNING AND ZONING 9/13/96 DATE A/CHIEF, DIVISION OF LAND DEVELOPMENT AND RESEARCH CHIEF, DEVELOPMENT ENGINEERING DIVISION DATE NO. REVISION OWNER / DEVELOPER THE HOWARD RESEARCH AND DEVELOPMENT CORPORATION
THE ROUSE BUILDING
10275 LITTLE PATUXENT PARKWAY
COLUMBIA, MARYLAND 21044 VILLAGE OF RIVER HILL SECTION 2 AREA 6 PHASE 2 LOTS 67 THRU 200 AREA TAX MAP 35 BLOCKS 15 & 21 ZONED NEW TOWN PART OF PARCEL 70 5th ELECTION DISTRICT HOWARD COUNTY, MARYLAND PLAN & PROFILE OF RIVER RUN FROM STA. 27+00 TO END RIEMER MUEGGE & ASSOCIATES, INC. ENGINEERING • ENVIRONMENTAL SERVICES • PLANNING • SURVEYING 8818 Centre Park Drive, Columbia, Maryland 21045

DESIGNED BY: C.J.R.

DATE: AUGUST 7, 1996

SCALE: AS SHOWN

PROJECT NO: HOCO\102800 PH2RD4.DWG

DRAWING NO. 4 OF 22

DRAWN BY: DAM

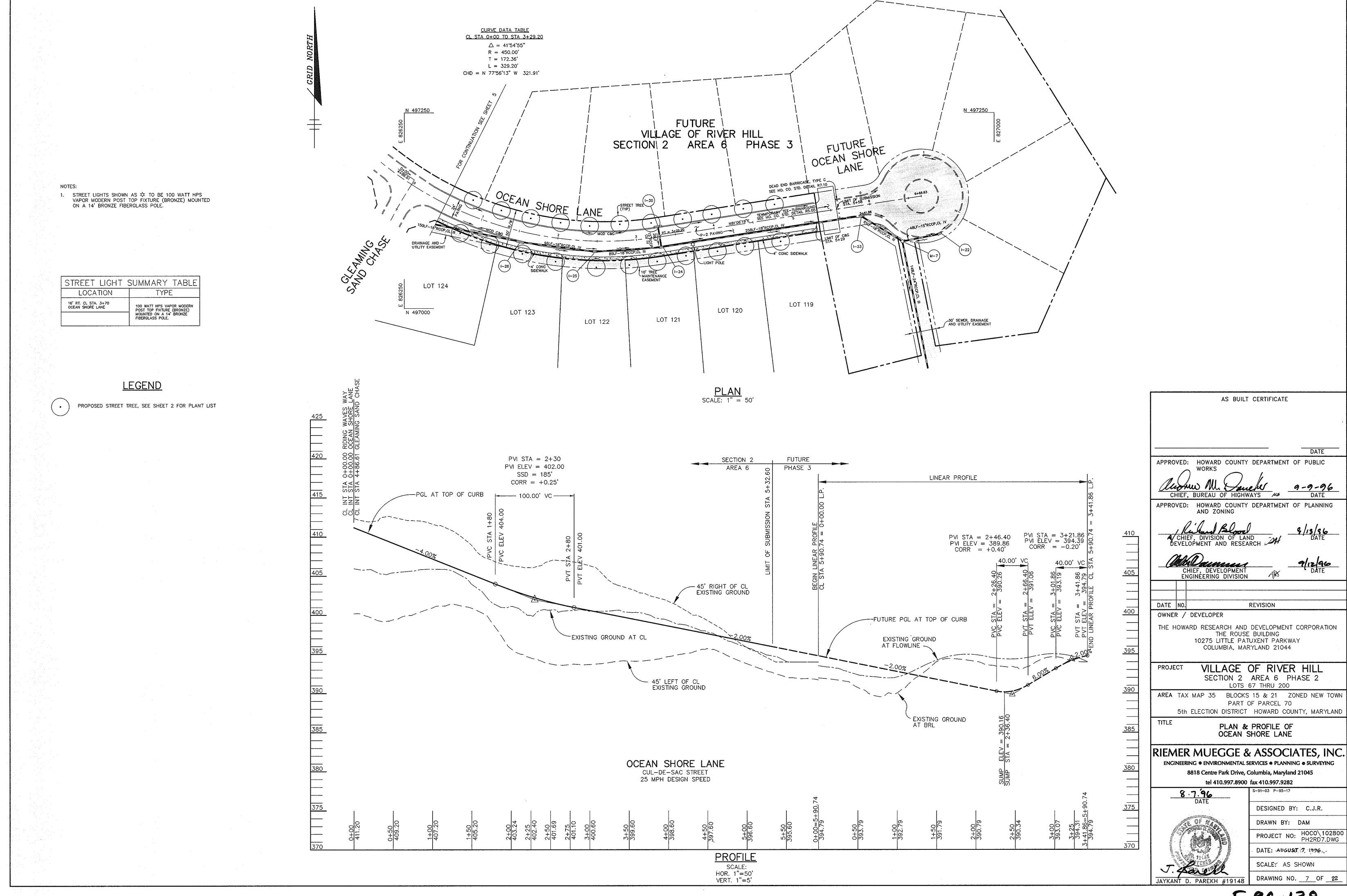
tel 410.997.8900 fax 410.997.9282

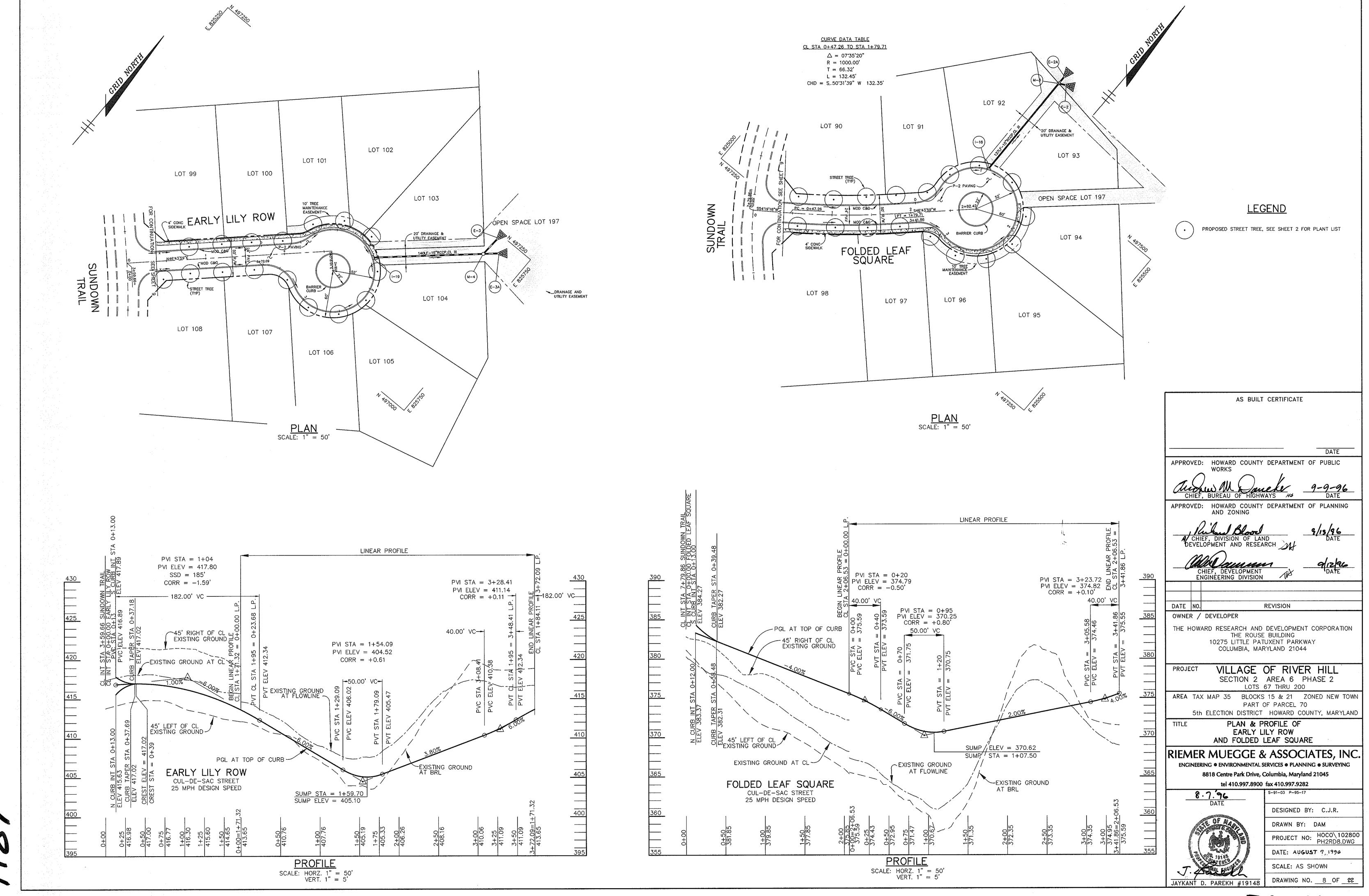
8.7.96

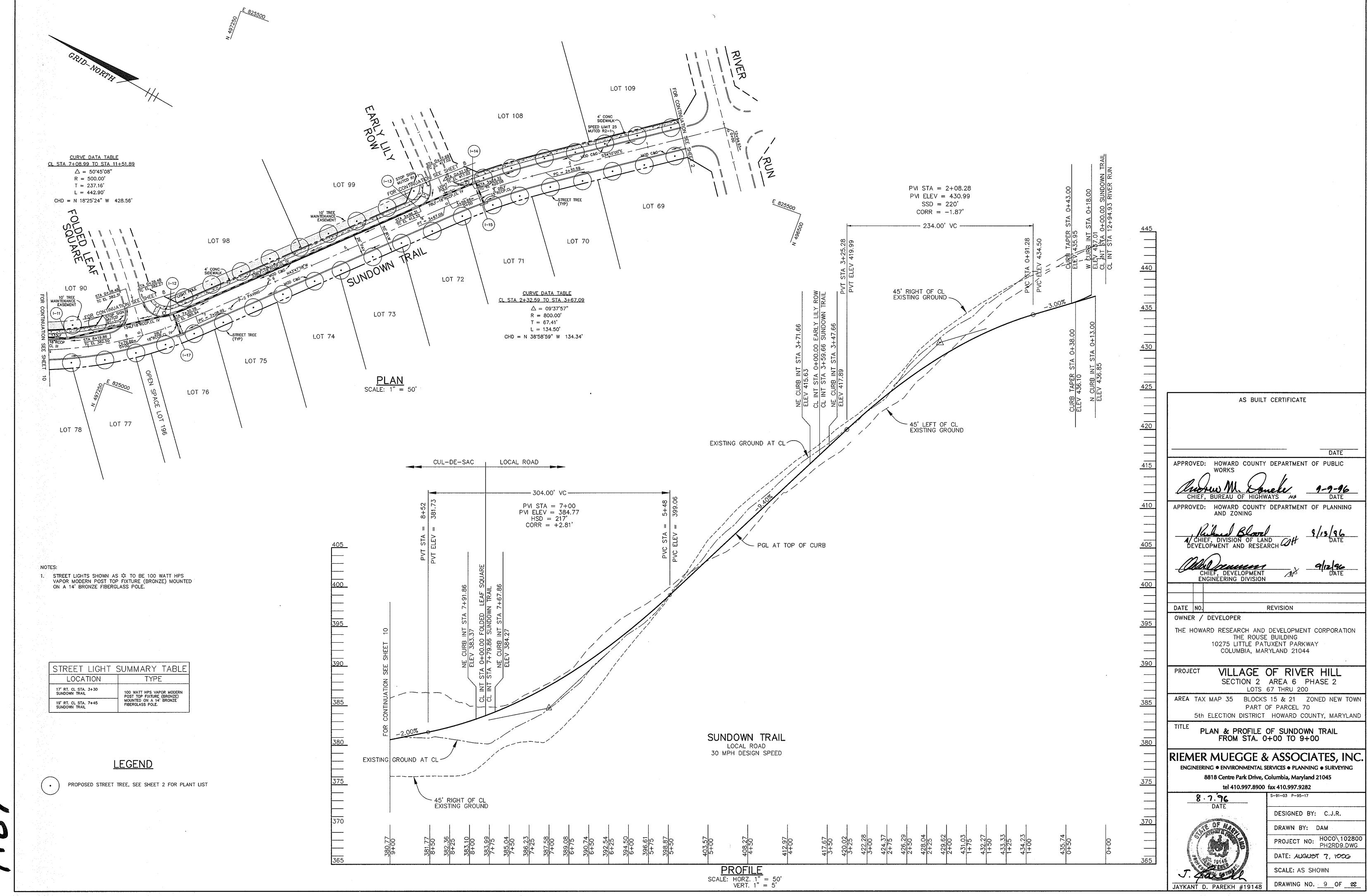
JAYKANT D. PAREKH #19148

T T

F.96.138







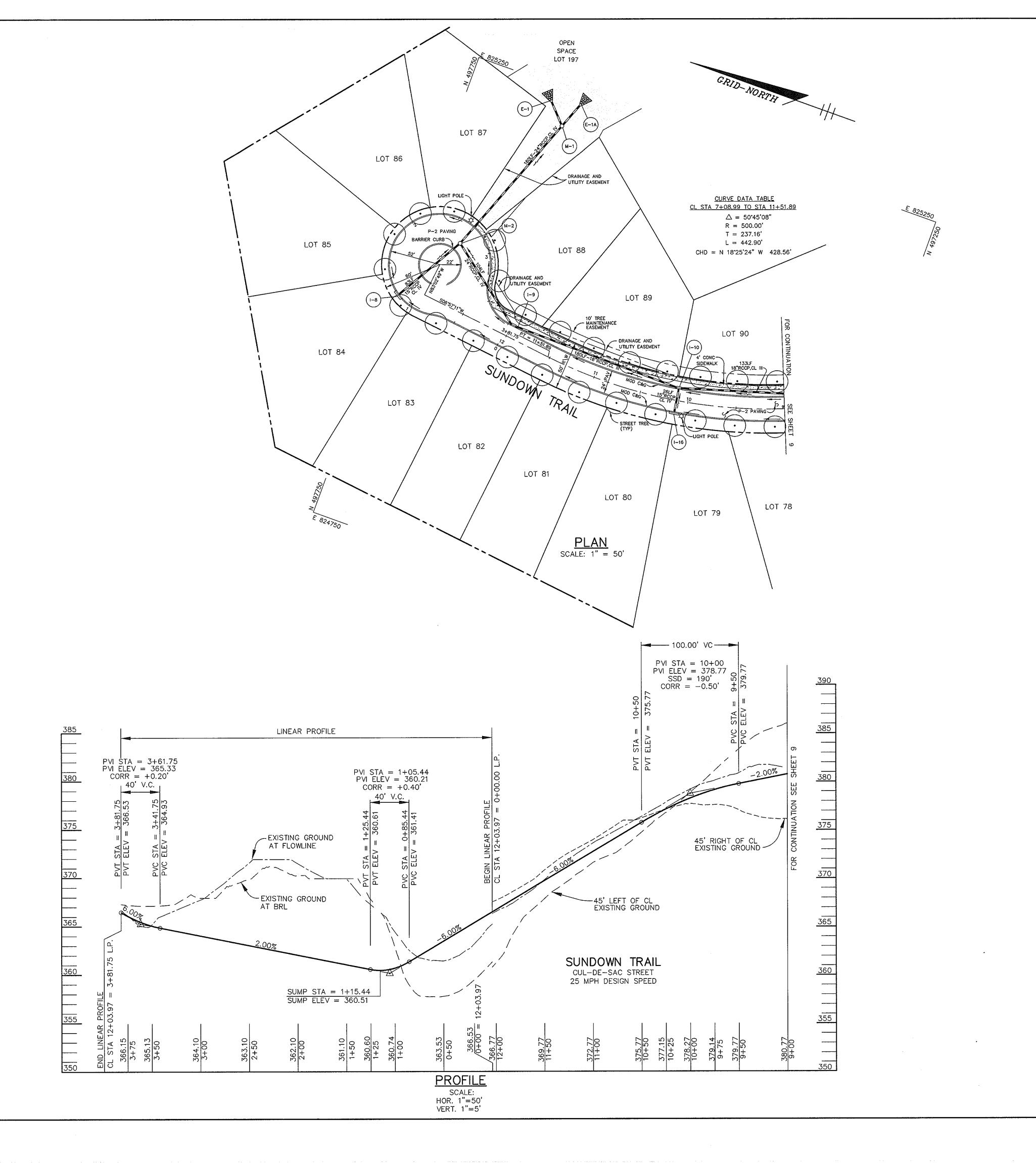
D D NOTES:

1. STREET LIGHTS SHOWN AS \$\phi\$ TO BE 100 WATT HPS VAPOR MODERN POST TOP FIXTURE (BRONZE) MOUNTED ON A 14' BRONZE FIBERGLASS POLE.

STREET LIGHT	SUMMARY TABLE
LOCATION	TYPE
15' LT. CL STA. 10+04 SUNDOWN TRAIL	100 WATT HPS VAPOR MODERN POST TOP FIXTURE (BRONZE) MOUNTED ON A 14' BRONZE FIBERGLASS POLE.
3' LT. LP STA. 2+62 SUNDOWN TRAIL	

<u>LEGEND</u>

PROPOSED STREET TREE, SEE SHEET 2 FOR PLANT LIST



AS BUILT CERTIFICATE

DATE

APPROVED: HOWARD COUNTY DEPARTMENT OF PUBLIC WORKS

CHIEF, BUREAU OF HIGHWAYS

APPROVED: HOWARD COUNTY DEPARTMENT OF PLANNING AND ZONING

ACHIEF, DIVISION OF LAND
DEVELOPMENT AND RESEARCH COH

CHIEF, DEVELOPMENT
ENGINEERING DIVISION

DATE

DATE

THE HOWARD RESEARCH AND DEVELOPMENT CORPORATION
THE ROUSE BUILDING
10275 LITTLE PATUXENT PARKWAY
COLUMBIA, MARYLAND 21044

ROJECT VILLAGE OF RIVER HILL SECTION 2 AREA 6 PHASE 2

LOTS 67 THRU 200


AREA TAX MAP 35 BLOCKS 15 & 21 ZONED NEW TOWN
PART OF PARCEL 70

5th ELECTION DISTRICT HOWARD COUNTY, MARYLAND

PLAN & PROFILE OF SUNDOWN TRAIL FROM STA. 9+00 TO END

RIEMER MUEGGE & ASSOCIATES, INC. ENGINEERING © ENVIRONMENTAL SERVICES © PLANNING © SURVEYING

8818 Centre Park Drive, Columbia, Maryland 21045 tel 410.997.8900 fax 410.997.9282



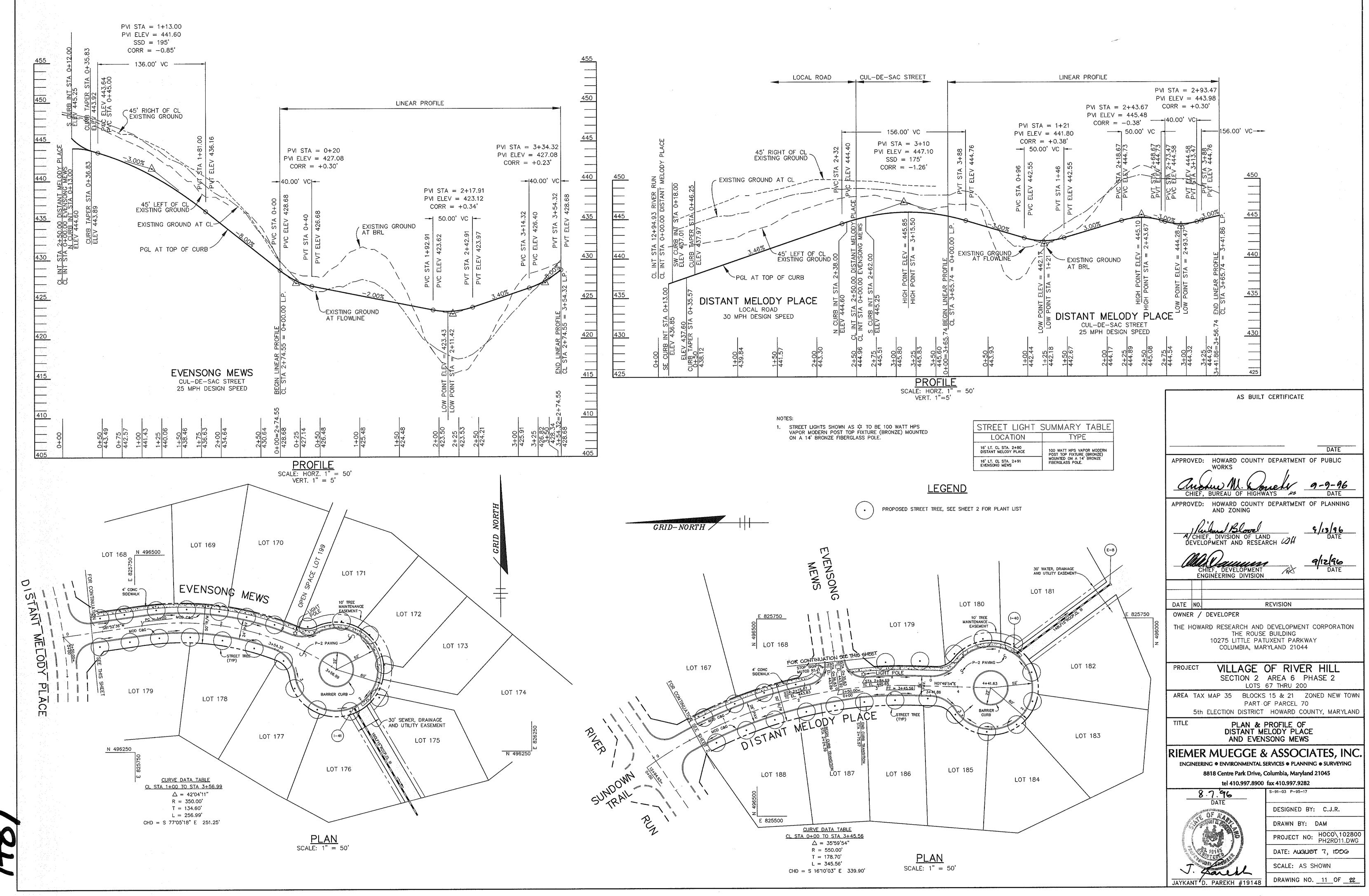
DESIGNED BY: C.J.R.

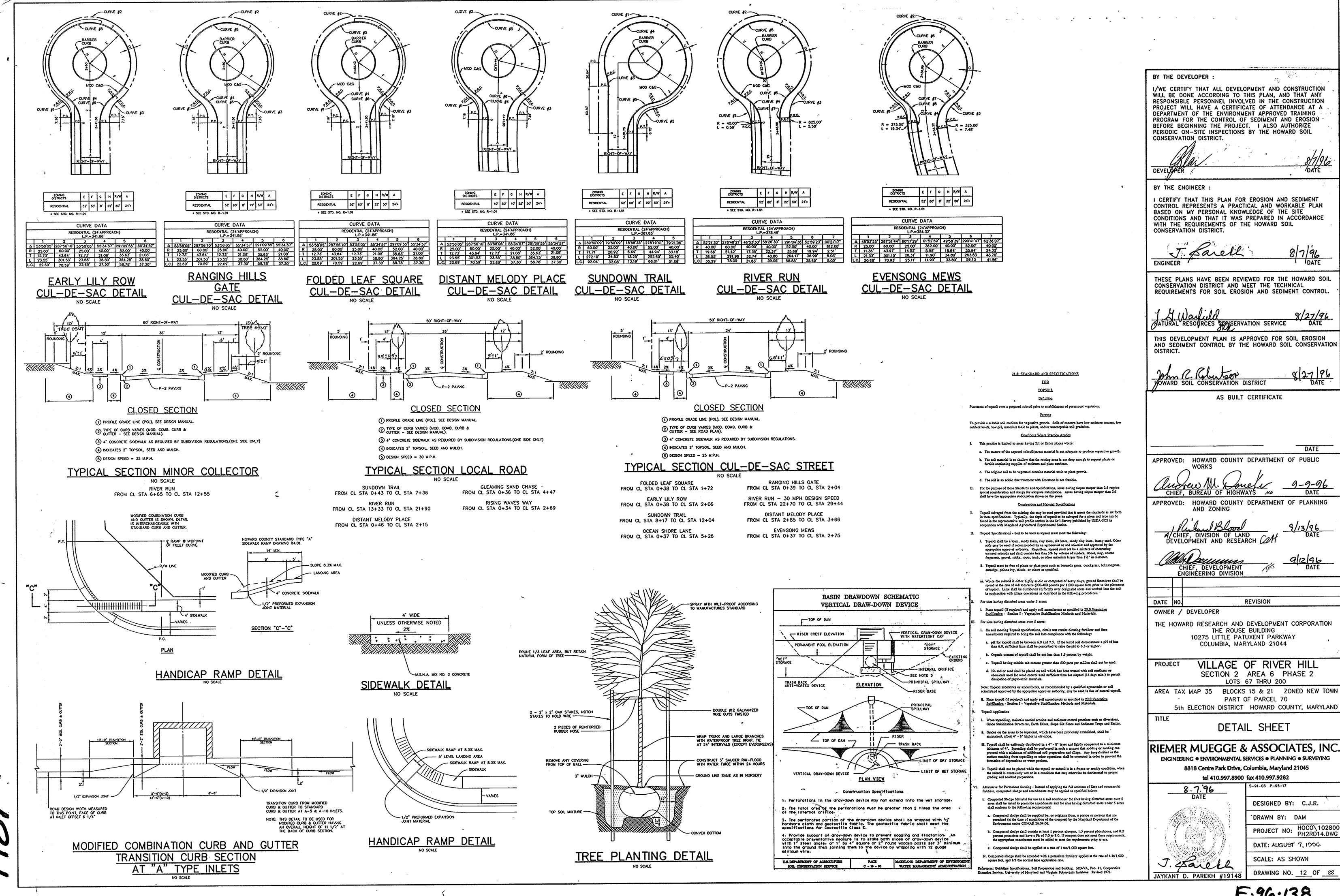
DRAWN BY: DAM

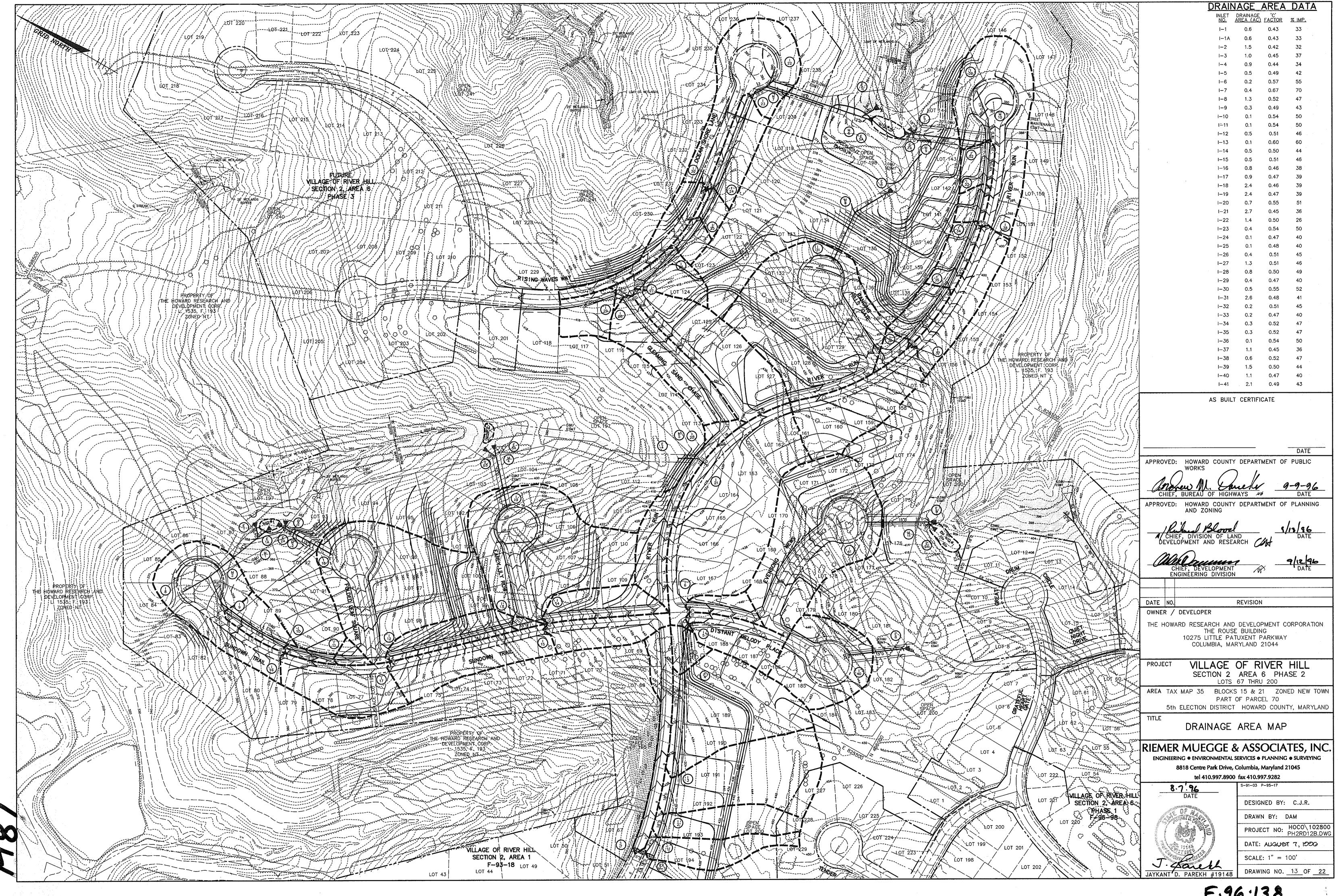
PROJECT NO: HOCO\102800
PH2RD10.DWG

SCALE: AS SHOWN

9148 DRAWING NO. 10 OF 22 F. 96 · (38

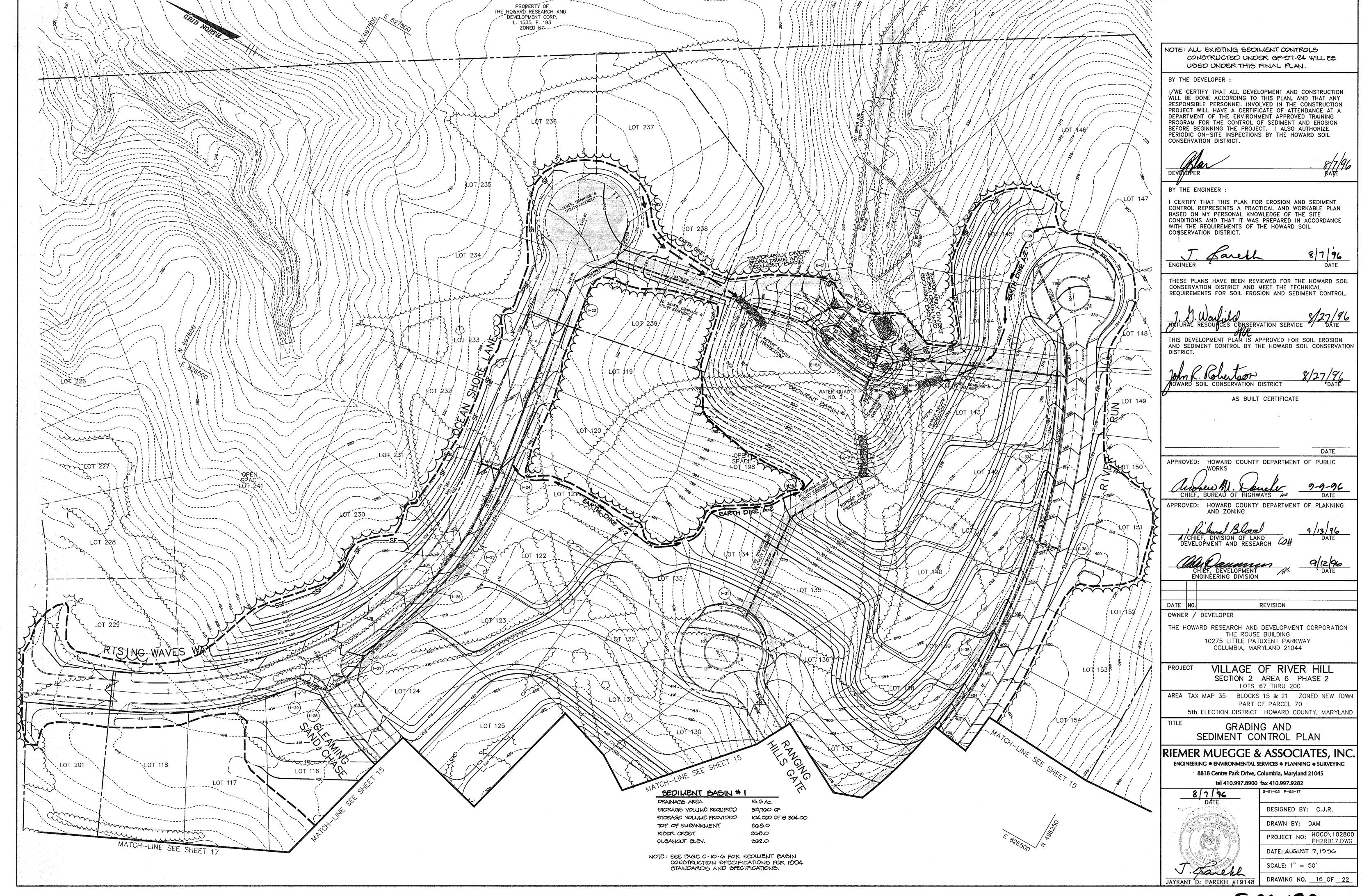


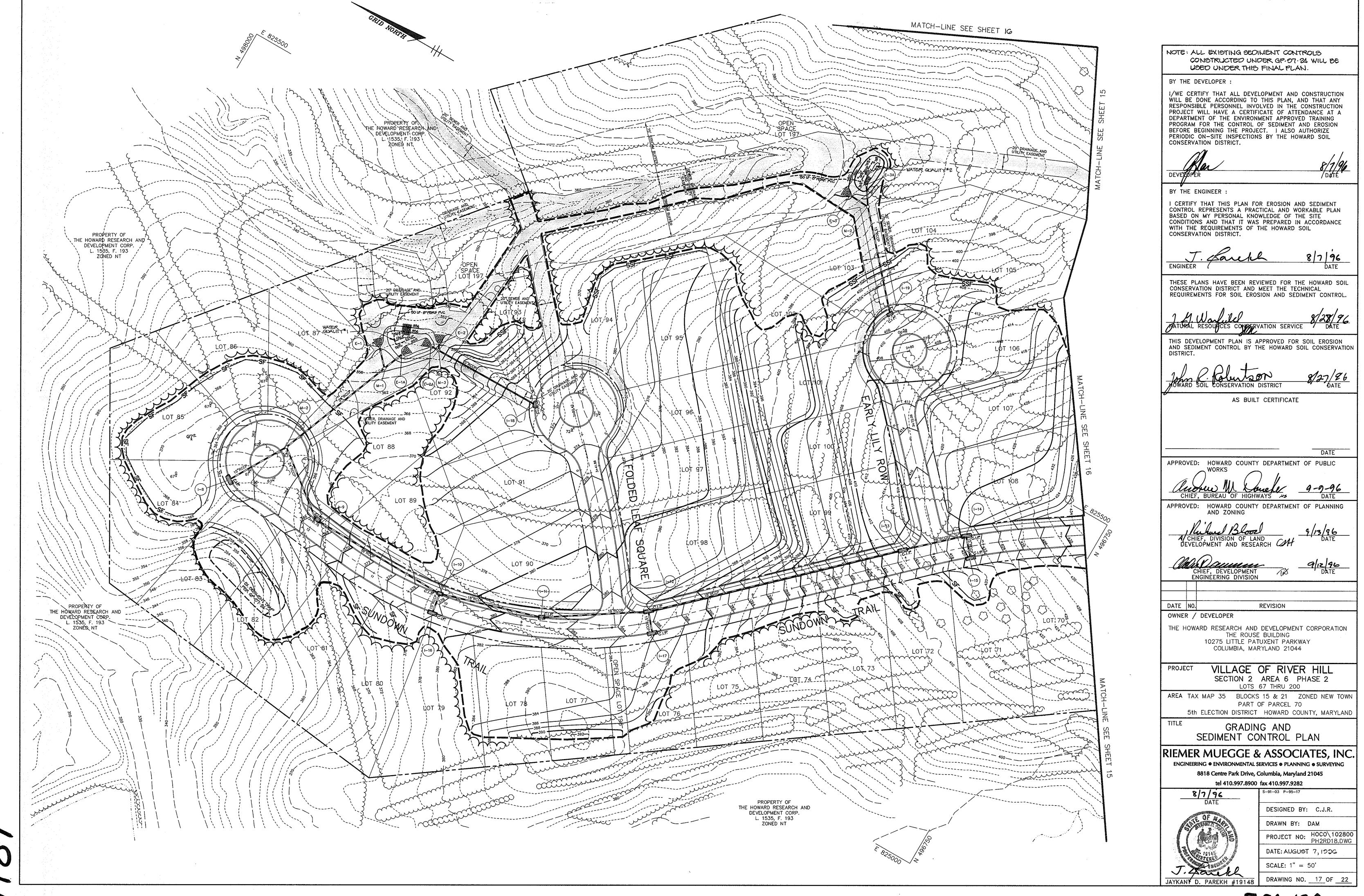




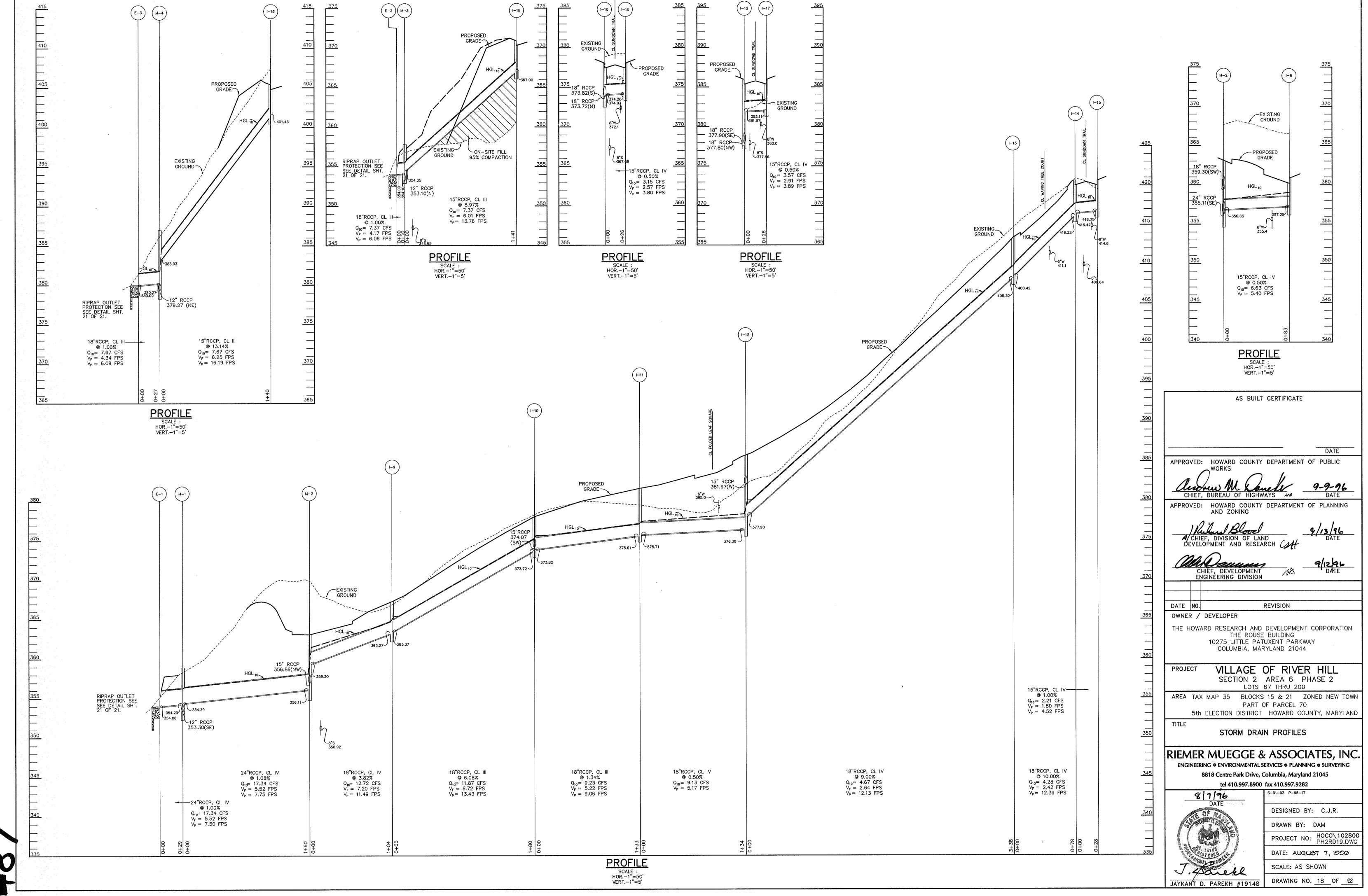


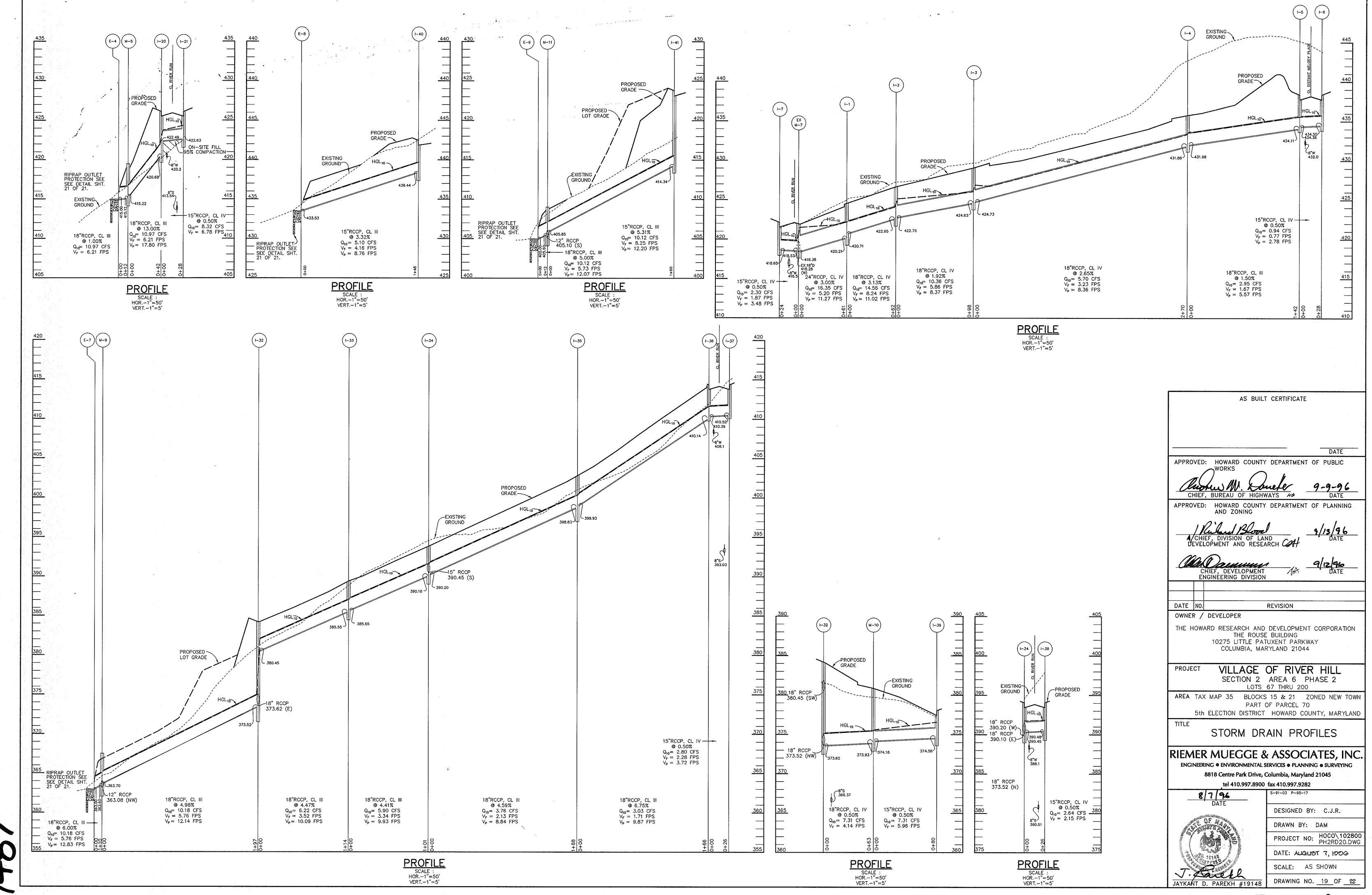






F.96.138





F. 96-138

