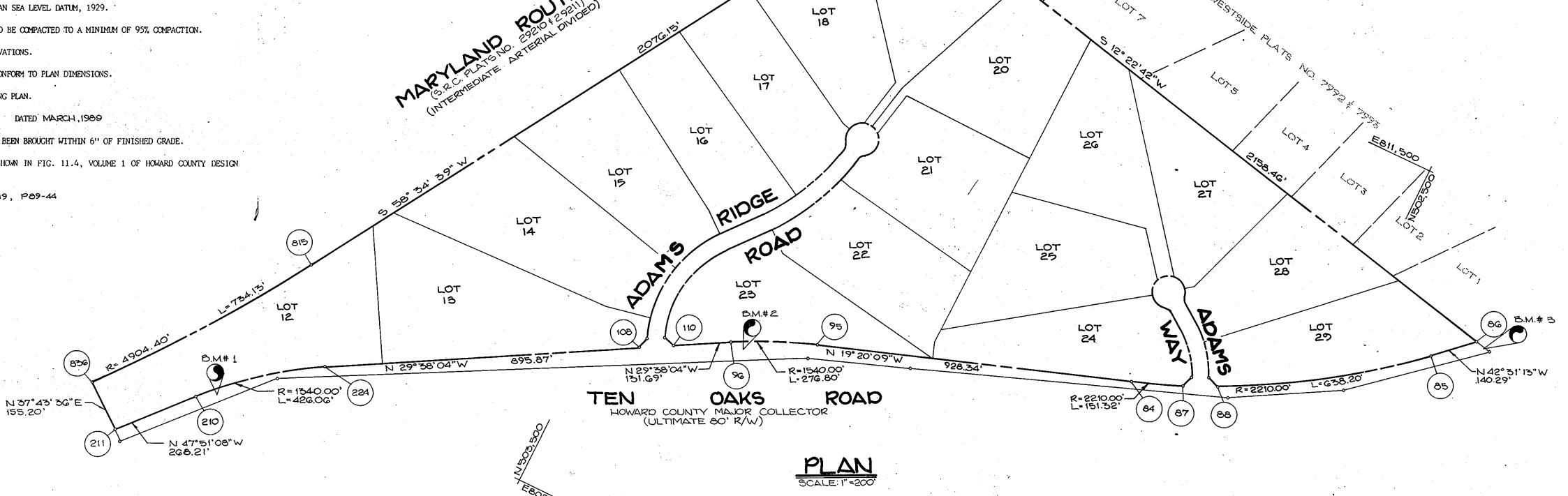
INDEX OF SHEETS DESCRIPTION NO. TITLE SHEET PLAN & PROFILE TEN DAKE RD. (0+00 TO 11+00 PLAN & PROFILE TEN OAKS RD. (11+00 TO 24+00) PLAN & PROFILE TEN OAKS RD (35+00 TO 40+68) & DETAILS GRADING AND SEDIMENT CONTROL PLAN GRADING AND SEDIMENT CONTROL PLAN GRADING & SEDIMENT CONTROL PLAN & DETAILS STORM DRAIN PROFILES AND DETAILS

MISS UTILITY 393-3553 or 3554

- 5. ALL INLETS SHALL BE CONSTRUCTED IN ACCORDANCE WITH HOWARD COUNTY STANDARDS.
- 7. STORM DRAIN TRENCHES WITHIN ROAD RICHT-OF-WAY SHALL BE BACKFILLED AND COMPACTED IN ACCORDANCE WITH HOWARD
- 8. INSTALLATION OF TRAFFIC CONTROL DEVICES, MARKING, AND SIGNING SHALL BE IN ACCORDANCE WITH THE DESIGN

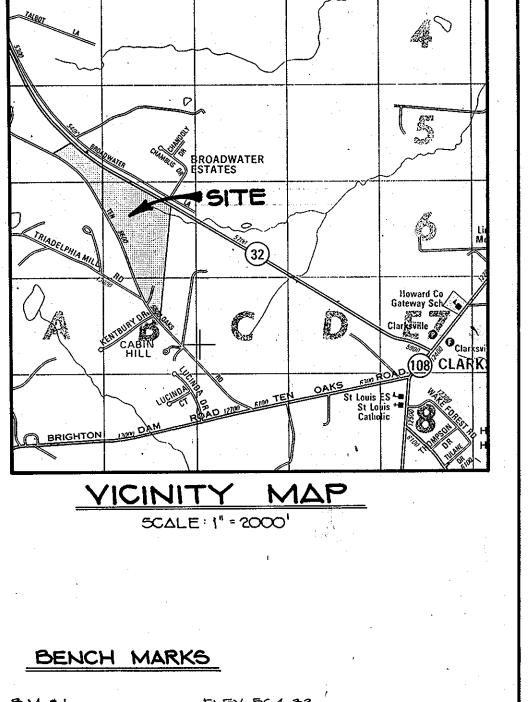
ALL 50' RIGHT-OF-WAYS 30 & 25 M.P.H.

- 11. ALL ELEVATIONS SHOWN ARE BASED ON U.S.C. AND G.S. MEAN SEA LEVEL DATUM, 1929.
- 13. ALL PIPE ELEVATIONS SHOWN ARE INVERT
- 14. PROFILE STATIONS SHALL BE ADJUSTED AS NECESSARY TO CONFORM TO PLAN DIMENSIONS
- 15. SUBJECT PROPERTY ZONED R PER COMPREHENSIVE ZONING PLAN.
- 16. TOPO TAKEN FROM FIELD RUN SURVEY BY RIEMER, MUEGGE & ASSOC.
- 17. NO PIPE SHALL BE LAID UNTIL LINES OF EXCAVATION HAVE BEEN BROUGHT WITHIN 6" OF FINISHED GRADE.
- 18. ALL STORM DRAIN PIPE BEDDING SHALL BE CLASS 'C' AS SHOWN IN FIG. 11.4, VOLUME 1 OF HOWARD COUNTY DESIGN MANUAL UNLESS OTHERWISE NOTED.
- 19. SEE PEPT. OF PLANNING AND ZONING FILE Nos. 5-88-119, P89-44



LOT


ROADWAYS AND STORM DRAINS ADAMS REACH SECTION TWO 5TH ELECTION DISTRICT HOWARD COUNTY, MARYLAND



R.R. SPIKE SET IN GEE POLE # 79912.

R.R. SPIKE SET IN GEE POLE # 238234

R.R. SPIKE SET IN GIE POLE # 34,



REVISION DATE NO.

OWNER / DEVELOPER BAC-MP DEVELOPMENT LIMITED PARTNERSHIP % MP ASSOCIATES
3901 NATIONAL DRIVE SUITE 100
BURTONSVILLE, MARYLAND 208GG


ADAMS REACH (SECTION TWO)

PROJECT: 586-119 199-44

AREA TAX MAP 28 \$34 PARCEL 240 ZONED R STH ELECTION DISTRICT HOWARD COUNTY, MARYLAND

TITLE SHEET

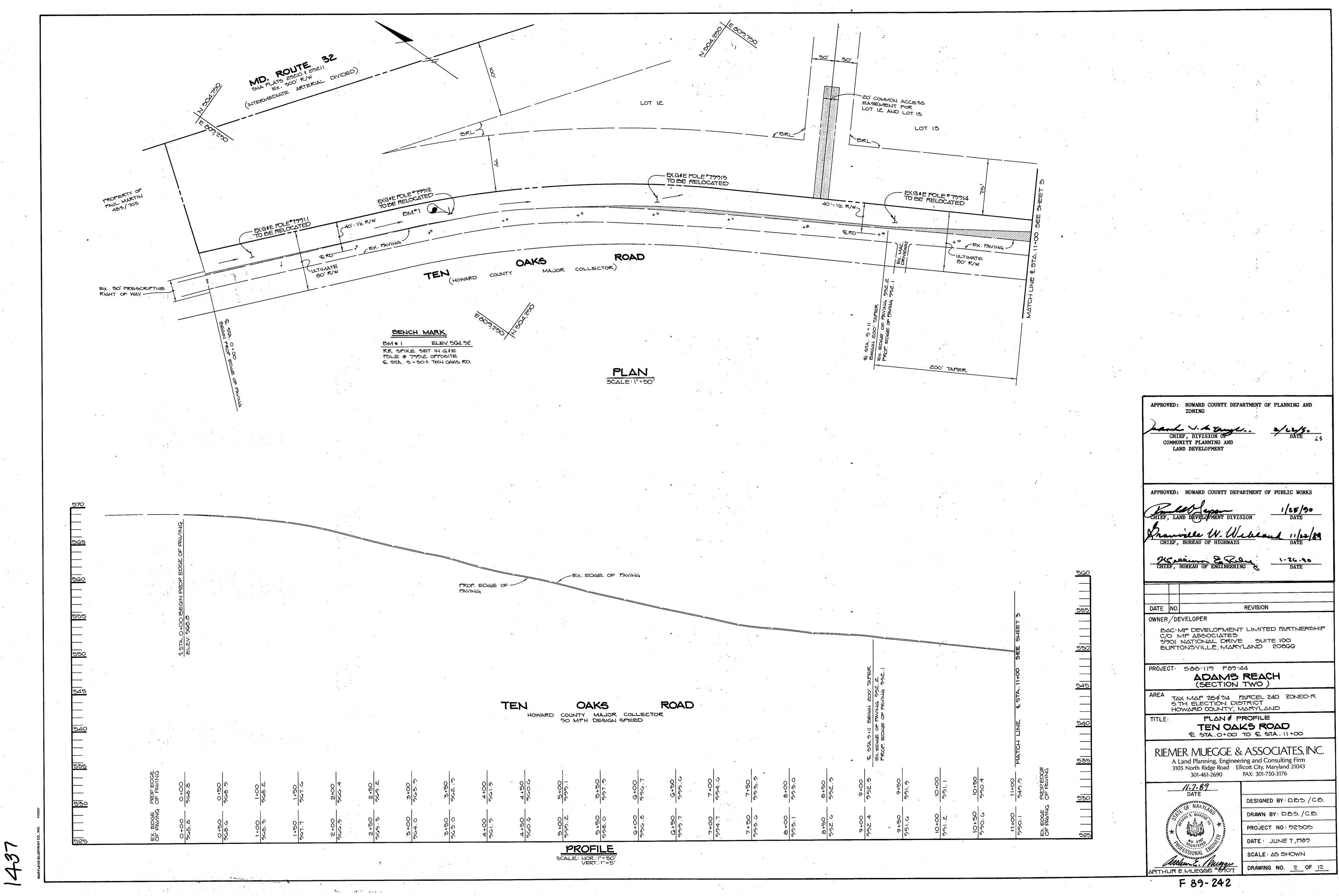
RIEMER MUEGGE & ASSOCIATES, INC. A Land Planning, Engineering and Consulting Firm 3105 North Ridge Road Ellicott City, Maryland 21043 FAX: 301-750-3176 301-461-2690

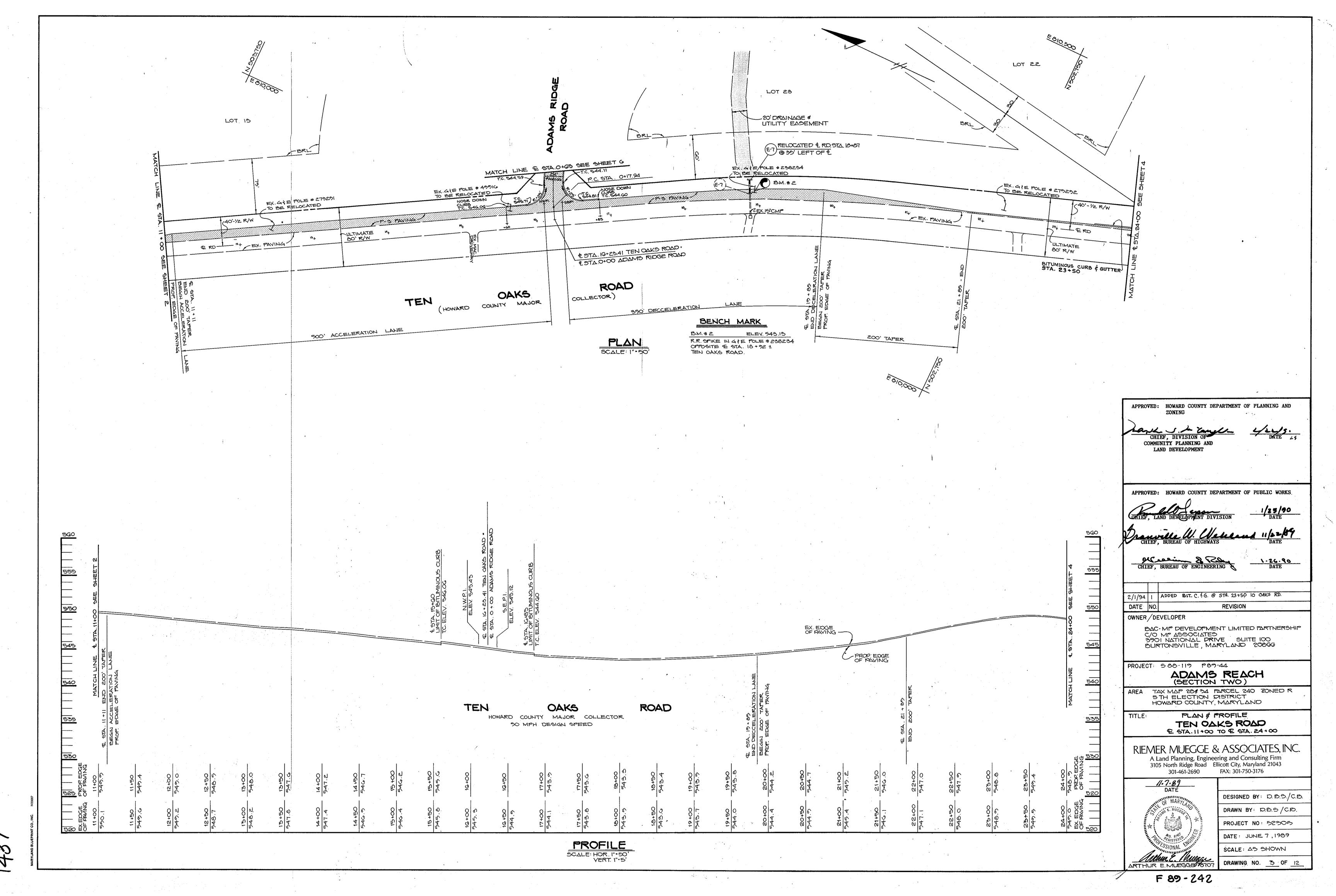


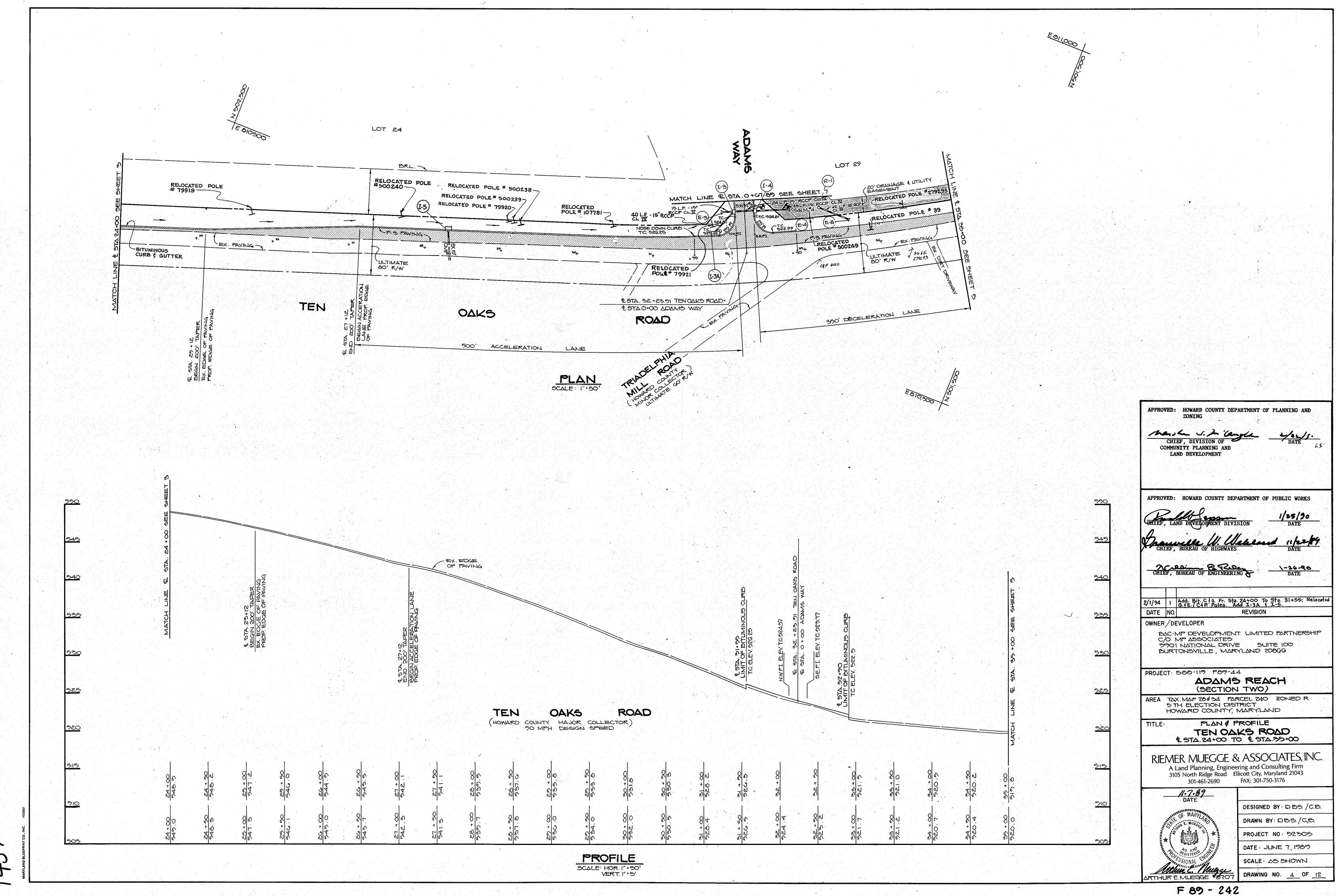
DESIGNED BY: D. B.S. DRAWN BY: C.B.B PROJECT NO: 52505 DATE: JUNE 7, 1989 SCALE: AS SHOWN

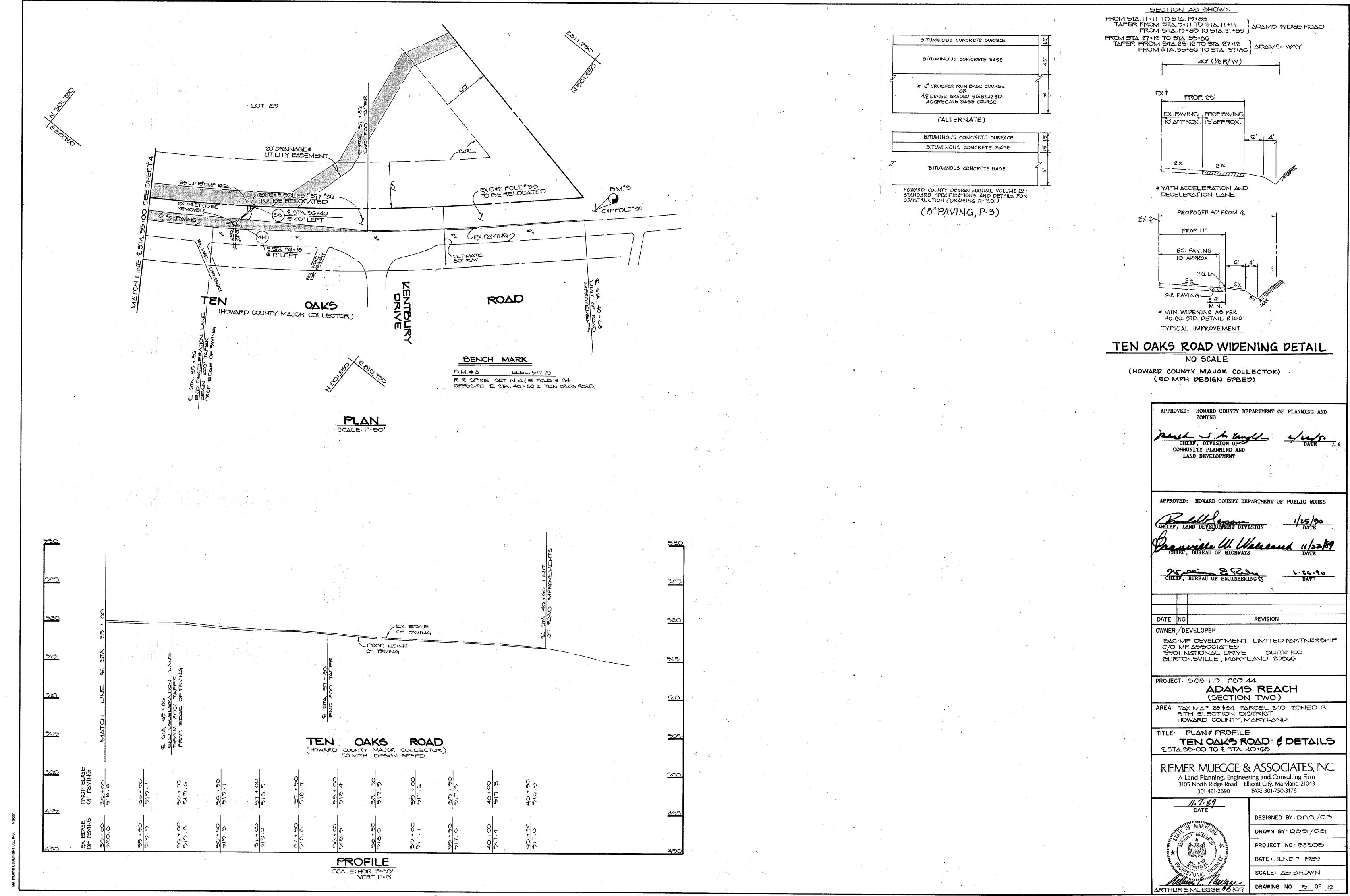
DRAWING NO. 1 OF 12

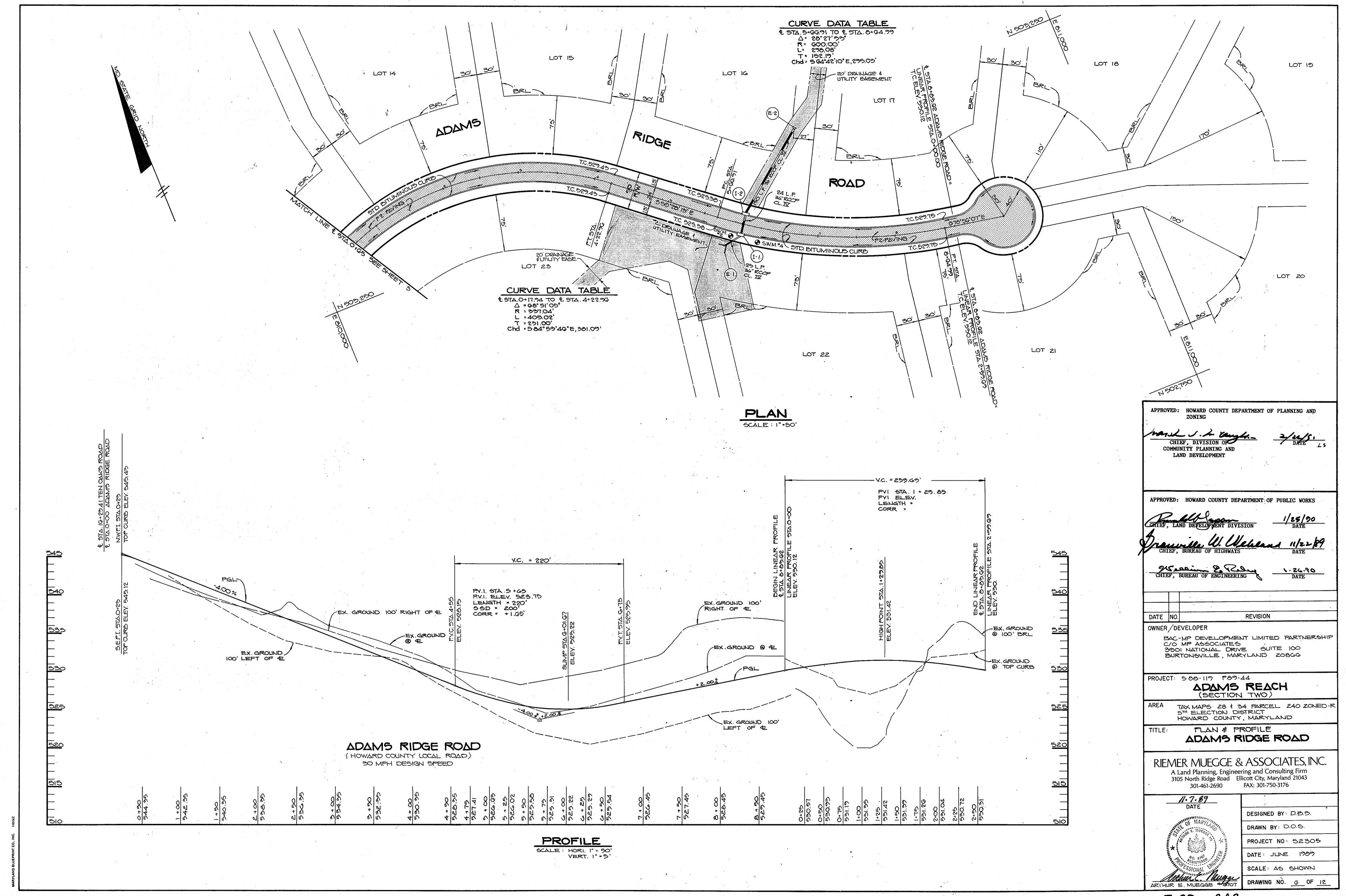
NOTE: ARMY CORPS OF ENGINEERS AND DEPT. OF ENVIRONMENT PERMITS UNDER SECTIONS 404 \$ 401 RESPECTIVELY ARE NOT REQUIRED FOR CONSTRUCTION WITHIN THE LIMITS OF DISTURBANCE AS SHOWN ON THIS SET OF DRAWINGS.



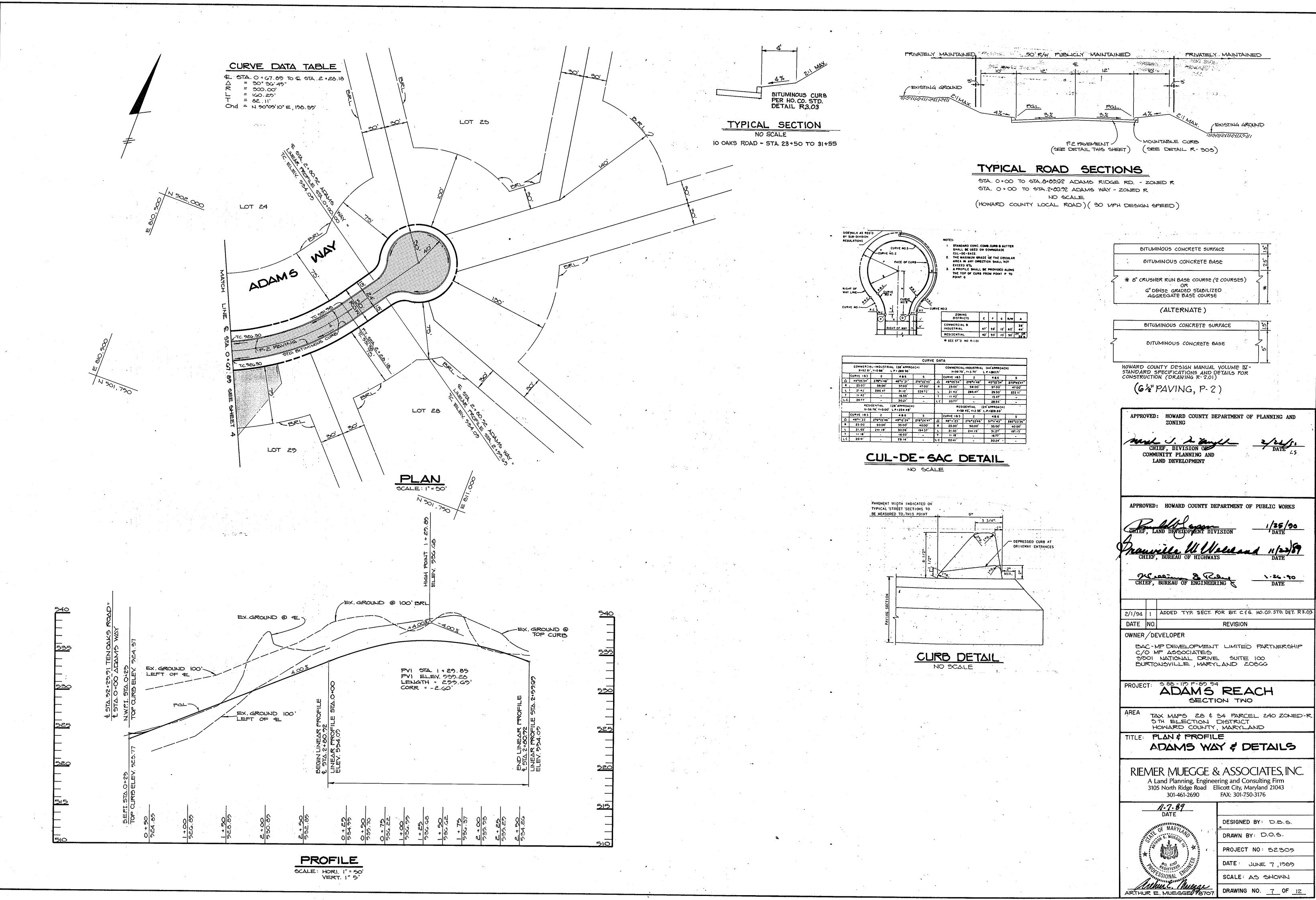






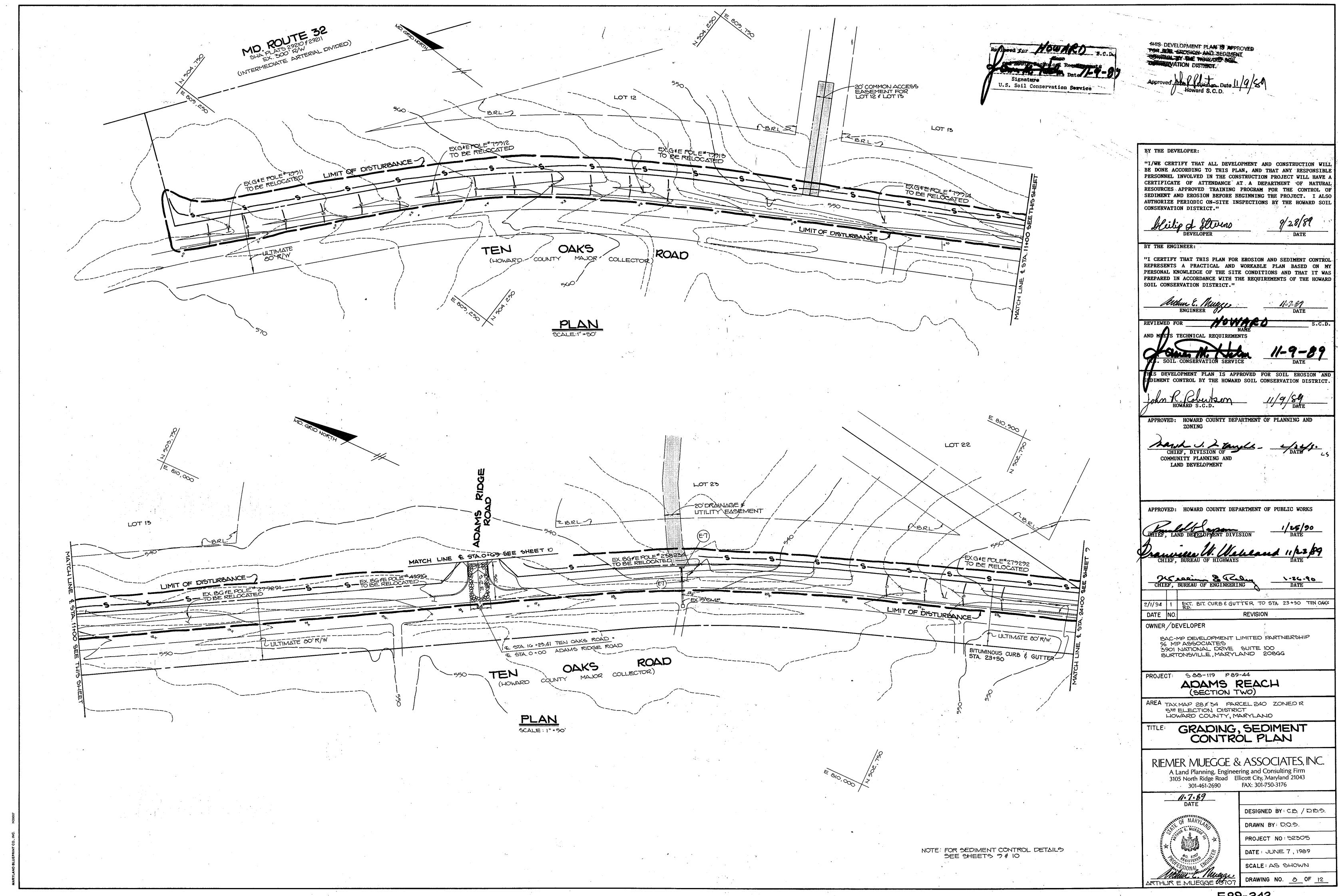


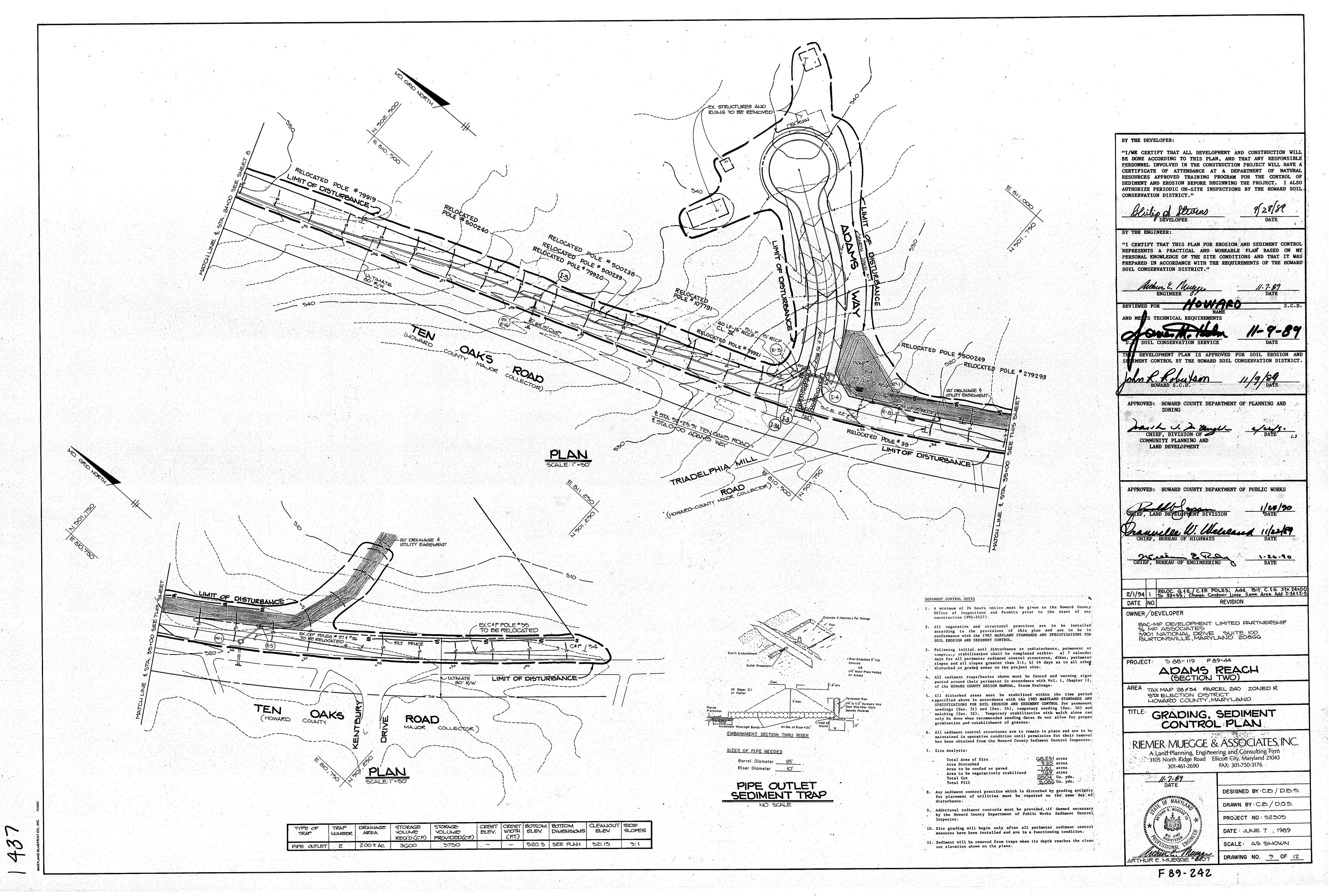
F 89 - 242

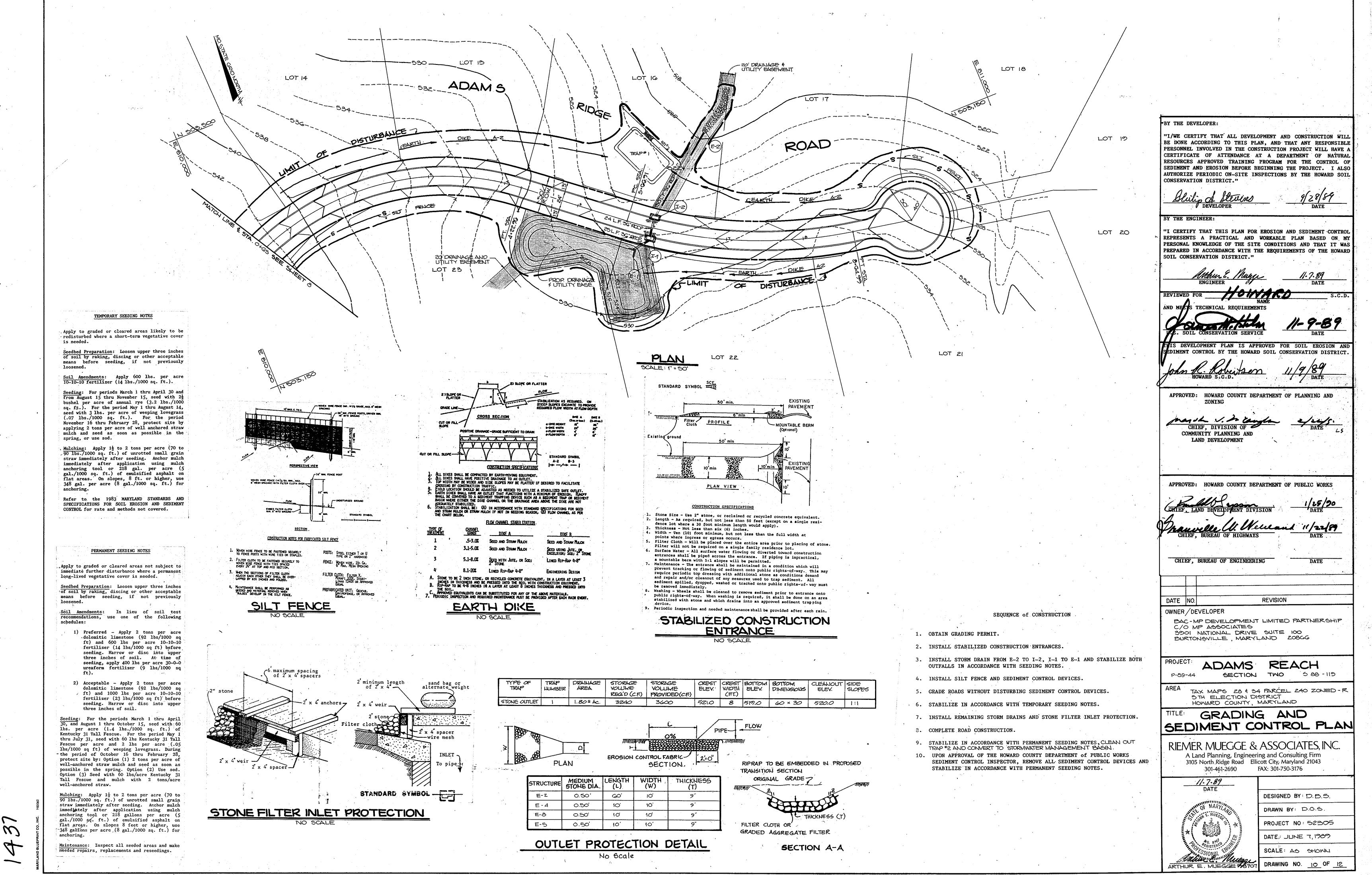


3

F 89 - 242







 ω

