APPROVED: DEPARTMENT OF PLANNING AND ZONING Cindy Handt 9/15/0 DATE , DIVISION OF LAND DEVELOPMENT EVELOPMEN7

SCHEDULE A - PERIMETER LANDSCAPE EDGE							
PERIMETER	P-1	P-2	P-3	P-4	TOTAL		
CATEGORY	FRONT TO SCENIC ROADWAY *	ADJACENT TO PERIMETER PROPERTIES	ADJACENT TO PERIMETER PROPERTIES	ADJACENT TO PERIMETER PROPERTIES			
LANDSCAPE TYPE	A	A	A	A			
LINEAR FEET OF PERIMETER	643.27 L.F.	321.62' L.F.	592.67 L.F.	280.76 L.F.			
NUMBER OF PLANTS REQUIRED SHADE TREES	10	5 (321.32'/60' = 5.36)	10 (592.67°/60' = 9.87)	5 (280.76/60' = 4.68)			
CREDIT FOR EXISTING VEGETATION SHADE TREES SMALL/MEDIUM DECIDUOUS TREES (2:1 SUBSTITUTION)	NO	NO	NO	0			
NUMBER OF PLANTS PROVIDED SHADE TREES EVERGREEN TREES	10 0	5 0	10 0	5 0	30 0		

Developer's/Builder's Certificate I/We certify that the landscaping shown on this plan will be done according to

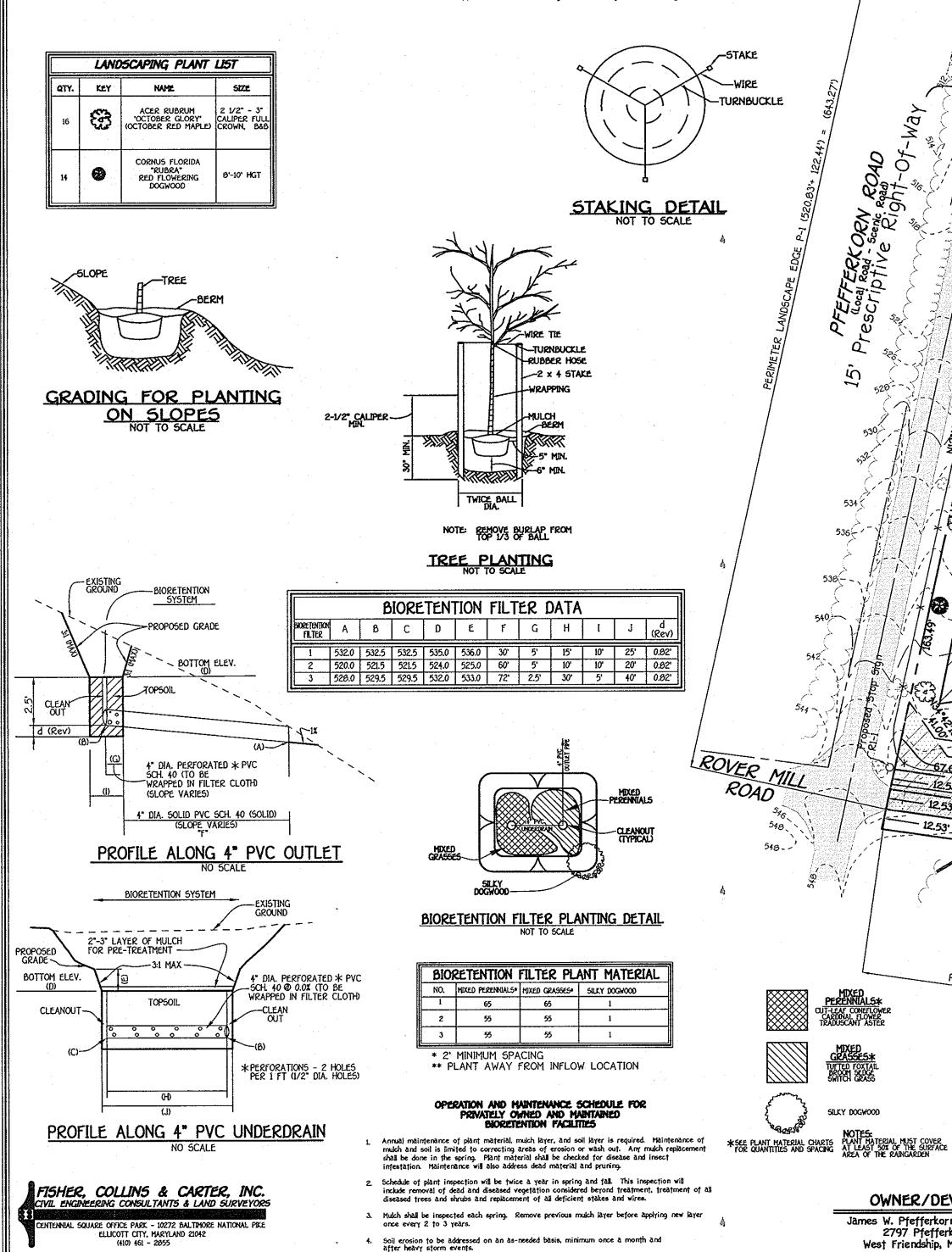
Section 16.124 of the Howard County Code and the Howard County Landscape Manual. I/We further certify that upon completion of Certification of Landscape Installation accompanied by an executed one year guarantee of plant materials will be submitted to the Department of Planning and Zoning.

LANDSCAPING NOTES:

At The Time Of Plant Installation All Shrubs And Trees Listed And Approved On The Landscape Plan, Shall Comply With The Proper Height Requirement In Accordance with The Howard County Landscape Manual. In Addition, No Substitutions Or Relocations Of The Required Plantings May Be Made Without Prior Review And Approval From The Department Of Planning And Zoning. Any Deviation From The Approved Landscape Plan May Result in Denial Or Delay In The Release Of Landscape Surety Until Such Time As All Required Materials Are Planted And/or Revision Are Made To The Applicable Plans.

The Owner, Tenants And/Or Their Agents Shall Be Responsible For Maintenance Of the Required Landscaping Including Both Plant Materials And Berms, Fences And Walls. All Plant Materials Shall Be Maintained In Good Growing Conditions, And when Necessary, Replaced with New Materials To Ensure Continued Compliance With Applicable Regulations. All Other Required Landscaping Shall be Permanently Maintained In Good Condition, And When Necessary, Repaired Or Replaced.

* Landscape Perimeter P-1 Has Been Modified To Provide Screening And Supplement The Existing Natural Vegetation Along Pfefferkorn Road.



OWNER/DEVELOPER James W. Pfefferkorn, et al, trustees 2797 Pfefferkorn Road

SILKY DOGWOOD

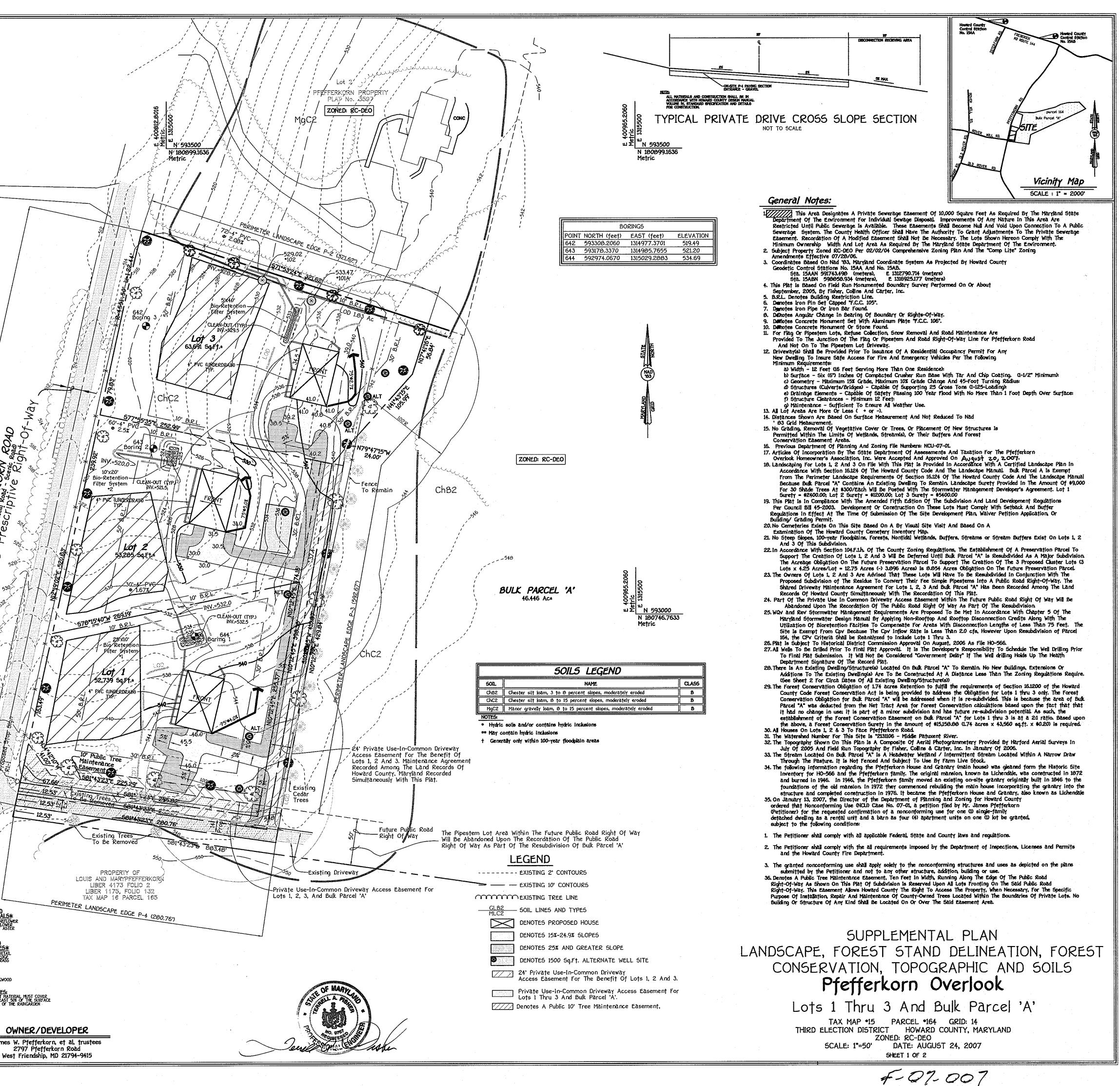
Way

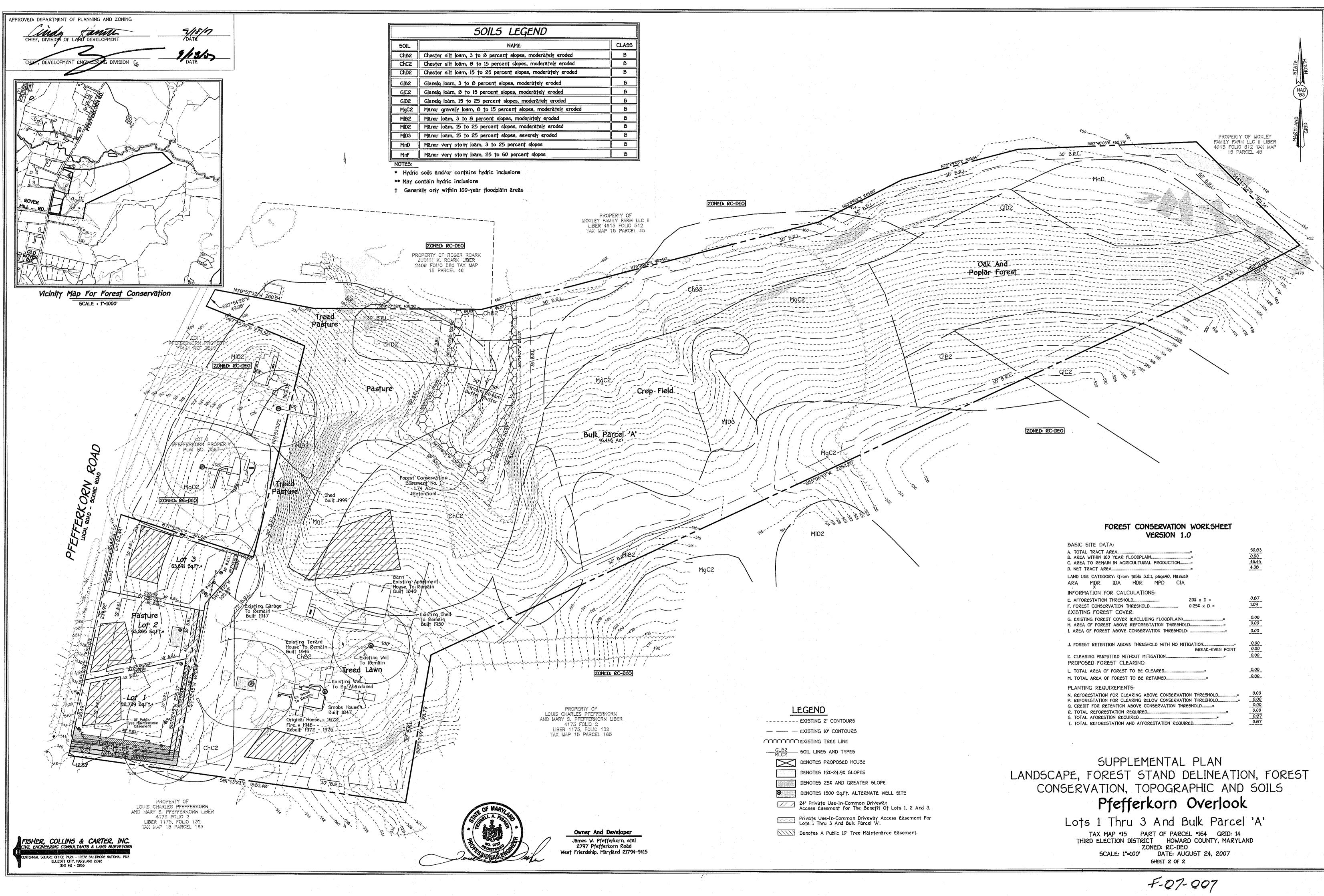
Ŏ

Right-(

5

536





	BASIC SITE DATA:					
		50.83 0.00				
B. AREA WITHIN 100 YEAR FLOODPLAIN						
	D. NET TRACT AREA=					
	LAND USE CATEGORY: (from table 3.2.1, page40, Manual)					
	ARA MDR IDA HDR MPD CIA					
	X INFORMATION FOR CALCULATIONS:					
	E. AFFORESTATION THRESHOLD	0.87				
	F. FOREST CONSERVATION THRESHOLD	1.09				
	EXISTING FOREST COVER:					
	G. EXISTING FOREST COVER (EXCLUDING FLOODPLAIN)=	0.00				
H. AREA OF FOREST ABOVE REFORESTATION THRESHOLD						
	I. AREA OF FOREST ABOVE CONSERVATION THRESHOLD:=	0.00				
	J. FOREST RETENTION ABOVE THRESHOLD WITH NO MITIGATION	0.00				
	BREAK-EVEN POINT	0.00				
K. CLEARING PERMITTED WITHOUT MITIGATION						
	PROPOSED FOREST CLEARING:	0.00				
	L. TOTAL AREA OF FOREST TO BE CLEARED	_0.00				
	M. TOTAL AREA OF FOREST TO BE RETAINED=	_~~~~				
	PLANTING REQUIREMENTS:					
	N. REFORESTATION FOR CLEARING ABOVE CONSERVATION THRESHOLD=	0.00				
	P. REFORESTATION FOR CLEARING BELOW CONSERVATION THRESHOLD	<u>0.00</u> 0.00				
	Q. CREDIT FOR RETENTION ABOVE CONSERVATION THRESHOLD	0.00				
	R. TOTAL REFORESTATION REQUIRED= 5. TOTAL AFORESTION REQUIRED=	0.87				
	T. TOTAL REFORESTATION AND AFFORESTATION REQUIRED=	0.87				