SHEET INDEX

DESCRIPTION

EROSION AND SEDIMENT CONTROL NOTES AND DETAILS

ULVERT DRAINAGE AREA MAP AND SWM DETAILS

SITE LAYOUT, GRADING, SEDIMENT AND EROSION CONTROL PLAN

ITE LAYOUT, GRADING, SEDIMENT AND EROSION CONTROL PLAN

COVER SHEET

PAVEMENT MARKING

ROAD PLAN AND LANDSCAPE PLAN

SHEET NO.

1 OF 8

2 OF 8

3 OF 8 4 OF 8

5 OF 8

6 OF 8

7 OF 8

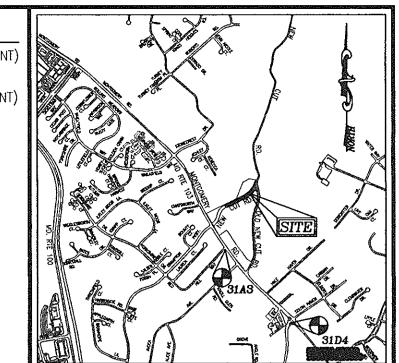
8 OF 8

CHIEF, BUREAU OF HIGHWAYS 143

APPROVED: HOWARD COUNTY DEPARTMENT OF PLANNING AND ZONING

HOWARD COUNTY BENCHMARK 31D4 (CONCRETE MONUMENT N 571700.65900 E 1369606.28100 ELEV. 495.179

HOWARD COUNTY BENCHMARK 31A3 (CONCRETE MONUMENT) N 573217.87700 E 1368237.66200 ELEV. 487.641



----*-----382*

 $\sim\sim\sim$

LEGEND

Proposed Contour Direction of Flow

LOCATION: TAX MAP 31: BLOCK 1 & 7: PARCEL '10', LOTS 2-5 5TH ELECTION DISTRICT

EXISTING ZONING: R-20 SUBDIVISION: GLEN MAR METHODIST CHURCH

DPZ REFERENCES: BA-02-36C; WP-04-122; F-04-166; SDP-04-042 GROSS AREA OF PROJECT: 21.0966 AC (918,968 SF)

AREA OF STEEP SLOPES: 1.04 AC (45229 SF) NET AREA OF PROJECT: 21.0966 AC

APPROXIMATE LIMIT OF DISTURBANCE: 3.08 AC (134,133 SF±)

AREA OF LOT 5: 42,019 S.F. OR 0.9646 AC.

OWNER/DEVELOPER

GLEN MAR METHODIST CHURCH 8430 GLENMAR RD ELLICOTT CITY, MD 21043 AL HAMMER (410) 465-4995

REMOVE ENDWALLS ON DOWN SLOPE OF DRY SWALE REVISION


> ROAD CONSTRUCTION PLANS **COVER SHEET**

NEW CUT ROAD RIGHT-OF-WAY, NON-BUILDABLE OPEN SPACE LOT 2, OPEN SPACE LOT 3, LOT 4 AND NON-BUILDABLE OPEN SPACE LOT 5

A RESUBDIVISION OF NON-BUILDABLE OPEN SPACE LOT 5 OF GLEN MAR UNITED METHODIST CHURCH LOTS 1 THROUGH 5 TAX MAP 31 BLOCK 1 & 7 5TH ELECTION DISTRICT HOWARD COUNTY, MARYLAND



ROBERT H. VOGEL ENGINEERING, INC. Engineers • Surveyors • Planners 8407 MAIN STREET TEL: 410.461.7666 ELLICOTT CITY, MD 21043 FAX: 410.461.8961

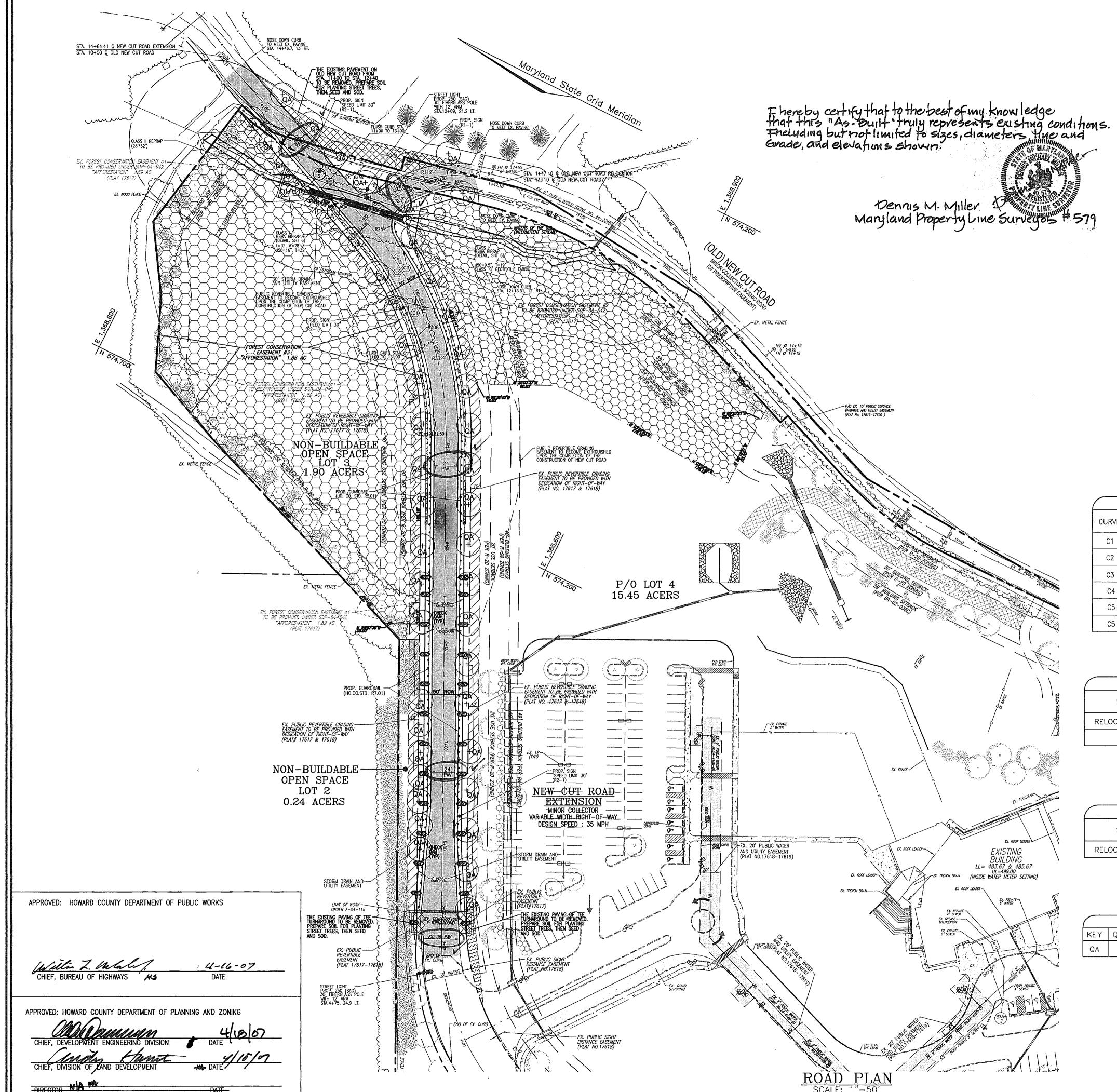


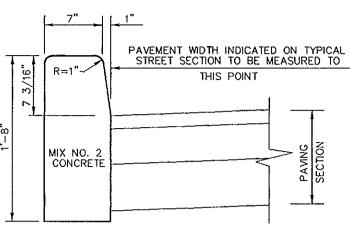
WALTER G. ZAWISŁAK, PE No.3203

DESIGN BY: CHECKED BY: DATE: MARCH 20, 2007 ____ AS SHOWN SCALE:

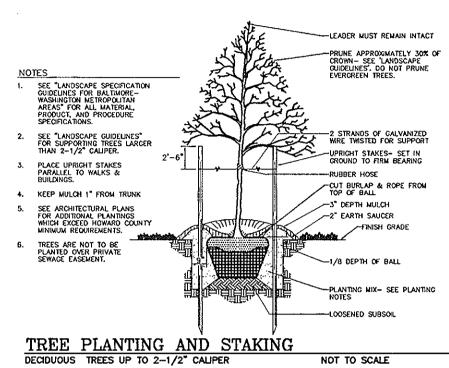
SHEET OF

2/30/09





STANDARD BARRIER CURB HOWARD COUNTY STANDARD R-3.03 NOT TO SCALE



	CURVE TABLE						
CURVE	RADIUS	LENGTH	DELTA ANGLE	TANGENT	CHORD DIRECTION	CHORD LENGTH	
C1	320.00	231.17	41°23'26"	120.89	N43*10'40"E	226.17	
C2	308.00	222.50	41°23'26"	116.35	N43*10'40"E	217.69	
C3	332.00	209.59	36'10'17"	108.42	N54*47'15"E	206.13	
C4	100.00	95.57	54*45'28"	51.79	S40°08'18"E	91.97	
C5	92.00	81.07	50°29'17"	43.38	S38*23'16"E	78.47	
C5	112.00	91.86	46*59'28"	81.07	S42*00'09"E	89.30	

STREET TR	REE CALCULA	TIONS	
STREET NAME	LINEAR FEET	REQUIRED	PROVIDED
RELOCATED NEW CUT ROAD	1795	45	45

ROAD (CLASSIFICATION		
STREET NAME	CLASSIFICATION	DESIGN SPEED	LIMITS
RELOCATED NEW CUT ROAD	MINOR COLLECTOR	35 MPH	15

	PLANT SCHEDULE						
KEY	QUAN.	BOTANICAL NAME	SIZE	CAT			
QA	45	Quercus acutissima Sawtooth Oak	2 1/2"-3" Cal.	В & В			



<u>LEGEND:</u>	
	EXISTING CONTOUR
406	PROPOSED CONTOUR
+ 402 ⁶⁸	PROPOSED SPOT ELEVATION
×402: ⁶⁸	EXISTING SPOT ELEVATION
	EXISTING CURB AND GUTTER
	PROPOSED CURB AND GUTTER
D.	EXISTING UTILITY POLE
\Rightarrow	EXISTING LIGHT POLE
$\overline{\mathbf{\Sigma}}$	EXISTING MAILBOX
$\overline{\bigcirc}$	EXISTING SIGN
<u>(S)</u>	EXISTING SANITARY MANHOLE
	EXISTING SANITARY LINE
000	EXISTING CLEANOUT
₩	EXISTING FIRE HYDRANT
	EXISTING WATER LINE
SD	EXISTING STORMDRAIN
x x	EXISTING FENCE
	PROPERTY LINE
	RIGHT-OFWAY LINE
M1B2 M1D3	SOILS BOUNDARY
	PROPOSED STORM DRAIN
	PROPOSED STORM DRAIN INLET
	PROPOSED SIDEWALK
~	PROPOSED SIGN
■	PROPOSED STREET LIGHT
$\begin{pmatrix} + \\ OA \end{pmatrix}$	PROPOSED STREET TREE

PLANTING SCHEDULE NOTE:

- 1. ALL PLANT MATERIALS SHALL BE FULL AND HEAVY, BE WELL FORMED AND SYMMETRICAL, CONFORM TO THE MOST CURRENT AAN SPECIFICATIONS AND BE INSTALLED IN ACCORDANCE WITH LCAMW PLANTING SPECIFICATIONS.
- 2. CONTRACTOR SHALL VERIFY LOCATION OF ALL UNDERGROUND UTILITIES PRIOR
- 3. FINAL LOCATION OF PLANT MATERIAL MAY NEED TO VARY TO MEET FINAL FIELD CONDITIONS. TREES SHALL NOT BE PLANTED IN THE BOTTOM OF DRAINAGE

DIFFERS FROM PLANT SCHEDULE, THE PLAN SHALL GOVERN.

- 4. CONTRACTOR SHALL VERIFY PLANT QUANTITIES PRIOR TO BIDDING. IF PLAN
- 5. FINANCIAL SURETY FOR THE REQUIRED PUBLIC ROAD STREET TREES SHALL BE POSTED WITH THE DEVELOPER'S AGREEMENT, IN THE AMOUNT OF \$13,500 FOR THE REQUIRED 45 SHADE TREES.

- 1. THIS PLAN HAS BEEN PREPARED IN ACCORDANCE WITH THE PROVISIONS OF SECTION 16.124 OF THE HOWARD COUNTY CODE AND THE LANDSCAPE MANUAL. THE REQUIRED PARKING AND PERIMETER LANDSCAPING WILL BE BONDED PER THIS SUBMISSION.
- 2. REQUIREMENT FOR PERIMETER LANDSCAPING HAS BEEN PROVIDED WITH SDP-04-42.

OWNER/DEVELOPER GLEN MAR METHODIST CHURCH 8430 GLENMAR RD ELLICOTT CITY, MD 21043 AL HAMMER (410) 465-4995

	REMOVE	ENDWALLS	ON DOW	N SLOPE	OF DRY	SWALE	12/30/09
).				REVISION			DATE
	*						1. 11

ROAD CONSTRUCTION PLANS

ROAD PLAN AND PLANTING PLAN NEW CUT ROAD RIGHT-OF-WAY, NON-BUILDABLE OPEN SPACE LOT 2, OPEN SPACE LOT 3, LOT 4 AND NON-BUILDABLE OPEN SPACE LOT 5

A RESUBDIVISION OF NON-BUILDABLE OPEN SPACE LOT 5 OF GLEN MAR UNITED METHODIST CHURCH LOTS 1 THROUGH 5

TAX MAP 31 BLOCK 1 & 7 PARCEL '10', LOTS 1-5

5TH ELECTION DISTRICT HOWARD COUNTY, MARYLAND



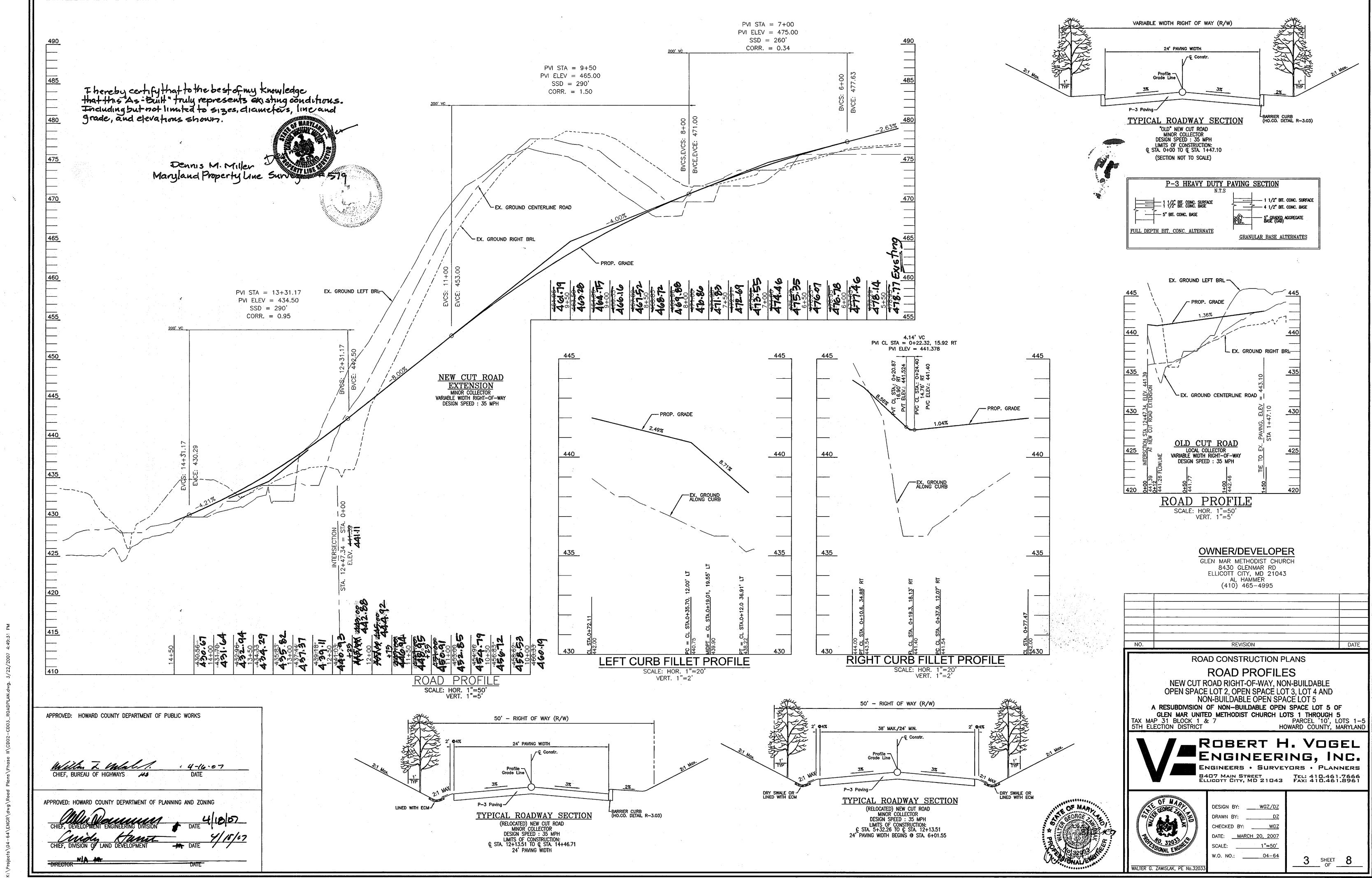
ROBERT H. VOGEL ENGINEERING, INC.

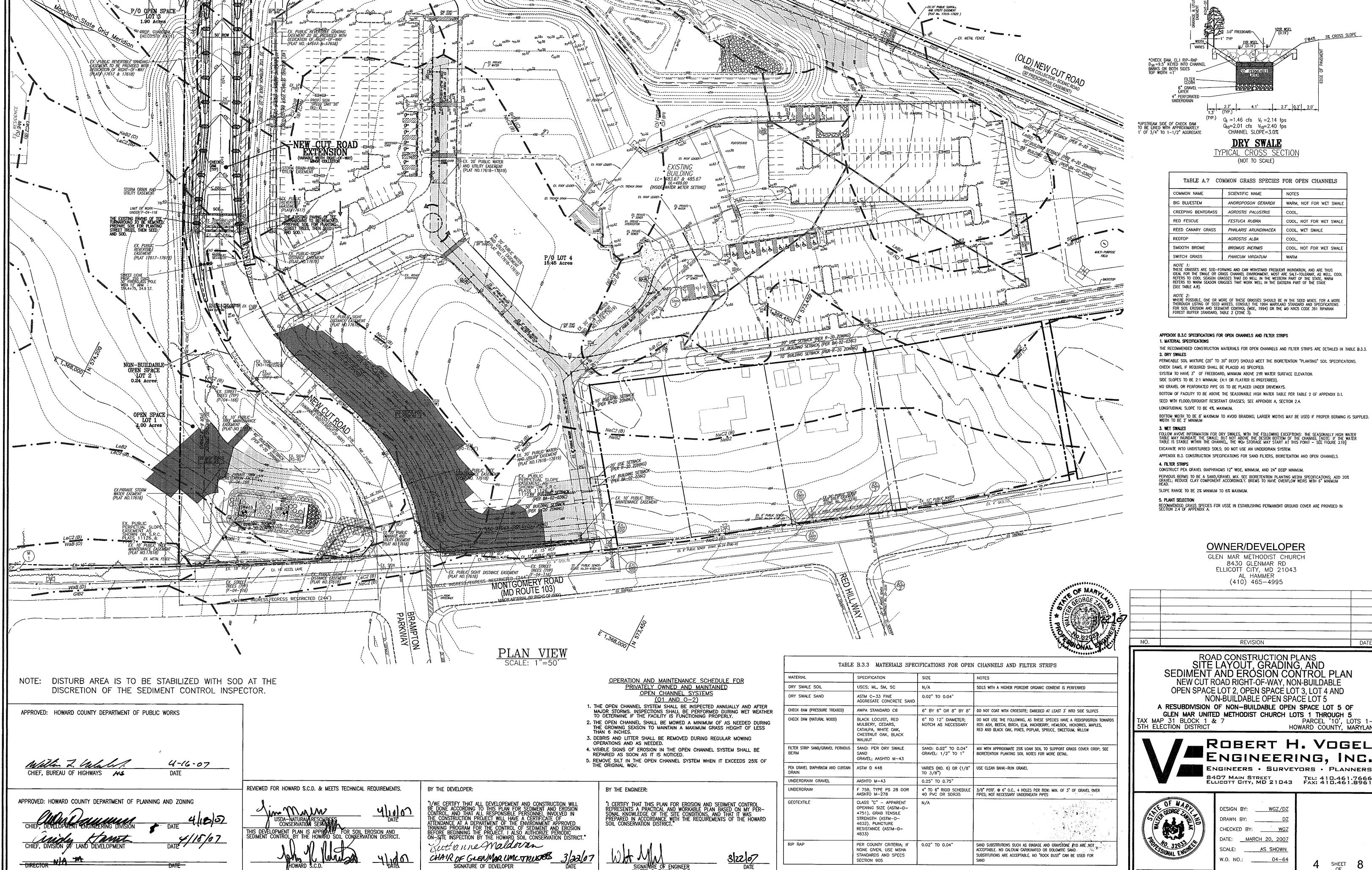
ENGINEERS . SURVEYORS . PLANNERS 8407 MAIN STREET TEL: 410.461.7666 ELLICOTT CITY, MD 21043 FAX: 410.461.8961



WALTER G. ZAWISLAK, PE No.3203

	DESIGN BY: WGZ/D
	DRAWN BY:D
	CHECKED BY:WG
	DATE: <u>MARCH 20, 200</u>
į	SCALE: 1"=50
	W.O. NO.:04-6
,	





MATCHLINE - SHEET

3% CROSS SLOPE

COMMON NAME	SCIENTIFIC NAME	NOTES
BIG BLUESTEM	ANDROPOGON GERARDII	WARM, NOT FOR WET SWALE
CREEPING BENTGRASS	AGROSTIS PALUSTRIS	COOL,
RED FESCUE	FESTUCA RUBRA	COOL, NOT FOR WET SWALE
REED CANARY GRASS	PHALARIS ARUNDINACEA	COOL, WET SWALE
REDTOP	AGROSTIS ALBA	COOL,
SMOOTH BROME	BROMUS INERMIS	COOL, NOT FOR WET SWALE
SWITCH GRASS	PANICUM VIRGATUM	WARM

THE RECOMMENDED CONSTRUCTION MATERIALS FOR OPEN CHANNELS AND FILTER STRIPS ARE DETAILED IN TABLE 8.3.3

SYSTEM TO HAVE 3" OF FREEBOARD, MINIMUM ABOVE 2YR WATER SURFACE ELEVATION.

BOTTOM OF FACILITY TO BE ABOVE THE SEASONABLE HIGH WATER TABLE PER TABLE 2 OF APPENDIX D.1.

PERMOUS BERMS TO BE A SAND/CRAYEL MIX. SEE BIORETENTION PLANTING MEDIA SPECIFICATIONS; ADD 20% CRAYEL; REDUCE CLAY COMPONENT ACCORDINGLY. BREMS TO HAVE OVERFLOW WEIRS WITH 6" MINIMUM HEAD.

ROAD CONSTRUCTION PLANS SITE LAYOUT, GRADING, AND SEDIMENT AND EROSION CONTROL PLAN NEW CUT ROAD RIGHT-OF-WAY, NON-BUILDABLE

A RESUBDIVISION OF NON-BUILDABLE OPEN SPACE LOT 5 OF GLEN MAR UNITED METHODIST CHURCH LOTS 1 THROUGH 5

AP 31 BLOCK 1 & 7

LECTION DISTRICT

PARCEL '10', LOTS 1-5

HOWARD COUNTY, MARYLAND

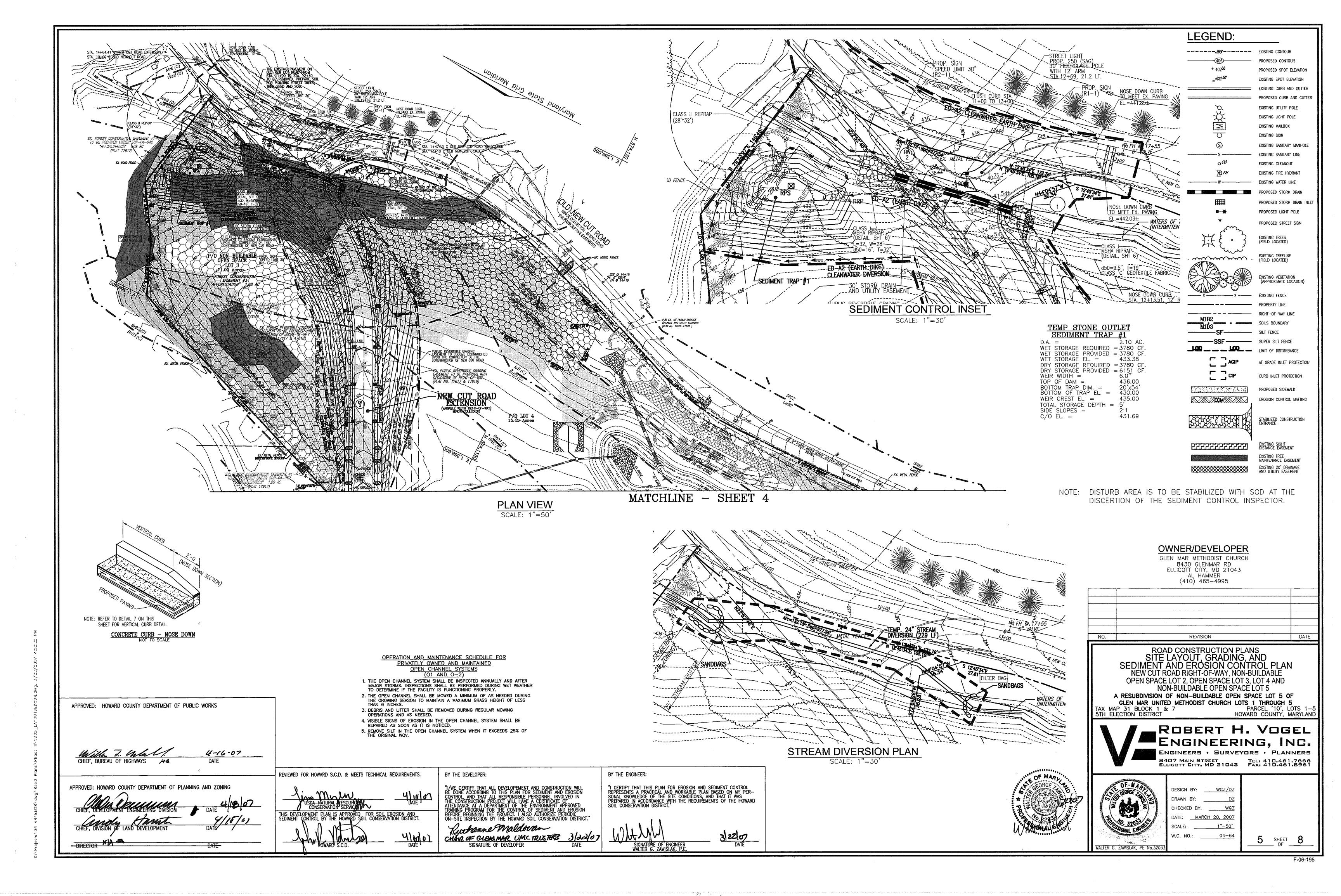
> ROBERT H. VOGEL ENGINEERING, INC. ENGINEERS . SURVEYORS . PLANNERS




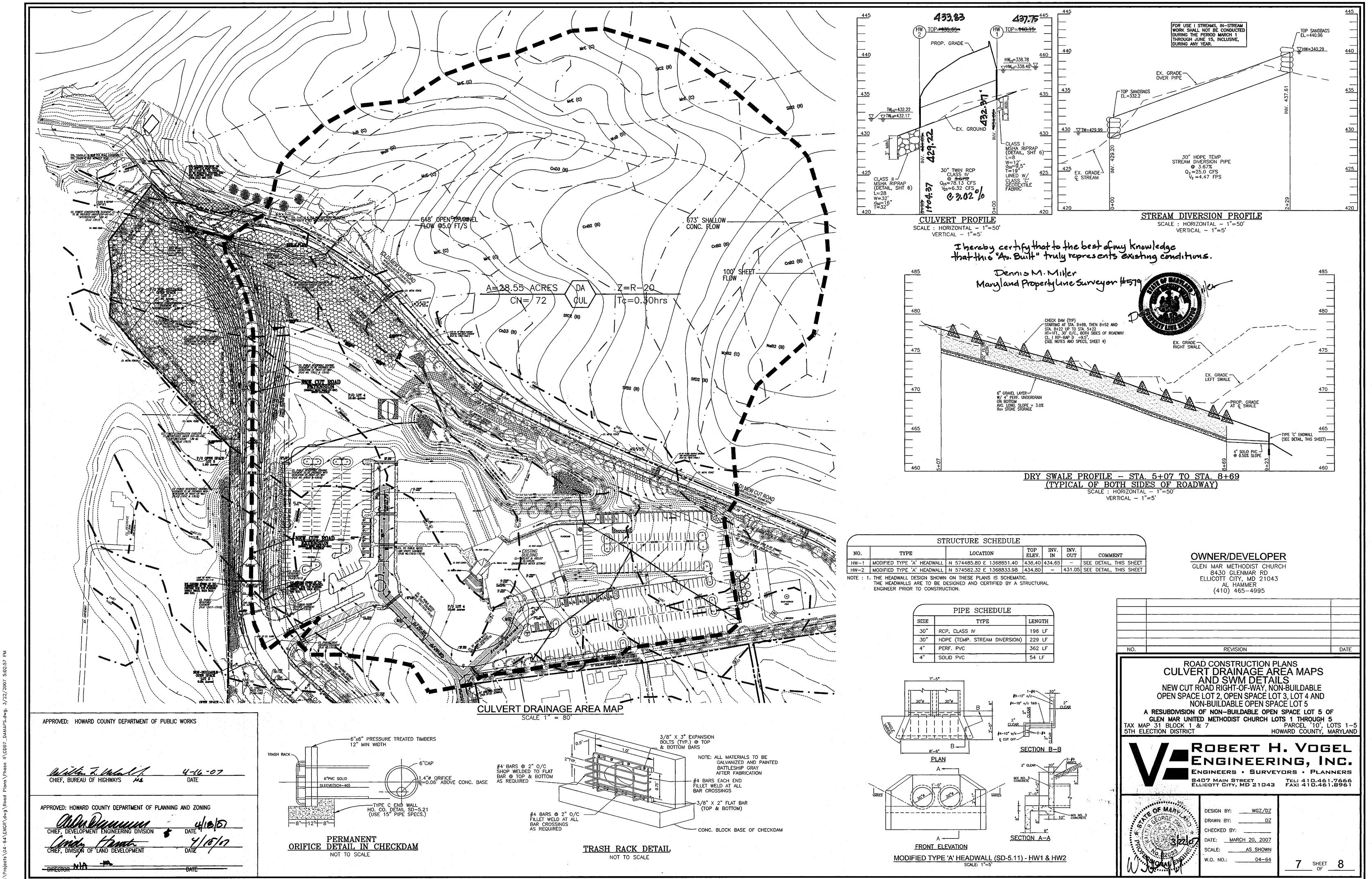
WALTER G. ZAWISLAK, PE No.3203

	•
ESIGN BY: _	WGZ/DZ
RAWN BY:	DZ
HECKED BY:	<u>wgz</u>
ATE: MARCH	1 20, 2007
CALE:	AS SHOWN
/.O. NO.:	04-64

SHEET ___ OF __







06-195

