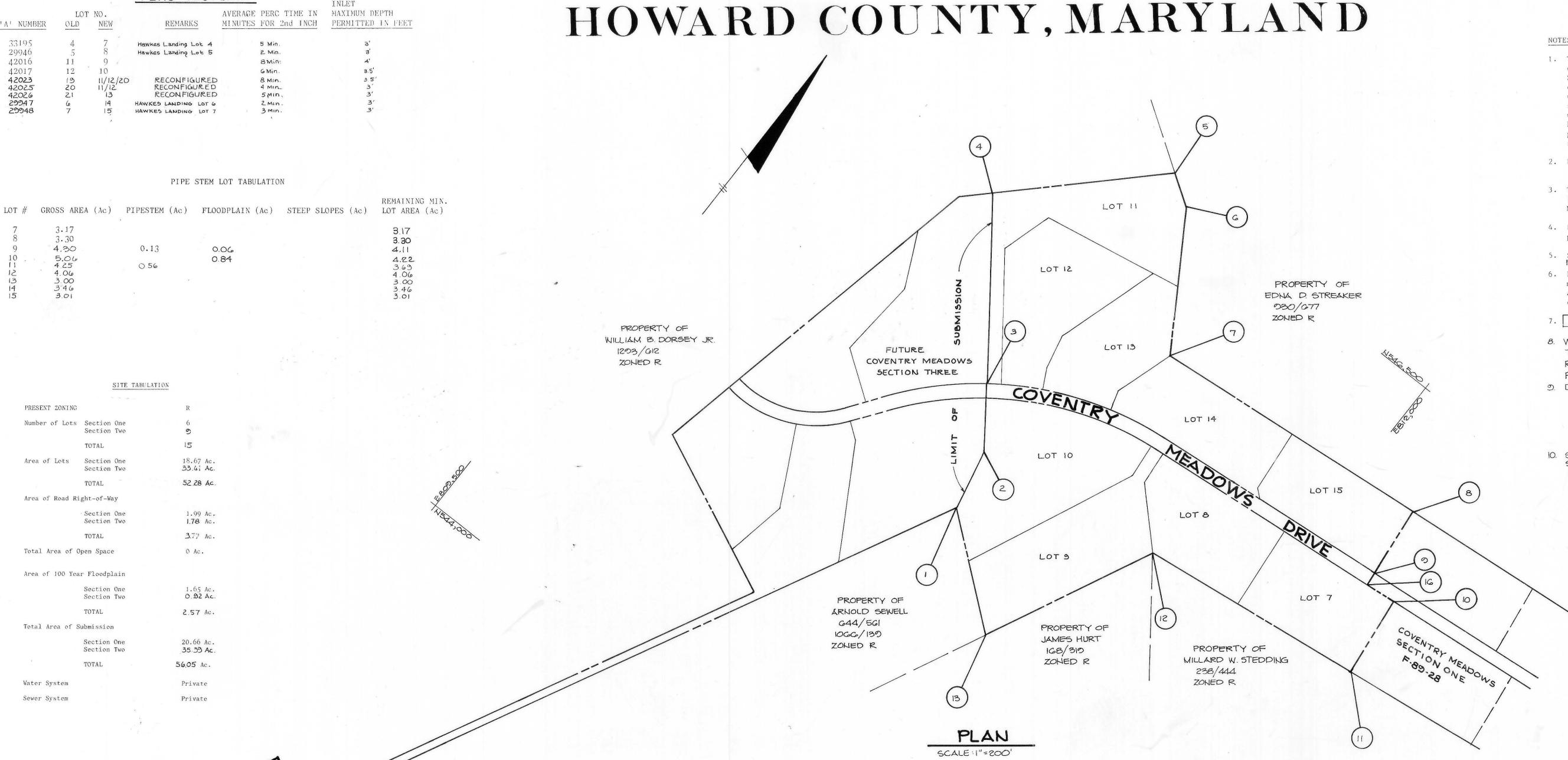
COORDINATES NO NORTH EAST 545148.194 810948.348 545352.29 810900.32 545546.55 810754.27 546098.19 810373.76 546557.972 810829.022 546483.266 810937.915 546032.169 811214.586 546134.754 812235.284 545876.058 812261.283 545837.480 812377.440 545545.137 812406.730 545442.348 811601.274 544860.436 811311.458

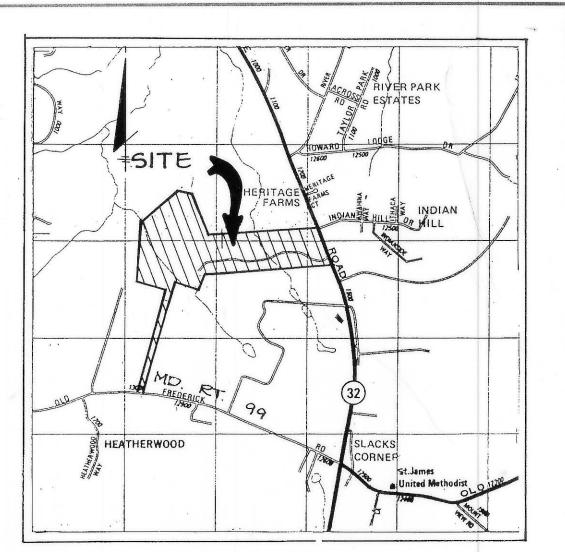
PERC TEST DATA

PRELIMINARY PLAN

COVENTRY MEADOWS

SECTION TWO 3RD ELECTION DISTRICT





VICINITY MAP

SCALE 1"=2000"

- 1. The area shown thus indicates a private sewage easement of approximately 10,000 square feet as required by the Maryland State Department of Health and Mental Hygiene for individual disposal. Improvements of any kind in this area are restricted until public sewage is available and servicing any residential structures on this site. This easement shall become null and void upon connection to a public sewage. The County Health Officer shall have the authority to grant variances for encroachments into the private sewage easement. Recordation of a modified sewage easement shall not be necessary.
- 2. Percolation test holes shown hereon have been field located as shown DARK DOT APPROVED and
 DISAPPROVED.
- 3. The lots shown hereon comply with the minimum ownership width and lot areas as required by the Maryland State Department of Health and
- 4. Percolation areas and water wells for adjoining lots are shown where
- 5. See Office of Planning and Zoning file: 5-88-70 WP-88-100 FWP-88-128
- 6. For flag or pipestem lots, refuse collection, snow removal and maintenance to be provided at the junction of the flag of pipestem and the road right of way and not onto the flag or pipestem
- denotes 25% steep slopes.
- 8. WP-88-100 AND WP-88-123 IS A WAIVER OF SECTION 16,120 OF THE HOWARD COUNTY SUBDIVISION AND LAND DEVELOPMENT REGULATIONS WHICH REQUIRES SUBMITTAL OF A PRELIMINARY PLAN FOR COVENTRY MEADOWS SECTION ONE.
- 9. DRIVEWAY CULVERTS WILL BE REQUIRED FOR THE FOLLOWING LOTS CULVERT SIZE (In.)

10. STORMWATER MANAGEMENT FOR THE ROAD WILL BE PROVIDED BY STONE FILTER DITCH PROTECTION ACROSS SIDE DITCHES.

10.		SHEET INDEX	
1	TITLE SHEET		
2	PRELIMINARY PLAN		
APPLICATION OF THE PERSON NAMED IN			- We RESIZED
DATE	NO.	REVISION	

THE DICKEY FAMILY % WALTER JOHNSON PRUDENTIAL - BACHE SECURITIES 250 W. PRATT STREET BALTIMORE, MARYLAND

COVENTRY MEADOWS

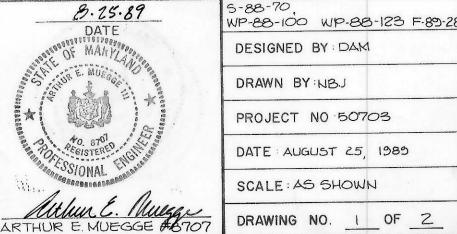
HOWARD COUNTY, MARYLAND

(SECTION TWO LOTS 7-15) AREA TAX MAP NO.0 ZONED R PARCEL 71 3rd ELECTION DISTRICT

TITLE SHEET

RIEMER MUEGGE & ASSOCIATES, INC. A Land Planning, Engineering and Consulting Firm

3105 North Ridge Road Ellicott City, Maryland 21043 FAX: 301-750-3176 301-461-2690



DESIGNED BY : DAM DRAWN BY : NBJ PROJECT NO 50703 DATE : AUGUST 25 1989 SCALE: AS SHOWN

DRAWING NO. 1 OF Z

APPROVED: For private water and private sewerage systems

8-18-89

