	COORDINATE	TABLE
N <i>O</i> .	NORTH	EAST
١	499,927.46	815,188.01
2	500,138.75	815,141.41
3	500,179.08	815,325.95
4	500,333.26	815,291.95
5	500, 396 .52	815,588.50
G	500,612.82	815,728.96
7	500,858.31	815,495.48
8	501,247.53	814,857.97
9	500,708.02	813,736.866
10	500,400.00	813,490.00
	499,671.05	813,241.95
12	499, 541.76	813,265.76
13	4 77, 639,88	813,798.59
14	499,744.30	814,319.34

PRELIMINARY PLAN CLARKSVILLE MANOR **5TH ELECTION DISTRICT** HOWARD COUNTY, MARYLAND

SITE TABULATION

Present 2	Coning		R				
Total Num	nber of Lots	,	17				
Total Num	nber of REsident	ial Lots	17				
Total Are	ea Lots		52.380	فا شا تا ت			
Total Are	ea Road Right-of	-way	310	Acres			
Total Are	ea Open Space		0	Acres			
Total Are	ea in 100-year F	loodplain	0	Acres			
Total Are	ea this Submissi	on	55.484	Acres			
Water Sys	stem		Private				
Sewer Sys	stem	-	Private				
PIPE STE	PIPE STEM CHART						
			RESULT	•			
LOT NO,	TOTAL LOT AREA	PIPE STEM AREA	MIN, LOT	AREA			
5	3.48 ± AC.	0,40 ± Ac.	3,08±,	ΔC,			
B	3,11±AC.	0.10 ± Ac,	3.01 ± 4	Δc,			
15	3.30 ¥ AC.	$Q_{11} = \Delta C_{1}$	3.19± 4	Δc.			

LOT NO

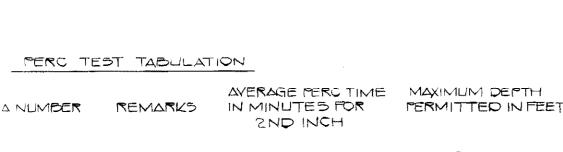
NEW

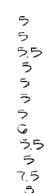
-19

19

.....

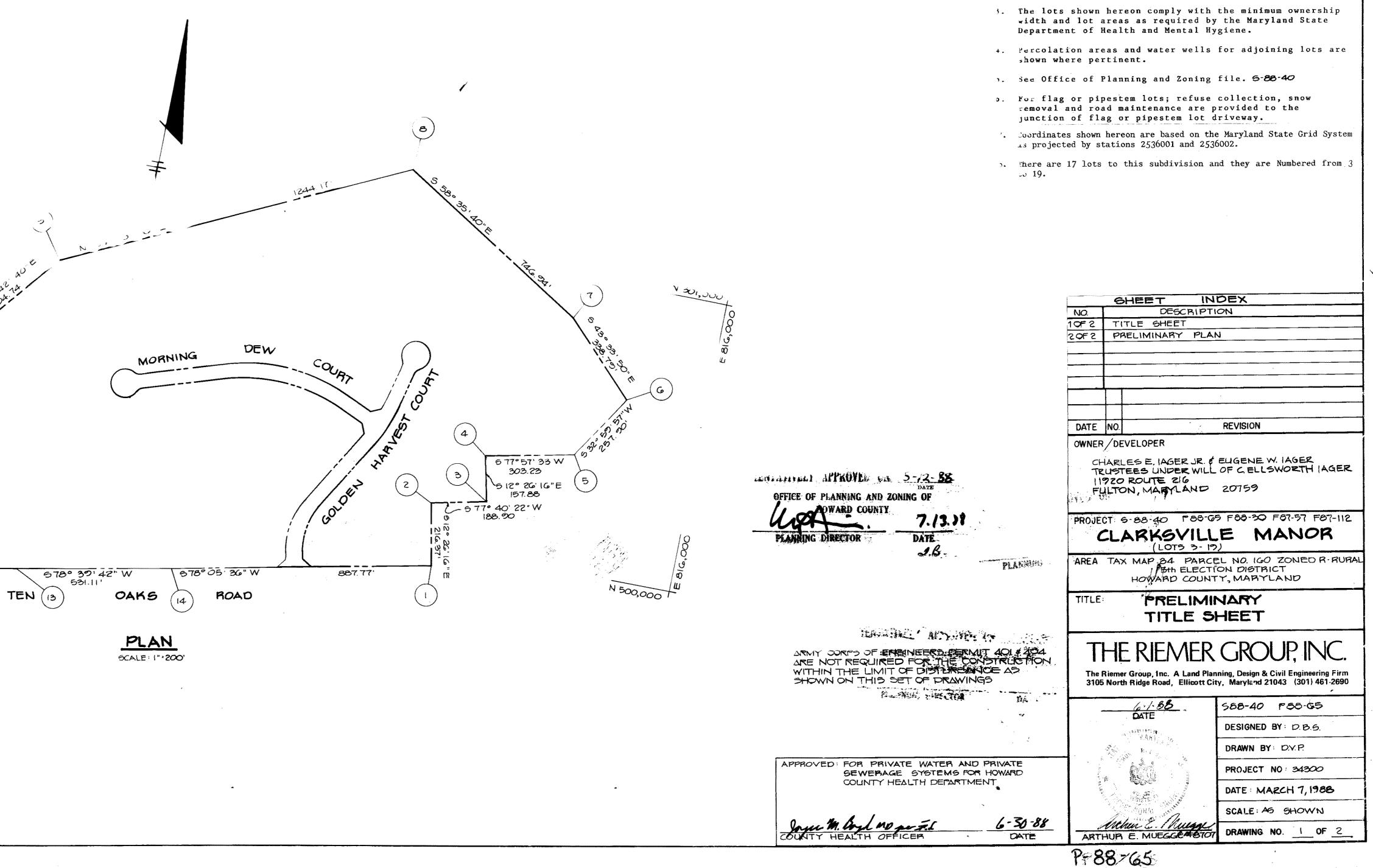
$^{3}\Delta C$,	V,40 = Ac.	$D_{i} O O^{I} \Delta C_{i}$
AC.	$0.10 \pm \Delta c$	3.01 ± Ac,
ŧ ДС.	$Q_{11} \pm \Delta C_{2}$	3.19± Δc.

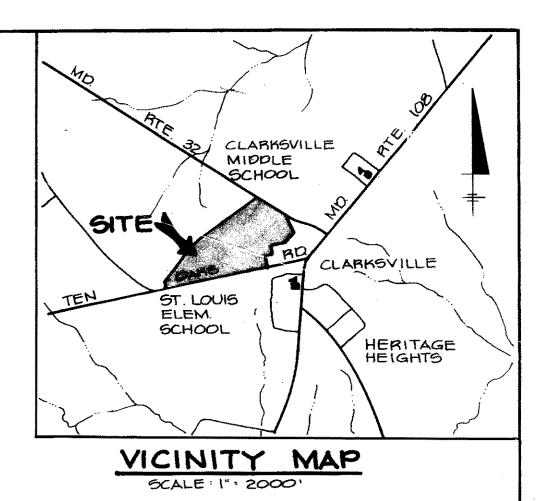




6 79° 33' 56" W 732. 28

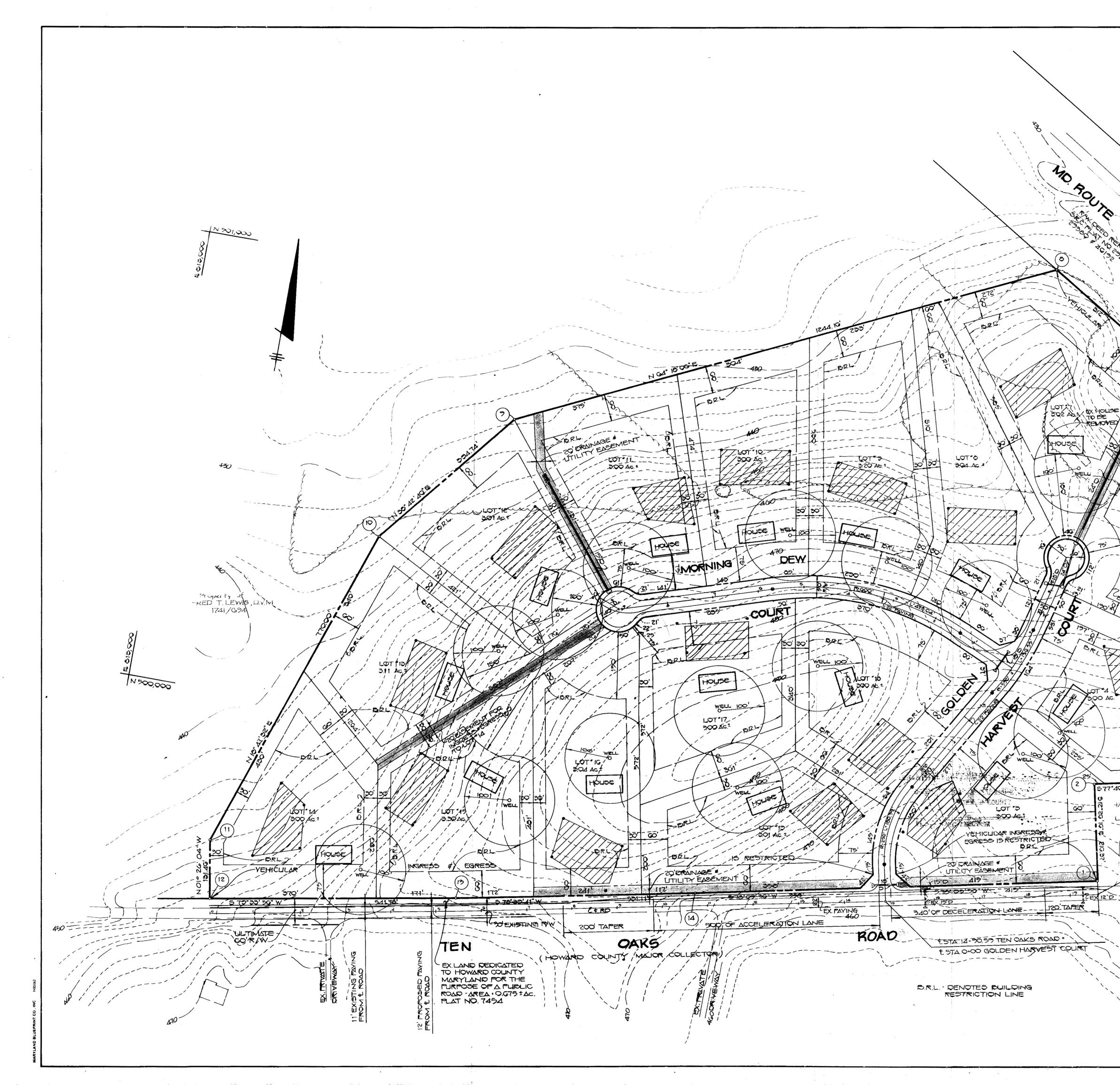
うう





NOTES:

- sewage easement of approximately 10,000 square feet as required by the Maryland State Department of Health and Mental Hygiene for individual disposal. Improvements of any kind in this area are restricted until public sewage is available and servicing any residential structures on this site. This easement shall become null and void upon connection to a public sewage. The County Health Officer shall have the authority to grant variances for encroachments into the private sewage easement. Recordation of a modified sewage easement shall not be necessary.
- 2. Percolation test holes shown hereon have been field located as shown 🕒 DARK DOT.



6 LOT'G 3.18 Ac.2 EX. ROAD TO BE-LOT 348 140 OG - MELLO HOUSE WELLO ZEPP PROPERTY PLAT NO. 3822 LOT 1 503.23 0 577 57'33"W CLARKOVILLEMMANC PLAT NO. 7292 LOT 2 രാ REVISION DATE NO. OWNER / DEVELOPER CHARLES E, IAGER JR. & ELIGENE W, IAGER TRUSTEES UNDER WILL OF C, ELLSWORTH IAGER 11920 ROUTE 216 103.70 577'40'22"W, 180.00' (> FULTON, MARYLAND 20759 HAN & SHIPLEY WHYTE ----PROJECT: 500-40 188-65 500-30 507-112 507-57 1644 , F. 43 CLARKSVILLE MANOR · ~ ~ ~ - -ARÉA TAX MAP 34 PARCEL NO IGO ZONED R-RURAL 5th ELECTION DISTRICT HOWARD COUNTY, MARYLAND AN ALLE TITLE STA 19+00 PRELIMINARY PLAN +>===== 470 TENTATIVELY APPROVED ON 5-12-88 OFFICE OF PLANNING AND ZONING OF THE RIEMER GROUP, INC. The Riemer Group, Inc. A Land Planning, Design & Civil Engineering Firm 3105 North Ridge Road, Ellicott City, Maryland 21043 (301) 461-2690 -· 7.18.88 PLANNING DIRECTOR DATE 6.1.88 588-40 **F88-6**5 JB DATE DESIGNED BY DDD DRAWN BY: DV.P. PROJECT NO 34,300 DATE : MARCH 7, 1988 APPROVED: FOR PRIVATE WATER AND PRIVATE SEWERAGE SYSTEMS FOR HOWARD COUNTY HEALTH DEPARTMENT MULLING MULLING 6-30.88 KOUNTY HEALTH OFFICER 24 DATE SCALE: 1"= 100" ARTHUR E. MUEGGE METOT DRAWING NO. 2 OF 2 P-88-65