820800.425 507476.277 507103.731 820603.910 507067.885 506933.413 506854.116 506723.172 506295.653 506094.035 505656.947

505659.884 505764.975 505688.213

505972.699

506124.173 506214.422 506384.535 506820.418 507256.100 508435.374 508406.705

508326.598 508264.588 507540.859

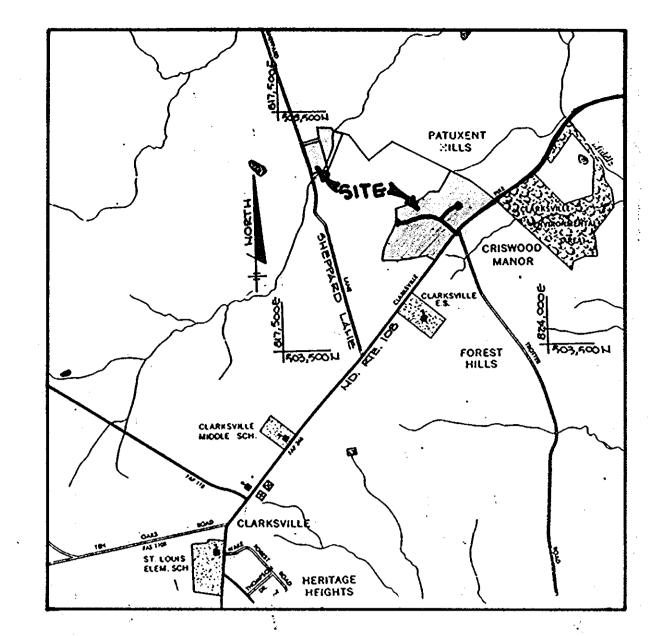
508188.733

500978.622

TITLE SHEET PRELIMINARY PLAN

PRELIMINARY PLAN CLEARVIEW ESTATES SECTION 1

ELECTION DISTRICT NO. 5 HOWARD COUNTY, MARYLAND



PERC TEST DATA

818106.894

RECONFIGURED RECOMFIGURED

> N 508,500 N 508,500 LOT 13 N 507,750

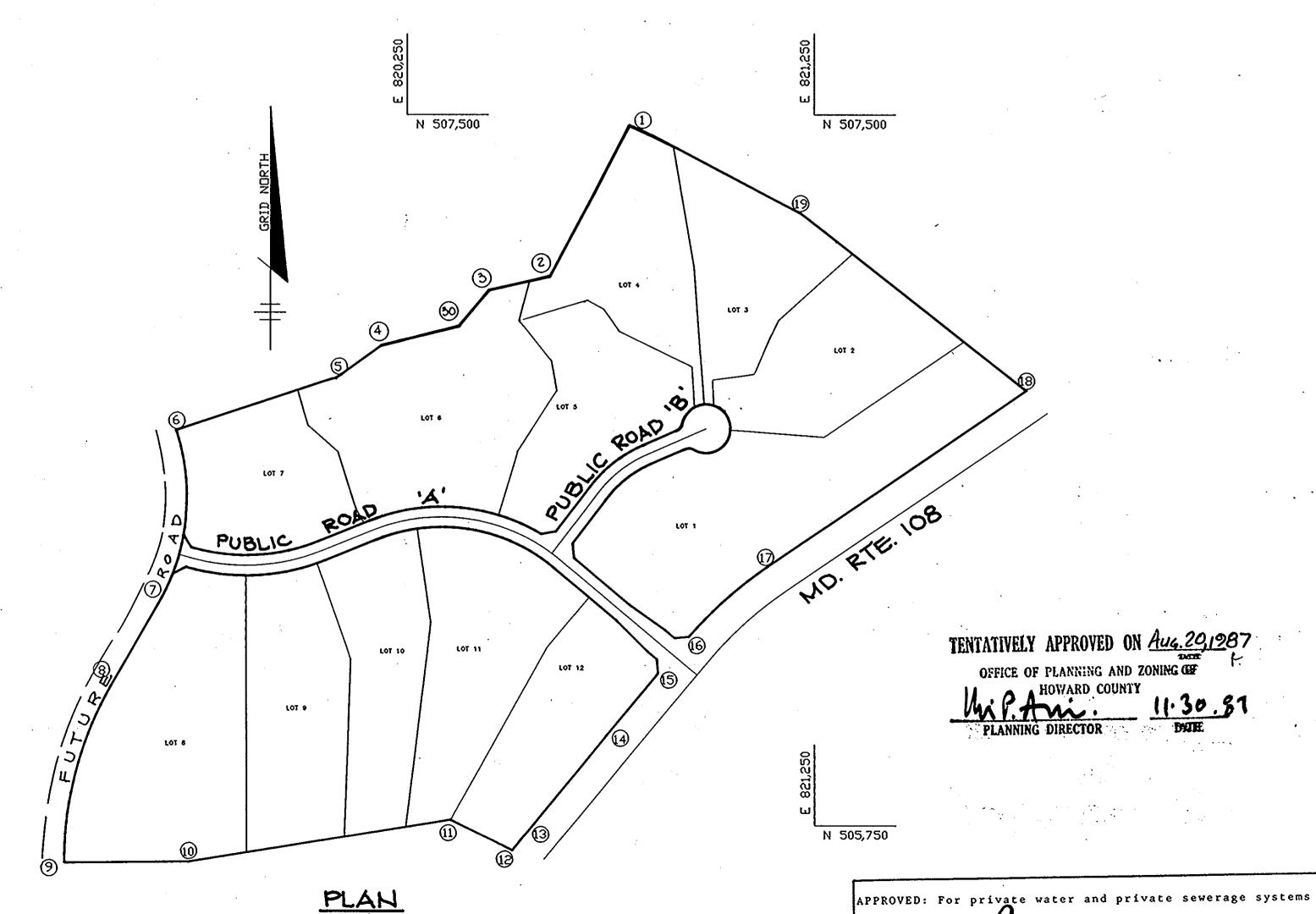
NOTES:

- 1. The area shown thus ///////////////indicates a private sewage easement of minimum 10,000 square feet as required by the Maryland State Department of Health and Mental Hygiene for individual disposal. Improvements of any kind in this area are restricted until public sewage is available and servicing any residential structures on this site. This easement shall become null and void upon connection to a public sewage. The County Health Officer shall have the authority to grant variances for encroachments into the private sewage easement. Recordation of a modified sewage easement shall not be necessary.
- 2. Percolation test holes shown hereon have been field, located as shown • DARK DOT. approved and dot and circle (disapproved)
- 3. The lots shown hereon comply with the minimum ownership width and lot areas as required by the Maryland State Department of Health and Mental Hygiene.
- 4. Percolation areas and water wells for adjoining lots are shown where pertinent.
- 5. See Office of Planning and Zoning file, 5-86-95
- 6. For flag or pipestem lots; refuse collection, snow removal and road maintenance are provided to the junction of flag or pipestem lot driveway.

SITE TABULATION

Present Zoning	R
Total Number of Lots	14
Total Number of Residential Lots	14
Total Area Lots	57.16
Total Area Road Right-of-way	2.37
Total Area Open Space	0
Total Area in 100-year Floodplain	3.58
Total Area this Submission	59.53
Water System	Private
Sewer System	Private

Acres Acres Acres Acres Private



HIGHTOWER PARTNERSHIP 10005 OLD COLUMBIA RD. COLUMBIA, MD 21046

REVISION


CLEARVIEW ESTATES SECTION ONE (LOTS 1- 14)

PARCEL 30 & 40 AREA TAX MAP 20\$35 5TH ELECTION DISTRICT HOWARD COUNTY MARYLAND

TITLE SHEET

THE RIEMER GROUP, INC.

The Riemer Group, Inc. A Land Planning, Design & Civil Engineering Firm 3105 Health Park Drive, Ellicott City, Maryland 21043 (301) 461-2690



5-86-95 DESIGNED BY: W.C.W DRAWN BY: H. A. L. PROJECT NO: 31300 DATE: 7-2-87

SCALE: AS SHOWN DRAWING NO. 1 OF 2

11-3-87

DATE NO.

OWNER / DEVELOPER

