Oakland Mills Road - West

Stray current tests were conducted at the intersection of Oakland Mills Road and Thunder Hill Road, approximately 50 feet south from the Colonial pipelines. A map and a photograph of the location are shown below in Figure 73 and Figure 74, respectively. Measured stray currents indicate a maximum peak-to-peak potential shift of 1.80 volts on the north-south axis.

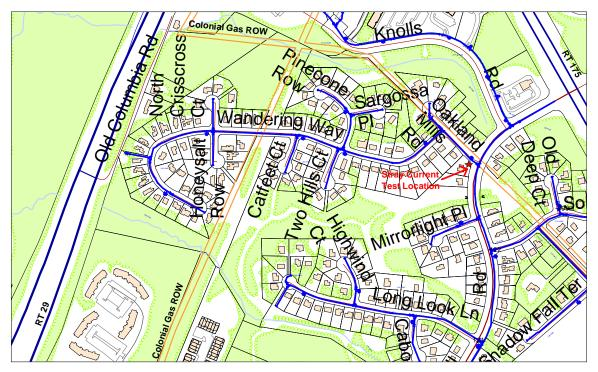
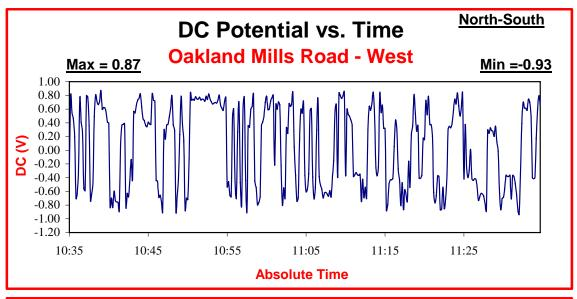
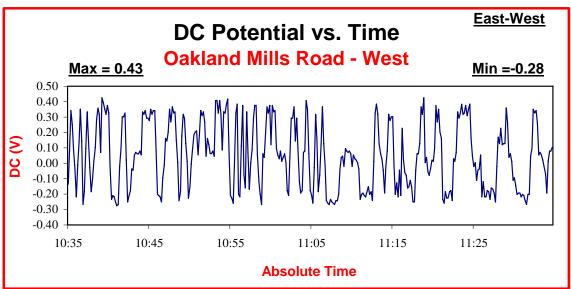


Figure 73 - Stray current test location Oakland Mills Road - West



Figure 74 - Measuring stray currents at the location Oakland Mills - West





Location:	Oakland Mills Road & Thunder Hill Road	
GPS Location:	N 39° 13.116', W 76° 50.448'	
	North-South	East-West
Date:	10/11/2006	10/11/2006
Time:	10:35:01	10:35:01
Maximum (V):	0.87	0.43
Minimum (V):	-0.93	-0.28
DC Potential Shifts (V):	1.80	0.71