HO-950 8112 Washington Boulevard Waterloo vicinity

Description:

The house at 8112 Washington Boulevard is a one-story, three-bay by two-bay frame structure, typically referred to as a Cape Cod, with stucco covering the walls and foundation, and a gable roof with asphalt shingles and a northwest-southeast ridge. The house faces northeast, is set well back from the road on a wooded lot, and has been severely vandalized. The northeast elevation has a center entrance with a modern deck in front of it, a one-over-one sash with a brick sill in the east bay and paired two-over-two sash in the north bay, with the stucco around it patched. The eaves are boxed. The northwest elevation has an exterior brick chimney on a CMU foundation in the north bay, with stuccoed-over small window openings on either side. The west bay has a boardedup opening, and there is another in the gable end. The southeast elevation has two boarded-up window openings with brick sills, with a CMU and steel chimney between them and a window opening in the gable end. The southwest elevation has several nonhistoric additions with aluminum siding and shed roofs. The interior has an open stringer stair in the center that ascends to the northwest, with a partition on the southwest side of the stair. The east room has a fireplace on the northeast end, with a brick mantel. The walls are covered with paneling. There are also rooms in the south, west, and north corners.

Significance:

The house at 8112 Washington Boulevard is a standard Cape Cod probably constructed c. 1930-1950, typically as blue-color housing. Washington Boulevard (Route 1) became a state road in 1906 and was part of what was known as the "Main Street" of the East Coast after 1925, running from Key West, Florida to Fort Kent, Maine. It was always a location for transportation related businesses as well as suburban homes, and this trend seems to have increased after government funds were available to improve the quality of the road. This house fits within that pattern of development, but has been vandalized and has suffered some loss of historical integrity as a result. It was scheduled to be demolished in late 2007.

Maryland Historical Trust Maryland Inventory of Historic Properties Form

Inventory No.

HO-950

1. Name of P	roperty (ind	dicate preferred name)		
historic				
other				
2. Location				
street and number	8112 Washington Boul	evard	8	not for publication
city, town	Waterloo			vicinity
county	Howard			
3. Owner of I	Property (give na	mes and mailing addresses	of all owners)	
name	Mission Road Investors	, LLC		
street and number	25 Corporate Dr., Suite	210	tele	phone
city, town	Burlington	state	MA zip	ode 01803
Contributing F Contributing F Determined E Determined Ir Recorded by	Resource in National Register Resource in Local Historic D ligible for the National Register religible for the National Register HABS/HAER ture Report or Research Register	er District istrict ster/Maryland Register jister/Maryland Register	9	
6. Classificat	ion			
Category district X building(s) structure site object	public agricu _X private defense both domese educate funera	recreation/or recreation/or recreation/or religion social transportation transportation work in profument unknown care X vacant/not	Contribution	0 buildings 0 sites 0 structures

7. Des	7. Description			Inventory No.	HO-950	8
Co	ondition					
_	excellent	_X_	deteriorated			
	good		ruins			

Prepare both a one paragraph summary and a comprehensive description of the resource and its various elements as it exists today.

altered

good fair

The house at 8112 Washington Boulevard is a one-story, three-bay by two-bay frame structure, typically referred to as a Cape Cod, with stucco covering the walls and foundation, and a gable roof with asphalt shingles and a northwest-southeast ridge. The house faces northeast, is set well back from the road on a wooded lot, and has been severely vandalized. The northeast elevation has a center entrance with a modern deck in front of it, a one-over-one sash with a brick sill in the east bay and paired two-over-two sash in the north bay, with the stucco around it patched. The eaves are boxed. The northwest elevation has an exterior brick chimney on a CMU foundation in the north bay, with stuccoed-over small window openings on either side. The west bay has a boarded-up opening, and there is another in the gable end. The southeast elevation has two boarded-up window openings with brick sills, with a CMU and steel chimney between them and a window opening in the gable end. The southwest elevation has several non-historic additions with aluminum siding and shed roofs.

The interior has an open stringer stair in the center that ascends to the northwest, with a partition on the southwest side of the stair. The east room has a fireplace on the northeast end, with a brick mantel. The walls are covered with paneling. There are also rooms in the south, west, and north corners.

8. Signifi			AS A CONTRACTOR OF THE PARTY OF	HO-950
Period	Areas of Significance agriculture archeology X architecture art commerce communications community planning conservation	 economics education engineering entertainment/ recreation ethnic heritage 	fy below health/medicine industry invention landscape architecture law literature maritime industry military	 performing arts philospohy politics/government religion science social history transportation other:
Specific date	es N/A		Architect/Builder N	/A
Construction	n dates c. 1930-50		4	
Evaluation fo	r:			
Na	ational Register	Maryla	and Register	X not evaluated

The house at 8112 Washington Boulevard is a standard Cape Cod probably constructed c. 1930-1950, typically as blue-color housing. Washington Boulevard (Route 1) became a state road in 1906 and was part of what was known as the "Main Street" of the East Coast after 1925, running from Key West, Florida to Fort Kent, Maine. It was always a location for transportation related businesses as well as suburban homes, and this trend seems to have increased after government funds were available to improve the quality of the road. This house fits within that pattern of development, but has been vandalized and has suffered some loss of historical integrity as a result. It was scheduled to be demolished in late 2007.

9. Major Bibliographical References

Inventory No. HO-950

See continuation sheet. footnotes

1	0.	Geo	gra	phical	Data
-			3		

Acreage of surveyed property unknown

Acreage of historical setting

Quadrangle name

Savage

Quadrangle scale 1:24000

Verbal boundary description and justification

The boundaries consist of all of the property on tax map 43, p. 446, which encompasses all of the historic structures.

11. Form Prepared By

name/title	Ken Short		
organization	Howard County Dept. of Planning & Zoning	date	9/17/2008
street and number	3430 Courthouse Drive	telephone	410-313-4335
city or town	Ellicott City	state MD	zip code 21043

The Maryland Inventory of Historic Properties was officially created by an Act of the Maryland Legislature to be found in the Annotated Code of Maryland, Article 41, Section 181 KA, 1974 supplement.

The survey and inventory are being prepared for information and record purposes only and do not constitute any infringement of individual property rights.

return to:

Maryland Historical Trust

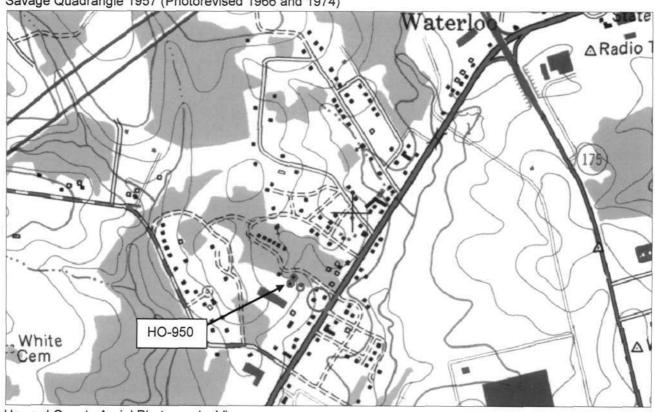
DHCD/DHCP 100 Community Place

Crownsville MD 21032

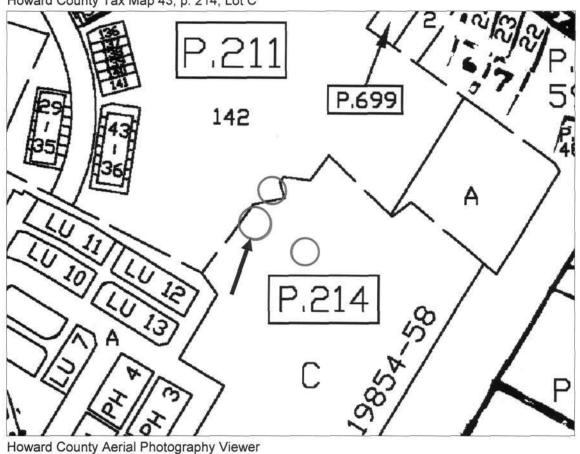
410-514-7600

HO-950 8112 Washington Boulevard (US 1), Jessup, site Savage Quadrangle 1957 (Photorevised 1966 and 1974)

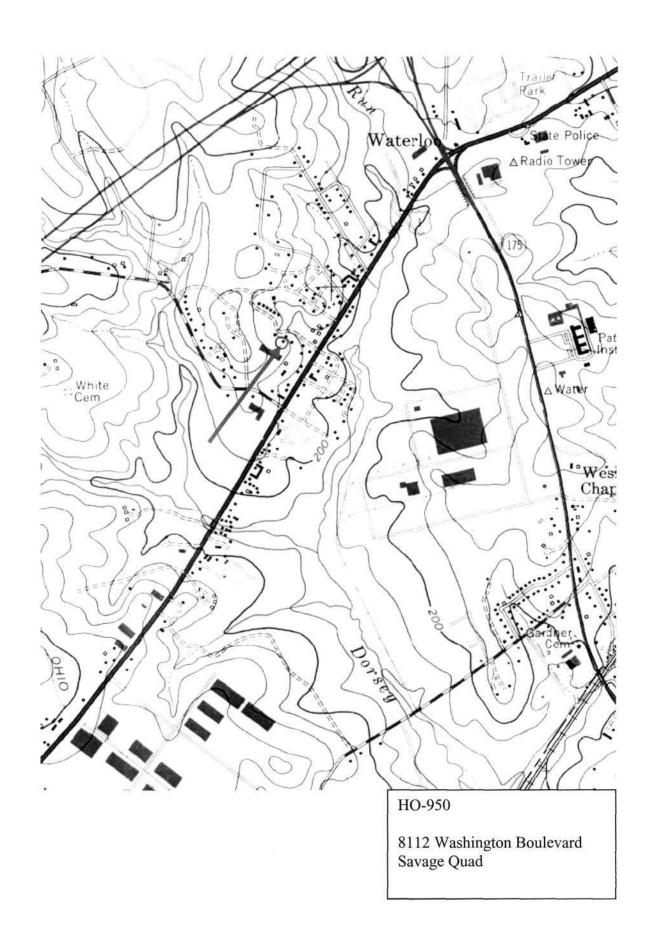
demolished c. 2008











HO-950 8112 Washington Boulevard Howard County, Maryland Ken Short, photographer

Photo Log
Nikon D-70 camera
HP Premium Plus paper
HP Gray Photo print cartridge

HO-0950_20070914_01 Southeast & northeast elevations

HO-0950_20070914_02 Northeast & northwest elevations



40-950 8112 Washington Blud Howard Co mg Ben Short, photographer 9-14-07 Southeast + northeast elevations





111 HO-950 8112 Washington Blod Noward Com Ken Shart, platographer 9-14-07 Northeast + northwest elevations

