HO-929 Dasher Farm Cradlerock Farm Court, Columbia Howard County, Maryland

The Dasher Farm springhouse is located northwest of Cradlerock Farm Court, in the trees southwest of a storm-water management pond in the Village of Owen Brown in Columbia, central Howard County, Maryland. It faces north toward Cradlerock School, and is the only building surviving from the Dasher Farm. The building is a one-story, one-bay square rubble stone structure that is stuccoed and has a gable roof with a north-south ridge and inverted-v-seam metal. The gable ends have board-and-batten siding. The interior is parged and whitewashed. There is no evidence of a trough on the floor. North of the springhouse is a stone cover for a springhead, with a short wall to the west. The south side of the springhouse has a hole at the base, to the east, with a channel running south that is made of stacked stones that are partly squared. This formerly carried water to the stream about 20 feet to the south. To the east of the springhouse are several large stones set into the hill providing steps down to the springhouse.

After the death of Hammond Dorsey his Elkhorn Farm was divided among his heirs and lot five of this division, consisting of 90 acres, was sold in 1919 to Maurice and Dora Dasher. According to Grace Dasher's recollections, her father-in-law started in 1918, probably taking possession before the deed to the property had been executed. By the late 1940s Dasher's sons, Irvin and George, had joined him and the business was known as M. E. Dasher & Sons. They added 480 acres in 1949, though Maurice continued to live on his original 90-acre tract. The Rouse Company purchased most of the farm in 1963 as part of the development of Columbia, with the Dashers retaining five acres with the house and outbuildings. The Dasher Green neighborhood of the Village of Owen Brown, and several schools, were built on much of the farm land. Grace Dasher sold off the remainder of the farm to a trust for her children in 1993, and they sold the land to a developer. All of the buildings except the springhouse were demolished in 1995 and townhouses built on the property. Photographs of the property show a 1 1/2-story frame house with a gable roof and a small cross-gable on the front that held a lunette. The house had a three-bay front and was four bays deep, with a two-story ell on the rear. There was a one-story porch across the whole front. The front door was apparently in the center, and there was paired sash in the center of the second story. Also on the property were a one-story frame barn or stable and several other frame sheds, as well as the springhouse. At least the house and springhouse must have predated the Dasher's ownership of the farm. It was probably a tenant farm of Dorsey's, since he lived in a stone house on the farm (which burned in 1971).

Maryland Historical Trust Maryland Inventory of Historic Properties Form

Inventory No. HO-929

1. Name of Property (indicate preferred name) historic Dasher Farm other 2. Location street and number not for publication Cradlerock Farm Court Х city, town Columbia vicinity county Howard 3. Owner of Property (give names and mailing addresses of all owners) name Cradlerock Farm Homeowners street and number telephone 839 Elkridge Landing 'road city, town Linthicum state MD zip code 21090 4. Location of Legal Description courthouse, registry of deeds, etc. Howard County Courthouse tax map and parcel: 36-46 city, town liber folio Ellicott City 4500 410 5. Primary Location of Additional Data Contributing Resource in National Register District Contributing Resource in Local Historic District Determined Eligible for the National Register/Maryland Register Determined Ineligible for the National Register/Maryland Register Recorded by HABS/HAER Historic Structure Report or Research Report Other 6. Classification Catanam monshin Current Eunstion Deseures Count

Category	Ownership	Current Function		Resource C	ount	
distric	public	agriculture	landscape	Contributing	Noncontri	ibuting
X buildin	public	commerce/trade	recreation/culture	1	0	buildings
structu	F	defense	religion	0	0	sites
site	ire both	domestic	social	0	0	structures
0.000 (0.000) (0.000) (0.000) (0.000 (0.00) (0.000(education	transportation	0	0	objects
object		funerary	work in progress	1	0	Total
		government	unknown			
		health care	X vacant/not in use	Number of C	ontributin	g Resources
		industry	other:	previously lis	sted in the	Inventory
/				0		

7. Description

Condition

 excellent	_X_	deteriorated
 good		ruins
 fair		altered

Prepare both a one paragraph summary and a comprehensive description of the resource and its various elements as it exists today.

The Dasher Farm Springhouse is located northwest of Cradlerock Farm Court, in the trees southwest of a storm-water management pond in the Village of Owen Brown in Columbia, central Howard County, Maryland. It faces north toward Cradlerock School, and is the only building surviving from the Dasher Farm.

The building is a one-story, one-bay square rubble stone structure that is stuccoed and has a gable roof with a north-south ridge and inverted-v-seam metal. The gable ends have board-and-batten siding. The north elevation has a doorway, with the door missing. There are window openings on the east and west elevations, and the openings have been enlarged because stones have been broken out. The window frames are on the ground and are constructed with cut nails. The eaves are open.

The interior is parged and whitewashed. There is no evidence of a trough on the floor. The roof has circular-sawn rafters that are mitered and butted at the ridge, and fastened with wire nails.

North of the springhouse is a stone cover for a springhead, with a short wall to the west. The south side of the springhouse has a hole at the base, to the east, with a channel running south that is made of stacked stones that are partly squared. This formerly carried water to the stream about 20 feet to the south. To the east of the springhouse are several large stones set into the hill providing steps down to the springhouse.

8. Signifi	cance		Inventory No. HO-929				
Period	Areas of Significance	Check and justify below					
1600-1699 1700-1799 X_ 1800-1899 1900-1999 2000-	 agriculture archeology architecture art commerce communications community planning conservation 	 economics education engineering entertainment/ recreation ethnic heritage exploration/ settlement 	 health/medicine industry invention landscape architecture law literature maritime industry military 	 performing arts philospohy politics/government religion science social history transportation other: 			
Specific dat	es n/a		Architect/Builder n/	a			
Constructio	n dates						
Evaluation fo	r.						
N	ational Register	Maryla	and Register	X not evaluated			

After the death of Hammond Dorsey his Elkhorn Farm was divided among his heirs and lot five of this division, consisting of 90 acres, was sold in 1919 to Maurice and Dora Dasher. According to Grace Dasher's recollections, her father-in-law started in 1918, probably taking possession before the deed to the property had been executed. By the late 1940s Dasher's sons, Irvin and George, had joined him and the business was known as M. E. Dasher & Sons. They added 480 acres in 1949, though Maurice continued to live on his original 90-acre tract. The Rouse Company purchased most of the farm in 1963 as part of the development of Columbia, with the Dashers retaining five acres with the house and outbuildings. This was a common pattern with Rouse's development, with the intention apparently that the remaining land would be too small to develop and the old buildings would be protected. Farming continued on the land for some years after, since only portions of the large tract were developed at a time, but the cows were removed from the farm in 1976. The Dasher Green neighborhood of the Village of Owen Brown, and several schools, were built on much of the farm land. Grace Dasher sold off the remainder of the farm to a trust for her children in 1993, and they sold the land to a developer. All of the buildings but the springhouse were demolished in 1995 and townhouses built on the property. This action again spurred futile calls for tougher local historic preservation laws.

Photographs of the property show a 1 1/2-story frame house with a gable roof and a small cross-gable on the front that held a lunette. The house had a three-bay front and was four bays deep, with a two-story ell on the rear. There was a one-story porch across the whole front. The front door was apparently in the center, and there was paired sash in the center of the second story. Also on the property were a one-story frame barn or stable and several other frame sheds, as well as the springhouse. At least the house and springhouse must have predated the Dasher's ownership of the farm. It was probably a tenant farm of Dorsey's, since he lived in a stone house on the farm (which burned in 1971).

Notes:

"Port in a Storm," Howard County Times, 21 February 1991, pp. 38-40. Kristen Henley-Hills, "Local Push to put Teeth in Historic Preservation," Columbia Flyer 23 March 1995. Copies of the articles and photographs are in the collection of Ms. Stephanie Noonan and her students at Cradlerock School, who generously shared them with me.

Celia M. Holland, Old Homes and Families of Howard County, Maryland (Author, 1987), pp. 416-19.

9. Major Bibliographical References

See continuation sheet. Footnotes.

10. Geographical Data

Acreage of surveyed property	1.5 A		
Acreage of historical setting	90 A		
Quadrangle name	Savage	Quadrangle scale	1:24000
Quadrangle name	Savage	Quadrangle scale	1:2400

Verbal boundary description and justification

The boundary runs just southeast of the pond, north to the property line, west along the property line 300 feet, south to the stream, and along the stream back to the pond.

11. Form Prepared By

name/title	Ken Short		
organization	Howard County Dept. of Planning & Zoning	date	7/23/2007
street and number	3430 Courthouse Drive	telephone	410-313-4335
city or town	Ellicott City	state MD	zip code 21043

The Maryland Inventory of Historic Properties was officially created by an Act of the Maryland Legislature to be found in the Annotated Code of Maryland, Article 41, Section 181 KA, 1974 supplement.

The survey and inventory are being prepared for information and record purposes only and do not constitute any infringement of individual property rights.

return to: Maryland Historical Trust DHCD/DHCP 100 Community Place Crownsville MD 21032 410-514-7600 Inventory No. HO-929

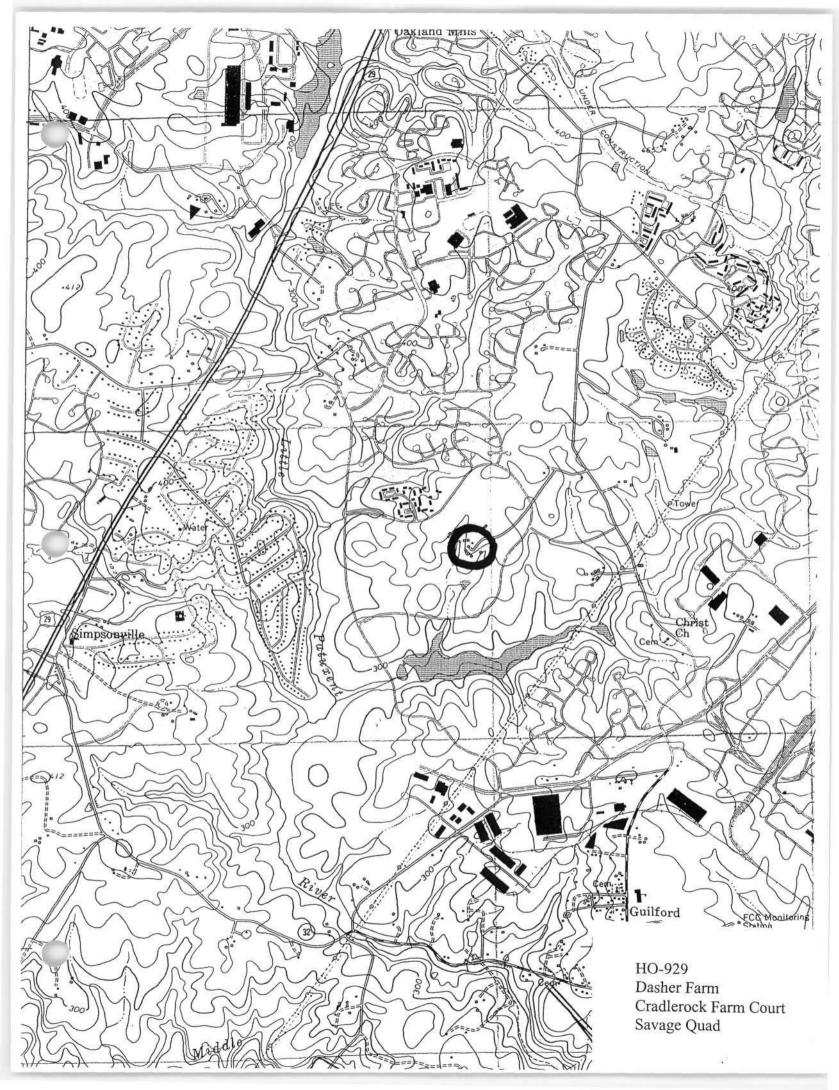
HO-929 Lasher Farm Cradlerock Farm Court CHAIN OF TITLE


GRANTOR/HOME	GRANTEE/HOME	DATE	LIBER/ FOLIO	INSTRU- MENT	CONSIDER -ATION	ACREAGE	NOTES
Howard Research & Development Corp./MD	Irvin P. & Grace M. Dasher (H/W)/?	12.7.1982	CMP 1138-553	Deed – fee simple	\$5.00	1) .567 A 2) .092 A 3) .340 A	
C. Aileen Ames/?	Irvin P. & Grace M. Dasher (H/W)/?	2.6.1968	CMP 482-510	Deed – fee simple	\$5.00	5A	2 parcels
Irvin P. & Grace M. Dasher (H/W) Maurice E. & Dora V. Dasher (H/W)/?	C. Aileen Ames	2.6.1968	DMP 482-507	Deed – fee simple	\$5.00	1) 5 A 2) 4A 3) 6A 4) .798 A 5) .243 A	5
Howard Research & Development Corp./MD	Irvin P. & Grace M. Dasher (H/W) Maurice E. & Dora V. Dasher (H/W)/?	2.6.1968	CMP 482-504	Deed – fee simple	\$4.00	a) .798 A b) .243 A	
Potomac Estates, Inc./MD	Howard Research & Development Corp./MD	5.31.1963	WHH 400-727	Deed – fee simple	\$5.00	?	8 separate tracts
Irvin P. & Grace M. Dasher (H/W/ George H. & H. Marie Dasher (H/W) Maurice E. & Dora V. Dasher (H/W)	Potomac Estates, Inc./MD	5.9.1963	399-480	Deed – fee simple	\$5.00	697.505 A - 10.9 A - 1.2 A - 6 A - 4 A -5A = 670 A	
Maurice E. & Dora V. Dasher (H/W)/Howard	Irvin P. & Grace M. Dasher (H/W) George H. & H. Marie Dasher (H/W)/?	11.18.1958	RHM 323-515	Deed – fee simple	\$5.00	x) 90A -5+ A 7A -1.2 A y) 16A2A z) 101A4A = 200 A	x) farm on which Grantors have resided for years
Thomas Hardy Jarvis & wf. Nettie E./Howard	M. E. Dasher & Sons	1.4.1949	208-151	Deed – fee simple	\$5.00	480.3 A	2 farms

HO-929 Dasher Farm Cradlerock Farm Court CHAIN OF TITLE


GRANTOR/HOME	GRANTEE/HOME	DATE	LIBER/ FOLIO	INSTRU- MENT	CONSIDER -ATION	ACREAGE	NOTES
Howard Dorsey/Howard	Maurice E. & Dora V. Dasher (H/W)/Howard	6.6.1919	107-437	Deed – fee simple	\$5.00	90-3-20 ARP	Lot 5 of Elkhorn Farm of late Hammond Dorsey
Elizabeth Z. Dorsey	Hammond Dorsey	7.31.1857	WHW 18-309				
Reuben M. Dorsey	Hammond Dorsey	12.30.1869	WWW 30-55				

2






HO-929 Dasher Farm Cradlerock Farm Court Springhouse, north elevation Ken Short, December 2006 1/4



HO-929 Dasher Farm Cradlerock Farm Court Springhouse, north elevation Ken Short, December 2006 1/4



HO-929 Dasher Farm Cradlerock Farm Court Springhouse, east & north elevations Ken Short, December 2006 2/4



HO-929 Dasher Farm Cradlerock Farm Court Springhouse, south elevation Ken Short, December 2006 3/4



HO-929 Dasher Farm Cradlerock Farm Court Springhead cover north of springhouse Ken Short, December 2006 4/4

Photograph labels

HO-0929_20061208_01 Dasher Farm Cradlerock Farm Court Howard County, Maryland Springhouse, north elevation Ken Short December 2006 1/4

HO-0929_20061208_02 Dasher Farm Cradlerock Farm Court Howard County, Maryland Springhouse, east & north elevations Ken Short December 2006 2/4

HO-0929_20061208_03 Dasher Farm Cradlerock Farm Court Howard County, Maryland Springhouse, south elevation Ken Short December 2006 3/4

HO-0929_20061208_04 Dasher Farm Cradlerock Farm Court Howard County, Maryland Springhead cover north of springhouse Ken Short December 2006 4/4

HO-929