HO-924 Stirn Farm Tenant House 8914 Old Frederick Road, Ellicott City Howard County, Maryland

The Stirn Farm Tenant House is located at 8914 Old Frederick Road, about 2-1/2 miles northwest of Ellicott City in northeastern Howard County, Maryland. The house faces southwest toward the road, and is set close to the road. It is a two-story, three-bay by one-bay frame structure with a concrete foundation, wood shingle siding over circularsawn vertical boards with wire nails, and a gable roof with inverted-V-seam metal and a northwest-southeast ridge. There is a brick chimney set southeast of center, and there was a two-story ell on the northeast, set to the east, that has recently been demolished. The first story has now been opened up to make one large room with an enclosed straight stair on the southeast and a chimney in the center that is enclosed with new brick veneer. The northwest end was closed off for the straight stair that ascends to the northeast, and there is a stair below it in the north corner that leads to the cellar. The second story has three chambers ranged along the southwest, with a stairway at each end and a passage along the northeast, at the east end.

In 1886 August Stirn purchased the 82-acre farm of John and Caroline Eschrich along the Old Frederick Road. The Stirn Farm Tenant House was probably built in three stages, with the northwest end constructed first, in the late nineteenth century, the southeast end added at the end of the nineteenth or early in the twentieth centuries, and the ell either added or rebuilt in the c. 1930-50 period. Much, if not all, of the work was likely done after Stirn acquired the farm. The tenant house was cut off in 1949 and sold to Floyd McGill. The McGill family owned the house until 2005, when it was purchased for the lot and a new house subsequently constructed behind it. This necessitated the demolition of the ell first, and eventually the entire building.

Maryland Historical Trust Maryland Inventory of **Historic Properties Form**

Inventory No. HO-924

historic	Stirn Farm Ten	ant House					
other							
2. Location							
street and number	8914 Old Frede	rick Road				not for publication	
city, town	Ellicott City				X	vicinity	
county	Howard						
3. Owner of P	roperty	(give names and mail	ling addresses	of all owne	ers)	23	
name	Ariana & Haske	ell Arnold					
street and number	8914 Old Frede	rick Road			telephone 410-209-4883		
city, town	Ellicott City		state	MD	zip code	21042	
courthouse, registry c	Ellicott City	ard county courtinou.			tax map and pa liber 9884	folio 176	
5. Primary Lo	cation of A	dditional Da	ita			,	
	esource in National	Register District					
Contributing R Determined Eli Determined Ine Recorded by H	eligible for the Natio	storic District al Register/Maryland onal Register/Maryland					
Contributing R Determined Eli Determined Ine Recorded by H Historic Structu Other	igible for the Nation eligible for the Natic IABS/HAER ure Report or Resea	storic District al Register/Maryland onal Register/Maryland					
Contributing R Determined Eli Determined Ine Recorded by H Historic Structu Other 6. Classificati	igible for the Nation eligible for the Natio IABS/HAER ure Report or Resea iON	storic District al Register/Maryland onal Register/Maryland			Resource C	Count	

site object

structure

defense domestic

both

- education
- funerary
- government
- health care industry
- religion social transportation work in progress
- unknown
- Χ vacant/not in use
- X other:

Demolished 2006

previously listed in the Inventory

structures

objects

Total

0

0

0

Number of Contributing Resources

0

0

0

0

1

7. Description

Condition

	deteriorated
<u>s -</u> 6	ruins
<u>0-1-1</u> 7	altered
	<u></u>

Prepare both a one paragraph summary and a comprehensive description of the resource and its various elements as it exists today.

The Stirn Farm Tenant House is located at 8914 Old Frederick Road, about 2-1/2 miles northwest of Ellicott City in northeastern Howard County, Maryland.

Exterior

The house faces southwest toward the road, and is set close to the road. It is a two-story, three-bay by one-bay frame structure with a concrete foundation, wood shingle siding over circular-sawn vertical boards with wire nails, and a gable roof with inverted-V-seam metal and a northwest-southeast ridge. There is a brick chimney set southeast of center, and there was a two-story ell on the northeast, set to the east, that has recently been demolished.

On the southwest elevation, the first story has a center doorway with plain head-cut trim. The door has three lying lights over two lying panels and is not original to the frame. The hinges are original to the door, however. There is a six-over-six sash with head-cut trim in the west bay. The south bay has a new picture window that has a large light flanked by a two-over-two sash on each side. The south corner of the building has been ripped out, and is constructed with cut nails. There was a 2 1/2-bay, one-story shed-roofed porch on the southwest. The second story has three six-over-six sash with head-cut trim that is pedimented at the top. There is a wood box cornice, and the soffit of it follows the pitch of the rafters.

The northwest elevation has a door set to the north in the foundation. The first story has a six-over-six sash with pedimented trim to the west and an identical window in the center of the second story. The gable end has tarpaper over top of red vertical boards that contain the ghosts of battens. The southeast elevation has no opening on the first story. The second story has a new one-over-one sash in a new frame, set to the east. The gable end has an opening for a vent in the peak, and it is triangular.

On the northeast elevation, the first-story east bay has rough circular-sawn 2 by 4 studs with wire nails. This whole section was apparently rebuilt, probably when the ell was added. The ceiling here on the interior is exposed, and has the ends of tongue and groove ceiling boards that are blind-nailed with cut nails, then covered over with drywall. The center and north bays on this elevation each have a six-over-six sash with pedimented trim. The second story east bay has diagonal sub-floor and a rebuilt wall. In the ell there was a bathroom to the north with pink tile that had a black tile top edging. The center and north bays match the first story, and the cornice is identical to the southwest elevation. The wood shingles on the first story, between the two windows, are nailed over top of the red vertical-board siding. The metal roof is laid over wood shingles.

Interior

The cellar is presently under water. The joists are 2 by 8s at the northwest end that run northeast-southwest and are sash-sawn. They have a beam added beneath the center of the joists. The first story has tongue-and-grooved flooring that is 5-1/4 inches wide and runs northwest-southeast. The southeast end was originally a crawl space that was excavated at a later date.

The first story has now been opened up to make one large room with an enclosed straight stair on the southeast and a chimney in the center that is enclosed with new brick veneer. On the southwest wall, the south bay has tongue-and-grooved vertical-board half wainscot with wire nails, and this was covered by drywall. A stud between the south and center bays is a sash-sawn 2 by 4, and there is wide, sash-sawn horizontal board siding on the exterior side. These boards are flush, and are probably sheathing below exposed siding. Just south of the center door is circular-sawn lath with plaster below the drywall. The west doorjamb lath has wire nails. The northeast wall had knotty pine paneling, most of which has been removed, and had lath and plaster with wire nails below it. The northwest end was closed off for the straight stair that ascends to the northeast, and there is a stair below it in the north corner that leads to the cellar. This stair is finished with tongue-and-grooved boards. The windows and doors all have new trim, and there is carpet on the floor. The stair landing has 2 3/8-inch wide pine that runs northeast-southwest. These stairs are old, not a later addition. The windows have ovolo muntins and 8-inch by 10-inch lights. The sash are not pinned, and do not have parting beads or check rails.

Inventory No. HO-924

Maryland Historical Trust Maryland Inventory of Historic Properties Form

Name Stirn Farm Tenant House Continuation Sheet

Number 7 Page 1

The second story has three chambers ranged along the southwest, with a stairway at each end and a passage along the northeast, at the east end. There is drywall, new trim, and carpet or some modern oak parquet flooring through the second story. The southeast end flooring is higher by several inches. The sash are identical to that on the first story. The southeast end flooring is 3 1/4-inch pine that runs northwest-southeast. There is a small hatch at the southeast end that gives access to the attic.

The attic joists are 3 inches by 9-1/2 inches and are set above the plate, because the ceiling of the second story follows the rafter pitch near the eaves for about 9-1/2 inches. The attic is not floored. The rafters are circular-sawn, about 2 by 8s, and have a ridgepole. They support board lath. The northwest end of the attic does not have a ridgepole and appears to be older.

The ell rafters are circular-sawn, approximately 2 by 6s with board lath, and the rafter feet were notched to fit over the plate and nailed to it with wire nails. There was a ridgepole where the rafters were set over the main block roof.

A new house has been constructed on this property, and the rest of this building will be demolished shortly.

8. Significance			Inventory No. HO-924				
Period	Areas of Significance	Check and justify below					
1600-1699 1700-1799 X 1800-1899 X 1900-1999 2000-	 agriculture archeology architecture art commerce communications community planning conservation 	 economics education engineering entertainment/ recreation ethnic heritage exploration/ settlement 	 health/medicine industry invention landscape architecture law literature maritime industry military 	 performing arts philospohy politics/government religion science social history transportation other: 			
Specific date	es n/a		Architect/Builder n/a	a			
Construction	n dates c. 1890, c.1940						
Evaluation fo	r:						
Na	ational Register	Maryla	and Register	X not evaluated			

In 1886 August Stirn purchased the 82-acre farm of John and Caroline Eschrich along the Old Frederick Road, along with "all stock and farming implements and produce on the property" for \$3700. Unfortunately, the 1878 Hopkins Atlas does not show where the farm house was located, but it was almost certainly not right up on the road. The Stirn Farm Tenant House was probably built in three stages, with the northwest end constructed first, in the late nineteenth century, the southeast end added at the end of the nineteenth or early in the twentieth centuries, and the ell either added or rebuilt in the c. 1930-50 period. These dates are based loosely on the construction details visible, however the building has undergone considerable alterations and demolition, and it is possible that the whole main block was built at once and had been remodeled for any number of reasons. It is also possible that the earliest portion was built under the ownership of Eschrich, but much, if not all, of the work was likely done after Stirn acquired the farm. The house was probably built right on the old turnpike road to take advantage of its easy access to and from other locations, and was probably intended to bring in a little extra cash, rather than to provide living space for someone working on the farm.

the history of the resource and its context. (For compliance reports, complete evaluation on a DOE Form - see manual.)

August Stirn died in early 1932 and left the farm to two of his sons, Irvin and Roy. In 1946 Irvin Stirn sold his share to his brother, and Roy's son, Donald. The tenant house was cut off in 1949 and sold to Floyd McGill, with a ground rent that was extinguished in 1953. The McGill family owned the house until 2005, when it was purchased for the lot and a new house subsequently constructed behind it. This necessitated the demolition of the ell first, and eventually the entire building.

9. Major Bibliographical References

See continuation sheet. footnotes.

10. Geographical Data

 Acreage of surveyed property
 .5 A

 Acreage of historical setting
 82 A

 Quadrangle name
 Ellicott City

Quadrangle scale _1:24000

Verbal boundary description and justification The boundary is the property lines.

11. Form Prepared By

name/title	Ken Short		
organization	Howard County Dept. of Planning & Zoning	date	7/23/2007
street and number	3430 Courthouse Drive	telephone	410-313-4335
city or town	Ellicott City	state MD	zip code 21043

The Maryland Inventory of Historic Properties was officially created by an Act of the Maryland Legislature to be found in the Annotated Code of Maryland, Article 41, Section 181 KA, 1974 supplement.

The survey and inventory are being prepared for information and record purposes only and do not constitute any infringement of individual property rights.

return to: Maryland Historical Trust DHCD/DHCP 100 Community Place Crownsville MD 21032 410-514-7600 Inventory No. HO-924

HO-924 Stirn n Tenant House 8914 Old Frederick Road (Route 99) CHAIN OF TITLE

GRANTOR/HOME	GRANTEE/HOME	DATE	LIBER/ FOLIO	INSTRU- MENT	CONSIDER -ATION	ACREAGE	NOTES
Ariana Arnold	Ariana & Haskell Shaun Arnold	2.23.2006	MDR 9884-176	Deed – fee simple	\$0	.5 A	
Arnold S. & Annie E. McGill	Ariana Arnold	7.29.2005	MDR 9446-344	Deed – fee simple	\$326,150	.5 A	
Phillip D. & Doris J. McGill (H/W)	Arnold S. & Annie E. McGill	6.23.1969	CMP 514-651	Deed – fee simple	\$5.00	.5 A	2 deeds
Floyd McGill/Howard	Phillip D. McGill/?	3.19.1952	MWB 231-101	Deed of Assignment	\$1.00	.5 A	Reserving a home in the dwelling to Floyd; \$1.00 ground rent A
Charles W. Brunsman & wf. Alice A./Carroll	Phillip D. McGill/?	10.9.1953	MWB 251-128	Deed – fee simple	\$1.00	.5 A	В
A. Roy & Gertrude M. Stirn (H/W)/Howard	Charles W. & Alice A. Brunsman (H/W)	6.11.1952	MWB 233-98	Deed – fee simple	\$1.00	.5 A	Subject to leasehold B
A. Roy & Gertrude M. Stirn (H/W) Donald R. & Gladys V. Stirn (H/W)/Howard	Floyd McGill/Howard	5.7.1949	MWB 211-337	Lease	\$1.00/year for 99 yrs.	.5 A	North side of Old Frederick Road See 193-305 & 51-326 A & B
C. Orman & Dorothy W. Manahan (H/W)/Howard	A. Roy Stirn for life Donald P. Stirn remainder (son of Roy)	10.24.1946	BM Jr. 193-305	Deed – fee simple	\$1.00	?	4 parcels
John George & Caroline Eschrich (H/W)/Balto. Co.	August D. Stirn/Balto. Co.	11.15.1886	LJW 51-326	Deed – fee simple	\$3,700	82-3-11 ARP	& "all stock & farming implements and produce" on the property
Irvin S. Stirn & wf. Ruth Ramsburg A. Roy Stirn & wf. Gertrude M./Howard	C. Orman Manahan	9.26.1940	BM Jr. 193-300	Deed – fee simple	\$1.00	1. 82 + A 2.53 A 3. 7-3/8 A minus 1A,3/4A & 2 other lots 4. 49 5. 145 + A 6. 80A	 on Old Frederick Rd. on College Ave. on College Ave. B. Rosa Stirn predeceased August. August d. 1.2.1932


1



GRANTOR/HOME	GRANTEE/HOME	DATE	LIBER/ FOLIO	INSTRU- MENT	CONSIDER -ATION	ACREAGE	NOTES
August D. Stirn	Irvin S. Stirn A. Roy Stirn, sons of August	Written 6.2.1931 Probated 1.12.1932	<u>Wills</u> MFB 70-326	Bequest			6 th item in Will
Elizabeth S. & John A. Briscoe (H/W)	John George Eschrich	9.26.1876	LJW 37-133				×

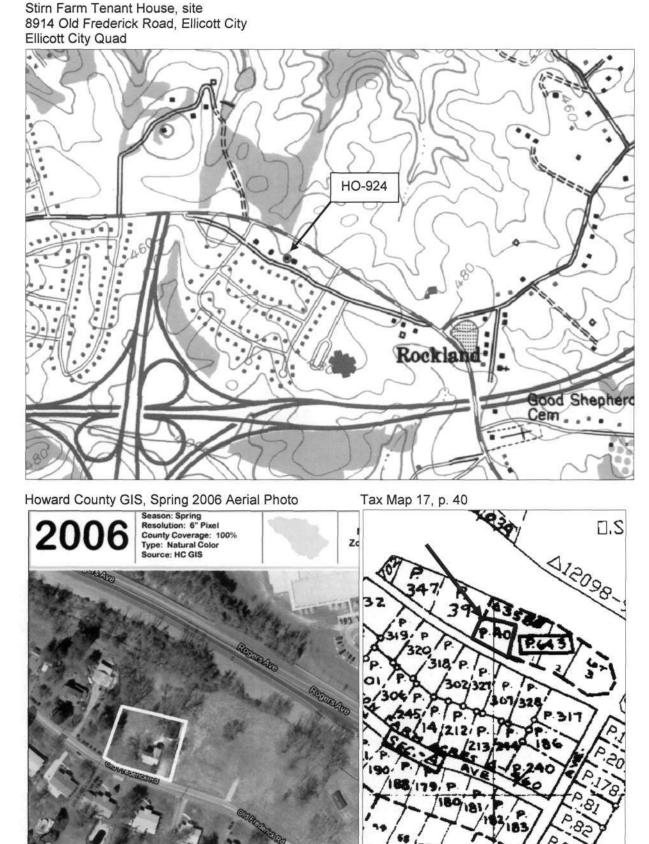
HO-924

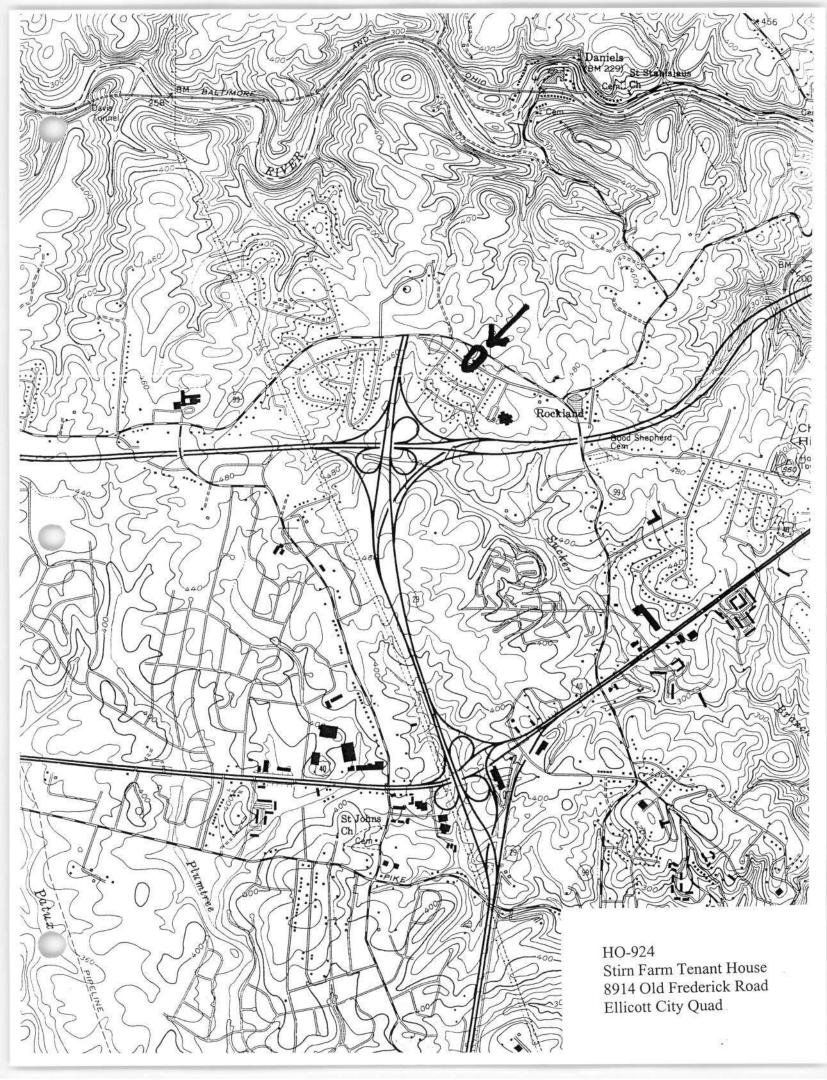
Stirn Farm Tenant House, site 8914 Old Frederick Road, Ellicott City Howard County GIS Howard County Aerial Photography Viewer demolished 2007




HO-924


demolished 2007







HO-924 Stirn Farm Tenant House 8914 Old Frederick Road Northwest & southwest elevations Ken Short, October 2006 1/3



HO-924 Stirn Farm Tenant House 8914 Old Frederick Road Southwest & southeast elevations Ken Short, October 2006 2/3



HO-924 Stirn Farm Tenant House 8914 Old Frederick Road Southeast & northeast elevations Ken Short, October 2006 3/3

HO-0924_20061003_01 Stirn Farm Tenant House 8914 Old Frederick Road Howard County, Maryland Northwest & southwest elevations Ken Short, October 2006 1/3

HO-0924_20061003_02 Stirn Farm Tenant House 8914 Old Frederick Road Howard County, Maryland Southwest & southeast elevations Ken Short, October 2006 2/3

HO-0924_20061003_03 Stirn Farm Tenant House 8914 Old Frederick Road Howard County, Maryland Southeast & northeast elevations Ken Short, October 2006 3/3