HO-911 Seicke-Ketterman House 9571 Old Annapolis Road Private

Description:

The Seicke-Ketterman House faces northeast toward the road and is a one-story, four-bay by two-bay frame structure with a CMU foundation, large textured cedar shingle siding, and a gable roof with asphalt shingles and a northwest-southeast ridge. The northeast elevation has a door in the north-center bay. The southwest elevation has a small ell with a typical foundation, siding and roofing, and with a northeast-southwest ridge. The interior has a passage in the center that runs northwest-southeast, with three rooms along the northeast side, three rooms along the southwest side, and one room in the ell. There are no significant features inside this house.

Significance:

The Seicke-Ketterman House lot was sold by the Holloway Company in 1942 to Frank and Catherine Seicke of Baltimore County. Frank was probably the brother of Thomas Seicke, who had purchased a lot next door in the "Columbia Woodlands" subdivision in 1938 (HO-912). Though the tax records date the house to 1947, Seicke was living in Howard County by November, 1944, when he sold the house, and presumably had built it. The house was purchased by Olen and Bessie Ketterman, and they, too, apparently had family living in "Columbia Woodlands." Olen and Bessie Ketterman sold their house in 1947 to Melvin and Beatrice Graham. The Grahams remained here until 1991. The house is a simple Cape Cod popular nationally beginning in the 1930s for suburban housing, though simple enough and traditional enough to have roots much earlier. There were no significant features surviving in the house. The house was purchased in 2004 by a developer, and was scheduled for demolition in June 2006.

Maryland Historical Trust Maryland Inventory of Historic Properties Form

Inventory No.

HO-911

1. Name of F	Property	(indicate prefer	red name)			
historic	Seicke-Ket	terman House				-
other						
2. Location						
street and number	9571 Old A	Annapolis Road			no	ot for publication
city, town	Columbia				v	icinity
county	Howard					
3. Owner of	Property	(give names and ma	ailing addresses	of all owners)	
name	Dorsey Cro	essing LLC				
street and number	PO Box 41	7			telephone	410-465-4244
city, town	Ellicott Cit	y	state	MD	zip code	21041-0417
Contributing Contributing Determined I Determined by Recorded by Historic Struct Other	Resource in Nat Resource in Loc Eligible for the Naneligible for the HABS/HAER cture Report or R	f Additional D ional Register District al Historic District ational Register/Marylan National Register/Maryla Research Report	d Register			
6. Classifica						
X building(s) structure site object	Ownership public _X private both	Current Functionagriculturecommerce/tradedefensedomesticeducationfunerarygovernmenthealth careindustry	landscape recreation/ religion social transportat work in pro unknown X vacant/not other:	ion gress	$ \begin{array}{r} $	Noncontributing

7.	Des	scri	pti	on
# F			ρ	•

Inventory No. HO-911

Condition

___ excellent ___ deteriorated ___ good ___ ruins ___ altered

Prepare both a one paragraph summary and a comprehensive description of the resource and its various elements as it exists today.

The Seicke-Ketterman House is located at 9571 Old Annapolis Road in Columbia, in central Howard County, Maryland. The house faces northeast toward the road and is a one-story, four-bay by two-bay frame structure with a CMU foundation, large textured cedar shingle siding, and a gable roof with asphalt shingles and a northwest-southeast ridge.

The northeast elevation has a door in the north-center bay that is flush and has three small lying lights in it. There is a one-over-one double-hung sash in the three other bays. The southeast elevation has two one-over-one sash and a small wood louvered vent in the gable end. The southwest elevation has a small ell with a typical foundation, siding and roofing, and with a northeast-southwest ridge. The ell covers the west-center and west bays, and has steps down under it to a cellar door. This ell has paired one-over-one-sash on the first story and an aluminum vent in the gable end. The south-center bay of the main block has a screen porch with a roof that cuts across a one-over-one sash. The south bay also has a one-over-one sash. On the northwest elevation, the north bay has a one-over-one sash, and there is an exterior CMU chimney to the west. The west bay has a pair of small one-over-one sash, and the gable end has a small wood vent. The foundation on this elevation has two one-light sash.

The interior has a passage in the center that runs northwest-southeast, with three rooms along the northeast side, three rooms along the southwest side, and one room in the ell. There is carpeting or linoleum on all of the floors, drywall, and modern architrave. The front door enters into the north room, the kitchen is located in the west room, and there is a bathroom in the southwest room that contains all new fixtures. The interior doors are flush doors, and there are no significant features inside this house.

8. Significance				Inventory No. HO-911				
Period	Area	as of Significance		Check and justi	fy below			
1600-1699 1700-1799 1800-1899 1900-1999 2000-		agriculture archeology architecture art commerce communications community planning conservation		economics education engineering entertainment/ recreation ethnic heritage exploration/ settlement	 health/medicine industry invention landscape architecture law literature maritime industry military 			
Specific dat	es	N/A			Architect/Builder N	/A		
Constructio	n date:	s c. 1942						
Evaluation fo	or:							
N	ational	Register		Maryl	and Register	X_	not evaluated	
N	ational	Register		Maryl	and Register	X	not evaluated	

Prepare a one-paragraph summary statement of significance addressing applicable criteria, followed by a narrative discussion of the history of the resource and its context. (For compliance reports, complete evaluation on a DOE Form - see manual.)

The Seicke-Ketterman House lot was sold by the Holloway Company in 1942 to Frank and Catherine Seicke of Baltimore County. Frank was probably the brother of Thomas Seicke, who had purchased a lot next door in the "Columbia Woodlands" subdivision in 1938 (HO-912). Though the tax records date the house to 1947, Seicke was living in Howard County by November, 1944, when he sold the house, and presumably had built it. The house was purchased by Olen and Bessie Ketterman, and they, too, apparently had family living in "Columbia Woodlands." In January 1944 Otis and Geneva Ketterman had purchased the house of David and Lula Miller at 9549 Old Annapolis Road (HO-908). While Otis and Geneva stayed in the neighborhood for a long time, Olen and Bessie Ketterman sold their house in 1947 to Melvin and Beatrice Graham. The Grahams remained here until 1991. The house is a simple Cape Cod popular nationally beginning in the 1930s for suburban housing, though simple enough and traditional enough to have roots much earlier. There were no significant features surviving in the house. The house was purchased in 2004 by a developer, and was scheduled for demolition in June 2006.

Notes:

Howard County Land Records, BM Jr. 176-302; BM Jr. 183-551; MWB 197-60. For the "Columbia Woodlands" subdivision, see the Choyce House inventory (HO-910). See also the inventories for HO-912 and HO-908.

9. Major Bibliographical References

Inventory No. HO-911

See continuation sheet. Pootnotes.

10. Geographical Data

Acreage of surveyed property 1.14 acres

Acreage of historical setting

1.14 acres

Quadrangle name

Savage

Quadrangle scale __1:24000

Verbal boundary description and justification

The boundaries follow the existing property boundaries.

11. Form Prepared By

name/title	Ken Short		
organization	Howard County Dept. of Planning & Zoning	dat	10/18/2006
street and number	3430 Courthouse Drive	telephone	410-313-4335
city or town	Ellicott City	state MD	zip code 21043

The Maryland Inventory of Historic Properties was officially created by an Act of the Maryland Legislature to be found in the Annotated Code of Maryland, Article 41, Section 181 KA, 1974

The survey and inventory are being prepared for information and record purposes only and do not constitute any infringement of individual property rights.

return to:

Maryland Historical Trust

DHCD/DHCP

100 Community Place


Crownsville MD 21032

410-514-7600

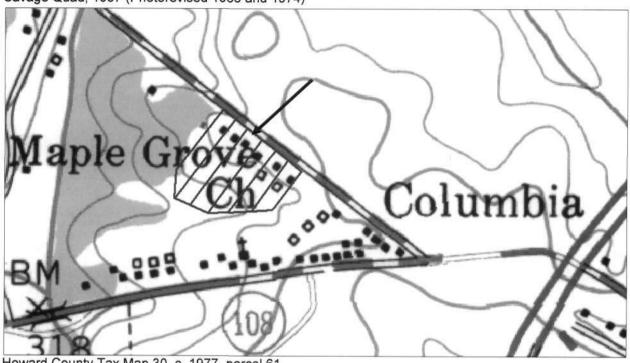
Seicke-Kettern House HO-911 9571 Old Annapolis Road CHAIN OF TITLE


GRANTOR/HOME	GRANTEE/HOME	DATE	LIBER/ FOLIO	INSTRU- MENT	CONSIDER- ATION	ACREAGE	NOTES
Old Annapolis Partnership/MD	Dorsey Crossing LLC/MD	9.15.2004	MDR 8647-390	Deed - fee simple	\$450,000	?	Block G, Lot 1
Shu-Fen Chu & Jya-Chona Wu/?	Old Annapolis Partnership/MD	3.27.1993	MDR 2820-642	Deed - fee simple	\$175,000	?	Block G, Lot 1
Melvin Reynolds Graham/?	Shu-Fen Chu Jya - Chang Wu/?	12.5.1991	MDR 2440-393	Deed - fee simple	\$160,000	?	Block G, Lot 1
Melvin Reynolds Graham/Howard	Melvin Reynolds Graham	7.18.1980	CMP 1009-1	Deed - fee simple	\$5.00	?	Life estate, then to daughters B.G. d. 6.24.1980
Olen W. & Bessie M. Ketterman (H/W)/Howard Melvin Reynolds & Beatrice Graham (H/W)/?		3.21.1947	MWB 197-60	Deed - fee simple	\$5.00	?	Block G, Lot 1
Frank A. & Catherine E. Seicke (H/W)/Howard	Olen W. & Bessie M. Ketterman (H/W)/Howard	11.27.1944	BM Jr. 183-551	Deed - fee simple	\$5.00	?	Block G, Lot 1
The Holloway Co.	Frank A. & Catherine E. Seicke, (H/W)/Balto. Co.	10.13.1942	BM Jr. 176-302	Deed ~ fee simple	\$5.00	?	Block G, Lot 1
					=		

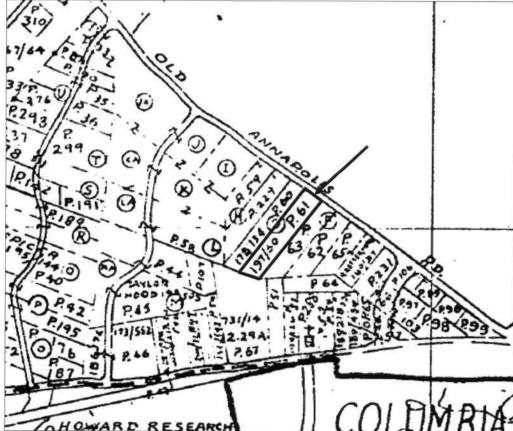
Demolished c. 2006



Demolished c. 2006









HO-911 Seicke-Ketterman House 9571 Old Annapolis Road Northeast elevation Ken Short, May 2006 1/3



HO-911 Seicke-Ketterman House 9571 Old Annapolis Road Northwest & southwest elevations Ken Short, May 2006 2/3



HO-911 Seicke-Ketterman House 9571 Old Annapolis Road Southwest & southeast elevations Ken Short, May 2006 3/3

HO-0911_20060531_01 Seicke-Ketterman House 9571 Old Annapolis Road Howard County, Maryland Northeast elevation Ken Short May 2006 1/3

HO-0911_20060531_02 Seicke-Ketterman House 9571 Old Annapolis Road Howard County, Maryland Northwest & southwest elevations Ken Short May 2006 2/3

HO-0911_20060531_03 Seicke-Ketterman House 9571 Old Annapolis Road Howard County, Maryland Southwest & southeast elevations Ken Short May 2006 3/3



Seicke-Ketterman Hoose Howard County MD Ren SHOrt May 2006 MD SHPO Northeast clevation 1081