HO-896 Edith Friskey House 10510 Frederick Road Ellicott City vicinity Howard County, Maryland Private c. 1930

Description:

The Edith Friskey House is located on the north side of the road, just west of the intersection with Route 40. The property contains a house, a garage, and a chicken house. The house faces south toward the road, and is actually a two-story structure with a porch on the front, which disguises it as a 1-1/2 story bungalow, making the second story appear to be a shedroofed dormer. The house is two bays by three bays and has a rock-faced concrete block foundation, wood weatherboards, a gable roof with an east-west ridge, and asphalt shingles. There is an exterior brick chimney on the west, set south of the ridge. The front porch has rock-faced CMU block piers and three Doric wood columns. The first story has one large room across the front and two rooms across the back. There is an open stringer stair on the east that ascends to the north and is very much in the Colonial Revival vein. On the west elevation is a fireplace with a brick mantel. The northwest room is a kitchen with a built-in cupboard. The stairway to the second story has a landing on the north end, and then turns to the west with a landing and passage in the center, running east-west. There is one room to the south, one to the northwest, and one to the northeast. There is a garage located about 30 feet north of the house. It is a one-story, two-bay by two-bay frame structure with wood weatherboard siding, a poured concrete foundation and a gable roof with asphalt shingles and an east-west ridge. There is a chicken house located about 40 feet north of the garage. It is a one-story, five-bay by one-bay frame structure with German siding, a poured concrete foundation, and a shed roof that slopes down to the north and is covered with asphalt shingles. The roof has a short pent roof on the south side to cover the south wall.

Significance:

The Edith Friskey House is located on part of what had been the site of St. Charles College. The land had been part of Doughoregan Manor and was donated to the college by Charles Carroll of Carrollton. The college was destroyed by fire in March 1911. Morris Shapiro, president of the C. A. Gambrill Mfg. Co. and a large landowner in Howard County, bought the college property in 1922 and was having it surveyed and subdivided. In June 1923 a large portion of the property was auctioned at prices of \$125-275 per acre. The subdivision had the simplest possible nature. Schapiro was merely creating smaller lots without adding any new streets, giving everyone street frontage along Frederick Road. The character was much more rural than most suburban development of the period. A. F. Gieske bought seven lots, and two of the smaller lots, numbers 27 and 28, were sold in 1930 to Edith Friskey, a widow, and her son, James. At that time Gieske was listed in the census as a 57-year-old single tobacco merchant in Baltimore City. Gieske's interest in the college lots was undoubtedly as an investment, and he almost certainly never lived here, and may not have

HO-896

had any involvement in the construction of the house. Rather, it seems that Friskey had the house built for her around the time she purchased the lot. The house is interesting because it appears at first glance to be a bungalow, but is actually a full two-story structure with an attic. Edith Friskey remarried and sold the house in 1936 to Clarence and Blossie Houck. They may have been responsible for the garage behind the house, and almost certainly built the large chicken house further back on the lot. There seems to be a pattern of owners of larger lots such as this in Howard County raising chickens in the first half of the twentieth century, probably just to supplement their regular income. Blossie Houck sold the house in 1964. The house was scheduled to be demolished in late August 2007.

Inventory No.

HO-896

historic	Edith Friskey House					
other						
2. Location						
street and number	10510 Frederick Road			<u></u>	not for pu	blication
city, town	Ellicott City			X_ vicinity		
county	Howard					
3. Owner of P	(give names and mailing	g addresses	of all owner	s)		
name	Ellicott Square LLC					
street and number	5300 Dorsey Hall Drive, #102	300 Dorsey Hall Drive, #102 telephone				
city, town	Ellicott City	state	MD	zip cod	e 2104	2
4. Location of	f Legal Description					
courthouse, registry o	f deeds, etc. Howard County Courthouse	1		tax map and	parcel: 16,	p. 60
city, town	Ellicott City			liber 9776 folio 538		
5. Primary Lo	cation of Additional Dat	a				
Contributing R Determined Eli Determined Ine Recorded by H	esource in National Register District esource in Local Historic District gible for the National Register/Maryland Re eligible for the National Register/Maryland I ABS/HAER ure Report or Research Report				10	

6. Classification

Catego	and the second	Ownership	Current Function	landscape	Resource C	1000 (NO.16)
	district building(s) structure site object	public _X_ private both	agriculture commerce/trade defense domestic education funerary	recreation/culture religion social transportation work in progress	$ \begin{array}{c} $	Noncontributing 0 buildings 0 sites 0 structures 0 objects 0 Total
		government health care industry	unknown X vacant/not in use other:		ontributing Resources sted in the Inventory	

7. Description

Inventory No. HO-896

Condition

	excellent		deteriorated
X	good		ruins
	fair	5 <u></u> 3	altered

Prepare both a one paragraph summary and a comprehensive description of the resource and its various elements as it exists today.

The Edith Friskey House is located at 10510 Frederick Road, on the north side of the road, just west of the intersection with Route 40. The property contains a house, a garage, and a chicken house.

House, exterior

The house faces south toward the road, and is actually a two-story structure with a porch on the front, which disguises it as a 1-1/2 story bungalow. The house is two bays by three bays and has a rock-faced concrete block foundation, wood weatherboards, a gable roof with an east-west ridge, and asphalt shingles. There is a large shed-roofed dormer on the south elevation, and an exterior brick chimney on the west, set south of the ridge. The south elevation, on the first story, has a triple sash in the west bay with a six-over-one in the center, flanked by a four-over-one on each side. The east bay has a door with 15 lights over one panel. The front porch has rock-faced CMU block piers, a tongue and grooved wood deck, three Doric wood columns, and bead board soffit. There is a wood box cornice with returns. The second story has two six-over-one double-hung sash, and there is a wood box cornice with returns on the dormer/second story.

The east elevation, on the first story, has a six-light sash in the south bay. The center bay has a door at grade level that originally was four lights over two panels, and there is a hood above it. The north bay has paired six-over-one sash. The second story south and north bays have six over one sash. The center bay also has a six-over-one sash, but it is set low. All of the windows have head-cut trim. The gable end has a pair of six-light casements.

On the north elevation, the first-story east bay has a one-story shed roof wing attached to it, with a six-over-one sash. The west end of this wing is an enclosed porch, with a door that has four lights over two panels. The west bay has a six-over-one sash. On the second story, the east bay has no opening, while the west bay has a six-over-one sash.

The west elevation is two bays. The first story north bay has paired six-over-one sash and the south bay has a brick chimney with a six-light sash to each side of it. The second story has a six-over-one sash north bay, and another in the south bay, to the north of the brick chimney. The gable end has a pair of six-light casements.

House, interior

The first story has one large room across the front and two rooms across the back. The south room has 2 1/4-inch oak tongue-andgrooved flooring that runs east-west. The baseboard has a quirked ogee on top. The architrave is plain, with a cornice on the top piece that has an ogee above an ogee, and a bead at the bottom of the top piece. The architrave is painted and there is no evidence of varnish. The front door has butt hinges with ball finials and a brass mortise lock that has a glass knob and a brass escutcheon with a shield pattern. There is an open stringer stair on the east that ascends to the north and has a turned, tapered pine newel post with a dark finish and turned painted balusters. There is a moulded pine handrail with a dark finish and the stairway is very much in the Colonial Revival vein. There are sawn brackets that are very flat and have an ogee curve. On the west elevation is a fireplace with a quarry tile hearth, firebrick firebox, and brick mantel with a wood shelf on top of it supported by three wood ogee brackets. There is an ogee bed mould and a plain frieze. The north elevation has a large opening to the west and a doorway to the east that is missing its door.

The northwest room has typical flooring, baseboard, and architrave. There is a swinging door on the east, set to the south, which is dark pine and has two panels. There is a wood grate on the floor in the north. The northwest room is a kitchen with linoleum and typical baseboard and architrave. There is a doorway on the east elevation, set to the south that leads to stairs down to an exterior side door. The doorway in the kitchen has two panels and is dark pine, with butt hinges that have ball finials, and a mortise lock. There is a built-in cupboard on the south elevation, to the east, with three one-panel doors at the bottom, three drawers below the countertop, and three shelves with three three-light doors at the top of the cupboard. There is an exterior door on the west elevation, set to the north. The room has plaster on lath, on two-by-four studs.

The stairway to the second story has a landing on the north end, and then turns to the west with a landing and passage in the center, running east-west. There is one room to the south, one to the northwest, and one to the northeast. The flooring, baseboard, and architrave all match the first story, and all of the doors are missing. The south chamber extends across the whole front of the building and has an original closet just east of the door on the north elevation. There are stairs to the attic to the north of this

Inventory No. HO-896

Name Edith Friskey House Continuation Sheet

Number 7 Page 1

closet, in the northeast corner of the room, and the stairway is enclosed with a two-panel door of dark pine with typical hinges and a lock. The northwest chamber has a closet on the east, set to the north, and the door is missing. The northeast chamber is a bathroom with linoleum on the floor and a linen closet to the west. It has an original white bathtub to the north and a new water closet. There is a white pedestal sink on the south, to the east, with original light fixtures above it flanking a mirrored cabinet. The attic has two-by-six dimensional rafters with a ridge board. The basement has a CMU foundation and each block has a small capital 'B' inside a larger capital 'C'. There are two-by-six joists with cross bridging, with wire nails.

Garage

There is a garage located about 30 feet north of the house. It is a one-story, two-bay by two-bay frame structure with wood weatherboard siding, a poured concrete foundation and a gable roof with asphalt shingles and an east-west ridge. The east elevation has two pair of wood doors with six lights over six panels in each leaf. They are hung on T hinges with arrowhead points. The gable end has a six-light casement. The south elevation has a shed-roofed addition. The original building has a six-over-one sash in the west bay, and no opening in the east bay. The north elevation has a six-over-one sash to the west of center. The west elevation has a six-light sash in the gable end. The garage is constructed with 2 by 4 studs covered in diagonal subsheathing, with 2 by 6 joists and rafters and a ridge board.

Chicken House

There is a chicken house located about 40 feet north of the garage. It is a one-story, five-bay by one-bay frame structure with German siding, a poured concrete foundation, and a shed roof that slopes down to the north and is covered with asphalt shingles. The roof has a short pent roof on the south side to cover the south wall, and the roof has open eaves. The south elevation has paired large openings with a three-light sash in the top half and screens in the bottom half. Most of these openings are boarded up, in the west, west-center, center, and east bays. There is a pair of doors in the east-center bay, made of vertical boards and probably altered. The foundation here seems to be broken through, not clean and squared off. The east elevation has a five lying panel door to the south and a shed roof addition on it that is open. The north elevation is covered by shed-roofed metal addition. The west elevation has no openings. The building has a concrete floor, 2 by 4 studs and 2 by 6 rafters. A center beam runs east-west, supported by 4 by 4 posts. There is a small brick forge at the west end of the building, and it has a concrete top on which to build a fire.

8. Signifi	cance		Inventory No. I	HO-896
Period	Areas of Significance	Check and justi	fy below	
1600-1699 1700-1799 1800-1899 X_ 1900-1999 2000-	 agriculture archeology x architecture art commerce communications conservation 	 economics education engineering entertainment/ recreation ethnic heritage exploration/ settlement 	 health/medicine industry invention landscape architecture law literature maritime industry military 	 performing arts philospohy politics/government religion science social history transportation other:
Specific dat	es N/A		Architect/Builder N/	Ά
Constructio	n dates c. 1930			
Evaluation fo	r:			
N	ational Register	Maryla	and Register	X not evaluated

Prepare a one-paragraph summary statement of significance addressing applicable criteria, followed by a narrative discussion of the history of the resource and its context. (For compliance reports, complete evaluation on a DOE Form - see manual.)

The Edith Friskey House is located on part of what had been the site of St. Charles College. The land had been part of Doughoregan Manor and was donated to the college by Charles Carroll of Carrollton. The college was chartered in 1831, opened in 1848, and was destroyed by fire in March 1911. Other buildings on the site survived, but the college chose to rebuild in Catonsville and the land was used for a time as Brendel's Park. In May, 1923 the Ellicott City Times noted the sale of a farm by Col. Philip Carroll for development, and added that "plans are being made now for the sale of the old St. Charles site in the same manner." The editor then opined: "The disposition of these two tracts of land in small pieces probably means more to Howard county than any transaction in the last half century. This section of the coutny [sic], while it is as well located as any property in the state, has not been developed because of the fact that the land was held by the Carrolls and St. Carles [sic] College. No improvements of note have been made between Pine Orchard and Mayfield. It has been one of the most sparsely settled sections of the county and with the sale of small tracts promoters are of the hope that within the next few years notable improvements will be made in the line of home building." (1)

The newspaper was responding to the fact that Morris Shapiro, president of the C. A. Gambrill Mfg. Co. and a large landowner in Howard County, had bought the college property in 1922 and was having it surveyed and subdivided. In June 1923 a large portion of the property was auctioned at prices of \$125-275 per acre. The 250 acre site that held the ruins of the old college was reserved. Most of the lots faced onto Frederick Road. Those to the east of the property were small lots of about two acres, with deeper, narrow lots of roughly four acres in the center portion of the property. At the west end were some larger lots of 11 to 20 acres, one of 35 and one of 50. One piece of property was sold as a 110-acre farm, and some of the others were improved with dwellings, barns, and outbuildings. The editor again opined that there would be rapid development in this area in the near future and added: "The value of the breaking up of these farms is of inestimable value to Howard county, presenting opportunity to a large number of people to become landowners who hitherto had not been able to acquire desirable property in acreage to suit them." Forty years later similar arguments would be used for the development of Columbia. The subdivision had the simplest possible nature. Schapiro was merely creating smaller lots without adding any new streets, giving everyone street frontage along Frederick Road. The character was much more rural than most suburban development. He did, however, place one covenant on the land that was common to most suburbs at the time, excluding its ownership "by a Negro, or person of Negro extraction." (2)

The newspaper noted that the buyers included A. F. Gieske, H. T. Grimes, and M. A. Murphy. The house was scheduled to be demolished in late August 2007 since this lot is now considered large by Howard County standards and will be subdivided for more houses. Gieske bought seven lots, three of the two-acre variety, two that were about four acres each, and two that totaled almost 3 acres. Two of the smaller lots, numbers 27 and 28, were sold in 1930 to Edith Friskey, a widow, and her son, James.

Inventory No HO-896

Name Edith Friskey House Continuation Sheet Number 8 Page 1

At that time Gieske was listed in the census as a 57-year-old single tobacco merchant in Baltimore City. He was undoubtedly related to Gustav Gieske, another tobacco merchant who had a summer home in Catonsville, though little more could be found about August Frederick Gieske. Gieske's interest in the college lots was undoubtedly as an investment, and he almost certainly never lived here, and may not have had any involvement in the construction of the house on lots 27 & 28. Rather, it seems that Friskey had the house built for her around the time she purchased the lot. The house is interesting because it appears at first glance to be a bungalow, but is actually a full two-story structure with an attic. The house has wide overhanging eaves, and on the front half of the gable ends these eaves are set low, cutting across the second story wall and connecting to the front porch much as a bungalow would and creating the appearance that the upper story is a shed-roofed dormer. However, a bungalow dormer was typically narrower than the width of the house, with no attic space above it. A glance at the rear of the Friskey house reveals the true two-story nature of the dwelling. Presumably, the intent was to make the house seem smaller than it was so as not to draw attention, though this is rarely the case with architecture. (3)

Edith Friskey remarried and sold the house in 1936 to Clarence and Blossie Houck. They may have been responsible for the garage behind the house, and almost certainly built the large chicken house further back on the lot. There seems to be a pattern of owners of larger lots such as this in Howard County raising chickens in the first half of the twentieth century, probably just to supplement their regular income. Blossie Houck sold the house in 1964. The house was scheduled to be demolished in late August 2007, along with the Murphy house next door, since this lot is now considered large by Howard County standards and will be subdivided for more houses.

Notes:

(1). Joetta Cramm, Howard County: A Pictorial History rev. ed. (Virginia Beach, VA: The Donning Company, 2004), p. 72. Ellicott City (Maryland) Times, 3 May 1923, p. 1, col. 6.

(2). Howard County Land Records, plat HBN 117-600. Ellicott City (Maryland) Times, 14 June 1923, p. 1, col. 5-6. Howard County Land Records, HBN 118-242.

(3). U. S. Bureau of the Census, Baltimore City, ward 13, 1930, Maryland State Archives.

9. Major Bibliographical References

Inventory No. HO-896

See continuation sheet.

10. Geographical Data

Acreage of surveyed property	2.45 acres		
Acreage of historical setting	2.45 acres		
Quadrangle name	Sykesville	Quadrangle scale	1:24000

Verbal boundary description and justification

The boundaries consist of all of the property on map 16, p. 60, which encompasses all of the historic structures.

11. Form Prepared By

name/title	Ken Short		
organization	Howard County Dept. of Planning & Zoning	date	2/19/2008
street and number	3430 Courthouse Drive	telephone	410-313-4335
city or town	Ellicott City	state MD	zip code 21043

The Maryland Inventory of Historic Properties was officially created by an Act of the Maryland Legislature to be found in the Annotated Code of Maryland, Article 41, Section 181 KA, 1974 supplement.

The survey and inventory are being prepared for information and record purposes only and do not constitute any infringement of individual property rights.

return to: Maryland Historical Trust DHCD/DHCP 100 Community Place Crownsville MD 21032 410-514-7600

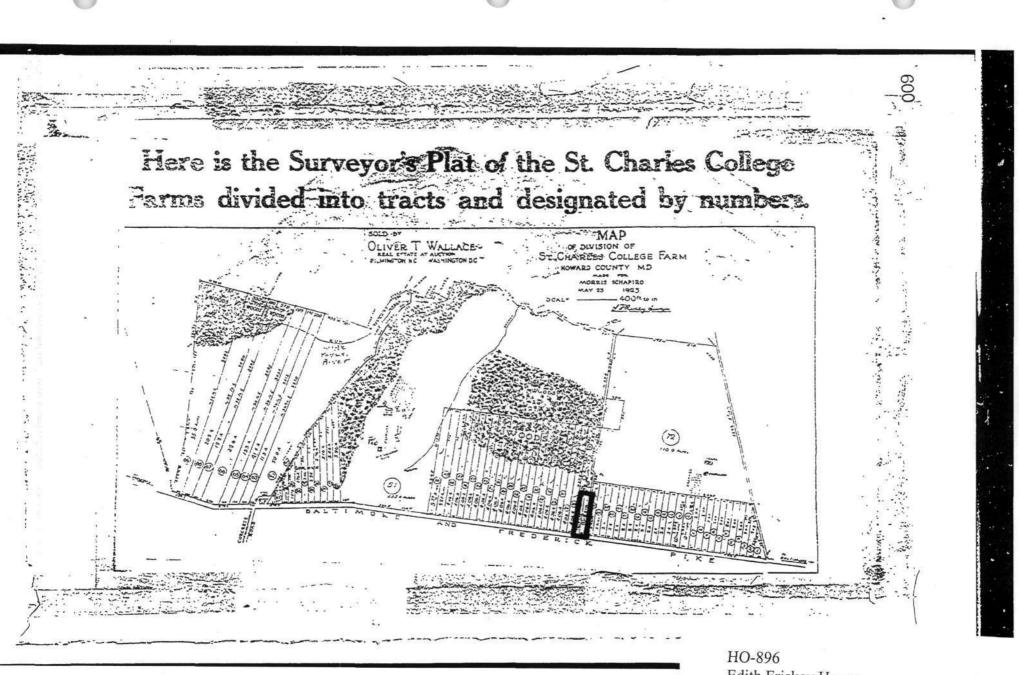
 Name
 Edith Friskey House

 Continuation Sheet

 Number
 9
 Page
 1

See footnotes


Inventory No. HO-896

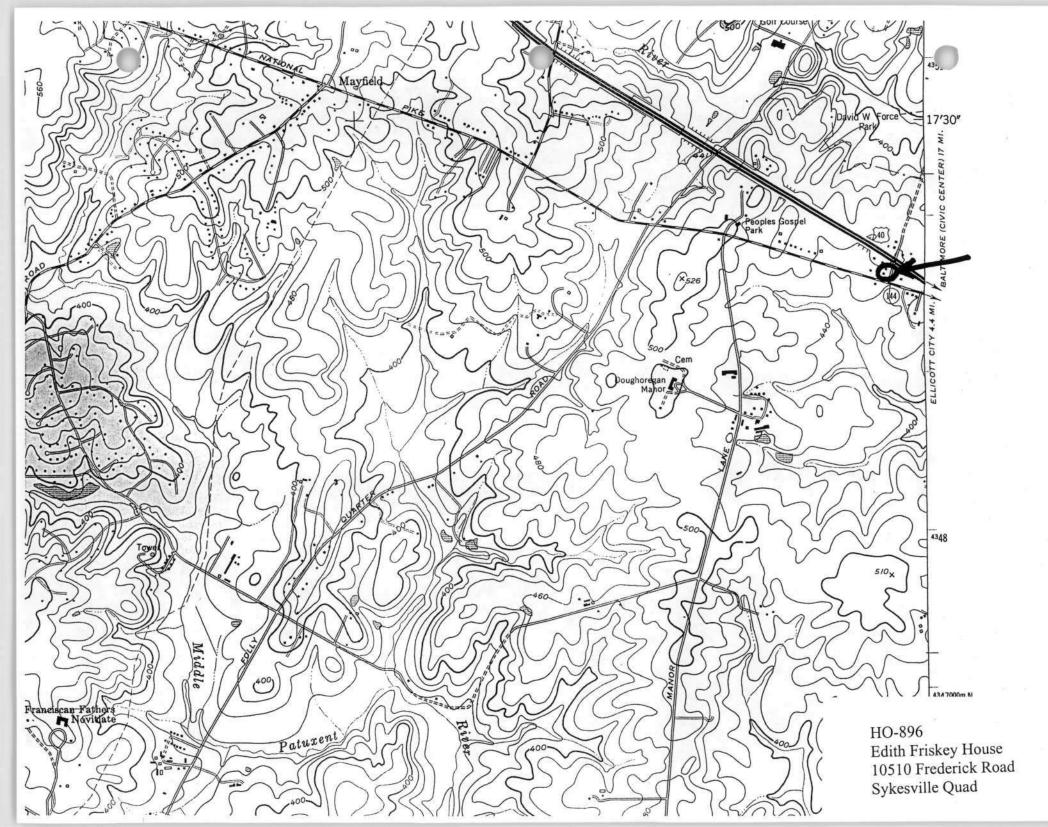


Edith Friskey House 10510 Frederick Road St. Charles College plat, HBN 117-600 Edith Friske use (HO-896) 10510 Frederick Road CHAIN OF TITLE

GRANTOR/HOME	GRANTEE/HOME	DATE	LIBER/ FOLIO	INSTRU- MENT	CONSIDER -ATION	ACREAGE	NOTES
Joseph W. German and Frances Louise German (H/W)/?	Joseph W. German Francis Louise German and Joyce G. Knell, joint tenants	12.2.1994	3426-340	Deed – fee simple	\$0	2.458	£1
Blossie R. Houck, widow /Howard	Joseph W. German and Frances Louise German	12.7.[1964]	429-95	Deed – fee simple	\$5.00	?	Lots 27 and 28 JMH d 10.25.1964
Guinevere M. Warfield	Blossie R. Houck and John Melvin Houck	8.11.1960	357-255	Deed	\$5.00		
Blossie R. Houck, widow	Guinevere M. Warfield	8.11.1960	357-253	Deed	\$5.00		
Edith P. Robison, formerly Edith P. Friskey and Harry L. Robison, her husband and James Edwin Friskey	Clarence M. Houck and Blossie R. Houck	4.9.1936	154-89	Deed	\$5.00		
August Frederick Geiske, single (City of Baltimore)	Edish P. Friskey, widow and James Edwin Friskey, her son/Baltimore Co	11.26.1930	140-86	Deed – fee simple	\$5.00	2.77 A	Lots 27 and 28
Morris Shapiro and Rebecca Shapiro (H/W)/Howard	August Frederick Gieske	6.30.1923	HBN 118-515	Deed – fee simple	\$5.00	26). 2A 27). & 28). 2.77 A 36). & 37). 8.12 A 65). & 66). 35.9A	Lots 26, 27, 28, 36, 37, 65, and 66 "at no time shall the land hereby granted, or any part thereof, be conveyed to, or owned by a negro, or person of negro extraction, and this covenant shall run with the land and bind the parties hereto, their heirs and assigns, forever."

0





HO-896 Edith Friskey House 10510 Frederick Road Howard County, Maryland Ken Short, photographer

Photo Log

Nikon D-70 camera HP Premium Plus paper HP Gray Photo print cartridge

HO-0896_20070824_01 House, south elevation

HO-0896_20070824_02 House, east elevation

HO-0896_20070824_03 House, north elevation

HO-0896_20070824_04 House, west elevation

HO-0896_20070824_05 House, stairway, view northeast

HO-0896_20070824_06 House, south room, view west

HO-0896_20070824_07 House, kitchen cupboard in northeast room

HO-0896_20070824_08 House, second story bathroom

HO-0896_20070824_09 Garage, south and east elevations

HO-0896_20070824_10 Chicken house, south elevation



HO - 896 Edith Friskey House 10510 Frederick Rd. Howard County, MD Ken Short Aug. 2007 MD 54PO House, South Elevation



HO - 796 Edith Friskey House 10510 Frederick Rel. Howard County, MD Ken Short ang 2007 nodshpo House, east elevation

2/10



HO-896 Edith Friskey House 10510 Frederick Rd. Howard County, MD Ken Short ang 2007 MOUSAPO House, North Elevation



HO- 896 Edith Friskey House 10510 Frederick Rd. Howard County, MD Kenshort aug. 2007 MD SHPO House, West Elevation



HO-896 Edith Friskey House 10510 Frederick Rd. Howard County, MD Kenshort aug. 2007 MOSHPO House, Stairway, view north east



HO-896 Edith Friskey House 10510 Frederick Rd. Howard County, MD Ken Short ang 2007 MB SHPO House, south room, view west



40-896 Edith Friskey House 10510 Frederick Rd. Howard County, MD Ken Short aug. 2007 MO SHPO House, Kitchen cupboard in northeast room

1,0



HO-896 Edith Friskey House 10510 Frederich Rel. Howard County, MD Ken Short aug. 2007 MD SHPO House, Second Story bathroom



HO-896 Edith Frisky House 10510 Frederick Rd Howard County, MD Ken Short aug. 2007 MO' SHPO Yarage, South and East Elevations

10



10-896 Edith Friskey House 10570 Frederick Rd Howard County, MD Ken Short aug 2007 MDSHPE Chicken House, South Elevation

Gieseke House HO-896 10510 Frederick Road, Ellicott City Howard County Ca. 1925 Private

The Gieseke House is one of five houses located on a spit of land created by the intersection of Route 40 and Frederick Road about five miles west of downtown Ellicott City, Howard County, Maryland. Route 40 forms the rear (north) property boundary and Frederick Road forms the front (south) property boundary. Kiwanis Wallas Park is located across the street and Doughoregan Manor is located just west of the site. Although the property is bounded by two busy roadways, a wooded edge shields the site. The 2-acre lot has a small orchard east of the house and the equipment shed and sign suggest that owners were growing and marketing produce on-site. A small roadway, Cemetery Lane, forms the eastern property line. There are three contributing buildings on the property: a wood-frame bungalow (ca. 1920s), a wood-frame garage (ca. 1930s), and a wood frame equipment shed (mid 20th c.).

The Gieseke House (ca. 1920s) is the main building on the property. The house is a 1 1/2-story, 2-bay, pattern-book bungalow with a side-gable roof and a rectangular footprint. The highly intact house is in fair to good condition and retains its rusticated CMU foundation, wood weatherboard siding, wood six-over-one windows, wood doors, hardware, and lighting. The house has an asphalt roof.

The Gieseke House is associated with events that have made a contribution to the broad patterns of Howard County history. In the period between WWI and WWII, many of the houses built in Howard County were small pattern-book houses constructed for young local families and for families moving to the country from Baltimore City. These houses were often built alongside primary roadways on subdivided agricultural land. Generous lots that provided space for small-scale farming was common. The house also embodies the distinctive characteristics of its type, period, and method of construction. The house is a highly intact example of the bungalow house form as marketed through mail-order purveyors such as Sears and through pattern books used by housebuilders nation-wide. The house features the sheltering roofline and inviting front porch that characterizes the type. The side-gable form, such as the Gieseke House, provides an efficient 2-story plan.

Gieseke House							
n/a							
10510 Frederick F	Road					not for	publication
Ellicott City		8				vicinity	<u> </u>
Howard							
Property	(give names and mailing	g address	ses of a	ll owners)		
Joseph W. and Fra	ances Louise German, eta	l, joint te	nants				
10510 Frederick R	Road				telephone	n/a	
Ellicott City		state	MD		zip code	21042	
	•			liber	3426 folio 3	40	
			narcel	1000000000	and the second second second second	Alta da	02211203
Effective City			parcer			Dilumber	02211200
a sation of	Additional Data	a					
ocation of A	Auditional Data						
	n/a 10510 Frederick F Ellicott City Howard Property Joseph W. and Fra 10510 Frederick F Ellicott City of Legal De	Gieseke House n/a 10510 Frederick Road Ellicott City Howard Property (give names and mailing Joseph W. and Frances Louise German, eta 10510 Frederick Road Ellicott City of Legal Description y of deeds, etc. Howard County Land Record	Gieseke House n/a 10510 Frederick Road Ellicott City Howard Property (give names and mailing address Joseph W. and Frances Louise German, etal, joint te 10510 Frederick Road Ellicott City state Of Legal Description y of deeds, etc.	Gieseke House n/a 10510 Frederick Road Ellicott City Howard Property (give names and mailing addresses of a Joseph W. and Frances Louise German, etal, joint tenants 10510 Frederick Road Ellicott City state MD of Legal Description y of deeds, etc. Howard County Land Records	Gieseke House n/a 10510 Frederick Road Ellicott City Howard Property (give names and mailing addresses of all owners Joseph W. and Frances Louise German, etal, joint tenants 10510 Frederick Road Ellicott City state MD Of Legal Description y of deeds, etc. Howard County Land Records	Gieseke House n/a 10510 Frederick Road Ellicott City Howard Property (give names and mailing addresses of all owners) Joseph W. and Frances Louise German, etal, joint tenants 10510 Frederick Road telephone Ellicott City state MD zip code of Legal Description y of deeds, etc. Howard County Land Records	Gieseke House n/a 10510 Frederick Road not for Ellicott City vicinity Howard Property (give names and mailing addresses of all owners) Joseph W. and Frances Louise German, etal, joint tenants

Historic Structure Report or Research Report at MHT

6. Classification

Category Ownership **Current Function Resource Count** public Contributing district X_agriculture landscape Noncontributing X _building(s) X private commerce/trade recreation/culture 3 0 buildings structure both defense _religion 0 0 sites site X domestic social 0 0 structures 0 _object education transportation 0 objects 3 0 work in progress Total funerary government unknown _vacant/not in use **Number of Contributing Resources** health care industry other: previously listed in the Inventory 0

7. Description

Inventory No. HO-896

Condition

excellent	deteriorated
X_good	ruins
X_fair	altered

Prepare both a one paragraph summary and a comprehensive description of the resource and its various elements as it exists today.

The Gieseke House is one of five houses located on a spit of land created by the intersection of Route 40 and Frederick Road about five miles west of downtown Ellicott City, Howard County, Maryland. Route 40 forms the rear (north) property boundary and Frederick Road forms the front (south) property boundary. Kiwanis Wallas Park is located across the street and Doughoregan Manor is located just west of the site. Although the property is bounded by two busy roadways, a wooded edge shields the site. The 2-acre lot has a small orchard east of the house and the equipment shed and sign suggest that owners were growing and marketing produce on-site. A small roadway, Cemetery Lane, forms the eastern property line. There are three contributing buildings on the property: a wood-frame bungalow (ca. 1920s), a wood-frame garage (ca. 1930s), and a wood frame equipment shed (mid 20th c.).

The Gieseke House (ca. 1920s) is the main building on the property. The house is a 1 1/2-story, 2-bay, pattern-book bungalow with a side-gable roof and a rectangular footprint. The highly intact house is in fair to good condition and retains its rusticated CMU foundation, wood weatherboard siding, wood six-over-one windows, wood doors, hardware, and lighting. The house has an asphalt roof.

The primary façade of the Gieseke House faces south. The 1st floor has a glazed wood 15-light front door flanked by a triple window opening. A full-width shed-roofed dormer projects from the south roof slope and holds two window openings that are vertically aligned with the 1st floor openings. A shed-roofed porch extends across the front façade. The porch has a wood deck and wood Tuscan columns set on CMU piers. Four recent stone steps lead to the porch.

The fenestration of the east (side) façade reflects the interior floor plan. On the 1st story, there is a small window opening, presumably located at the base of the stair, and a double window opening, presumably over the kitchen sink. There is a window opening between the 1st and 2nd story, probably at a stair landing, and two 2nd story window openings, that likely light bedrooms. A small paired window opening is located at the peak of the gable in the attic. A door opening at ground level, which holds a wood four light over two panel door probably leads to a landing of the stair leading from kitchen to cellar. Two cellar windows, which hold two-light windows, flank the door.

The rear (north) façade of the Gieseke House has a 1-story rear kitchen ell with a door opening, which holds a four-light over twopanel door, and a window opening. One 1^{st} story window is located west of the ell and one 2^{nd} story window opening is vertically aligned with the 1^{st} story opening.

The west (side) façade has an exterior brick fireplace chimney located in the southern section of the façade. A pair of small windows flank the chimney at the 1^{st} story. A double window opening is located north of the chimney window, which likely lights the dining room. As on the east façade, two window openings are located on the 2^{nd} story and a small double window opening is located at the peak of the gable.

The house is currently vacant and the interior was not accessible.

A stone outdoor grill and oven with an integrated wood worktop and dinner bell is located behind the house.

An intact, substantial, wood-frame garage with a lean-to greenhouse and birdhouse cupola is located north of the house. The gableroofed, one-story garage has a concrete foundation, asbestos shingle siding, and an asphalt roof. The primary façade of the garage faces east. The east façade holds two pair of hinged wood garage doors with a six-light over six-panel configuration. A six-light wood window is located at the peak of the gable. The north (side) elevation of the garage has one window opening, which holds a wood six-over-one window. The west (rear) façade has a window opening at the peak of the gable, which holds a six-light window. The south façade is covered by a home-built, late-20th c. lean-to greenhouse.

A mid-20th c. equipment shed, in fair to poor condition, is located south of the house and garage. The shed-roofed, one story structure has a concrete foundation, and an asphalt roof and was probably built in two-parts. The primary façade of the structure faces south.

Maryland Historical Trust Maryland Inventory of Historic Properties Form

Name Continuation Sheet

Number 7 Page 1

The primary façade has a vehicular entry with hinged doors flanked by four sets of paired window openings that hold wood threeover-one windows. The southern section of east façade is concealed by junk and is not visible. The northern section of the east façade has a vehicular entry that holds a pair of hinged wood doors. The north façade has wood board and batten siding. Three regularly spaced horizontal window openings, without windows, are located on the north façade. The west façade is overgrown and was not visible.

Inventory No. HO-896

Period	Areas of Significance	Check and j	ustify below	
1600-1699 1700-1799 1800-1899 X_ 1900-1999 2000-	 agriculture archeology architecture art commerce communications community planning conservation 	 economics education engineering entertainment/ recreation ethnic heritage exploration/ settlement 	 health/medicine industry invention landscape architecture law literature maritime history military 	 performing arts philosophy politics/government religion science social history transportation other:
Specific dates	1923, 1930, 1936, 19	060	Architect/Builder unkn	lown
Construction da	ates ca. 1925			
Evaluation for:				
	National Register	N.	laryland Register	x not evaluated

Prepare a one-paragraph summary statement of significance addressing applicable criteria, followed by a narrative discussion of the history of the resource and its context. (For compliance projects, complete evaluation on a DOE Form – see manual.)

The Gieseke House is associated with events that have made a significant contribution to the broad patterns of Howard County history. In the period between WWI and WWII, many of the houses built in Howard County were small pattern-book houses constructed for young local families and for families moving to the country from Baltimore City. These houses were often built alongside primary roadways on subdivided agricultural land. Generous lots that provided space for small-scale farming was common. The house also embodies the distinctive characteristics of its type, period, and method of construction. The house is a highly intact example of the bungalow house form as marketed through mail-order purveyors such as Sears and through pattern books used by housebuilders nation-wide. The house features the sheltering roofline and inviting front porch that characterizes the type. The side-gable form, such as the Gieseke House, provides an efficient 2-story plan.

The Gieseke House is located on two lots that Morris Schapiro sold from his 1923 subdivision of the St. Charles College farms. Historically the area where St Charles was located was known as Pine Orchards. Charles Carroll of Carrollton, who built Doughoregan Manor, donated the 253-acre property for St. Charles College, a catholic seminary. The Charter for the seminary was granted in 1831 and the college opened in 1848. Cardinal Gibbons is probably the best known alumni of the school, which burned in 1911 and was not rebuilt at this location.

In 1923, Morris Schapiro sold two lots to August Frederick Gieseke, who probably built the house. Schapiro was a wealthy local merchant, born in Russia. He lived in Howard County in 1920 and in Baltimore City in 1930. In 1930, Geiseke, who was single and lived in Baltimore City, sold the property to Edith P. Friskey and her son James Edwin Friskey. By 1936, Friskey had married Harry L. Robison and they sold the house to Clarence and Blossie Houck. The Houcks lived there for almost 30 years. In 1964, Blossie Houck, widow, sold the house to Joseph and Frances German, who have owned the house for more than 40 years. A developer has purchased this and adjoining properties for a new townhouse development.

9. Major Bibliographical References

Inventory No. HO-896

Department of Commerce – Bureau of the Census. Census of United States: Population Schedule, 1900, 1910, 1930. Howard County Land Records, Dorsey Building, Columbia. See attached chain of title for specific libers and folios.

Sears, Roebuck and Company. Small Houses of the Twenties: The Sears, Roebuck 1926 House Catalog. Mineola, New York: Dover Publications, 1991.

Stevenson, Katherine Cole and H. Ward Jandl. Houses by Mail: A Guide to Houses from Sears, Roebuck and Company. New York: John Wiley & Sons, 1995.

10. Geographical Data

Acreage of surveyed property	2.458 acres		
Acreage of historical setting	2.77 acres		
Quadrangle name	Sykesville	Quadrangle scale:	1:24,000

Verbal boundary description and justification

The boundary of the Gieseke House corresponds to Howard County Map 16, Grid 24, Parcel 60, which is the building's current legal lot.

11. Form Prepared by

name/title	Jennifer Goold, Historic Sites Surveyor		
organization	Howard County Department of Planning & Zoning	date	August 23, 2005
street & number	3430 Courthouse Drive	telephone	410-313-4335
city or town	Ellicott City	state	MD

The Maryland Inventory of Historic Properties was officially created by an Act of the Maryland Legislature to be found in the Annotated Code of Maryland, Article 41, Section 181 KA, 1974 supplement.

The survey and inventory are being prepared for information and record purposes only and do not constitute any infringement of individual property rights.

return to:

Maryland Historical Trust DHCD/DHCP 100 Community Place Crownsville, MD 21032-2023 410-514-7600

Seke House (HO-896) 10510 Frederick Road, Ellicott City Howard County Deed Trace

Date	Grantor	Grantee	Liber	Folio	Trans.	Amt.	Acre	Notes
12-2- 1994	Joseph W. German and Frances Louise German	Joseph W. German, Frances Louise German, and Joyce G. Knell, as joint tenants, parties	3426	6340	Deed	0.00	2.458	
12-7- 1964	Blossie R. Houck, widow	Joseph W. German and Frances Louise German	429	95	Deed	5.00		
08- 11- 1960	Guinevere M. Warfield	Blossie R. Houck and John Melvin Houck	357	255	Deed	5.00		
08- 11- 1960	Blossie R. Houck, widow	Guinevere M. Warfield	357	253	Deed	5.00		
04- 09- 1936	Edith P. Robison, formerly Edith P. Friskey and Harry L. Robison, her husband, and James Edwin Friskey	Clarence M. Houck and Blossie R. Houck	154	89	Deed	5.00		
11- 26- 1930	August Frederick Geiseke, single (City of Baltimore)	Edith P. Friskey, Widow and James Edwin Frskey, her son	140	86	Deed	5.00		
06- 30- 1923	Morris Shapiro and Rebecca Schapiro	August Frederick Gieseke	118	151	Deed	5.00		August Frederick Gieseke, for himself, his heirs and assigns, covenants with the said Morris Schapiro, his heirs and assigns, and the owners and occupiers for the time being of the several lots shown on the above Plat of the usb-division of the Saint Charles College Farm, that at no time shall the land hereby granted, or any part thereof, be

1 of 2

Seke House (HO-896) 10510 Frederick Road, Ellicott City Howard County Deed Trace

yed to, or owned by a negro, or person of extraction, and this covenant shall run with and bind the parties hereto, their heirs and s, forever.
s,

Seke House (HO-896) 10510 Frederick Road, Ellicott City Howard County Deed Trace

Date	Grantor	Grantee	Liber	Folio	Trans.	Amt.	Acre	Notes
12-2- 1994	Joseph W. German and Frances Louise German	Joseph W. German, Frances Louise German, and Joyce G. Knell, as joint tenants, parties	3426	6340	Deed	0.00	2.458	
12-7- 1964	Blossie R. Houck, widow	Joseph W. German and Frances Louise German	429	95	Deed	5.00		
08- 11- 1960	Guinevere M. Warfield	Blossie R. Houck and John Melvin Houck	357	255	Deed	5.00		
08- 11- 1960	Blossie R. Houck, widow	Guinevere M. Warfield	357	253	Deed	5.00		
04- 09- 1936	Edith P. Robison, formerly Edith P. Friskey and Harry L. Robison, her husband, and James Edwin Friskey	Clarence M. Houck and Blossie R. Houck	154	89	Deed	5.00		
11- 26- 1930	August Frederick Geiseke, single (City of Baltimore)	Edith P. Friskey, Widow and James Edwin Frskey, her son	140	86	Deed	5.00		
06- 30- 1923	Morris Shapiro and Rebecca Schapiro	August Frederick Gieseke	118	151	Deed	5.00		August Frederick Gieseke, for himself, his heirs and assigns, covenants with the said Morris Schapiro, his heirs and assigns, and the owners and occupiers for the time being of the several lots shown on the above Plat of the usb-division of the Saint Charles College Farm, that at no time shall the land hereby granted, or any part thereof, be

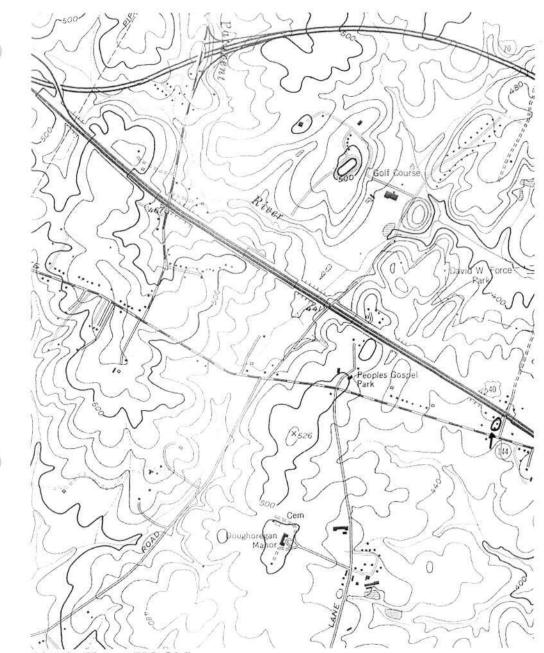
seke House (HO-896) 10510 Frederick Road, Ellicott City Howard County Deed Trace

	conveyed to, or owned by a negro, or person of negro extraction, and this covenant shall run with the land and bind the parties hereto, their heirs and assigns, forever.
--	--



Gieseke House (HO-896) 10510 Frederick Road, Ellicott City Howard County *Site plan/Aerial photo*

1919 . A. **RD COUNT** Here is the Surveyor's Plat of the St. Charles College Farms divided into tracts and designated by numbers C SOLD - DY OLIVER T WALLACE-IRCUIT MAP OF DIVISION OF ST. CHAREES COLLEGE FARM WARD COUNTY MD COURT ORRIS SCHAPIRO 1923 400 m to in 1 FRing any HATLY ATTON 3 G; 108] HBN 117, p 0600



Gieseke House (HO-896) 10510 Frederick Road, Ellicott City Howard County USGS Sykesville Quad



40-896 Gieseke House Howard County, MD Jennifer Goold 09/05 MD SHPO View NW. Shows housernisetting. 1064



40-096 Gieselke House Howard County, MD Jennifer Goold 09/05 MDSHPO Shows house and garage. View NW. 2064



40-396 Gieseke House Howard County. MD Jennifer Goold 09/05

MD SHPO

3.64

View SE.

Grows pack of house.



40-396

Gieseke House Howard County. ND Jennifer Godd 09/05 MD SHPO Shows gavage + outbuilding. VIEW NW. 4064 6219 - MM/DE 10+ EL 210< 3