Timmerman House HO-878 13356 Clarksville Pike, Highland Howard County Ca. 1870 Private

The Timmerman House (13356 Clarksville Pike), ca. 1870, is located in Highland, which is a small crossroads village south of Clarksville in Howard County, MD. The building is set on the northwest side of the Clarksville Pike (Route 108) near its intersection with Highland Road. The house, which is slated for demolition, is the only building on the property.

The Timmerman House (13356 Clarksville Pike) is 2-story, 3-bay, side-gable house with a rear ell and an L-shaped footprint that is in deteriorated condition. The house has a stone foundation, wood weatherboard siding covered with tarpaper, which was covered with replacement siding until recently, and a metal roof. The Timmerman House retains its original wood six-over-six windows and has replacement doors. The house has deep, boxed eaves with returns. Two interior brick chimneys are located at the northeast gable end of the main house and the northwest gable end of the kitchen. The arrangement of the attic vents on the southwest gable end of the main house suggests that there was once a chimney at this end of the main house as well. The scale of the house and arrangement of the facade suggests that the house has a single pile, center passage plan, with dining room and parlor on the 1st floor of the main house and kitchen in the rear ell, although the property owner did not provide interior access to the building.

The Timmerman House is representative of the 19th c. rural commercial/residential character of the Howard County crossroads village of Highland. Until the 20th century, Highland was a center for wheelwright and blacksmith shops. In ca. 1872, Henry Timmerman constructed the nicely proportioned 2-story house alongside his blacksmith shop at the main intersection in Highland.

historic	Timmerman Hous	se			
other	n/a				· · · · · · · · · · · · · · · · · · ·
2. Location					
street and number	13356 Clarksville	Pike			not for publication
city, town	Highland				vicinity
county	Howard				
name street and number	Highland Crossing 14190 Twisting La			telephone	
city, town	Dayton		state MD	zip code	21036
4. Location	of Legal Des	scription			
courthouse, registr	y of deeds, etc. How	ward County Land Recor	ds	liber 751 folio 7	26
city, town Colur	nbia tax map 40	tax parcel	85 and 150	tax ID number 0	5-348579; 05-348560
5. Primary L	ocation of A	Additional Data	a		

_____ Recorded by HABS/HAER

Other:

Historic Structure Report or Research Report at MHT

6. Classification

Category	Ownership	Current Function		Resource Co	unt	
district	public	agriculture	landscape	Contributing	Noncon	tributing
X building(s)	X private	commerce/trade	recreation/culture	1	0	buildings
structure	both	defense	religion	0	0	sites
site		domestic	social	0	0	structures
object		education	transportation	0	0	objects
		funerary	work in progress	1	_ 0	Total
		government	unknown			
		health care	X_vacant/not in use	Number of Co	ntributing	Resources
		industry	other:	previously list	ed in the l	nventory
				0		

7. Description

Inventory No. HO-878

Condition

excellent	X deteriorated
good	ruins
fair	altered

Prepare both a one paragraph summary and a comprehensive description of the resource and its various elements as it exists today.

The Timmerman House (13356 Clarksville Pike), ca. 1870, is located in Highland, which is a small crossroads village south of Clarksville in Howard County, MD. The building is set on the northwest side of the Clarksville Pike (Route 108) near its intersection with Highland Road. The house, which is slated for demolition, is the only building on the property.

The Timmerman House (13356 Clarksville Pike) is 2-story, 3-bay, side-gable house with a rear ell and an L-shaped footprint that is in deteriorated condition. The house has a stone foundation, wood weatherboard siding covered with tarpaper, which was covered with replacement siding until recently, and a metal roof. The Timmerman House retains its original wood six-over-six windows and has replacement doors. The house has deep, boxed eaves with returns. Two interior brick chimneys are located at the northeast gable end of the main house and the northwest gable end of the kitchen. The arrangement of the attic vents on the southwest gable end of the main house suggests that there was once a chimney at this end of the main house as well. The scale of the house and arrangement of the facade suggests that the house has a single pile, center passage plan, with dining room and parlor on the 1st floor of the main house and kitchen in the rear ell, although the property owner did not provide interior access to the building.

The primary facade of the building faces southeast and is set parallel to the roadway. The front facade is three bays wide and is symmetrical about its entry bay. Openings are vertically aligned. The 1st story has a centered entry opening flanked by window openings. The entry opening holds a replacement door and is capped by a triangular wood pediment. The 2nd story has three window openings.

The northeast (side) facade does not have any 1st or 2nd story openings. A pair of small openings flanks the chimney in the attic story. These openings now hold nothing - historically they probably held louvered vents. A stone bulkhead is centered at the cellar story to provide exterior access to the cellar.

The kitchen ell projects from the building's northwest (rear) facade. The visible portion of the northwest facade has one 1st story window opening and two 2nd story window openings. The northern 1st and 2nd story window openings are vertically aligned. The 2nd story window openings hold one-over-one replacement windows.

The kitchen ell has identical detailing to the main house has identical detailing to the main house and appears to be original to the building. The kitchen ell has a 1-story shed-roofed addition that extends across its northeastern facade, which was probably constructed in the early 20th c. to house a bathroom and pantry. A flat-roofed 1-story porch extends across the kitchen's northwest facade. The porch has a concrete deck. Porches of this type were commonly added to rural kitchens in the county in the 1st half of the 20th century, and seem to have provided a sanitary place for summertime food preparation.

The northeast (side) facade of the kitchen ell has three 1st story window openings (located in the shed-roofed addition). The 2nd story has one window opening, located at the northern end of the facade. The northwest (end) facade of the kitchen ell has two 1st story openings: one small kitchen window opening that holds a pair of four-light windows and a door opening in the addition. The 2nd story has no openings. One small window opening is located at the attic story and holds a four-light window.

The southwest (side) facade is composed of the main house and the kitchen ell. The main house has two openings at each the 1st, 2nd, and attic stories. Openings are graduated. Western 1st and 2nd story window openings are vertically aligned. The 1st story eastern window opening is set further east than the 2nd story window opening, probably because of a fireplace. The attic openings are small. One encloses an attic vent and the other is open. The kitchen ell has two window openings at both the 1st and 2nd stories. Window openings are vertically aligned. The eastern openings are graduated. The western openings are the same size.

Period	Areas of Significance	Check and j	ustify below	
1600-1699 1700-1799 1800-1899 X_ 1900-1999 2000-	 agriculture archeology architecture art commerce communications conservation 	 economics education engineering entertainment/ recreation ethnic heritage exploration/ settlement 	 health/medicine industry invention landscape architecture law literature maritime history military 	 performing arts philosophy politics/government religion science social history transportation other:
Specific dates	ca.1872		Architect/Builder unkn	own
Construction da	ates ca. 1872			
Evaluation for:				
	National Register	Λ	laryland Register	X not evaluated

Prepare a one-paragraph summary statement of significance addressing applicable criteria, followed by a narrative discussion of the history of the resource and its context. (For compliance projects, complete evaluation on a DOE Form – see manual.)

The Timmerman House is representative of the 19th c. rural commercial/residential character of the Howard County crossroads village of Highland. Until the 20th century, Highland was a center for wheelwright and blacksmith shops. In ca. 1872, Henry Timmerman constructed the nicely proportioned 2-story house alongside his blacksmith shop at the main intersection in Highland.

Highland has a long history as a Howard County crossroads village and, until very recently, was one of most intact. About 1740, Well's Tavern was constructed on the southeast corner of what is now the intersection of Clarksville Pike (Route 108) and Highland Road and (Route 216) Highland Road was then the road from Annapolis to Frederick. Highland was then known as Well's Crossroads.

In 1842, William F. Wall established a store on the Tavern site. In 1849, Joshua Disney bought this corner property and established a wheelwright shop next to the store, which Wall continued to run. The 1860 Martenet's Map shows this area is now called Wall's Crossroads. In 1872, Henry Timmerman bought the corner opposite Disney's shop and built a blacksmith shop and his house (13354 Clarksville Pike - HO-878) - "one the most attractive at the crossroads."¹ Henry Timmerman, born in Prussia, and his family lived in Highland by 1870. At that date, the family consisted of Henry Timmerman (aged 30) - a blacksmith, Margaret (aged 42) - keeping house, and their children: George (aged 15) - an apprentice blacksmith, John (aged 12), Anna (aged 10, Mary (aged 8), William (aged 4), and Emma (aged 2 months).² In 1900, Henry (aged 60) was listed in the census as a farmer and lived with his wife (aged 72) and their granddaughter Fannie Curley (aged 19).³ Henry Timmerman died in 1919 and his heirs sold the property to the Gibson family, who moved to Highland from Baltimore City. In 1920, the Gibson family lived on Hilton Street in Baltimore. The family consisted of Joseph (aged 35) - a steamfitter for a furnace manufacturer, wife Florence (aged 27) and children: Clara (aged 11), Joseph (aged 8), and Catherine (aged 8).⁴ By 1930, they were living at the house in Highland, Joseph was working as a laborer on state highways, Clara was a department store sales girl, Joseph Jr., was a boiler maker in a boiler factory, and a second son, Martin (aged 2) had joined the family.⁵

In ca. 1930, "Malcolm Disney properly assessed the change from buggy to car and replaced the old Timmerman blacksmith shop with a 'modern' garage". Rannie's store burned yet again in 1954, and the current building was constructed at that time. Current plans for development at the Highland crossroads include redevelopment of both the northeast and northwest corners and demolition of Disney's Garage, Timmerman House, Disney House, and the Boarman's Market.

¹ Kendall Gambrill, "History of Highland," n.d., p. 25. Most all of the information in this summary was derived from Gambrill's History. ² Department of Commerce – Bureau of the Census, Ninth Census of United States: 1870, Population Schedule, Fifth election district, Page

² Department of Commerce – Bureau of the Census, Ninth Census of United States: 1870, Population Schedule, Fifth election district, Page 15.

 ³ Department of Commerce – Bureau of the Census, Twelfth Census of United States: 1900, Population Schedule, E.D. 86, Sheet 1B.
 ⁴ Department of Commerce – Bureau of the Census, Fourteenth Census of United States: 1920, Population Schedule, E.D. 348, Sheet 9A and 9B.

⁵ Department of Commerce – Bureau of the Census, Fifteenth Census of United States: 1930, Population Schedule, E.D.14-12, Sheet 1A.

9. Major Bibliographical References

Inventory No. HO-878

Department of Commerce - Bureau of the Census. Census of United States: Population Schedule, 1930.

Gambrill, Kendall. "History of Highland," n.d.

"Highland, scene after fire..," Ellicott City Times, June 24, 1954, p. 4.

Holland, Celia M. "Highland: New Face, New Name, New Town," Howard County Times, 3/1/1975.

Hopkins, G.M. Atlas of Howard County, Maryland, 1878. Ellicott City, MD: Howard County Bicentenial Commission, Inc., 1975.

Howard County Land Records, Dorsey Building, Columbia. See attached chain of title for specific libers and folios.

10. Geographical Data

Acreage of surveyed property _	3 acres		
Acreage of historical setting	Approx. 30 acres		
Quadrangle name	Clarksville	Quadrangle scale:	1:24,000

Verbal boundary description and justification

The Timmerman House property corresponds to Howard County Map 40, Grid 5, Parcels 85 and 150, which is the building's current legal lot.

11. Form Prepared by

name/title	Jennifer Goold, Historic Sites Surveyor		
organization	Howard County Department of Planning & Zoning	date	May 23, 2005
street & number	3430 Courthouse Drive	telephone	410-313-4335
city or town	Ellicott City	state	MD

The Maryland Inventory of Historic Properties was officially created by an Act of the Maryland Legislature to be found in the Annotated Code of Maryland, Article 41, Section 181 KA, 1974 supplement.

The survey and inventory are being prepared for information and record purposes only and do not constitute any infringement of individual property rights.

return to:

Maryland Historical Trust DHCD/DHCP 100 Community Place Crownsville, MD 21032-2023 410-514-7600

Maryland Historical Trust Maryland Inventory of Historic Properties Form

Name Continuation Sheet

Number 9 Page 1

Martenet, Simon J. Martenet's Map of Howard County, Maryland. Baltimore, 1860.

Inventory No. HO-878

HO-878 Timmerman House 13356 Clarksville Pike, Highland Howard County

CHAIN OF TITLE

GRANTOR	GRANTEE	DATE	LIBER	FOLIO	TRANS.	PRICE	ACREAGE	COMMENTS
Charles E. Wehland	Edward M. Dougherty and Clara V. Dougherty, his wife, John Joseph Dougherty and Edward M. Dougherty, Jr.	01-15- 1976	751	726	Deed	5.00	four lots	 Being the same four parcels of ground acquired by virtue of the following two deeds: 1) Deed dated November 14, 1956 and recorded in Liber 290, folio 227 from Joseph W. Gibson and Florence M. Gibson to Edward M. Dougherty and Clara V. Dougherty 2) Deed dated September 18, 1964 and recorded in Liber 425, folio 628
Edward M. Dougherty and Clara V. Dougherty	Charles E. Wehland	1-15-1976	751	724	Deed	5.00	four lots	 Being the same four parcels of ground acquired by virtue of the following two deeds: 1) Deed dated November 14, 1956 and recorded in Liber 290, folio 227 from Joseph W. Gibson and Florence M. Gibson to Edward M. Dougherty and Clara V. Dougherty 2) Deed dated September 18, 1964 and recorded in Liber 425, folio 628
Edward M. Dougherty and Clara V. Dougherty	Florence M. Gibson	09-18- 1964	425	631	Mortgage	12,000		

5/26/05

HO-878 Timmerman House 13356 Clarksville Pike, Highland Howard County

CHAIN OF TITLE


Florence M. Gibson, widow	Edward M. Dougherty and Clara V. Dougherty	09-18- 1964	425	628	Deed	5.00	2.1) 4 acres and 4 perches 2.2) 15 acres 2.3) 19 acres less 147 perches and less 77 perches	Being the same land, which, by deed dated the 25th of June 1920 and recorded in Liber 111, folio 191 were granted and conveyed by William H. Timmerman and others to Joseph W. and Gibson and Florence Gibson. Joseph Gibson died and left her the property. And save and except 1) 33.28 acres which by deed dated 13th of April, 1923 and recorde in Liber 118, folio 387 were granted by the Gibsons to H. Hardy Cissel 2) 17.84 perches which by deed dated 29th of February, 1924 and recorded in Liber 199, Folio 517 were granted by the Gibsons to Malcolm Disney 3) 2411 1/4 square feet which by deed dated 3rd January, 1946 and recorded in Liber 188, folio 10 were granted by the Gibsons to Malcolm Disney and 4) 1.2146 acres which by deed dated 14th November 1956 and recorded in Liber 290, folio 227 were granted and conveyed by the Gibsons to Edward M. Dougherty and Clara V. Dougherty.
Joseph W. Gibson and Florence M. Gibson	Edward M. Dougherty and Clara V. Dougherty	11-14- 1956	290	227	Deed	5.00	1) 1.2146	Being part of the land, which, by the deed dated and recorded as aforesaid, was granted and conveyed by William Timmerman and John P. Simon executors of Henry Timmerman, and others, to the said Joseph W. Gibson and Florence M. Gibson.

HO-878 Timmerman House 13356 Clarksville Pike, Highland Howard County

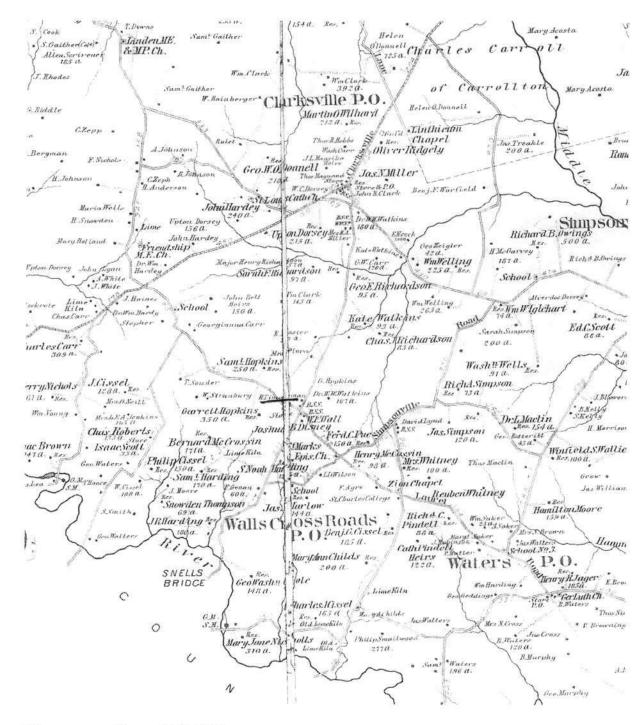
CHAIN OF TITLE

William H. Timmerman and John P. Simon, Executors, et al	Joseph W. Gibson and Florence M. Gibson	06-25- 1920	111	191	Deed	6500.00	2.1) 4.4 acres 2.2) 15 acres 2.3) 19 acres, less 47 perches and 77 perches	 Henry Timmerman died December 6th, 1919. Devisees under his will were William H. Timmerman and Mary F. Timmerman, his wife, and Betty C. Ide and Edwin E. Ide, her husband, John P. Simon, widower, Goerge H. Simon, Amanda Simon, his wife, Kate Currhey, widow, and Fannie Damm, and George H. Damm, her husband. 2.1) Gerard Hopkins to Henry Timmerman, Mar. 15, 1872, Liber 31, folio 444 2.2) Gerard Hopkins and wife to Henry Timmerman, April 6th, 1875, Liber 35, folio 268 2.3) Gerard Hopkins and wife to Henry Timmerman and wife, March 18, 1887, Liber 54, folio 153
Gerard Hopkins and Emily R. Hopkins	Henry Timmerman and Margeritt Timmerman	04-06- 1875	35	268	Deed	600.00	2.2) 15 acres	Being a part of one of the tracts deeded by John R. Clark, Trustt to William Welling and by said Welling and wife deed to Gerard Hopkins dated March 18, 1872 and recorded in Liber 31, folio 433.
Gerard Hopkins	Henry Timmerman and Annie Margaret Timmerman	03-15- 1872	31	444	Deed	1500.00	2.1) 4.4 acres	

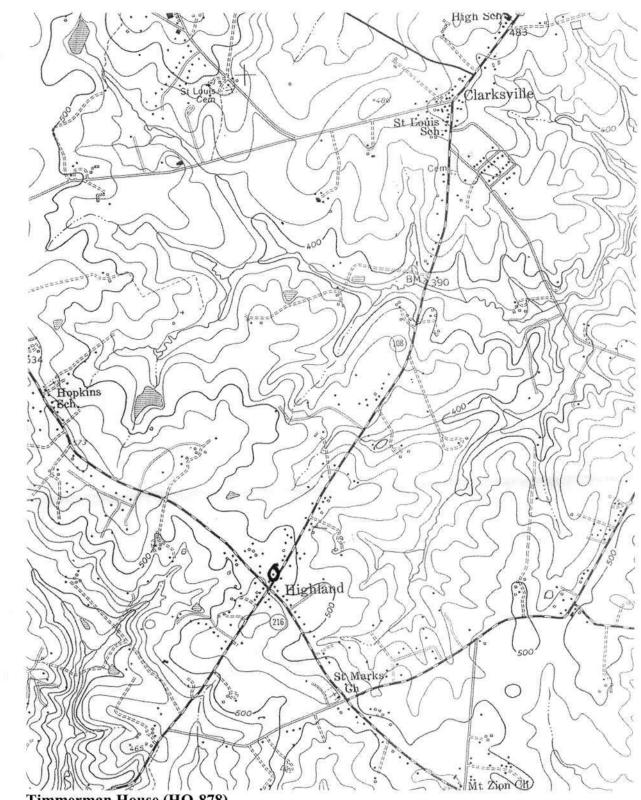
5/26/05



Timmerman House (HO-878) 13354 Clarksville Pike, Ellicott City Howard County Site plan/Aerial photograph



Timmerman House (HO-878) 13354 Clarksville Pike, Ellicott City Howard County 1878 Hopkins Atlas



Timmerman House (HO-878) 13354 Clarksville Pike, Ellicott City Howard County USGS Ellicott-City Quad Clarksville



HO-878 Timmerman House Howard County. MD Jennifer Goold

1061

April 2005 MD SHPO View N. Shows front + side facades.