John S. Ridgely Farm HO-865 5329 Kerger Road, Ellicott City Howard County ca. 1850s-1914 Private

The John S. Ridgely Farm is a ca. 1850s, 2 1/2-story, 3-bay, gable-front, wood-frame Greek Revival style farmhouse with a 1914 L-shaped wood-frame addition that mimics the appearance of a four-square, 19th c. century wagon house, outhouse, and shed, and 1904 stone barn foundation. The farm is set on 5.24 acres of a previously 30-acre property. Now surrounded by suburban development on two sides, the property backs up to Rockburn Park and the front of the house overlooks the rolling hills between the farm, the Patapsco River, and Ellicott City.

The house has a stone foundation, wood German siding covered with vinyl siding, wood two-over-two windows, and an asphalt roof. The interior of the ca. 1850s section of the house had a side-hall double-pile interior floor plan. When the current owner, Elizabeth Francis, purchased the house in 1975 with her husband (now deceased), the house had gone through a period of desperate neglect and had suffered a fire. Between 1975 and present, Francis's have restored the exterior, and have rehabbed the interior. The interior retains many of its most significant features, including wood floors, stair, doors and trim, and parlor mantel.

The John S. Ridgely Farm has significance as a ca. 1850s Greek Revival Farmhouse with a 1914 addition and 19th and early 20th c. outbuildings. The farm is associated with the broad patterns of Howard County history. Through the 19th century, farming was the primary land-use and means of income in Howard County. John S. Ridgely, a member of one of the county's founding families, constructed the ca. 1850s farmhouse and perhaps some of the outbuildings. The Kuhn family constructed the 1914 addition to the house and the stone foundation of the bank barn. German settlement in the area was common in the mid-19th c.-early 20th c. and agricultural buildings such as the bank barn attest to their importance in shaping Maryland's rural landscape.

The farmhouse embodies the distinctive characteristics of the types and periods of construction for both its ca. 1850s original house and 1914 addition. The ca. 1850s farmhouse retains the austere proportions and detailing that are hallmarks of the Greek Revival style. The 1914 addition to the house also attests to turn of the 20th century stylistic trends: the addition gives the rear of the house a faux four-square appearance. The collection of outbuildings, including wagon house, barn foundation, outhouse, and shed, are rare in the area of Howard County surrounding Ellicott City, which is developing rapidly and demonstrates the rural character of the area through much of the 20th century.

Maryland Historical Trust Maryland Inventory of Historic Properties Form

	Property	(indicate prefer	- Ca Harrio)					
historic	John S. Ridgely	Farm (preferred)						
other	Kuhn Farm							
2. Location								
street and number	5329 Kerger Ro	oad			į	not for	public	cation
city, town	Ellicott City					vicinity		
county	Howard							
3. Owner of	Property	(give names and ma	ailing addresses of	all owners)				
name	Elizabeth	Francis						
street and number	5329 Ker	ger Road		**	telephone	n/a		
city, town	Ellicott C	ity	state MD		zip code	21043		
4. Location	of Legal D	escription						
courthouse, registry		Howard County L	and Record	liber	3712 folio 5	2		
city, town	Columbia	tax map	31 tax parcel	62	tax I	D number	01-	164996
5. Primary L	*	Additional D	ata					
Contril Contril Detern Detern Record Histori Other:	buting Resource in buting Resource in mined Eligible for the mined Ineligible for ded by HABS/HAI dic Structure Repor	n National Register District In Local Historic District The National Register/Mar The National Register/MER Tor Research Report at	ata rict aryland Register Maryland Register					
5. Primary L Contril Contril Detern Detern Record Histori	buting Resource in buting Resource in mined Eligible for the mined Ineligible for ded by HABS/HAI dic Structure Repor	n National Register District In Local Historic District The National Register/Mar The National Register/MER Tor Research Report at	ata rict aryland Register Maryland Register		Resource			

_	2.00					
7	De	CC	ri	nt	10	n
	0	36		νι	ıv	

Inventory No. HO-865

Condition

	_excellent	X	_ deteriorated
X	good		ruins
	_fair	-	altered

Prepare both a one paragraph summary and a comprehensive description of the resource and its various elements as it exists today.

The John S. Ridgely Farm is a ca. 1850s Greek Revival farmhouse with a 1914 addition, 19th c. century wagon house, outhouse, and shed, and 1904 stone barn foundation. The farm is set on 5.24 acres of a previously 30-acre property. Now surrounded by suburban development on two sides, the property backs up to Rockburn Park and the front of the house overlooks the rolling hills between the farm, the Patapsco River, and Ellicott City.

The farmhouse is the main structure on the property. The farmhouse is a ca. 1850s, 2 1/2-story, 3-bay, gable-front, wood-frame Greek Revival style house with a 1914 L-shaped wood-frame addition that mimics the appearance of a four-square. The house has a stone foundation, wood German siding covered with vinyl siding, wood two-over-two windows, and an asphalt roof. The two-over-two windows all match in the ca. 1850s section of the house and the 1914 section of the house. The interior of the ca. 1850s section of the house had a side-hall double-pile interior floor plan. When the current owner, Elizabeth Francis, purchased the house in 1975 with her husband (now deceased), the house had gone through a period of desperate neglect and had suffered a fire. Between 1975 and present, Francis's have restored the exterior, and have rehabbed the interior. The interior retains many of its most significant features, including wood floors, stair, doors and trim, and parlor mantel.

ca. 1850s house

The primary 3-bay facade of the ca. 1850s house faces north. Window openings are vertically aligned and graduated. A shed-roofed porch, which was reconstructed as part of the ca. 1970s rehabilitation, extends across the 1st story of house and addition. The front entry is located in the western bay of the ca. 1850s house. The front entry bay holds a lovely double pair of interior and exterior two-panel wood doors and three-light transom. The 1st story has two window openings and the 2nd story has three window openings. A centered window opening is located in the gable end of the attic story. This window opening is about the same size as the second story window openings. It looks too large to be original and was probably enlarged as part of the 1914 addition and rehabilitation. The ca. 1970s front porch has a wood deck, wood step, square wood posts, a wood roof structure, and an asphalt roof. The front porch had collapsed when the current owners bought the house in 1975. They completely rebuilt the roof structure and posts. They also made the wood deck deeper (some earlier deck flooring remains and the line of the original deck is still visible). A ca. 1975 photograph of the house taken by the owner at the time of purchase shows that the collapsed shed roofed porch across the front of the ca. 1850s house and 1914 addition had replaced an earlier hipped roof porch on the ca. 1850s house because ghosts of both porches were visible on the wood siding.

The east (side) elevation of the ca. 1850s house has one window opening on each the 1st, 2nd, and cellar stories. The window openings are located on the southern section of the elevation. The 1st story opening has been enlarged to hold a bay window. The cellar window is a two-light wood window.

The 1914 addition wraps the south (rear) elevation and west (side) elevation of the ca. 1850s house. The 1914 addition is one story in height on the south (rear) elevation so the 2nd and attic stories of the ca. 1850s house remain visible. The 2nd story has two window openings that are symmetrically located on the elevation. The attic story has one enlarged window opening slightly off-center in the gable end. The window opening holds paired six-light windows. One half of the window opening is centered in the gable end (this probably comprises the original opening, which might have held a louvered vent).

1914 addition

The 1914 addition has two sections. A hip-roofed, 2-story addition extends across the west elevation of the ca. 1850s house. A 1-story kitchen projects from the south elevation of the ca. 1850s house. The two sections are linked by a one story porch and portecochere. Window openings are vertically aligned and graduated.

The north elevation of the 1914 addition is 2-bays wide. Window openings on the 1st and 2nd stories are the same size as the ca. 1850s window openings on the same elevation. The 1-story front porch extends across this elevation.

¹ The date of the original farmhouse is derived from the appearance of the house and confirmed by its presence on the 1860 Martenet's Map of Howard County. The 1914 date for the addition is derived from the painter's signature in the attic.

Maryland Historical Trust Maryland Inventory of Historic Properties Form

Inventory No. HO-865

Name Continuation Sheet

Number 7 Page 1

The west elevation of the 1914 addition is 2-bays wide and looks like a typical early 20th c. four-square. The southern 1st story window opening has been enlarged and holds a bay window. A dormer with a paired four-light window pierces the hipped roof. Two cellar window openings are vertically aligned with those on the 1st and 2nd stories. The west elevation of the 1-story south porch has a wood-sheathed windbreak that holds a window.

The south elevation of the 1914 addition has a complex form created by the 2-story addition on the west side and one story porte-cochere, porch, and kitchen that wraps the south elevation of the 1914 addition and the ca. 1850s house. The south elevation of the 2-story section of the 1914 addition is two bays wide. The 1st story has one window opening and the 2nd story has two window openings. A 1-story porch extends across the south elevation of the 2-story section of the 1914 addition and the western half of the south elevation of the ca. 1850s addition. The porch has wood posts, railings, deck and steps. A hipped roof porte-cochere extends west from the 1-story porch.

A 1-story hipped-roof kitchen addition extends from the eastern section of the ca. 1850s house. A brick stove chimney pierces the south slope of the hipped roof. The west elevation of the 1-story kitchen addition has a door opening. The south elevation of the kitchen addition has a window opening. The east elevation of the kitchen addition has a window and a door. A small shed-roofed porch with wood steps encloses the door on the east elevation.

Interior

When the Francis's bought the house in 1975, the interior was fire-damaged. The floor plan of the front section of the 1st story of the house (ca. 1850s section and 1914 addition), including parlor, stair passage, and dining room, remains unaltered. The floor plan of the 2nd floor, including passage and chambers remains unchanged. The floor plan of the attic, including servants room remains unchanged. The rear section of the 1st floor (where the fire was concentrated), which now houses a family room, kitchen, and powder room, was essentially gutted and rebuilt as open plan space. Almost all of the plaster was removed and replaced with drywall. The house retains original wood floors in the front section of the 1st floor and throughout the 2nd floor. The 1st story stair, with a delicate, turned Greek Revival newel post and balusters, remains intact. The stair from 2nd story to attic, which is not cased, is also nicely detailed with treads supported by cavetto moldings. Plain beaded trim and four-panel doors were retained, refinished and reinstalled. The central brick chimney, which originally served the front and back rooms of the ca. 1850s house, was rebuilt using the original brick and brick salvaged from demolition sites in Baltimore City. It now serves the back room (family room) only; the fireplace in the parlor is bricked up. The attic has one finished room, located in the northern (front) half of the ca. 1850s section of the house. This room has painted wood tongue and groove floors, knee walls, and ceiling. The house painter's signature, reading "C. P. Radcliffe 1914" is found in the dormer of the 1914 addition, which was built by the Kuhns. The name "Carter" is also painted in the dormer, which is the name of the Kuhn grandson who lived in the house at that date.

Barn (1904)

The granite foundation of a bank barn is located south of the house. The foundation has a signature stone, which reads "J. J. Kuhn. 1904." The historic barn had collapsed and a recent stick-built barn is located on the historic stone foundation.

Shed (ca. 1850-1880 with 20th c. alterations)

An altered shed, in fair condition, is located south of the house, between house and barn. The age and original use of this building is difficult to determine because the current owner altered the building for a greenhouse and then roofed over the alterations. The building, as it appears now, has a concrete foundation, wood German siding, and an asphalt covered gable roof. The building had a plastered ceiling (now gone) and the lath was attached with cut nails. The German siding is attached with wire nails. It is not known which, if any, of the windows and door are original. The east elevation of the building has a door opening that holds a half-glass wood

Maryland Historical Trust Maryland Inventory of Historic Properties Form

Inventory No. HO-865

Name Continuation Sheet

Number 7 Page 2

door with four lights over three panels. A large window opening with a 16-light fixed window flanks the door opening. The west elevation of the building has a single centered window opening that holds a 12-light fixed window.

Outhouse (ca. 1850-1880)

An unaltered outhouse, in deteriorated condition, is located immediately west of the shed. The outhouse has a stone foundation, wood German siding, and a 20th c. metal covered gable roof. The siding is attached with cut nails and appears to be the original siding. The outhouse's primary facade faces east. The east gable end holds a centered door opening. The south facade holds a centered small window opening that holds a two-light window. A wood vent pipe pierces the roof.

Wagon House

A board-and-batten wagon house, in deteriorated condition, is located southeast of the house. The building, which is nearly covered in vegetation has large double doors at both gable ends of the building. The building was not examined closely enough to date, but the location at the end of the original drive suggests that it is also probably ca. 1850-1880.

Landscape

The house enjoys a picturesque setting at the top of a hill with long views over the rolling hills between the house, the Bonnie Branch, the Patapsco River, and downtown Ellicott City. Once a private road, Kerger Road now ends in a lane leading back to the house. The traces of the original drive leading past the front of the ca. 1850s house remain visible and are lined with aged ornamental evergreen and deciduous shrubs. The vista of the old drive terminates at a massive, old oak tree. A tear-shaped drive, now paved in asphalt runs past the back of the house, through the porte-cochere. The farmyard is located between house and barn and pastures are located south and west of the barn.

8. Signific	ance			Inventory No. HO-865
Period	Areas of Significance	Check and	justify below	
1600-1699 1700-1799 X 1800-1899 X 1900-1999 2000-	 X agriculture archeology X architecture art commerce communications community planning conservation 	economics education engineering entertainment/ recreation ethnic heritage exploration/ settlement	 health/medicine industry invention landscape architecture law literature maritime history military 	performing arts philosophy politics/government e religion science social history transportation other:
Specific dates	ca. 1850s, 1904, 191	4	Architect/Builder unkr	nown
Construction d	ates ca. 1850s, 1904, 191	4		
Evaluation for:				
6	National Register		Maryland Register	Xnot evaluated

Prepare a one-paragraph summary statement of significance addressing applicable criteria, followed by a narrative discussion of the history of the resource and its context. (For compliance projects, complete evaluation on a DOE Form – see manual.)

The John S. Ridgely Farm has significance as a ca. 1850s Greek Revival Farmhouse with a 1914 addition and 19th and early 20th c. outbuildings. The farm is associated with the broad patterns of Howard County history. Through the 19th century, farming was the primary land-use and means of income in Howard County. John S. Ridgely, a member of one of the county's founding families, constructed the ca. 1850s farmhouse and perhaps some of the outbuildings. The Kuhn family constructed the 1914 addition to the house and the stone foundation of the bank barn. German settlement in the area was common in the mid-19th c.-early 20th c. and agricultural buildings such as the bank barn attest to their importance in shaping Maryland's rural landscape.

The farmhouse embodies the distinctive characteristics of the types and periods of construction for both its ca. 1850s original house and 1914 addition. The ca. 1850s farmhouse retains the austere proportions and detailing that are hallmarks of the Greek Revival style. The 1914 addition to the house also attests to turn of the 20th century stylistic trends: the addition gives the rear of the house a faux four-square appearance and provides the house with the rear kitchen and porch additions useful to farm families. The collection of outbuildings, including wagon house, barn foundation, outhouse, and shed, are rare in the area of Howard County surrounding Ellicott City, which is developing rapidly, and demonstrates the rural character of the area through much of the 20th century.

Owners and occupants

The John S. Ridgely Farm is located on the 5-acre remnant of what was once a 443-acre farm. The farmhouse appears on the 1860 Martenet's Map of Howard County as the property of John S. Ridgely. In 1860, Ridgely (aged 49) - a farmer - lived alone in the area where the farmhouse is located. His real estate holdings were valued at \$25,000 and his personal estate was valued at \$3,500. ² In 1867, John and Andrew Ridgely and S. Teakle Wallis (a prominent Baltimore lawyer) sold the property to James, Joseph, and Isabel Gordon. In 1870, James Gordon (aged 62) - a farmer, his son Joseph Gordon (aged 26) - a farmer, his wife Isabella Gordon (aged 26), and their son Frank (aged 5) lived in the area. Their real estate was valued at \$40,000 and their personal estate was valued at \$2000.³

In 1892, the Gordons subdivided the property and sold the house and 10 acres to Annie Stimpson. (The current owner found a spectacular ca. 1860s-1890s scrapbook created by Ms. Stimpson in one of the closets of the house, which includes transposed poems, hand cut and colored lithographs, and mementos.) In 1892, Bernard Carter, a Baltimore lawyer who lived on Eutaw Place, bought the property and an adjacent property. This may have simply been a real estate deal, because he sold the 30 acres to Howard County farmer John J. Kuhn 18 months later in 1894.

Several generations of the Kuhn family remained on the farm until the house was sold to the current owner in 1975. John J. Kuhn was a Virginia-born farmer whose parents were both born in Germany. In 1900, the Kuhn family consisted of John (aged 39), his wife Eliza (aged 38) - who was a native Marylander, John's daughter from a first marriage, Helena (aged 18) - who was a music teacher,

Department of Commerce – Bureau of the Census, Eighth Census of United States: 1860, Population Schedule, Election District 1, Page 33.
 Department of Commerce – Bureau of the Census, Ninth Census of United States: 1870, Population Schedule, Election District 1, Page 23.

Department of Commerce – Bureau of the Census, Twelfth Census of United States: 1900, Population Schedule, Baltimore ED 166, Sheet 9B

Maryland Historical Trust Maryland Inventory of Historic Properties Form

Inventory No. HO-865

Name Continuation Sheet

Number 8 Page 1

and John and Eliza's son, Joseph (aged 14) - who was a student. By 1910, Helena had left home and John and Eliza were joined by Joseph's wife Nannie (aged 23) and two hired men, Walter Bruno (aged 21) and Vincent Pikey (aged 13). At that date, Joseph and Nannie had been married for three years and had had one child, but it did not live. By 1920, the Kuhn farm was operating as a truck farm. John and Eliza still shared the house with Joseph and Nannie, who had two children; W. Carter (aged 9) and Elizabeth M. (aged 5. Their hired man, Vincent Pikey, remained in the house as well. Pikey's mother, Josephine (aged 49) - a widow, and brothers Walter (aged 21) - a farm laborer, and John (aged 18) - a farm laborer, lived next door. John Kuhn died in 1933 and left the property to his wife Eliza. Eliza died in 1934 and left the farm to her son Joseph Kuhn. Joseph Kuhn, widower, died in 1965 and left the property to his children Elizabeth K. Drost and William C. Kuhn. It seems that 1965-1975 was the period of neglect for the Kuhn house. By 1975, the property was subdivided and Diane C. Waltman sold the 6 lots to a group of investors. The John S. Ridgely Farm and 5 acres was then sold to the current owner, Elizabeth Francis and her husband Donald Francis (d. 1987) who have slowly restored the house over the past 30 years.

⁵ Department of Commerce – Bureau of the Census, **Twelfth Census of United States: 1900, Population Schedule**, ED 79, Sheet 12A.

⁶ Department of Commerce – Bureau of the Census, **Thirteenth Census of United States:** 1910, **Population Schedule**, ED 49, Sheet 4B. ⁷ Department of Commerce – Bureau of the Census, **Fourteenth Census of United States:** 1920, **Population Schedule**, ED 56, Sheet 9B.

9. Major Bibliographical References

Inventory No. HO-865

Department of Commerce – Bureau of the Census. Census of United States: Population Schedule, 1860, 1870, 1900, 1910, 1920.

Hopkins, G.M. Atlas of Howard County, Maryland, 1878. Ellicott City, MD: Howard County Bicentenial Commission, Inc., 1975.

Howard County Land Records, Dorsey Building, Columbia. See attached chain of title for specific libers and folios.

Goold, Jennifer. Interview with Elizabeth Francis, Jan. 2004

Martenet, Simon J. Martenet's Map of Howard County, Maryland. Baltimore, 1860.

10. Geographical Data

Acreage of surveyed property
Acreage of historical setting
Quadrangle name

5.24 acres
443 acres
Quadrangle name
Quadrangle scale: 1:24,000

Verbal boundary description and justification

The boundary of the John S. Ridgely Farm corresponds to Howard County Map 31, Grid 22, Parcel 628, which is the buildings' current legal lot.

11. Form Prepared by

name/title			
organization	Howard County Department of Planning	& Zoningdate	January 17, 2004
street & number	3430 Courthouse Drive	telephone	410-313-4335
city or town	Ellicott City	state	MD

The Maryland Inventory of Historic Properties was officially created by an Act of the Maryland Legislature to be found in the Annotated Code of Maryland, Article 41, Section 181 KA, 1974 supplement.

The survey and inventory are being prepared for information and record purposes only and do not constitute any infringement of individual property rights.

return to:

Maryland Historical Trust DHCD/DHCP 100 Community Place Crownsville, MD 21032-2023 410-514-7600

HO-865

John. S. Ridgely Farm 5329 Kerger Road, Ellicott City Howard County

CHAIN OF TITLE

GRANTOR	GRANTEE	DATE	LIBER	FOLIO	TRANS.	PRICE	ACREAGE	COMMENTS
Elizabeth K. Francis and Donald S. Francis (deceased)	Elizabeth K. Francis, Trustee of the Elizabeth K. Francs Revocable Trust	04-14- 1996	3712	52	Deed	0.00	5.24 acres	Donald S. Francis died on September 23, 1987, leaving Elizabeth K. Francis sole owner of the property described by right of survivorship.
Roy F. Emery, Oscar Camp, Louis Nichols, William Bassie, Abraham Shpak, and Symcha Shpak	Donald S. Francis and Elizabeth K. Francis, his wife	09-09- 1975	742	137	Deed	5.00	5.24 acres	Lot No. 2 in previous deed.
Diane C. Waltman	Roy F. Emery, Oscar Camp, Louis Nichols, William Bassie, Abraham Shpak, and Symcha Shpak	02-13- 1975	742	129	Deed	0.00	Lot 2: 5.24 acres	6 lots
C. Aileen Ames	Elizabeth K. Drost and Armin J. Drost, her husband and William C. Kuhn and Gertrude Lee Kuhn	11-30- 1966	462	745	Deed	5.00	30 acres	
Elizabeth Drost and Armin Drost, her husband and William C. Kuhn and Gertrude Lee Kuhn, his wife	C. Aileen Ames	11-30- 1966	462	742	Deed	5.00	30 acres	Being the same property which by Deed dated November 24, 1894, Liber 62, folio 353 was granted and conveyed by Bernard Carter, widower, to John J. Kuhn. John Kuhn died May 15, 1933 and left the property to his wife, Eliza J. Kuhn. Eliza Kuhn died August 24, 134 and left the property to their son Joseph E. Kuhn. Joseph E. Kuhn, widower, died November 8, 1965 and left the property to Elizabeth K. Drost and William C. Kuhn.

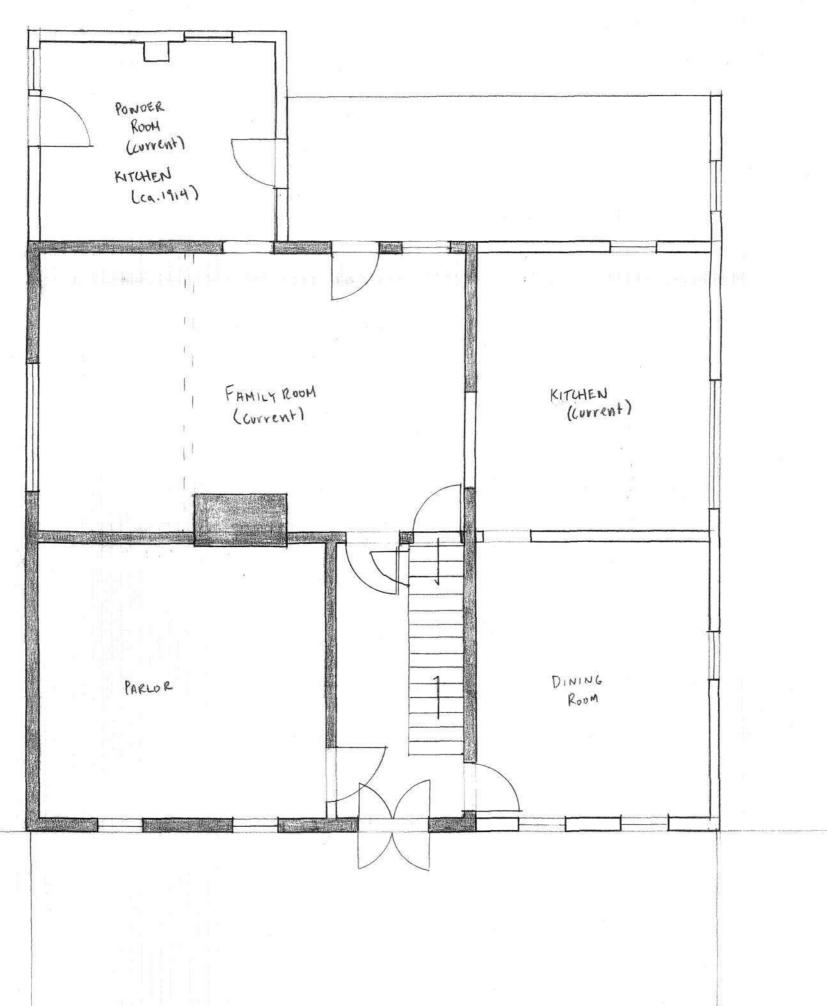
HO-865

John. S. Ridgely Farm 5329 Kerger Road, Ellicott City Howard County

CHAIN OF TITLE

Bernard Carter, widower (Baltimore City)	John J. Kuhn	11-24- 1894	62	353	Deed	2750.00	30 acres (20 acres + 10 acres)	
James Mackubin, Trustee	Bernard Carter	06-03- 1892	58	570	Deed			
Annie L. Stimpson (Washington, D.C.)	Bernard Carter (Baltimore City)	06-03- 1892	58	568	Deed	300.00	10 acres	Being lot No.4 in a subdivision of Lot No. 7 as designated on Gordon's Sale Plat recorded in Liber No 35, folio 293
James F. Gordon, Joseph N. Gordon and Isabel M. Gordon, his wife (Howard County)	Annie S. Stimpson (Howard County)	05-28- 1875	35	288	Deed	1600.00	443 acres	All of that tract of land known as "Font Hill" part of the tract called "Dorsey's Inheritance" being the Farm on which the parties hereto all now reside, and which S. Teakle Wallis, John S. Ridgely and Andres S. Ridgely conveyed to the same James F. Gordon by Deed dated November 25, 1867 Liber 28, fo. 256.

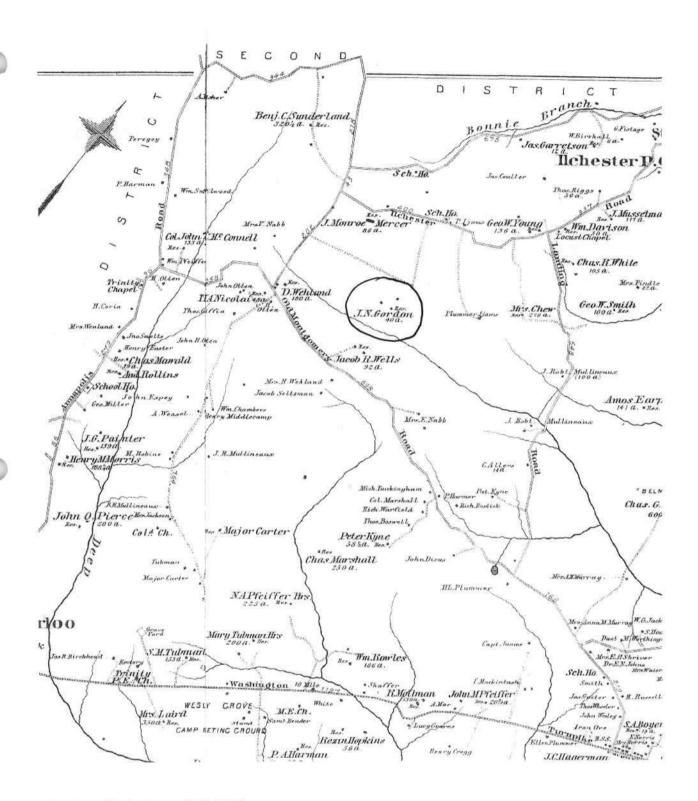
HO-865 JOHN S. RIPGELY - KUHU FARM . Ca. 1850 - 1914 3/16"=1'0" JAN. 2005 J. 600LD



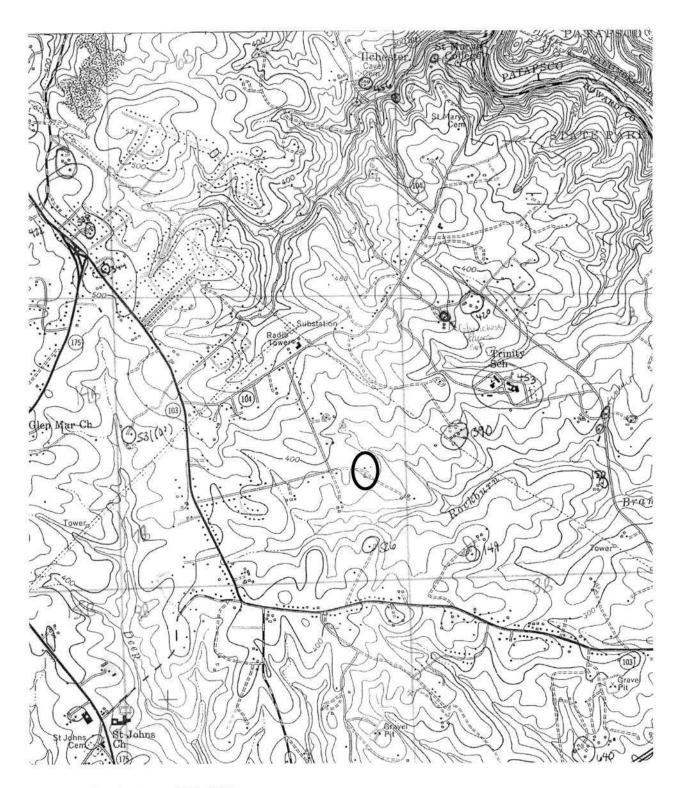
S 98-04



John S. Ridgely Farm (HO-865) 5329 Kerger Road Ellicott City, Howard County Site Plan/Aerial Photo



John S. Ridgely Farm (HO-865) 5329 Kerger Road, Ellicott City Howard County 1878 Hopkins Atlas



John S. Ridgely Farm (HO-865) 5329 Kerger Road Ellicott City, Howard County USGS Savage Quad



John & Ridgely Farm Howard County, MD Jennifer 600 H January 21, 2005 MD SHPO

Vieweast. Shows nouse in land scape. Note historic PMJR.

10F 13



John S. Ridgely Farm Howard County, MD Jennifer 6001d January 21 2005 MD SHPO View South. Shows front facade of hivse +

addition. 206 13



HO-865 John S. Ridgely Farm Howard County, MD Jennifer Goold January 21, 2005 MD SHPO Nouse.

MD SHPO
View Southwest. Shows front + Gode elevation of
Nouse.

306 13



HU-865 John S. Ridgely farm Howard County, MD Jennifer Goold January 21, 2005 MO SHPO ZZOK ZZ:ON> II9Z-198 View north. Shows rear facade of house and. addition, 4 06 13



HO-865 John Si Ridgely Farm Howard County, Mo Jennifer Goold January 21,2005 @(\$\t0) SZ-2-N N I- ZIZI 288 BEL-SELL (NO.23 >B23 MD SHPO Shows addition. View east. 506 13



HO-865 John S. Ridgely Farm Howard County, MD Jennifer Goold January 21, 2005 STRY 61:0N) TT9Z-1MB MD SHPO View south. Shows front door. 606 13



HO-865 John S. Ridgely Farm Howard County MD Jennifer Goold January 21, 2005 view N. Shows store passage.



HO-865 Johns. Ridgely farm Howard County, MD Jenvifer 6001 2 January 21, 2005 MD SHPO View W. Shows Stair. 8 06 13

ART-2611 <Na.13 >013 883 1217 -1 N U-4 32 (044)0



HO-865 John S. Ridgely Form Howard County, MD Jennifer Goold January 21, 2005 MD SHPO View S. Shows pow (or mantle, 906 13



HO-865 John S. Ridgely farm Howard County MD Jennifer Goold January 21, 2005 MD SHPO PRI-2611 (No.15 >863 View N. Shows havn in setting. 1006 13



HO-865 John S. Ridgely Farm Howard County, MD Jennifer Goold January 21, 2005 MD SHPO VIEW NE, Shows 1904 sam foundation W/ recent barn.



HO-805 John S. Ridgely Farm Howard County NO Jennifer 60012 January 21, 200: MD SHPO View NE Snows shed and out house. 12.06 13



HO-865 John S. Ridgely Farm Howard County MP Jennifer Goold January 21, 2005 M.D SHPU View S. Shows Wagon shed. 1306 13