HO-834 George and Lorraine Walther House 4357 Montgomery Road, Ellicott City Howard County, Maryland

The George and Lorraine Walther House is located at 4357 Montgomery Road, about 1 1/4 miles southwest of Ellicott City in northeastern Howard County, Maryland. The house faces southwest toward the road, and is a two-story, three-bay by two-bay frame structure with a parged foundation, asbestos shingle siding, and a gable roof with asphalt shingles and a northwest-southeast ridge. The basement has a CMU foundation and a concrete floor. There are steel I-beams on posts that support the partition walls. The first story has a center stair hall with one room to the northwest and two to the southeast. The second story has a center passage with a bathroom at the northeast end, two chambers to the southeast, one chamber to the northwest, and the same flooring and baseboard as the first story.

In December, 1936 Benjamin Mellor, Jr. and Charles E. Miller purchased 42 acres of land on the northeast side of Montgomery Road and created a small suburban development they called "Mont Ridge." The subdivision was platted out within two years and restrictions were put in place to control the development. The developers sold 12 lots to Emit Hardman in August, 1939, and the same day he apparently sold lots nine and ten to George Walther, Jr., and his wife Lorraine. Hardman was probably a builder, and likely had an arrangement with Mellor and Miller that enabled him to begin building on these lots without having to purchase them. When the Walthers bought their lots, the house was also likely already standing, and they had probably arranged for Hardman to construct it specifically for them. The house they chose was a standard center-passage Colonial Revival house popular throughout American suburbs. The Walthers heirs sold the house in 2003, and it apparently became a rental property for a short time. The house was scheduled to be demolished in late 2006 as part of the construction of a new school behind the property.

# Maryland Historical Trust Maryland Inventory of Historic Properties Form

Inventory No.

HO-834

1. Name of P	ronerty (indicate or	eferred name)			
historic	George & Lorraine Walther Ho	·			
other					
2. Location			2		
street and number	4357 Montgomery Road		not for publication		
city, town	Ellicott City		X vicinity		
county	Howard				
3. Owner of F	Property (give names and	d mailing addresses of all owne	ers)		
name	James C. Pippen				
street and number	4357 Montgomery Road		telephone		
city, town	Ellicott City	state MD	zip code 21043		
city, town  5. Primary Lo  Contributing R Contributing R Determined El Determined In Recorded by H	Ellicott City  Cation of Additional  Resource in National Register District Resource in Local Historic District Resource for the National Register/Mary Religible for the National Register/Mary Religible for the National Register/Mary Religible for the National Register/Mary Resource Report or Research Report	<b>Data</b> st  yland Register	tax map and parcel: 24-328 liber 7449 folio 579		
6. Classificat	ion				
district	Dwnership  public X private both  Current Funct agriculture commerce/tra defense domestic education funerary government health care industry	landscape	Resource Count  Contributing Noncontributing  2 0 buildings 0 sites 0 structures 0 objects 2 0 Total  Number of Contributing Resource previously listed in the Inventory		

### 7. Description

Inventory No. HO-834

#### Condition

excellent		deteriorated		
X	good	ruins		
	fair	altered		

Prepare both a one paragraph summary and a comprehensive description of the resource and its various elements as it exists today.

The George and Lorraine Walther House is located at 4357 Montgomery Road, about 1 1/4 miles southwest of Ellicott City in northeastern Howard County, Maryland.

#### House-Exterior

The house faces southwest toward the road, and is a two-story, three-bay by two-bay frame structure with a parged foundation, asbestos shingle siding, a gable roof with asphalt shingles and a northwest-southeast ridge, and an exterior brick chimney on the northwest.

On the southwest elevation, the first story has a door in the center bay that is boarded over, and there are four brick steps and two wood Doric columns with a plain frieze, a box cornice, and a pedimented gable end creating a small porch over the doorway. The gable ridge runs northeast-southwest on the porch. There is a single eight-over-eight sash on either side of the doorway with head-cut trim. There is one three-light sash in the basement in each end bay. The second story has a six-over-six sash in the center with an eight-over-eight sash to each side, all with head-cut trim. There is a box cornice.

The northwest elevation has a brick chimney in the center; the foundation has a three-light sash in the north, and a concrete porch with a brick edge to it in the center and the west bays. The first story has a six-over-six sash to the north and a boarded up door to the west. The porch has two Doric columns and a wood box cornice. It has beaded edge-and-center board soffit with a natural finish. The second story has two six-over-six sash.

On the northeast elevation, the two east bays project and have a gable with a northeast-southwest ridge. The foundation has a three-light sash in the east and center bays, and a cellar door that has four lights over two panels in the north bay. There are concrete steps down to the cellar door. The north bay also contains a three-light sash to the north of the door. The first-story east bay has paired six-over-six sash; the center bay has a single six-over-six sash, and the north bay has an eight-over-eight sash. The second story has three six-over-six sash, and the gable end has a small six-over-six sash. All of these windows on the first and second stories have head-cut trim.

On the southeast elevation, the foundation has a three-light sash to the south, and a concrete porch with three steps up, to the east. The first story has paired six-over-six sash with typical trim in the south bay, and a boarded-up door in the east bay. This bay is in the rear ell, and has a porch with two square posts and a shed roof. The second story has a six-over-six sash in the center, a six-over-six sash in the ell, and a small six-over-six sash in the gable end, all with typical trim.

#### House-Interior

The basement has a CMU foundation and a concrete floor. There are steel I-beams on posts that support the partition walls. The joists run southeast-northwest and are dimensional 2 by 8s with bridging fastened with wire nails. There is diagonal sub-flooring laid over the joists.

The first story has a center stair hall with one room to the northwest and two to the southeast. There is 2 1/4-inch oak flooring that runs northeast-southwest throughout the first story, and quirked-ogee-and-bevel baseboard. The stair hall has a straight run of stairs on the northwest wall, with the top half of the stairway enclosed. It has a turned pine newel post, painted round balusters, a plain open stringer, and a modern pine handrail on the bottom half of the stairs. There is a closet to the southeast of the stairs, and it is missing its door. The architrave is pulvinated and reeded, and this is typical for this house. There are doorway openings to the southeast and northwest that are semi-circular arched, and never had a door. The front door is boarded over.

The northwest room has a fireplace centered on the northwest elevation. It has a quarry tile hearth, a firebox of firebrick, and a brick surround. There is a wood mantel with a crossetted architrave, a pulvinated frieze and a dentil cornice. To the west of the

Inventory No. HO-834

# Maryland Historical Trust Maryland Inventory of Historic Properties Form

Name

George & Lorraine Walther House

Continuation Sheet

Number

7 Page 1

fireplace is a door with 15 lights, and it is hung on butt hinges with pins. The sash are hung on cords, and all of the openings have typical architrave. The south room also has typical sash and architrave. It has a wide opening on the northeast elevation containing a pass-through with a counter, and a doorway to the north of it. The door is missing, but has typical architrave. The east room is a modern kitchen with linoleum on the floor, typical sash and architrave, and a door on the southeast that has four lights over two lying panels, butt hinges with pins, and typical architrave. The northeast-center room is located behind the stairway and has typical sash and architrave. There is a closet on the southwest elevation, set to the south, and stairs to the cellar on the southwest, set to the west. The doors for both of these openings are missing.

The second story has a center passage with a bathroom at the northeast end, two chambers to the southeast, one chamber to the northwest, and the same flooring and baseboard as the first story. The passage stairs have square newel posts, and the balusters and handrail match the first story. The southwest end of the passage has a segmental arch at the ceiling that divides it off to create a small sitting room. The passage has typical sash and architrave, but the doors are now missing. There is a small linen closet on the southeast, between the doors to the two southeast chambers. The northeast-center room has white and black tile in a basket-weave pattern on the floor, white tile on the walls with a black base and black top course, a pedestal sink with metal legs and towel bar, and a new water closet. The window architrave has an ogee on the inner edge and a fillet backband. The northwest chamber has a closet on each side of the southwest wall flanking a window, with a segmental arch between the closets creating an inglenook. It has typical architrave and sash, and the doors are missing. The south chamber has a closet on the northeast, set to the east. It also has typical architrave and sash, and the doors have been removed.

There is a pull-down stair to the attic, and this space is unfinished and has no flooring. The attic has dimensional 2 by 6 joists and rafters with wire nails, and there is a ridge beam at the peak.

#### Garage

A garage is located about 25 feet north of the house. It is a one-story, two-bay by two-bay structure with a CMU foundation, weatherboard siding on frame walls, and a gable roof with asphalt shingles, a northwest-southeast ridge and exposed rafter ends. The southeast elevation has a wide opening for double garage doors. The southwest elevation has a nine-light sash to the west, and an eight-light sash with infill to the south. The northwest elevation has a brick chimney in the center, and the northeast elevation has no openings. The interior of the garage has a concrete floor and is built with dimensional 2 by 4 studs, and 2 by 6 rafters with a ridge beam. The walls have racked and there are new studs added to stabilize them. There is a concrete barbecue pit on the northwest, in the center of this wall, with a brick chimney.

There is a square brick well with a concrete cap next to the cellar steps, and flagstone walks around the house. Both the house and garage are scheduled for demolition as part of the construction of a new school to the rear of the property.

o. Signin	cance	inventory No. HO-834			
Period	Areas of Significance	Check and justify below			
1600-1699 1700-1799 1800-1899 2000-	<ul> <li>agriculture</li> <li>archeology</li> <li>x architecture</li> <li>art</li> <li>commerce</li> <li>communications</li> <li>community planning</li> <li>conservation</li> </ul>	<ul> <li>economics</li> <li>education</li> <li>industry</li> <li>engineering</li> <li>entertainment/</li> <li>recreation</li> <li>ethnic heritage</li> <li>exploration/</li> <li>maritime industry</li> <li>performing arts</li> <li>philospohy</li> <li>politics/government</li> <li>religion</li> <li>science</li> <li>social history</li> <li>transportation</li> <li>settlement</li> <li>military</li> <li>other:</li> </ul>			
Specific dat	es n/a	Architect/Builder n/a			
Constructio	n dates c. 1939				
Evaluation fo	or:				
N	ational Register	Maryland Register X not evaluated			

lassanta as Nia

Prepare a one-paragraph summary statement of significance addressing applicable criteria, followed by a narrative discussion of the history of the resource and its context. (For compliance reports, complete evaluation on a DOE Form - see manual.)

In December, 1936 Benjamin Mellor, Jr. and Charles E. Miller purchased 42 acres of land on the northeast side of Montgomery Road and created a small suburban development they called "Mont Ridge." The neighborhood was to have a street perpendicular to Montgomery Road, known as Howard Road, and this would give access to a street parallel to Montgomery, called Carroll Road. Nine lots faced onto Montgomery, with nine lots each on the north and south sides of Carroll Road. The subdivision was platted out within two years and restrictions were put in place to control the development. These insured that the neighborhood would only be residential, and required that houses along Montgomery Road cost at least \$5,000 and those on Carroll Road cost at least \$4,000. There were set-back requirements and restrictions against outbuildings other than garages for the use of the occupants, including a prohibition on privies. There was also a restriction placed on African-American ownership or residence, unless they were "employed as domestics thereon." (1)

At this time nothing is known of Mellor or Miller, but they must have sensed the Depression was easing and eventually there would be a growing market for new homes. They were not the only small developers operating in Howard County during the Depression, either. The "Columbia Woodlands" development had been launched by 1934, though it was slow to develop. Development was probably slowed, too, by World War II, and the subdivision never seems to have taken off; certainly, Carroll Road was never built, nor were any houses that would have faced onto it. The restrictions placed on the "Mont Ridge" development were typical for Howard County in the 1930s. (2)

The developers sold 12 lots to Emit Hardman in August, 1939, and the same day he apparently sold lots nine and ten to George Walther, Jr., and his wife Lorraine. Hardman was probably a builder, and likely had an arrangement with Mellor and Miller that enabled him to begin building on these lots without having to purchase them. When the Walthers bought their lots, the house was also likely already standing, and they had probably arranged for Hardman to construct it specifically for them. Thus, this was probably not a spec house. The house they chose was a standard center-passage Colonial Revival house popular throughout American suburbs, with some simple Colonial Revival details inside, especially in the living room mantel. (3)

The Walthers continued to live in the house up to their deaths, Lorraine Walther having died in 2002. Her heirs sold the house in 2003, and it apparently became a rental property for a short time. The house was scheduled to be demolished in late 2006 as part of the construction of a new school behind the property.

Notes:

01----------

(1). Plat HSK 1-90. Howard County Land Records, BM, Jr., 155-543; 164-259.

# Maryland Historical Trust Maryland Inventory of Historic Properties Form

Inventory No HO-834

Name George & Lorraine Walther House Continuation Sheet Number 8 Page 1

(2). Norman and Edith Choyce House, HO-910.

(3). Howard County Land Records, BM, Jr., 164-252.

## 9. Major Bibliographical References

Inventory No. HO-834



## 10. Geographical Data

Acreage of surveyed property 1.54 A

Acreage of historical setting 1.54

Quadrangle name

Ellicott City

Quadrangle scale

1:24000

Verbal boundary description and justification

The boundary is the property lines.

## 11. Form Prepared By

name/title	Ken Short		
organization	Howard County Dept. of Planning & Zoning	date	7/23/2007
street and number	3430 Courthouse Drive	telephone	410-313-4335
city or town	Ellicott City	state MD	zip code 21043

The Maryland Inventory of Historic Properties was officially created by an Act of the Maryland Legislature to be found in the Annotated Code of Maryland, Article 41, Section 181 KA, 1974 supplement.

The survey and inventory are being prepared for information and record purposes only and do not constitute any infringement of individual property rights.

return to:

Maryland Historical Trust

DHCD/DHCP

100 Community Place

Crownsville MD 21032

410-514-7600

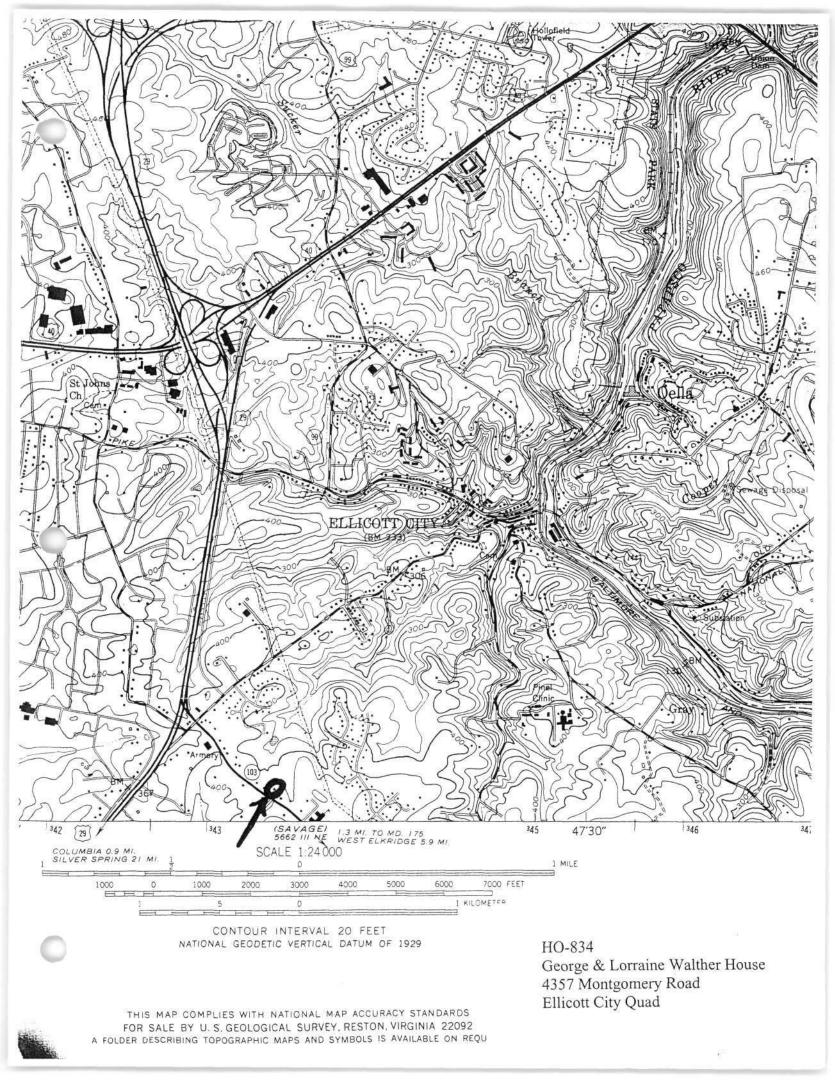
# George and Lorraine Valther House HO-834 4357 Montgomery Road CHAIN OF TITLE

GRANTOR/HOME	GRANTEE/HOME	DATE	LIBER/ FOLIO	INSTRU- MENT	CONSIDER- ATION	ACREAGE	NOTES
William P. Walther personal representative of Lorraine M. Walther (aka Mary Lorraine)/?	James C. Pippin/?	7.14.2003	MDR 7449-579	Deed - fee simple	\$250,000	?	Lots 9 and 10 of "Mont Ridge" Subdivision Plat HSK 1-90; GW Jr. d. 3.23.1983 LMW d.9.3.2002
Emmit M. & Francis L. Hardman (H/W)/Howard	George Walther, Jr. & wf. Lorraine M./?	8.18.1939	BM, Jr. 164-252	Deed – fee simple	\$5.00	?	Plat made 11.22.1938
Benjamin Mellor, Jr. & wf. Eva K./Howard Charles E. Miller & wf. Grace E./Howard	Emmit M. Hardman	8.18.1939	BM, Jr. 164-259	Deed – fee simple	\$5.00		Grantors also called "developers." To ensure covenants & restrictions will be placed on all lots Grantee buying all the property except Howard & Carroll Roads, selling all back but keeping Lots 4, 5, 5, 7, 8 9, 10, 11, 12, 13, 14, 15
Mercantile Trust Co. W. Irvin Keyser, trustees of late Mary Washington Keyser/Baltimore City	Benjamin Mellor, Jr. Charles E Miller	12.9.1936	BM, Jr. 155-543	Deed – fee simple	\$3,000	42.86 A	Plat by S. J. Martenet 10.14.1935; see equity 3491 P/o Parcel 2
F. Fulton Bramble, assignee	Mercantile Trust Co. W. Irvine Keyser	11.2.1936	BM, Jr. 155-348	Deed – fee simple	\$13,000	1)143.85 A 2)42.86 A	Public sale 9.25.1936 Mortgage foreclosure

1/1 4357 Montgomery Rd HO-834 Moulding Profiles

KMS 9001:06

Architrave





HO-834 George & Lorraine Walther House 4357 Montgomery Road Southwest elevation Ken Short, October 2006  $\ 1/9$ 



HO-834 George & Lorraine Walther House 4357 Montgomery Road Southeast & northeast elevations Ken Short, October 2006 2/9



 $\rm HO\textsc{-}834$  George & Lorraine Walther House 4357 Montgomery Road Northeast & northwest elevations Ken Short, October 2006  $\rm\ 3/9$ 




HO-834 George & Lorraine Walther House 4357 Montgomery Road Center stair Ken Short, October 2006 4/9



HO-834 George & Lorraine Walther House 4357 Montgomery Road Northwest room, northwest elevation Ken Short, October 2006 5/9




HO-834 George & Lorraine Walther House 4357 Montgomery Road Second story center passage, vw. south Ken Short, October 2006 6/9



HO-834 George & Lorraine Walther House 4357 Montgomery Road Bathroom Ken Short, October 2006 7/9



HO-834 George & Lorraine Walther House 4357 Montgomery Road Northwest chamber, vw. southwest Ken Short, October 2006 8/9



HO-834 George & Lorraine Walther House 4357 Montgomery Road Garage, Southwest & southeast elevations Ken Short, October 2006 9/9

HO-0834\_20061009\_01 George & Lorraine Walther House 4357 Montgomery Road Howard County, MD Southwest elevation Ken Short October 2006 1/9 HO-0834\_20061009\_05 George & Lorraine Walther House 4357 Montgomery Road Howard County, MD Northwest room, northwest elevation Ken Short October 2006 5/9 HO-0834\_20061009\_09 George & Lorraine Walther House 4357 Montgomery Road Howard County, MD Garage, Southwest & southeast elevations Ken Short October 2006 9/9

HO-0834\_20061009\_02 George & Lorraine Walther House 4357 Montgomery Road Howard County, MD Southeast & northeast elevations Ken Short October 2006 2/9 HO-0834\_20061009\_06 George & Lorraine Walther House 4357 Montgomery Road Howard County, MD Second story center passage, vw. south Ken Short October 2006 6/9

HO-0834\_20061009\_03 George & Lorraine Walther House 4357 Montgomery Road Howard County, MD Northeast & northwest elevations Ken Short October 2006 3/9 HO-0834\_20061009\_07 George & Lorraine Walther House 4357 Montgomery Road Howard County, MD Bathroom Ken Short October 2006 7/9

HO-0834\_20061009\_04 George & Lorraine Walther House 4357 Montgomery Road Howard County, MD Center stair Ken Short October 2006 4/9 HO-0834\_20061009\_08 George & Lorraine Walther House 4357 Montgomery Road Howard County, MD Northwest chamber, vw. southwest Ken Short October 2006 8/9