GENERAL NOTES

- THIS PLAN WAS PREPARED IN ACCORDANCE WITH SECTION 125.0.E.3 OF THE HOWARD COUNTY ZONING REGULATIONS EFFECTIVE OCTOBER 6,
- THE NEIGHBORHOOD DESIGN GUIDELINES (NDG)(L. 16305 F. 415-511, L. 16306 F. 1-150) NEIGHBORHOOD IMPLEMENTATION PLAN (NIP)(L. 16306 F. 151-192) AND THE NEIGHBORHOOD CONCEPT PLAN (NCP)(PN. 23397-23402) WERE RECORDED IN THE LAND RECORDS OF HOWARD COUNTY, MARYLAND. TO THE EXTENT THAT THERE IS ANY DISCREPANCY AMONG THE NEIGHBORHOOD DOCUMENTS AND THE FDP, THE FDP PLAN SHEETS 1 THRU 8 CONTROL.
- APPLICABLE DPZ FILE NUMBERS: FDP PHASE 105-A, PHASE 115, PHASE 234, PHASE 4-A-V. PHASE 52, AND PHASE 139-A-III. SDP 13-026 AND FDP-DC-CRESCENT-1, ECP 16-041, ECP 16-042, F 15-098, F
- THERE ARE NO MAJOR STORMWATER MANAGEMENT FACILITIES WITHIN THE PLAN AREA OR ADJOINING LAND.
- A TRAFFIC IMPACT STATEMENT PREPARED BY WELLS AND ASSOCIATES WAS REVIEWED AND APPROVED AS A PART OF THIS FINAL DEVELOPMENT PLAN.
- FINAL LOCATION, GEOMETRY AND DESIGN OF ALL PROPOSED STREETS WITHIN PARCELS A THRU C WILL BE DETERMINED AT SITE DEVELOPMENT AND/OR FINAL PLAN STAGE. FINAL LOCATION, GEOMETRY AND DESIGN OF ALL PROPOSED PRIVATE STREETS WITHIN PARCEL D WILL BE DETERMINED AT SITE DEVELOPMENT STAGE. RIGHT OF WAY FOR THE FUTURE NORTH/SOUTH CONNECTOR (ROAD D) IS SHOWN FOR ILLUSTRATIVE PURPOSES ONLY AND I CONCEPTUAL: ULTIMATE RIGHT-OF-WAY AND ROAD DESIGN WILL BE SHOWN ON THE FINAL ROAD PLANS AND WILL BE SUBJECT TO AGREEMENT WITH THE MARYLAND STATE HIGHWAY ADMINISTRATION.
- IN ACCORDANCE WITH CEPPA 9, THE ADMINISTRATION HAS DETERMINED TO RENOVATE THE EXISTING BANNEKER FIRE STATION. A LOCATION FOR A TEMPORARY FIRE STATION IS PROPOSED IN AREA 4 FOR USE WHILE THE BANNEKER FIRE STATION IS BEING REDEVELOPED, SUBJECT TO POTENTIAL RELOCATION TO AREA 2 WITH THE COUNTY'S AGREEMENT.
- FINAL LAND USE DENSITIES WILL BE SHOWN ON FUTURE SITE DEVELOPMENT PLANS AND IN THE DOWNTOWN COLUMBIA DATABASE MAINTAINED BY THE
- AT THIS TIME IT IS BELIEVED THE MOST LIKELY LOCATION FOR A NEW TRANSIT CENTER WILL BE WITHIN THE SYMPHONY OVERLOOK NEIGHBORHOOD REFER TO THE NEIGHBORHOOD IMPLEMENTATION PLAN FOR THE CEPPA
- ANY AFFORDABLE HOUSING TO BE PROVIDED WITH THE DRRA WITHIN THE FDP AREA IS TO BE INCLUSIVE AS PART OF THE 2,300 HOUSING UNITS SHOWN IN THIS PLAN. ANY ADDITIONAL DENSITY BEYOND THE 2.300 UNITS WILL REQUIRE AN AMENDMENT

FINAL DEVELOPMENT PLAN DOWNTOWN COLUMBIA CRESCENT NEIGHBORHOOD

LIMITS OF DOWNTOWN COLUMBIA

WARFIELD NEIGHBORHOOD

12. SUMMARY OF EXISTING AND PROPOSED DEVELOPMENT PHASE I PROPOSED: SDP 15-068 OFFICE: RESTAURANT/RETAIL: 24,772 SF 13. A WAIVER OF SECTION 16.1106 (WP 16-100) WAS APPROVED ON MARCH 17, 2016 WHICH REQUIRES A MILESTONE DATE OF 9 MONTHS FROM THE DECISION DATE TO SUBMIT PLANS IN THE NEXT STAGE OF THE SUBDIVISION AND LAND

SYMPHONY OVERLOOK NEIGHBORHOOD

THE CRESCENT NEIGHBORHOOD

FOR MERRIWEATHER POST PAVILION PARKING PROVISIONS, SEE

LIMITS OF DOWNTOWN COLUMBIA

DEVELOPMENT PROCESS IN ORDER TO MAINTAIN TENTATIVE ALLOCATIONS FOR A PROJECT. APPROVAL IS SUBJECT TO THE FOLLOWING THREE CONDITIONS: 1. THE FIRST PHASE OF 300 ALLOCATIONS MUST BE SUBMITTED ON OR BEFORE JULY 30, 2016. ADDITIONAL EXTENSIONS OF TIME WILL REQUIRE A NEW PETITION.

2. UPDATE THIS PHASING CHART TO REFLECT THE NEW MILESTONE DATE IN 3. PLEASE REFERENCE THE WAIVER PETITION NUMBER, SECTION REQUEST, DATE OF THE DECISION AND CONDITIONS OF APPROVAL ON ALL FUTURE PLANS FOR THIS

14. IN ADDITION TO ENVIRONMENTAL RESTORATION IN ACCORDANCE WITH THE 2014 ENVIRONMENTAL RESTORATION PHASING PLAN AS AMENDED, DEVELOPMENT WILL CONFORM TO THE CRESCENT NEIGHBORHOOD DESIGN GUIDELINES, INCLUDING SUSTAINABILITY CRITERIA. AND WILL COMPLY WITH THE COUNTY'S GREEN BUILDING

FOR CONTINUATION AND MERRIWFATHER POST PAVILION PARKING PROVISIONS SEE NOTE

NOTE 16 ON SHEET 2.



- COVER SHEET
- GENERAL NOTES CONTINUED
- CONTEXT PLAN
- SITE COMPOSITE MAP
- PLAN AREA NORTH
- PLAN AREA MID PLAN AREA SOUTH
- PLAN AREA EAST
- COORDINATE TABLES

THE MALL NEIGHBORHOOD

LIMITS OF DOWNTOWN COLUMBIA

-LIMITS OF DOWNTOWN COLUMBIA

MERRIWEATHER - SYMPHONY WOODS

NEIGHBORHOOD

SUMMARY OF AMENDMENTS:

SHOW PREVIOUSLY APPROVED SITE

FDP-DC-CRESCENT-1A - AMENDMENT TO

DEVELOPMENT PLAN IMPROVEMENTS AND SHOW ALL PROPOSED PUBLIC ROADS WITH ONE BEING

THE NORTH/SOUTH CONNECTOR (ROAD D) WITHIN

BETWEEN ROAD A (MERRIWEATHER DRIVE) AND

SUPERCEDE FDP-DC-CRESCENT-1 SHEETS 1

THRU 7 OF 7, RECORDED AMONG THE LAND

JULY 2, 2015 AS PLATS NO. 23403-23409.

RECORDS OF HOWARD COUNTY, MARYLAND ON

PARCEL D. THIS PLAT IS INTENDED TO

THE LAKEFRONT NEIGHBORHOOD

TENTATIVE ALLOCATIONS* Annual No. Tentative Allocation SDP Submission Due Date Phase Allocations Between 7/1/2015 and 7/30/2016** 300 2018 2 300 2019 Between 7/1/2016 and 4/1/2017 3 300 2020 Between 7/1/2017 and 4/1/2018 2021 Between 7/1/2018 and 4/1/2019 4 300 5 300 2022 Between 7/1/2019 and 4/1/2020

LITTLE PATUXENT

6 300 2023 Between 7/1/2020 and 4/1/2021 Between 7/1/2021 and 4/1/2022 300 2024 Between 7/1/2022 and 4/1/2023 200 2025

VICINITY MAP

SCALE: 1" = 2.000

*The eight annual phases will be developed as Crescent Neighborhood Phase 1

OWNER AND PETITIONER

THE HOWARD RESEARCH AND DEVELOPMENT CORPORATION

CRESCENT AREA 1-A HOLDINGS, LLC

CRESCENT AREA 1-B HOLDINGS. LLC

CRESCENT AREA 1 PARKING DECK 1, LLC

10480 LITTLE PATUXENT PARKWAY, FOURTH FLOOR

COLUMBIA, MARYLAND 21044

ATTN: BILL ROWE

410-964-4987

DOWNTOWN COLUMBIA

** See General Note 13 for additional information

FINAL DEVELOPMENT PLAN CRITERIA*

- THE MAXIMUM NUMBER OF NET NEW DWELLING UNITS IS 2,300 UNITS.
- MAXIMUM GROSS FLOOR AREA OF NET NEW COMMERCIAL OFFICE USES AND
- THE MAXIMUM GROSS FLOOR AREA OF NET NEW OFFICE USES IS 1,475,000 SF. THE MAXIMUM GROSS FLOOR AREA OF NET NEW COMMERCIAL RETAIL USES IS 313,500 SF, INCLUDING
- MAXIMUM NUMBER OF NET NEW HOTEL ROOMS (CONSIDERED NON-RESIDENTIAL GFA): THE MAXIMUM NET NEW NUMBER OF HOTEL ROOMS IS 250. THE MAXIMUM GROSS FLOOR AREA OF NET NEW HOTEL USES IS 150,000 SF.
- MAXIMUM BUILDING HEIGHTS:

THE MAXIMUN BUILDING HEIGHT FOR PARCEL E (BLOCK C4) IS 7 STORIES OR 100 FEET. THE MAXIMUM BUILDING HEIGHT PERMITTED FOR PARCELS A-1 THRU A-3, B, C, AND D-7 THRU D-10 (BLOCKS C1.1, C1.2, C2.1, C2.2, C3.7 THRU C3.10) IS 15 STORIES OR 170 FEET. THE MAXIMUM BUILDING HEIGHT PERMITTED FOR BLOCKS C3.1 THRU C3.6 AND C3.11 (PARCELS D-1 THRU D-6 AND D-11) IS 20 STORIES OR 250 FEET.

MAXIMUM SIZE OF RETAIL-USE/FOOTPRINT:

THE MAXIMUM RETAIL-USE FOOTPRINT WILL NOT EXCEED 50,000 SF.

A DESCRIPTION OF THE DOWNTOWN COMMUNITY COMMONS THAT WILL BE INCLUDED

THE DEVELOPMENT WILL CONTAIN TWO PRIMARY AMENITY SPACES: SOUTH CRESCENT PARK AND SOUTH CRESCENT PROMENADE. THESE SPACES WILL CONTAIN A MINIMUM OF 36,300 SF. DOWNTOWN COMMUNITY COMMONS WILL ALSO BE CREATED WITHIN PROPOSED PARCELS L, M, P, Q, & R AS A MULTI-USE PATHWAY THIS PATHWAY WILL REPLACE THE ON-STREET. BIKE LANE RECOMMENDED FOR MERRIWEATHER DRIVE AND ROAD DIN THE DOWNTOWN-MDE DESIGN GUIDELINES: ADDITIONAL COMMUNITY COMMONS (SECONDARY AMENITY SPACES) ARE ANTICIPATED IN THE FORM OF PLAZAS, GREENWAY/PEDESTRIAN PATHWAYS AND OTHER GATHERING AREAS. CONCEPTUAL SECONDARY AMENITY SPACE ACREAGE IS SHOWN HEREON. THE FINAL LOCATION, CONFIGURATION, SIZE, DESIGN AND CHARACTER OF ALL SECONDARY AMENITY SPACES WILL BE SHOWN ON THE APPLICABLE SITE DEVELOPMENT PLAN(S). FINAL SQUARE FOOTAGE IS SUBJECT TO POTENTIAL CREDIT

PER SECTION 125.0.A.9.G (4)(G). SEE NOTE 10 SHEET 4. A STATEMENT IDENTIFYING THE CUMULATIVE AMOUNT OF DEVELOPMENT APPROVED AND BUILT TO DATE UNDER SECTION 125.0.A.9 AND THE STATUS OF ANY CEPPA'S, DOWNTOWN PARKLAND, DOWNTOWN COMMUNITY COMMONS AND INFRASTRUCTURE AS ADDRESSED IN THE DOWNTOWN COLUMBIA PLAN:

THE PLANNING BOARD HAS APPROVED OF AND BUILDING PERMITS ISSUED FOR ABOUT 1,271,093 SQUARE FEET OF NET NEW DEVELOPMENT DOWNTOWN. FINAL SQUARE FOOTAGES WILL BE MAINTAINED IN THE DOWNTOWN

COLUMBIA DATABASE MAINTAINED BY THE COUNTY.

PROPOSED LOCATION FOR ANY ENVIRONMENTAL RESTORATION: IN ACCORDANCE WITH SDP 13-026 AND CEPPA 15, PETITIONER WILL BE IMPLEMENTING ENHANCEMENTS TO FOREST RESOURCES, INCLUDING REFORESTATION AND INVASIVE VEGETATION REMOVAL ON DOWNTOWN ENVIRONMENTALLY SENSITIVE AREAS. PETITIONER HAS COMPLETED THESE ACTIVITIES IN RESTORATION PHASING SITES 1 AND 2. ENVIRONMENTAL RESTORATION WILL BE PROVIDED WITHIN THE CRESCENT NEIGHBORHOOD AS APPROVED ON THE 2012 ENVIRONMENTAL RESTORATION PHASING PLAN. MODIFICATIONS IN THE 2014 PHASING PLAN UPDATE AND THE PHASING PLAN UPDATE THAT WAS SUBMITTED WITH THIS FDP AMENDMENT APPLICATION. IN ACCORDANCE WITH F 15-106, ENMRONMENTAL RESTORATION ACTIVITIES WILL BE UNDERTAKEN IN RESTORATION PHASING SITES 3, 5 & 6 ON LOTS 1, 2, 9 AND 10. SEE ALTERNATIVE COMPLIANCE RESTORATION PHASING CHART ON SHEET 2.

PROPOSED RESTRICTIONS, AGREEMENTS OR OTHER DOCUMENTS INDICATING A PLAN TO HOLD, OWN AND MAINTAIN IN PERPETUITY LAND INTENDED FOR COMMON, QUASI-PUBLIC AMENITY USE AND PUBLIC ART, BUT NOT PROPOSED TO BE IN PUBLIC OWNERSHIP:

PROPERTY WITHIN THE FOR AREA THAT IS INTENDED FOR COMMON, QUASI-PUBLIC AMENITY USE WILL BE HELD, OWNED AND MAINTAINED BY THE PROPERTY OWNER(S) SUBJECT TO SUCH MAINTENANCE RESPONSIBILITIES. POTENTIALLY BEING SHARED AMONG PROPERTY OWNERS OR ASSUMED BY A MAINTENANCE ORGANIZATION. THE COUNTY, OR OTHER ORGANIZATION. IT IS ANTICIPATED THAT THE PRIVATE STREETS, PRIVATE SIDEWALKS AND DOWNTOWN COMMUNITY COMMONS WILL BE OWNED BY THE ADJACENT PROPERTY OWNER(S) AND THAT APPROPRIATE AGREEMENTS FOR MAINTENANCE AND ACCESS WILL BE PROVIDED. AT THIS TIME IT IS ANTICIPATED THAT RECIPROCAL EASEMENT AGREEMENT(S) WILL BE ENTERED INTO BY THE VARIOUS OWNERS OF INDIVIDUAL PROPERTIES WITHIN THE FOR AREA PROVIDING FOR AMONG OTHER ITEMS, MAINTENANCE OF PRIVATE ROADWAYS, PRIVATE SIDEWALKS, LAND INTENDED FOR QUASI-PUBLIC AMENITY USE AND PUBLIC ART, AS APPLICABLE.

HOWARD COUNTY PLANNING BOARD 2-16-17 HO. CO PLAN. BD CHAIRPERSON

Cultural/ Hotel Residential* Total Development (GFA in SF) Area (SE). Area (Acre) Restaurant (SF) Office (SF) Community (SF) Rooms GEA (SF) DU GFA (SF) Demolition New Net New A-1, A-2, A-3 & B (Area 1) 264,875 49,772 322,036 350 413,000 809,808 809,808 (Blocks C 1.1 & C 1.2) 888 1,047,840 (Area 2) 282,584 6.49 40,907 0 0 50,000 1,138,747 1,138,747 (Blocks C 2.1 & C 2.2) D-1 thru D-11 904,475 20.76 185,321 1,152,964 150,000 250 150,000 882 1,040,760 2,679,045 2,679,045 (Area 3) (Blocks C 3.1 thru C 3.11) (Area 4) 90,012 37,500 0 180 212,400 . 2.07 0 249,900 **249,900** (Block C 4) Crescent Total 150,000 2,300 2,714,000 250 1.541.946 35.40 313,500 1,475,000 225.000 4,877,500 4,877,500 This FDP

DEVELOPMENT CHART* **

THE NEIGHBORHOODS

SCALE: 1'' = 1000'

*THE NON-RESIDENTIAL AND RESIDENTIAL GROSS FLOOR AREA. THE NUMBER OF RESIDENTIAL UNITS, NUMBER OF HOTEL ROOMS AND/OR THE LAND USE APPROVED FOR AN INDIVIDUAL PARCEL MAY BE REALLOCATED AMONG OTHER PARCELS WITHIN THE FDP AREA AND/OR FXCEFDED ON A SUBSEQUENT SITE DEVELOPMENT PLAN WITHOUT AMENDING THIS FDP. PROVIDED THE TOTAL NON-RESIDENTIAL AND RESIDENTIAL GROSS FLOOR AREA, THE TOTAL NUMBER OF RESIDENTIAL UNITS AND THE TOTAL NUMBER OF HOTEL ROOMS APPROVED FOR ALL PARCELS WITHIN THE FDP AREA IS NOT EXCEEDED; PROVIDED THAT EACH DEVELOPMENT AREA CONTAINS AT MINIMUM TWO USES.

**NO PROGRAM IS ANTICIPATED FOR PARCELS F, G, H & N. THESE PARCELS ARE ANTICIPATED TO PROVIDE POSSIBLE FUTURE ROAD IMPROVEMENTS AND TO POSSIBLY PROVIDE FUTURE ROAD FRONTAGE FOR EXISTING PARCELS. PARCELS L. M. P. Q. & R ARE ANTICIPATED TO PROVIDE DOWNTOWN COMMUNITY COMMONS (MULTI-USE PATH). SEE FDP CRITERIA NUMBER 6.

RECORDED AS PLAT NUMBER 24102 Z/24/17 . AMONG THE LAND RECORDS OF HOWARD COUNTY, MARYLAND

PROFESSIONAL CERTIFICATION

I HEREBY CERTIFY THAT THESE PLANS WERE PREPARED OR APPROVED BY ME, AND THAT I AM A DULY LICENSED PROFESSIONAL ENGINEER UNDER THE LAWS OF THE STATE OF MARYLAND, LICENSE NO. 14931 ,

EXPIRATION DATE: MAY 21, 2018

CRESCENT NEIGHBORHOOD PHASE I

AMENDED FINAL DEVELOPMENT PLAN

LIBER 5289 FOLIO 330. DOWNTOWN COLUMBIA CRESCENT NEIGHBORHOOD PHASE I PARCELS A-1 THRU A-3,

COLUMBIA TOWN CENTER SECTION 1

LOTS 11-C THRU 11-G & SYMPHONY WOODS RD

TAX MAP 36 GRID 1 PARCEL 527 & TAX MAP 39 GRID 1 PARCELS 452 & 399 5th ELECTION DISTRICT HOWARD COUNTY, MD

SCALE: AS SHOWN

SHEET 1 OF 9

GLWGUTSCHICK LITTLE & WEBER, P.A.

CIVIL ENGINEERS, LAND SURVEYORS, LAND PLANNERS, LANDSCAPE ARCHITECTS 3909 NATIONAL DRIVE - SUITE 250 - BURTONSVILLE OFFICE PARK

BURTONSVILLE, MARYLAND 20866 TEL: 301-421-4024 BALT: 410-880-1820 DC/VA: 301-989-2524 FAX: 301-421-4186 DATE: NOVEMBER, 2016 DRAWN BY: mit CHECK BY: MJT

GENERAL NOTES con't.

15. A MINIMUM OF 5,000 PARKING SPACES WILL BE PROVIDED WITHIN EXISTING OR PROPOSED PARKING AREAS LOCATED ON THE MERRIWEATHER POST PAVILION (MPP") PROPERTY, WITHIN THE CRESCENT NEIGHBORHOOD (VIA A PERMANENT EASEMENT RECORDED IN THE LAND RECORDS) AND WITHIN ANY PUBLIC GARAGE(S), AND ON: OTHER DOWNTOWN PROPERTIES (VIA A TEMPORARY EASEMENT RECORDED IN THE LAND RECORDS FOR HOWARD COUNTY, MARYLAND), TO SERVE MPP EVENTS. THE 5,000 PARKING SPACES SHALL BE NON-EXCLUSIVE, AND THE AVAILABILITY THEREOF SHALL BE DETERMINED BY EVALUATING NON-MPP PARKING DEMAND IN ACCORDANCE WITH THE DOWNTOWN REVITALIZATION SHARED PARKING

PRIOR TO DEVELOPMENT WITHIN THE CRESCENT NEIGHBORHOOD, THE EXISTING BASELINE OF AVAILABLE SURFACE PARKING IS AS FOLLOWS:

The product of the control of the co	
MPP ON-SITE	350
CRESCENT AREA 1	500
AREA 2	730
AREA 3	<u>2.100</u>
CRESCENT SUBTOTAL	<u>3,330</u>
TOTAL CRESCENT AND MPP ON-SITE	3,680
OTHER DOWNTOWN PROPERTIES	1.320
	5,000 TO

IF AND WHEN SUCH SURFACE SPACES ARE DISPLACED BY DEVELOPMENT ACTIVITIES OR CONSTRUCTION STAGING, PARKING MAY BE PROVIDED IN OTHER DOWNTOWN PROPERTIES, VIA THE TEMPORARY EASEMENT RECORDED IN THE LAND RECORDS FOR HOWARD COUNTY, SO AS TO MAINTAIN THE MINIMUM 5,000 TOTAL REQUIRED SPACES. SPECIFICALLY, FOR EACH SDP OR FINAL ROAD PLAN PROPOSING DISPLACEMENT OR DEMOLITION OF EXISTING MPP PARKING SPACES IN THE CRESCENT NEIGHBORHOOD, THE PETITIONER MUST SUBMIT A PARKING ANALYSIS IN ACCORDANCE WITH THE DOWNTOWN REVITALIZATION SHARED PARKING METHODOLOGY TO DEMONSTRATE WHERE THE DISPLACED SPACES WILL BE RELOCATED PURSUANT TO THE PERMANENT AND/OR TEMPORARY PARKING EASEMENT(S) REFERRED TO

AS PUBLIC AND PRIVATE PARKING SPACES ARE MADE AVAILABLE WITHIN THE CRESCENT NEIGHBORHOOD TO SERVE MPP EVENTS, THE NUMBER OF PARKING SPACES THAT WERE TEMPORARILY REQUIRED IN OTHER DOWNTOWN PROPERTIES IN ORDER TO PROVIDE THE TOTAL REQUIRED. CALCULATED IN ACCORDANCE WITH THE DOWNTOWN REVITALIZATION SHARED PARKING METHOLOGY, SHALL BE CORRESPONDINGLY REDUCED. IN ADDITION, PETITIONER MAY RECORD A CORRESPONDING RELEASE OF THE TEMPORARY EASEMENT FROM ONE OR MORE OF SUCH OTHER DOWNTOWN PROPERTIES THAT ARE NO LONGER NECESSARY TO PROVIDE THE REQUIRED TOTAL.

WHEN AT LEAST 5,000 PARKING SPACES ARE AVAILABLE WITHIN THE CRESCENT NEIGHBORHOOD TO SERVE MERRIWEATHER POST PAVILION EVENTS, CALCULATED IN ACCORDANCE WITH THE DOWNTOWN REVITALIZATION SHARED PARKING METHODOLOGY, PETITIONER MAY RECORD A FULL RELEASE OF THE TEMPORARY EASEMENT FROM ALL OF THE OTHER DOWNTOWN PROPERTIES.

AS WITH PAST PRACTICES, THE MPP OPERATOR SHALL SECURE ADDITIONAL PARKING SPACES LOCATED BOTH WITHIN AND OUTSIDE THE DOWNTOWN AREA FOR ANY EVENTS REQUIRING MORE THAN 5,000 PARKING SPACES. ANY REQUIREMENT FOR SUCH ADDITIONAL PARKING SPACES SHALL BE DETERMINED ON A CASE-BY-CASE BASIS PRIOR TO ISSUANCE OF AN EVENT PERMIT BY THE COUNTY.

16. PER SECTION 125.0.A.9g(4)(d) OF THE ZONING REGULATIONS, THE SOUTH CRESCENT PARK (17), A PRIMARY AMENITY SPACE, IS IDENTIFIED AS THE REQUIRED DOWNTOWN CRESCENT NEIGHBORHOOD SQUARE

THE TIMING FOR CONSTRUCTION OF THE FUTURE NORTH/SOUTH CONNECTOR (ROAD D) WILL BE DETERMINED BY FUTURE PLAN APPROVALS AND CONDITIONS INCLUDING TRAFFIC IMPACT ANALYSES AT THE TIME OF THE SITE DEVELOPMENT PLAN PHASE BASED UPON FINAL USES AND TRIP GENERATION.

Alternative	Compliance Environmental Enhancement Phasing Chart
Phasing Area	Trigger
1*	Completed
2*	Completed
3	Prior to issuance of use and occupancy certificate for building in Area 3
4	Prior to issuance of use and occupancy certificate for building in Area 3
5	Prior to issuance of use and occupancy certificate for building in Area 1 and 2
6	Prior to issuance of use and occupancy certificate for building in Area 1 and 2
7	Prior to issuance of use and occupancy certificate for building in Area 3
SS-S5*	Prior to issuance of use and occupancy certificate for building in Area 3

*Impacts to Sites 1 and 2 will be mitigated off-site per the approved alternative compliance.

DC Parkland (DPL)Tabulation		
Lot or Parcel Area (Ac.		
(1) (1) (1) (1) (1) (1) (1) (1) (1) (1)		
1*	2.28	
2*	4.06	
6*	0.39	
9*	1,91	
10*	6.20	
Total	14,84*	

* Lots are a part of a letter of understanding between the Howard Research and Development Corporation and the Columbia Association, Inc. for a portion of Merriweather Drive of 0.95 Ac. (F 16-106, Sheet 7 of 102) owned by CA, to be exchanged for non-environmental land in Lots 1, 2, 6, 9 and 10 (formerly, lots 1, 2, 3, 5, and 6) owned by HRD. on F 15-106, Sheet 7 of 102) on Parkland land owned, or formerly owned, by CA, are to be exchanged for nonenvironmental land in Lots 1, 2, 6, 9 and 10 owned by HRD. The net new DC Parkland (DPL) by this FDP is 14.84 Ac.-1.76 Ac. = 13.08 Ac. The net new non-environmental Parkland (DPL) by this FDP is approximately 5.9 Ac. - 1.8 Ac. = 4.1 Ac. (reference F 15-106, Sheet 7 of 102).

		Net New Amenity Spaces	Chart*	
Key	Туре	Description	Area (SF)	Area Shown (SF)
17	Primary	South Crescent Park	25,300 ¹	25,300
18	Primary	South Crescent Promenade	11,000 1	11,000
		Sub Total:	36,300 ¹	36,300
\rea 1	Secondary	Parcels A-1, A-2, A-3 & B	14,000 ²	20,000
∖rea 2	Secondary	Parcel C	14,000 ²	
\rea 3	Secondary	Parcels D-1, thru D-11	23,400 ²	
Area 4	Secondary	Parcel E	6,000 ²	
a	Secondary	Trail	3,700 ²	
b	Secondary	Trail	4,000 ²	-
С	Secondary	Multi-use Path	6,500 ²	
d	Secondary	Multi-use Path	28,800 ²	
e		Multi-use Path	13,209 ²	
		Sub Total:	113,609 ²	20,000
		Total:	149,909 ²	56,300

* See Note 3 on the Neighborhood Concept Plan. Chart does not include secondary amenity space for Crescent Neighborhood Area 7 (not included in this FDP)

1 Minimum area.

2 Potential area. Actual area to be determined at SDP stage. An amendment to this FDP will be required, at some point, to provide the secondary amenity space details

and the second	The second second	
NT Open Space Tabulation		
Lot or Parcel	Area (Ac.)	
1	2.28	
2	4.06	
6	0.39	
7	0.42	
9	1.91	
10	6.20	
11	3.72	
Total	18.98	
* * *		

NT Tabulation Notes

- 1. The amount of property added to the NT Tracking Chart shown on this FDP is 65.28 Ac. (18.98 Ac. + 50.06 Ac. - 0.95 Ac. (area of new roads shown on FDP 4-A-V) - 2.81 Ac. (area of previously subdivided property shown on FDP 4-A-V).
- 2. Of this 65.28 Ac., 18.98 Ac. is new Open Space-Credited and 46.30 Ac. is new Employment Center-Commercial.
- 3. Unless otherwise accounted for in 4 and 5 below, the 37.33 ac. shown as Lot 11B on FDP 4-A-V as credited Open Space shall be reallocated into 1.20 Ac. Employment Center-Commercial, 35.57 Ac. Open Space-Credited and 0.56 Ac. of Open Space-Non-credited.
- 4. To adjust the Open Space acreages (from 2 above) to account for the changes to FDP 4-A-V (from 3 above), the 18.98 Ac. of new Open Space-Credited is reduced by the 1.2 Ac. of existing Open Space-Credited becoming Employment Center-Commercial leaving 17.78 Ac. of net new Open Space. Further, the net new Open Space area is refined to account for non-credited uses on Open Space, by separating the 17.78 Ac. into 17.22 Ac of Open Space-Credited and 0.56Ac. Open Space-Non-credited.
- 5. To adjust the Employment Center-Commercial acreages (from 2 above) to account for the changes to FDP 4-A-V (from 3 above), the 46.30 ac. of Employment Center-Commercial is increased by 1.20 Ac of new Employment Center-Commercial becoming 47.50 Ac. Employment Center-Commercial.

Commercia	Tabulation
Parcel	Area (Ac.)
	-
A-1	1.33
A-2	1.17
A-3	1.59
В	1.99
С	6.49
D-1	2.05
D-2	3 <i>.</i> 36
D-3	1.67
D-4	2.02
D- 5	1.49
D-6	0.35
D-7	1.30
D-8	4.00
D-9	2.65
D-10	1. 76
D-11	0.11
E	2.07
F	0.04
G	0.01
Н	0.28
L	0.16
M-1	0.65
N-1	3.36
Р	0.15
Q	0.03
R	0.15
Roads	9.83
Total	50.06

NT Employment Center

Commorrial Tabulation

OWNER AND PETITIONER

THE HOWARD RESEARCH AND DEVELOPMENT CORPORATION CRESCENT AREA 1-A HOLDINGS, LLC CRESCENT AREA 1-B HOLDINGS, LLC CRESCENT AREA 1 PARKING DECK 1, LLC 10480 LITTLE PATUXENT PARKWAY, FOURTH FLOOR COLUMBIA. MARYLAND 21044 ATTN: BILL ROWE 410-964-4987

> DOWNTOWN COLUMBIA CRESCENT NEIGHBORHOOD PHASE I

AMENDED FINAL DEVELOPMENT PLAN LIBER 5289 FOLIO 330,

DOWNTOWN COLUMBIA CRESCENT NEIGHBORHOOD PHASE I PARCELS A-1 THRU A-3, COLUMBIA TOWN CENTER SECTION 1

LOTS 11-C THRU 11-G & SYMPHONY WOODS RD

TAX MAP 36 GRID 1 PARCEL 527 & TAX MAP 39 GRID 1 PARCELS 452 & 399 5th ELECTION DISTRICT HOWARD COUNTY, MD

SCALE: AS SHOWN

SHEET 2 OF 9

GLWGUTSCHICK LITTLE &WEBER, PA

CIVIL ENGINEERS, LAND SURVEYORS, LAND PLANNERS, LANDSCAPE ARCHITECTS 3909 NATIONAL DRIVE - SUITE 250 - BURTONSVILLE OFFICE PARK

BURTONSVILLE, MARYLAND 20866
TEL: 301-421-4024 BALT: 410-880-1820 DC/VA: 301-989-2524 FAX: 301-421-4186 CHECK BY: MJT DRAWN BY: mft DATE: NOVEMBER, 2016

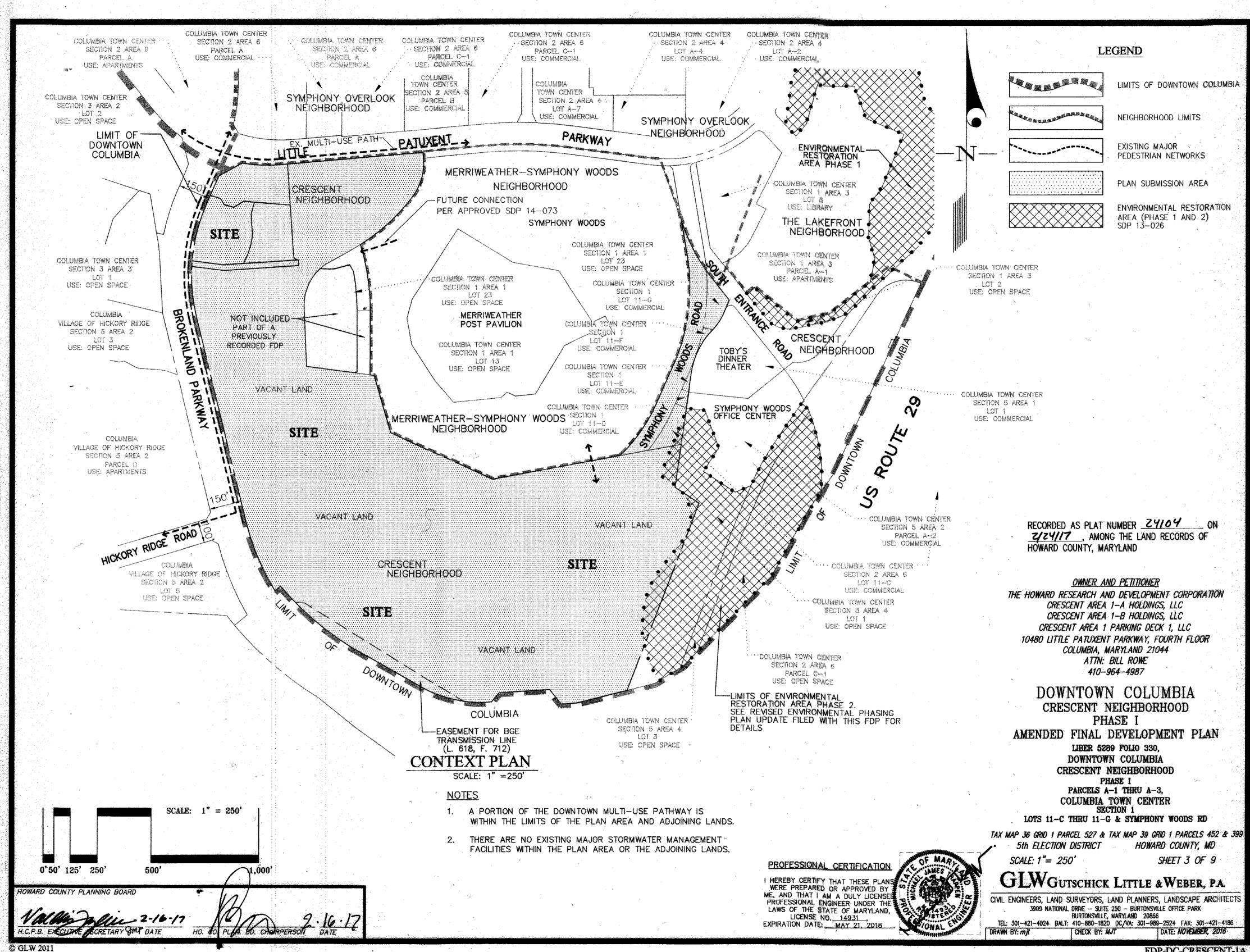
Additionally, for non-credited uses of 0.81 ac. (Merriweather Symphony Woods Neighborhood Lot 1 and Parcel A as shown

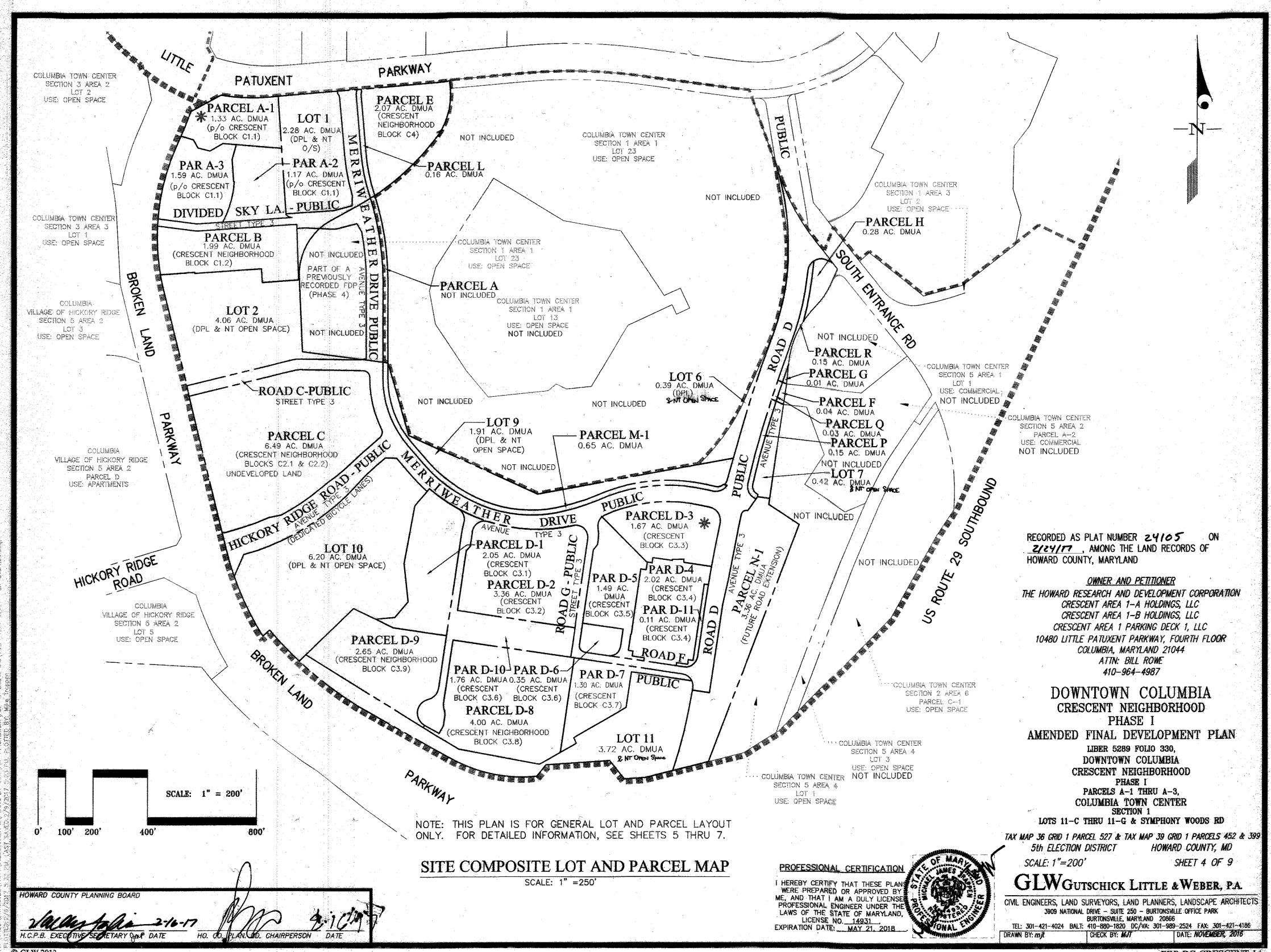
> RECORDED AS PLAT NUMBER 24103 2/24/17 AMONG THE LAND RECORDS OF HOWARD COUNTY, MARYLAND

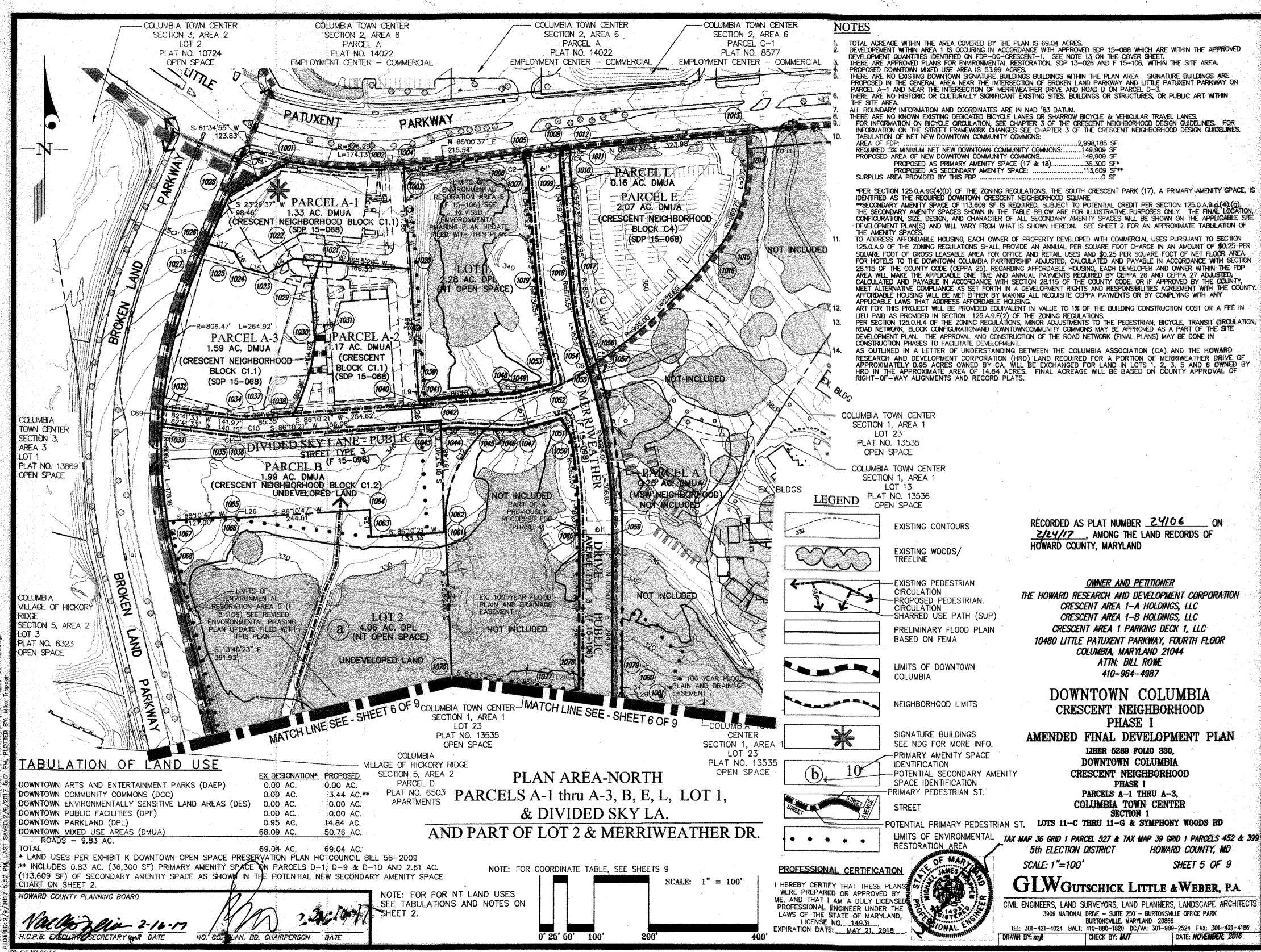
PROFESSIONAL CERTIFICATION

I HEREBY CERTIFY THAT THESE PLANS WERE PREPARED OR APPROVED BY ME, AND THAT I AM A DULY LICENSE PROFESSIONAL ENGINEER UNDER THE LAWS OF THE STATE OF MARYLAND, LICENSE NO. 14931 .
EXPIRATION DATE: MAY 21, 2018

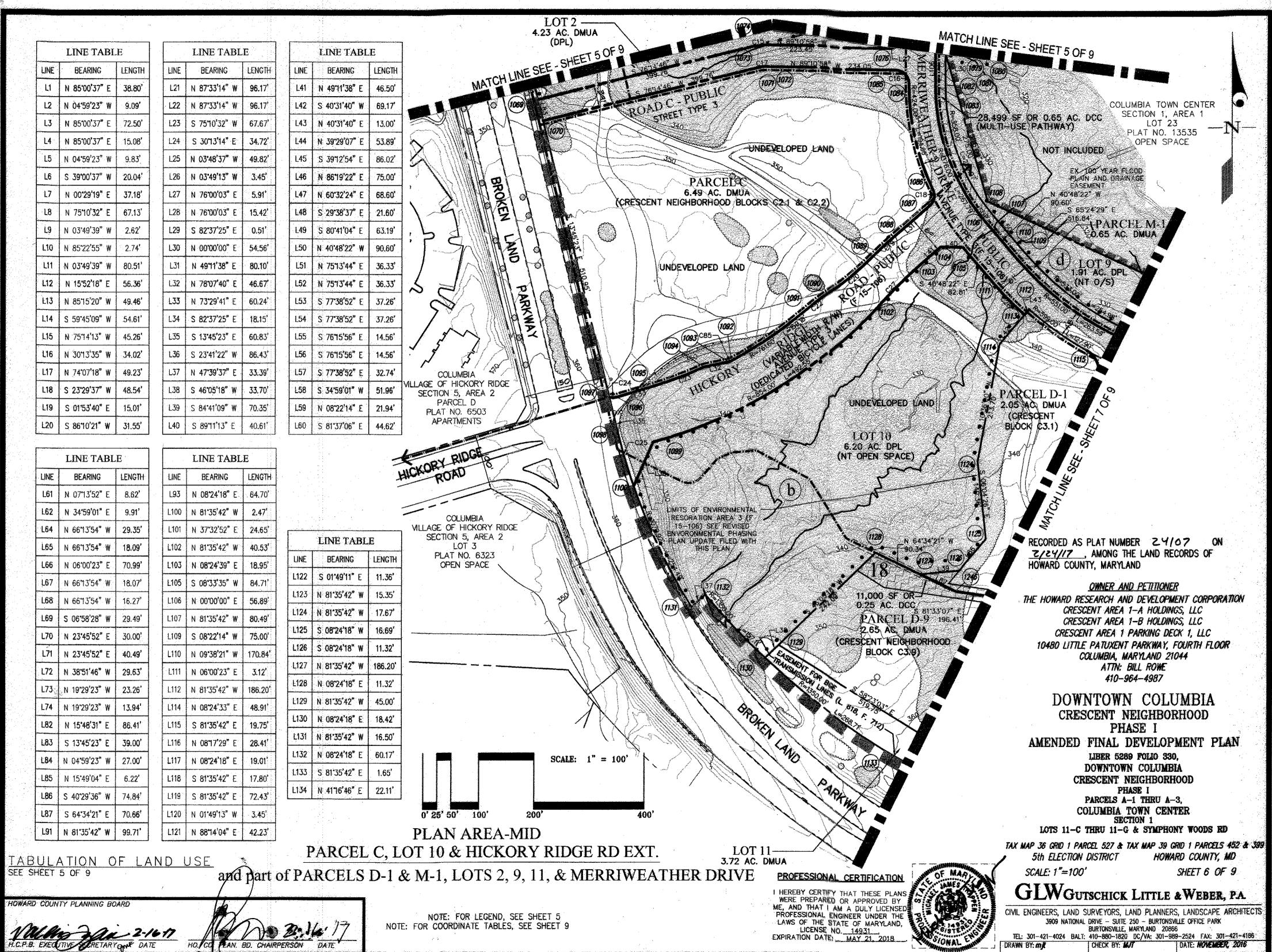
HOWARD COUNTY PLANNING BOARD



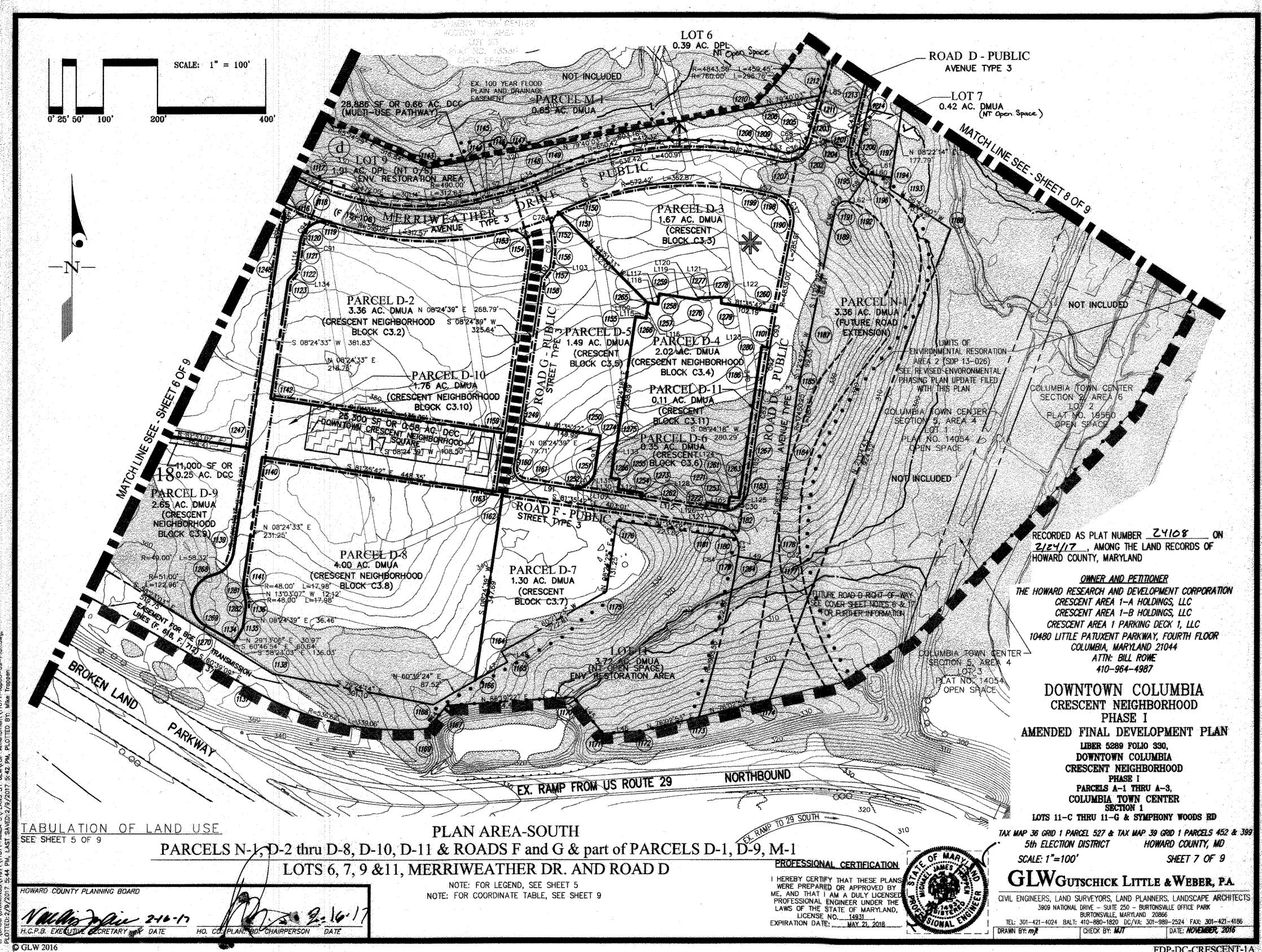


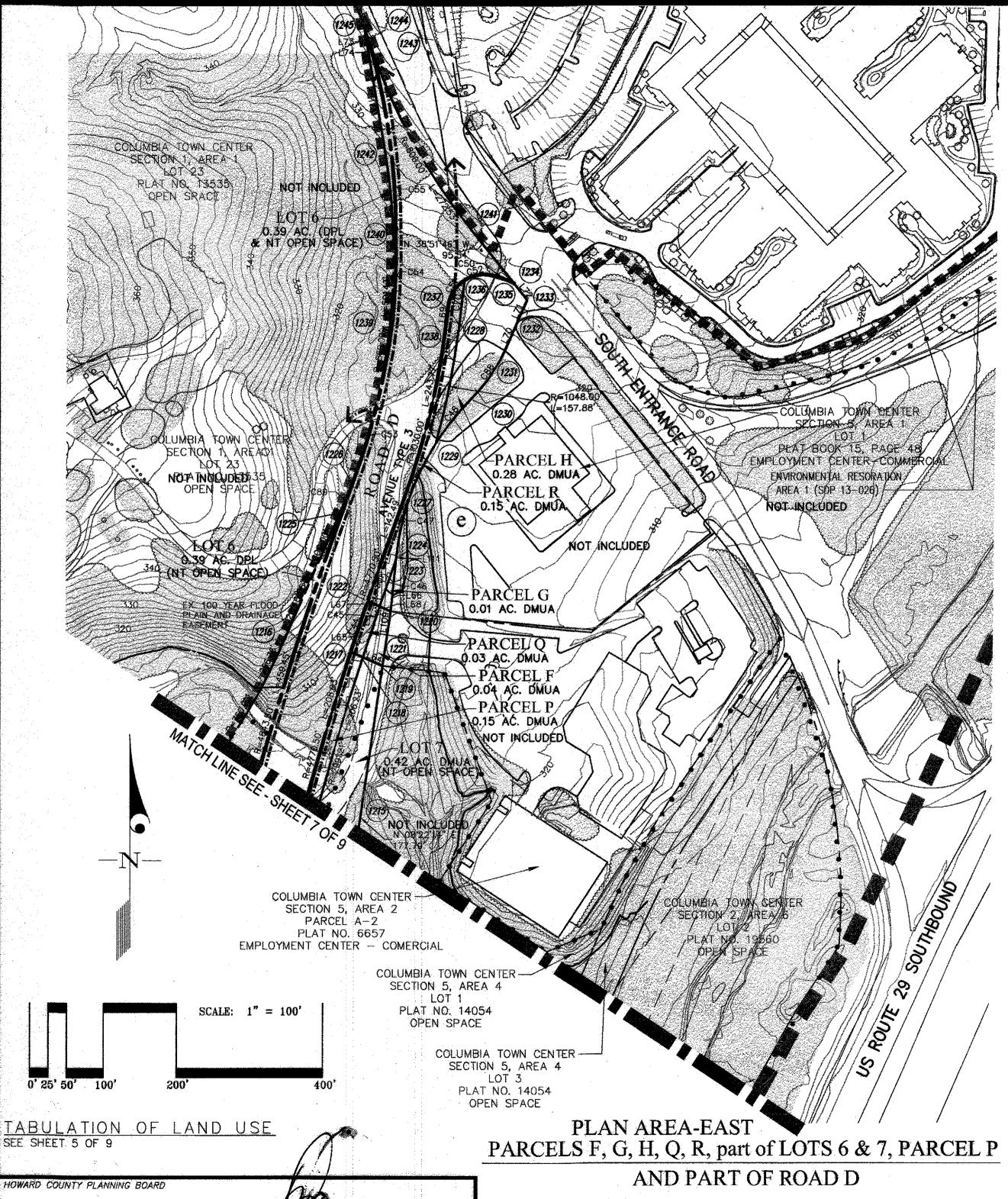


FDP-DC-CRESCENT-IA



a a a





CURVE TABULATION		
CURVE	RADIUS	LENGTH
ĈI	19.00°	3.44'
C2	21.00'	16.26'
C3	34.00'	19.63
Ç4	16.00'	9.24
C5	1,042.00	8.13'
C6	1,024.00	12.92'
Ç7	905.00	18.68'
C8	22.00'	4.22'
C9	24.00'	25.57'
C10	62.00	12.05'
C11	88.00'	17.10'
C12	225.00	198.26
C13	89.00'	26.83
C14	806.47	55.17'
C15	101.00'	25.69'
C16	24.00	37.36
C17	62.00'	15.77
C18	24.00'	31.62'
C19	841.00'	51.41
C50	804.98	117.38'

	VE TABUL	1
CURVE	RADIUS	LENGTH
C22	801.00'	48.75
C23	758.00'	104.12
C24	34.00	15.46
C25	1,070.92	91,56
C27	772.00	97.69
C28	612.00'	82.57
C29	44.04*	43.73
C30	44.00'	69.00
C31	44.04'	24.65
C32	2,436.01	27.76
C33	539.00'	86.53
C34	521.00'	83.64
C35	50.26	52.91
C36	31.00*	29.77
C37	49.00'	76.81
C38	4,766.00	47.47
C39	19.00	31.08
C40	31.00'	43.70
C41	49.00'	69.08
C42	3,554.66'	109.16

CUF	RVE TABULA	TION
CURVE	RADIUS	LENGTH
C43	3,572.66	109.97
C44	4,770.50'	72.62
C45	4,752.50	72.63
C46	4,752.50'	67.82
C47	355.63'	164-21
C48	355.63'	77.45
C50	177.00'	30.12'
C51	49.00'	43.41'
C52	49.00'	39.94
C53	957.00	226.50
C54	955.50'	119.47
C55	954.50	260.32
C56	44.00*	59.83
C64	44.00	85.18
C68	36.00'	16.57
C69	806.47	26.05
C70	6,034,789.89	67.42
C71	213.00	32.53
C74	125.00'	40.82
C77	39.00'	61.26

CUR	CURVE TABULATION		
CURVE	RADIUS	LENGTH	
C78	44.26'	55.86'	
083	17,513.25	121.86	
C84	1,965.50'	9.02	
C8 5	14.00'	3.96′	
C87	24.00'	37.70	
088	230.00'	85.00'	
C89	860.00'	501.43	
C91	175.00	7.71'	
C92	4,835.00	285.91	
C93	4,835.00	285.91	
C94	44.00	74.44	

RECORDED AS PLAT NUMBER 24/09 Z/ZY//Z , AMONG THE LAND RECORDS OF HOWARD COUNTY, MARYLAND

OWNER AND PETITIONER THE HOWARD RESEARCH AND DEVELOPMENT CORPORATION CRESCENT AREA 1-A HOLDINGS, LLC CRESCENT AREA 1-B HOLDINGS, LLC CRESCENT AREA 1 PARKING DECK 1, LLC 10480 LITTLE PATUXENT PARKWAY, FOURTH FLOOR COLUMBIA, MARYLAND 21044 ATTN: BILL ROWE

410-964-4987

DOWNTOWN COLUMBIA CRESCENT NEIGHBORHOOD

AMENDED FINAL DEVELOPMENT PLAN

PHASE I

LIBER 5289 FOLIO 330, DOWNTOWN COLUMBIA CRESCENT NEIGHBORHOOD PHASE I

PARCELS A-1 THRU A-3, COLUMBIA TOWN CENTER SECTION 1

LOTS 11-C THRU 11-G & SYMPHONY WOODS RD

TAX MAP 36 GRID 1 PARCEL 527 & TAX MAP 39 GRID 1 PARCELS 452 & 399 5th ELECTION DISTRICT HOWARD COUNTY, MD

SCALE: 1"=100"

SHEET 8 OF 9

GLWGUTSCHICK LITTLE & WEBER, P.A.

CIVIL ENGINEERS, LAND SURVEYORS, LAND PLANNERS, LANDSCAPE ARCHITECTS
3909 NATIONAL DRIVE - SUITE 250 - BURTONSVILLE OFFICE PARK

BURTONSVILLE, MARYLAND 20866
TEL: 301-421-4024 BALT: 410-880-1820 DC/VA: 301-989-2524 FAX: 301-421-4186 CHECK BY: WAT DATE: NOVEMBER, 2016

PROFESSIONAL CERTIFICATION I HEREBY CERTIFY THAT THESE PLANS WERE PREPARED OR APPROVED BY ME, AND THAT I AM A DULY LICENSED PROFESSIONAL ENGINEER UNDER THE LAWS OF THE STATE OF MARYLAND, LICENSE NO. 14931 , EXPIRATION DATE: MAY 21, 2018

NOTE: FOR LEGEND, SEE SHEET 5 NOTE: FOR COORDINATE TABLES, SEE SHEET 9

CRETARY ON DATE HO. O. PLAN. BD. CHAIRPERSON

<u> </u>						. <u>i. j</u>
	COORDINATE FOR ALL SI				COORDINATE FOR ALL SH	
	NORTHING	EASTING			NORTHING	EASTING
1001	562,569.0776	1,350,166.5950		1021	562,388.8712	1,350,223.1500
1002	562,561.8473	1,350,340.0910	-	1022	562,392.9623	1,350,173.8590
1003	562,562.5580	1,350,376.5670		1023	562,365.4509	1,350,126.6800
1004	562,565.2218	1,350,378.7420		1024	562,376,9845	1,350,082.9120
1005	562,583.9684	1,350,593.4610		1025	562,406.3810	1,350,065.7850
1006	562,574.9112	1,350,594.2520		1026	562,419.8500	1,350,018.4340
1007	562,560.8013	1,350,601.4960		1027	562,375.3307	1,349,999.0820
1008	562, 590.2745	1,350,665.6890		1028	562,510.1450	1,350,057.6830
1009	562,571.3045	1,350,661.8110		1029	562,334.6600	1,350,207.7370
1010	562,572.8701	1,350,679.7430		1030	562,254.3294	1,350,213.1110
1011	562,581.7972	1,350,681.5680		1031	562,254.1085	1,350,215.8460
1012	562,591.5863	1,350,680.7130		1032	562,119.5299	1,349,934.9090
1013	562,619.7652	1,351,003.4680		1033	562,093.5353	1,349,933.2060
1014	562,592.8676	1,351,005.8160		1034	562,101.4719	1,350,075.7250
1015	562,406.0567	1,350,948.6660		1035	562,075.6831	1,350,072.4180
1016	562,390.4849	1,350,936.0510		1036	562,075.1646	1,350,089.4860
1017	562,356.7425	1,350,698.6130		1037	562,101.1066	1,350,087.7500
1018	562,355.1769	1,350,680.6810		1038	562,106.8043	1,350,172.9130
1019	562, 349.8713	1,350,619.9120		1039	562,137.3663	1,350,405.0140
1020	562,375.0971	1,350,389.1090		1040	562,134.7532	1,350,405.1890
			r	` 		is w

	NORTHING	EASTING
1041	562,123.8016	1,350,426.969
1042	562,098.9333	1,350,444.753
1043	562,083.9330	1,350,445.250
1044	562,086.0389	1,350,476.727
1045	562,083.8527	1,350,527.907
1046	562,081.9344	1,350,572.8140
1047	562,084.8157	1,350,599.3830
1048	562,148.9595	1,350,578.297
1049	562,149.6427	1,350,582.457
1050	562,072.1240	1,350,682.276
1051	562,102.1288	1,350,664.798
1052	562,166.8191	1,350,647.355
1053	562,204.0019	1,350,647.672
1054	562,206.4051	1,350,710.7870
1055	562,194.0833	1,350,714.6790
1056	562,211.9348	1,350,727.917
1057	562,204.1890	1,350,730.384
1059	561,891.8272	1,350,760.305
1060	561,891.8272	1,350,699.305
1061	561,896.5565	1,350,451.4470

	NORTHING	EASTING
1062	561,906.8803	1,350,453.684
1063	561,887.6562	1,350,318.416
1064	561,937.3656	1,350,315.106
1065	561,924.5130	1,350,070.808
1066	561,921.0677	1,350,071.038
1067	561,916.0510	1,349,944.08
1068	561,862.0602	1,349,955.36
1069	561,510.5150	1,350,041.42
1070	561,472.6337	1,350,050.69
1071	561,567.6775	1,350,438.99
1072	561,569.4490	1,350,454.61
1073	561,605.5592	1,350,429.72
1074	561,608.4450	1,350,455.17
1075	561,635.0172	1,350,465.50
1076	561,605.2582	1,350,678.60
1077	561,606.6874	1,350,684.33
1078	561,610.4187	1,350,699.30
1079	561,596.8529	1,350,760.30
1080	561,594.4572	1,350,778.81
1081	561,594.5227	1,350,778.30

EASTING

1,352,206.8050

1,352,245.6590

1,352,245.9860

1,352,168.6560

1,352,186.4270

1,352,254.7880

1,352,330.4802

1,352,299,6000

1,352,347.9280

1,352,395.6180

1,352,407.7080

1,352,424.0230

1,352,405.4350

1,352,377.0400

1,352,338.6660

1,352,316.1920

1,352,312.6110

1,352,240.1240

1,352,244.7300

1,352,345.4900

	NORTHING	EASTING
1082	561,539.9614	1,350,778.3050
1083	561,539.9614	1,350,760.3050
1084	561,539.9614	1,350,712.3050
1085	561,566.1110	1,350 ,68 8.6470
1086	561,352.0654	1,350,756.2110
1087	561,323.2636	1,350,750.3800
1088	561,270.9185	1,350,689,7510
1089	561,236.1552	1,350,651.8870
1090	561,160.5939	1,350,562.2020
1091	561,130.4759	1,350,523.8770
1092	561,041.6638	1,350,392.1250
1093	561,040.3175	1,350,388.4200
1094	561,030.7157	1,350,342.7460
1095	560,994.3803	1,350,245.2550
1096	560,977.2656	1,350,187.4970
1097	560,976.3352	1,350,172.2000
1098	560,917.2514	1,350,186.6640
1099	560,896.3557	1,350,251.1201
1100	560,817.2061	1,350,216.3931
1101	560,785.3338	1,351,952.9588

	COORDINATE FOR ALL SI	TABLE HEETS			
	NORTHING	EASTING			
1102	561,150,3296	1,350,665.1110		1122	
. 1103	561,218.6694	1,350,734.8210		1123	ļ
1104	561,249,0545	1,350,770.0150		1124	
1105	561,248.4782	1,350,810.6220		1125	
1106	561,294.2445	1,350,851.7010		1126	1
1107	561,306.0075	1,350,865.3260		1127	
1108	561,330,4435	1,350,855.7630		1128	
1109	561,237,4287	1,350,924.5340		1129	
1110	561,225.6657	1,350,910.9100		1130	
1111	561,185,8009	1,350,864.7360		1131	
1112	561,137,0117	1,350,931.1890		1132	
1113	561,127,1278	1,350,922.7390		1133	
1114	561,074.5526	1,350,877.7920		1134	
1115	561,063,1211	1,351,035.2891		1135	
1116	561,011,7491	1,351,055.8313		1136	
1117	561,090,8088	1,351,130.1700	A de de de la companya de la company	1137	
1118	561,074,0942	1,351,123.4900	year on the contract of the co	1138	
1119	561,015,6256	1,351,144.2236		1139	
1120	560,982.0915	1,351,087.5244	V-Portugues Agents	1140	
1121	560,974,4958	1,351,086.2301	Paramorania de la constanta de	1141	
	200000000				

COORDINATE TABLE FOR ALL SHEETS

EASTING

1,351,716.4229

1,351,896.8042

1,351,894.6213

1,351,726.4372

1,351,724.7792

1,351,925.5929

1,350,928.5987

1,350,913.6194

1,351,835.1341

1,351,718.0771

1,351,668.7246

1,351,670.3528

1,351,820.9195

1,351,820.8100

1,351,863.0178

1,351,863.3785

1,351,937.7739

1,350,983.5365

560,267,7474 1,350,908.5603

560,502.2909 1,351,836.7883

NORTHING

560,508.6350

560,510,2955

560,403,1802

560,868,0346

560,839,5596

560,607,7115

560,370,5589

560,275,9658

560,491.0949

560,519,8310

560,606,5639

560,606,3234

560,873,2859

560,876,7300

560,878,0311

560,866,6755

560,707.5775

560,339,1238

HEETS			FOR ALL SI	EETS .
EASTING			NORTHING	EASTING
1,351,079.0769		1142	560,693.0800	1,351,032.4975
1,351,064.4901		1143	561,115.3589	1,351,325.7230
1,350,838.4810		11 44	561,072.7001	1,351,425.6780
1,350,853.3343		1145	561,055.2950	1,351,430.2670
1,350,804.7380		1146	561,081.9633	1,351,460.8090
1,350,734.6930		1147	561,064.5581	1,351,465.3980
1,350,653.1030		1148	561,109.6733	1,351,539.6270
1,350,478.6960		1149	561,093.2256	1,351,546.9400
1,350,454.4170		1150	561,038.3996	1,351,571.3140
1,350,321.3630		1151	561,032.5071	1,351,562.7714
1,350,346.0470		1152	560,991.4488	1,351,548.4378
1,350,667.7630		1153	561,000.9717	1,351,457.7483
1,350,966.5458		1154	560,951.5809	1,351,510.8076
1,350,981.6630		1155	560,842.4465	1,351,705.2410
1,350,986.9960		1156	560,950.8172	1,351,549.1073
1,350,997.4170		1157	560,932.0704	1,351,546.3355
1,351,037.1460		1158	560,912.5303	1,351,531.3158
1,350,964.4774		1159	560,629.4453	1,351,463.1765
1,351,016.6314		1160	560,567.7802	1,351,480.3413
1,350,982.8126		1161	560,540.5275	1,351,500.5752
	EASTING 1,351,079.0769 1,351,064.4901 1,350,838.4810 1,350,853.3343 1,350,804.7380 1,350,653.1030 1,350,478.6960 1,350,454.4170 1,350,321.3630 1,350,346.0470 1,350,966.5458 1,350,966.5458 1,350,986.9960 1,350,997.4170 1,351,037.1460 1,350,964.4774 1,351,016.6314	EASTING 1,351,079.0769 1,351,064.4901 1,350,838.4810 1,350,853.3343 1,350,804.7380 1,350,734.6930 1,350,478.6960 1,350,454.4170 1,350,346.0470 1,350,346.0470 1,350,966.5458 1,350,981.6630 1,350,986.9960 1,350,997.4170 1,351,037.1460 1,350,964.4774 1,351,016.6314	EASTING 1,351,079.0769 1,351,064.4901 1,350,838.4810 1,350,853.3343 1,350,853.3343 1,350,734.6930 1,350,478.6960 1,350,478.6960 1,350,321.3630 1,350,321.3630 1,350,346.0470 1,350,3667.7630 1,350,966.5458 1,350,981.6630 1,350,981.6630 1,350,997.4170 1,351,037.1460 1,351,037.1460 1,351,016.6314 1160	EASTING NORTHING 1,351,079.0769 1142 560,693.0800 1,351,064.4901 1143 561,115.3589 1,350,838.4810 1144 561,072.7001 1,350,853.3343 1145 561,055.2950 1,350,804.7380 1146 561,081.9633 1,350,734.6930 1147 561,064.5581 1,350,478.6960 1149 561,093.2256 1,350,454.4170 1150 561,038.3996 1,350,321.3630 1151 561,032.5071 1,350,346.0470 1152 560,991.4488 1,350,966.5458 1154 560,991.4488 1,350,986.9960 1155 560,842.4465 1,350,997.4170 1157 560,950.8172 1,351,037.1460 1158 560,912.5303 1,351,016.6314 1160 560,567.7802

COORDINATE TABLE

	COORDINATE	TABLE
	FOR ALL SH	
	NORTHING	EASTING
1162	560,520.2157	1,351,460.1671
1163	5 60,522.1159	1,351,447.3072
1164	560,228.7765	1,351,458.3600
1165	560,210.0063	1,351,469.0410
1166	560,176.2679	1,351,409.3113
1167	560,131.1441	1,351,357.3890
1168	560,133.2244	1,351,333.1080
1169	560,089.5558	1,351,323.1240
1170	560,146.1776	1,351,591.3160
1171	560,079.5310	1,351,645.7010
1172	560,084.3409	1,351,720.5460
1173	560,109.7460	1,351,822.8070
1174	560,142.0812	1,351,952.9620
1175	560,338.9768	1,351,652.0048
1176	560,468.8184	1,351,671.1939
1177	560,392.9510	1,351,956.9815
1178	560,420.4053	1,351,961.1100
1179	560,412.0794	1,351,896.0649
1180	560,436.1331	1,351,892.4072

560,461.3087 1,351,858.8485

TABULATION OF LAND USE

	COORDINATE FOR ALL SI			COORDINATE FOR ALL SI	
	NORTHING	EASTING		NORTHING	EASTING
1182	560,486.9711	1,351,863.0442	1202	561,145.4584	1,352,026.5
1183	560,523.9496	1,351,912.9852	1203	561,163.2101	1,352,020.6
1184	560,598.4344	1,351,987.9060	1204	561,148.8413	1,352,012.6
1185	560,715.5574	1,352,005.5580	1205	561,150.2251	1,352,007.0
1186	560,728.2069	1,351,943.7640	1206	561,142.7349	1,351,979.3
1187	560,812.6213	1,352,027.5940	1207	561,125.1516	1,351,975.5
1188	561,004.7352	1,352,285.4630	1208	561,133.1220	1,351,9 39 .1
1189	560,994.7895	1,352,063.1610	1209	-561,150.7053	1,351,942.9
1190	561,009.3180	1,351,995.7080	1210	561,223.5418	1,351,919.1
1191	561,041.1476	1,352,073.3950	1211	561,246.3496	1,352,044.2
1192	561,055.1799	1,352,097.3140	1212	561,252.3335	1,352,045.8
1193	561,077.6612	1,352,173.7370	1213	561,260.8804	1,352,123.9
1194	561,099.3669	1,352,176.9310	1214	561,256.0874	1,352,141.2
1195	561,097.7483	1,352,127.1030	1215	561,275.2672	1,352,202.8
1196	561,105.8710	1,352,132.7870	1216	561,465.2261	1,352,088.0
1197	561,114.4267	1,352,133.8730	1217	561,460.8909	1,352,183.8
1198	561,067.5078	1,351,958.2900	1218	561,453.5985	1,352,200.4
1199	561,074.5109	1,351,926.3110	1219	561,441.7706	1,352,227.3
1200	561,150.0554	1,352,115.3100	1220	561,515.9676	1,352,238.2
1201	561,154.0645	1,352,097.7630	1221	561,522.5252	1,352,223.3

,				
ABLE ETS			COORDINATE FOR ALL SH	
EASTING			NORTHING	EA:
1,352,026.5400		1222	561,529.8072	1,352,
1,352,020.6630		1223	561,586.5687	1,352,
1,352,012.6990		1224	561,589.6707	1,352,
1,352,007.0370		1225	561,648.2626	1,352,
1,351,979.3930		1226	561,689.5795	1,352,
1,351,975.5420		1227	561,663.9730	1,352,2
1,351,9 39 .1470		1228	561,898.0192	1,352,
1,351,942.9970		1229	561,743.3387	1,352,
1,351,919.1020	··‡	1230	561,803.6612	1,352,
1,352,044.2020		1231	561,873.4374	1,352,
1,352,045.8970		.1232	561,900.8956	1,352,
1,352,123.9030		1233	561,937.9491	1,352,4
1,352,141.2530		1234	561,961.0168	1,352,
1,352,202.8140		1235	561,970.9635	1,352,
1,352,088.0480		1236	561,964.9400	1,352,
1,3 52,18<i>3</i>.8 970		1237	561,929.4591	1,352,
1,352,200.4560		1238	561,900.1856	1,352,
1,352,227.3130		1239	561,908.8028	1,352,
1,352,238.2310		1240	562,028.3778	1,352,
1,352,223,3400		1241	562,035.4060	1,352,
	-			

	COORDINATE FOR ALL SI		
	NORTHING	EASTING	
1242	562,138.8650	1,352,229.4600	1262
1243	562,272.2246	1,352,213.2650	1263
1244	562,285.3704	1,352,208.6130	1264
1245	562,307.2931	1,352,200.8540	1265
1246	560,631.1382	1,350,798.5113	1266
1247	560,602.2832	1,350,992.7925	1267
1248	560,980.0530	1,351,048.6386	1268
1249	560,646.6330	1,351,492.0004	1269
1250	560,624.6946	1,351,640.3772	1270
1251	560,560.6918	1,351,630.9205	1271
1252	560,527.8112	1,351,586.6388	1272
1253	560,496.3660	1,351,876.8876	-1273
1254	560,526.4085	1,351,673.5604	1274
1255	560,544.6274	1,351,676.2524	1275
1256	560,547.0391	1,351,659.9296	1276
1257	560,867.6742	1,351,728.8764	1277
1258	560,865.0725	1,351,746.4846	1278
1259	560,883.8736	1,351,749.2626	1279
1260	560,851.7382	1,351,964.4741	1280
1261	560,512.8778	1,351,879.3273	1281

	NORTHING	EASTING
1282	560,327.3210	1,350,986.2726

COORDINATE TABLE

RECORDED AS PLAT NUMBER 24110 Z/24/17 , AMONG THE LAND RECORDS OF HOWARD COUNTY, MARYLAND

OWNER AND PETITIONER

THE HOWARD RESEARCH AND DEVELOPMENT CORPORATION CRESCENT AREA 1-A HOLDINGS, LLC CRESCENT AREA 1-B HOLDINGS, LLC CRESCENT AREA 1 PARKING DECK 1, LLC 10480 LITTLE PATUXENT PARKWAY, FOURTH FLOOR COLUMBIA, MARYLAND 21044 ATTN: BILL ROWE 410-964-4987

> DOWNTOWN COLUMBIA CRESCENT NEIGHBORHOOD PHASE I

AMENDED FINAL DEVELOPMENT PLAN

LIBER 5289 FOLIO 330, DOWNTOWN COLUMBIA CRESCENT NEIGHBORHOOD PHASE I PARCELS A-1 THRU A-3,

COLUMBIA TOWN CENTER SECTION 1

LOTS 11-C THRU 11-G & SYMPHONY WOODS RD

TAX MAP 36 GRID 1 PARCEL 527 & TAX MAP 39 GRID 1 PARCELS 452 & 399 5th ELECTION DISTRICT HOWARD COUNTY, MD

SCALE: 1"=100'

SHEET 9 OF 9

PROFESSIONAL CERTIFICATION

I HEREBY CERTIFY THAT THESE PLANS
WERE PREPARED OR APPROVED BY
ME, AND THAT I AM A DULY LICENSED
PROFESSIONAL ENGINEER UNDER THE
LAWS OF THE STATE OF MARYLAND,
LICENSE NO. 14931
EXPIRATION DATE: MAY 21, 2018

GLWGUTSCHICK LITTLE & WEBER, PA

CIVIL ENGINEERS, LAND SURVEYORS, LAND PLANNERS, LANDSCAPE ARCHITECTS

3909 NATIONAL DRIVE - SUITE 250 - BURTONSVILLE OFFICE PARK BURTONSVILLE, MARYLAND 20866 TEL: 301-421-4024 BALT: 410-880-1820 DC/VA: 301-989-2524 FAX: 301-421-4186 DATE: NOVEMBER, 2016 CHECK BY: MJT

SEE SHEET 4 OF 7

HOWARD COUNTY PLANNING BOARD