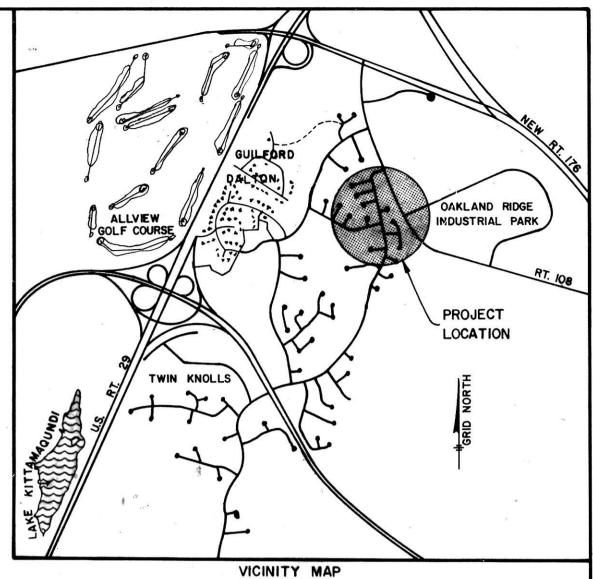
	<u>6</u>	
	• •	*
	а ас	
NORTH		SHEET 30F4 NETHERSTONE CI E S OAKLAND RIDGE NETHERSTONE CI E S OAKLAND RIDGE INDUSTRIAL PARK INDUSTRIAL 2/65
<b>8</b> 8 8		RY WELL CT.
	DIAMON DEACH DR.	BUDGETPOS CT BUDGETPOS CT BR NTON ET RED BR ANCH
· · · · · · · · · · · · · · · · · · ·	and the second s	LOG CHAIN ROAD
		THUNDER HILL SECTION I AREA 3
		SCARECROW CT. SCARECROW CT. VOOD STOVE
	• * 3	SHEET 4 0
	•	ASTY
	u	经公司运行政问题:
	n T	<u>Oct. 6</u>
REPARED AS TO SHEETS I TO 4 N ACCORDANCE WITH THE ZONING REGULATIONS OF HOWARD COUNTY		BOARD OF COUNTY COMM. B.C.C. CASE 412 RESOLUTION APPROVED AUGUST 10, 1965
DOPTED MAY 16, 1961 AND AS MENDED MAY 27, 1965		HOWARD COUNTY PLANNING BOARD
LAND SURVEYOR'S SIGNATURE	and the second of the second o	H.C.P.B. EXECUTIVE SEC. DATE H.C.P.B. CHAIRMAN DATE



SCALE: 1"=2000'

# NOTE: This Plan has been amended to reflect adjustment in open space lots.

ĵ.

This Amended Plat is intended to super-sede Final Development Plan Phase 44 recorded among the Land Records of Howard County in Plat Book 16 Folio 1

NUMBER OF AT BOX NO. 16 FOLIO 154 6 40 69 ANTONIA TOTOL AAND SEPTEMBER OF MOMAND GUILTS MR.

-

.

.

10/8/69

.

## VILLAGE OF OAKLAND MILLS THUNDER HILL SECTION I AREA I PETITIONER AND OWNER

RESEARCH AND DEVELOPMENT CORPORATION THE HOW ARD THE VILLAGE OF CROSS KEYS BALTIMORE , MARYLAND 21210

COLUMBIA AMENDED DEVELOPMENT PLAN PHASE FORTY-FOUR-A FINAL 6<sup>™</sup> ELECTION DISTRICT HOWARD COUNTY, MD.

SCALE I"=400' AUGUST 1969 SHEET I OF 4

FDP 44A DRAWN BY: G.J.J. 1 of 4 CHECKED BY: H.R.M.

.

#### FINAL DEVELOPMENT PLAN CRITERIA - PHASE 44-A

The Area included within this Final Development Plan Phase is Applicable to Section 1, Area 1, of the Village of Oakland Mills

- PUBLIC STREETS AND ROADS Section 17.031 A (1): To be shown on subdivision plats, if required by the Howard County Planning Board.
- PUBLIC RIGHTS-OF-WAY Section 17.031 A (2): To be shown on subdivision plats, if required by the Howard County Planning Board.
- MAJOR UTILITY RIGHTS-OF-WAY Section 17.031 A (3): To be shown on subdivision plats, if required by the Howard County Planning Board.
- DRAINAGE FACILITIES Section 17.031 A (4):

1.

2.

3.

4.

5.

6.

2

- To be shown on subdivision plats, if required by the Howard County Planning Board.
- RECREATIONAL, SCHOOL, PARK AND OTHER COMMUNITY USES Section 17.031 B: To be shown on the Final Development Plan, if required by the Howard County Planning Board.

### PERMITTED GENERAL LOCATION OF ALL BUILDINGS AND STRUCTURES -Section 17,031 D:

The term "structure", as used in this Final Development Plan Phase does not include walks, shrubbery, trees, ornamental landscaping, excavations or fill, fencing not exceeding 6' in height, or other similar minor structures upon which no restriction as to location is imposed. Determination of the specific character of "similar minor structures" and setbacks applicable thereto will be made by the Howard County Planning Board. Fences constructed on any lot within this Final Development Plan, if located within setback areas adjacent to public streets, roads, or highways upon which construction of structures is prohibited, shall not exceed three (3) feet in height if solid or closed nor five (5) feet in height if open, except in accordance with a site development plan approved by the Howard County Planning Board .

#### SINGLE FAMILY LOW AND/OR MEDIUM DENSITY

No structure shall be located upon lots devoted to single family low and/or medium density land use within 20 feet of any 50' street right-of-way nor within 30' feet of any 60' or greater street right-of-way, nor within (5) feet of any property line not a right-of-way for a public street, road, or highway, except where house site plans are approved, by the Howard Courty Planning Board, reducing the 5' side yard, no part of the building structure shall protrude over the adjoining lot, and a maintenance agreement for the side of the building must be included in the deed. However, structures may be constructed at any location within such setback areas if such construction is in accordance with a site development plan approved by the Howard County Planning Board. Spacing between single family detached dwelling units shall be 15' or greater.

#### OPEN SPACE LAND USE AREAS

No structure within Open Space Land Use Areas shall be located with thirty (30) feet of the right-of-way of any public street, road, or highway; or within twenty-five (25) feet of any property line; except, however, that structures may be constructed at any location upon lots devoted to Open Space Land Use provided such construction is in accordance with a site development plan approved by the Howard County Planning Board. All structures must be developed in accordance with a site development plan approved by the Howard County Planning Board.

### PERMITTED USES - Section 17.031 D:

7,

٩. .

SINGLE FAMILY LOW DENSITY LAND USE AREAS

All lots within single family low density land use areas shall be used only for single family detached low density residential uses.

#### SINGLE FAMILY MEDIUM DENSITY LAND USE AREAS

All lots within single family medium density land use areas shall be used only for single family detached medium density residential uses.

#### GREENBELT OPEN SPACE LAND USE AREAS

a Parta o seu a solo e o o

Lots 3, 18, 38, 44, 107A, 124A, 147, and 148 are to be used for all open space land uses including, but not limited to, pedestrian and bicycle pathways. These lots may be used for drainage and utility easements if necessary.

HEIGHT LIMITATIONS - Section 17.031 E: SINGLE FAMILY LOW AND/OR MEDIUM DENSITY LAND USE AREAS No structure shall be constructed more than 34 feet in height from the highest adjoining ground elevation adjacent to the building upon lots devoted to

OPEN SPACE LAND USE AREAS

single family land uses.

8.

9.

12.

No height limitation is imposed upon structures constructed within Open Space Land Use Areas provided improvements thereon are constructed in accordance with a site development plan approved by the Howard County Planning Board.

PARKING REQUIREMENTS - Section 17.031 E:

SINGLE FAMILY MEDIUM AND/OR LOW DENSITY LAND USE AREAS No less than two (2) off-street parking spaces shall be provided on each lot within single family land use areas.

#### OPEN SPACE LAND USE AREAS

No parking requirements are imposed upon any of the land within this Final Development Plan Phase devoted to open space uses. In the event structures are proposed for construction on any portion of such land, parking requirements therefor may be imposed by the Howard County Planning Board at the time a site development plan is submitted for approval.

· .10. SETBACK PROVISIONS - Section 17.031 E:

GENERALLY

- Setbacks shall conform to the requirements of Section 6 above.
- No other setback restrictions are imposed upon land within this
- Final Development Plan Phase.

MINIMUM LOT SIZES - Section 17.031 E:

· 11. As shown on subdivision plat.

COVERAGE REQUIREMENTS - Section 17.031 E:

SINGLE FAMILY LOW AND/OR MEDIUM DENSITY DETACHED RESIDENTIAL LAND USE AREAS

In no event shall more than 30 percent (30%) of any lot devoted to single family residential purposes be covered by buildings or other major structures, except that a greater percentage of coverage of any such lot, not to exceed forty percent (40%), may be permitted if such buildings or other major structures are constructed in accordance with a site development plan approved by the Howard County Planning Board. No limitation is imposed upon the area used for sidewalks; paved parking areas, trees and shrubbery, and similar minor structures.

#### **OPEN SPACE LAND USES**

No more than ten percent (10%) of the land within this Final Development Plan Phase devoted to Open Space Land Uses shall, in the aggregate, be covered by buildings or major structures except in accordance with a site development plan as approved by the Howard County Planning Board.

Land Use	Acres
S.F.M.D. Roadway	29.421
Open Space Credited Non-Credited	2,356 1.684
TOTAL	33.461

TABULATION OF LAND USE

VILLAGE OF OAKLAND MILLS

THUNDER HILL SECTION I AREA I

PETITIONER AND OWNER

THE HOWARD RESEARCH AND DEVELOPMENT CORPORATION . THE VILLAGE OF CROSS KEYS

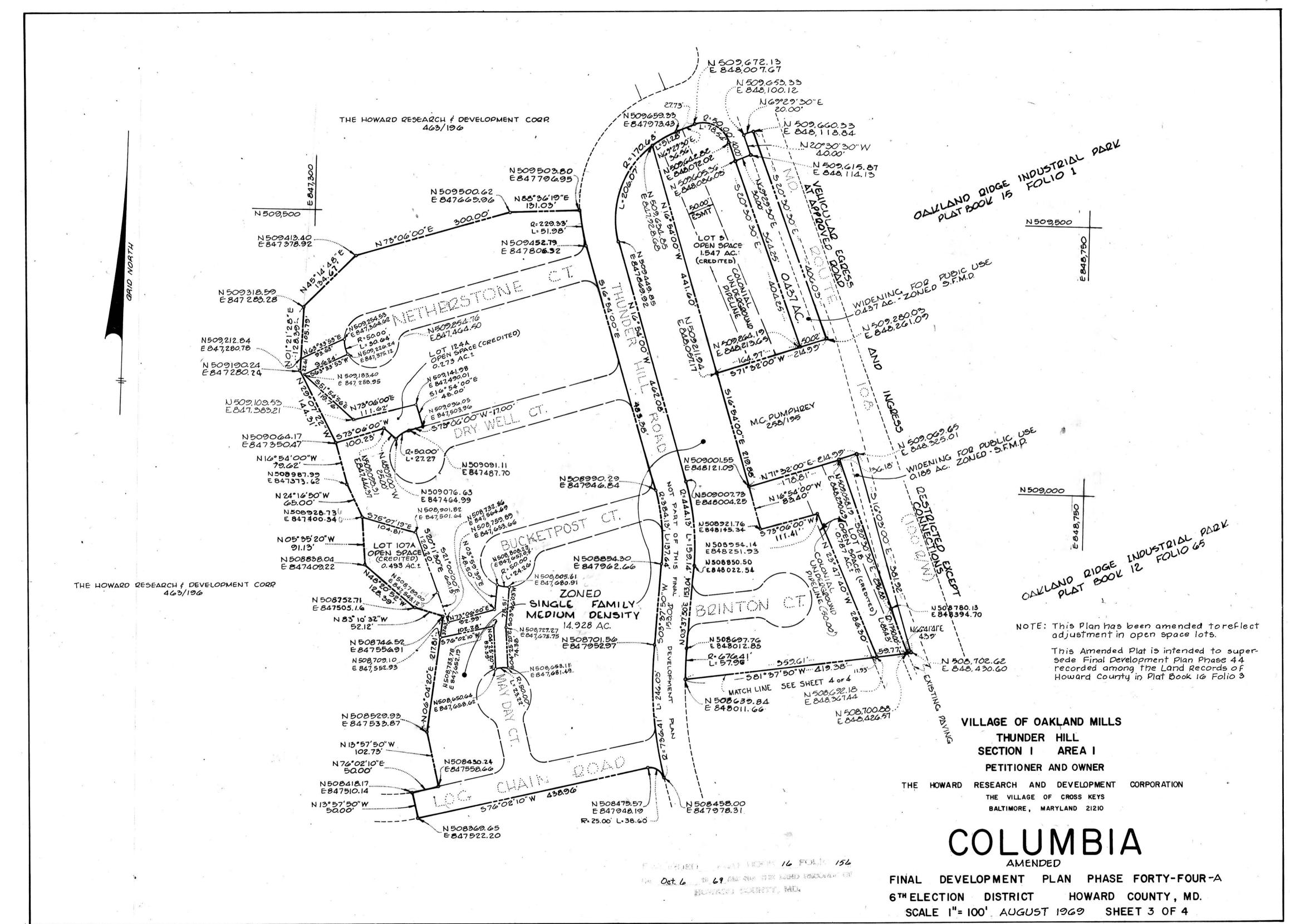
BALTIMORE, MARYLAND 21210

# COLUMBIA AMENDED

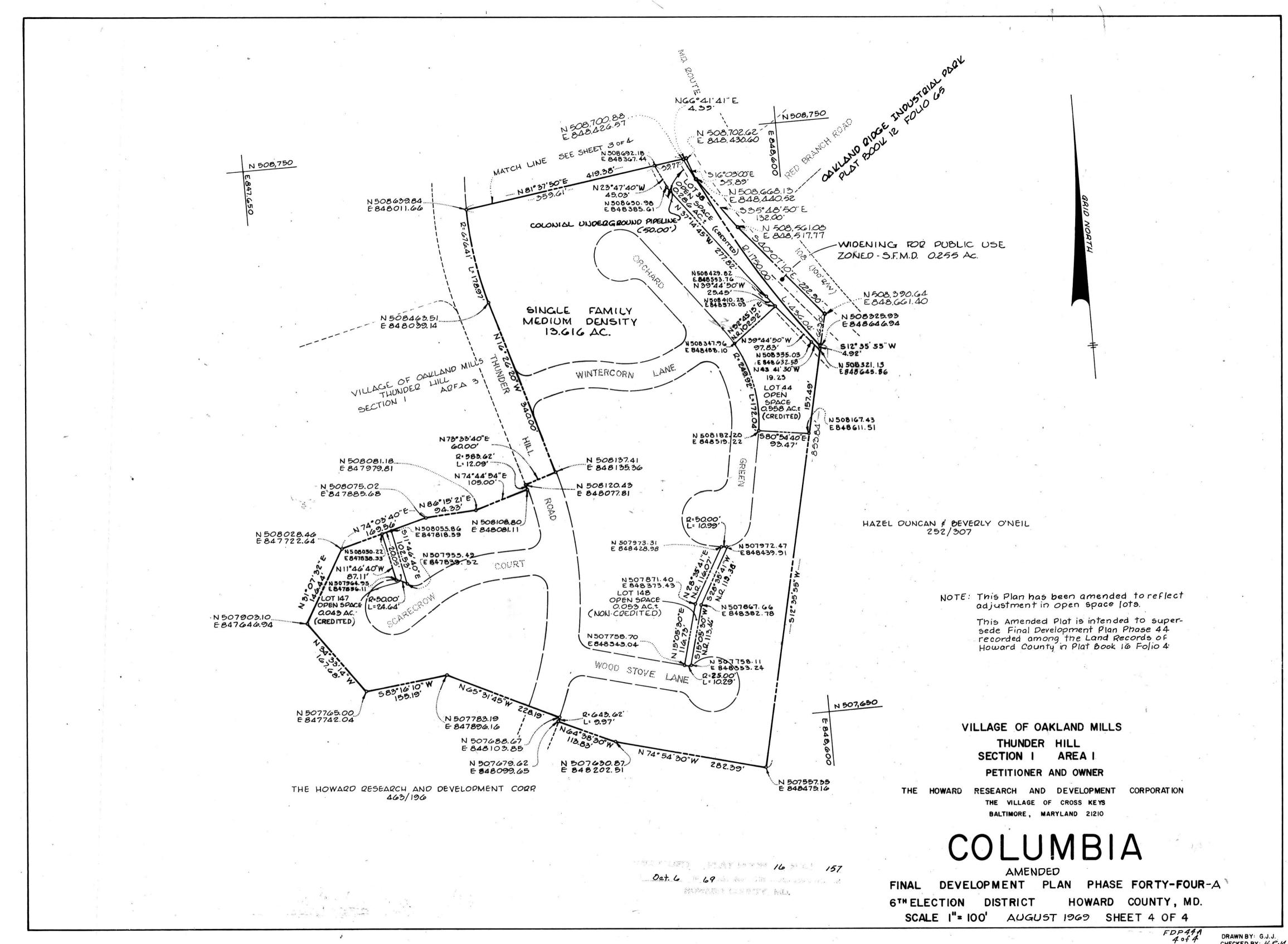
FINAL DEVELOPMENT PLAN PHASE FORTY-FOUR-A ELECTION DISTRICT HOWARD COUNTY, MD. 6<sup>TH</sup> AUGUST 1969 SHEET 2 OF 4

RECORDED PLAT BOOK 16 FOLIO 155 Det. 6 19 69 AMONG THE LAND RECORDS OF HOWARD COUNTY, MD.

> FDP44A DRWN. BY: G.J.J. 2014 CHKD. BY: H.R.M.



DRAWN BY: G.J.J. CHECKED BY: H.R.M.



CHECKED BY: H.R.M.