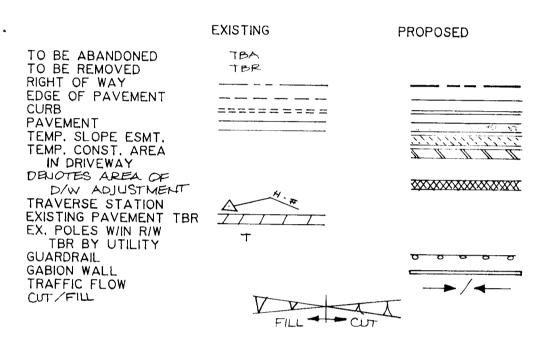
## PLAN LEGEND



## PROFILE LEGEND

电 AND/OR PGL EX GRADE @ \$ R/W AT RIGHT R/W AT LEFT CONTINUATION TO NEXT SHEET PROFILE ELEVATIONS

CAPITAL PROJECT No. J-4015-II CENTENNIAL LANE

HOWARD COUNTY, MARYLAND DEPARTMENT OF PUBLIC WORKS

TUSCANY ROAD CARRIGAN SCALE: I" = 600'

GENERAL NOTES PROPOSED CURBS, PROPERTY LINES, STORM DRAINS AND OTHER APPURTENANCES WHEREVER NECESSARY TO FACILITATE THE RELOCATING OF

EXISTING BG&E & C&P UTILITIES. 2. PRIOR TO CLEARING ! GRUBBING, CONTRACTOR IS TO NOTE WHICH TREES ARE TO REMAIN AG INDICATED ON THE LANDSCAPING PLANS. CONTRACTOR 15 TO REPLACE ANY TREE WHICH IS NOTED TO REMAIN AND IS DAMAGED BY HIS OPERATION.

3. WORK BETWEEN FREDERICK RD. AND US 40 MAY NOT BEGIN WITHOUT THE APPROVAL OF THE ENGINEER.

find final grade of safeway entrance.

A cluring construction

Call B. G. At about transformer

Can it be done & night.

11 p.m. to Fain pref. 3 a.m.


> C0075A01 60075 ZOI

WATERWAY CONSTRUCTION PERMIT NO. - 8A-WC-0634 CORP OF ENGINEERS PERMIT NO. - 90-3473-5

DEPARTMENT OF PUBLIC WORKS HOWARD COUNTY. MARYLAND

Strain & Pray DIRECTOR OF PUBLIC WORKS CHIEF, BUREAU OF ENGINEERING Pranville W. Webland 11/14/90 CHIEF, ROADS, BRIDGES & STORMDRAINAGE D.TE

3300 North Ridge Road, Suite 235, Ellicott City, Maryland 21043-3350 (301) 461-0078 D.C. Metro No. (301) 621-5768

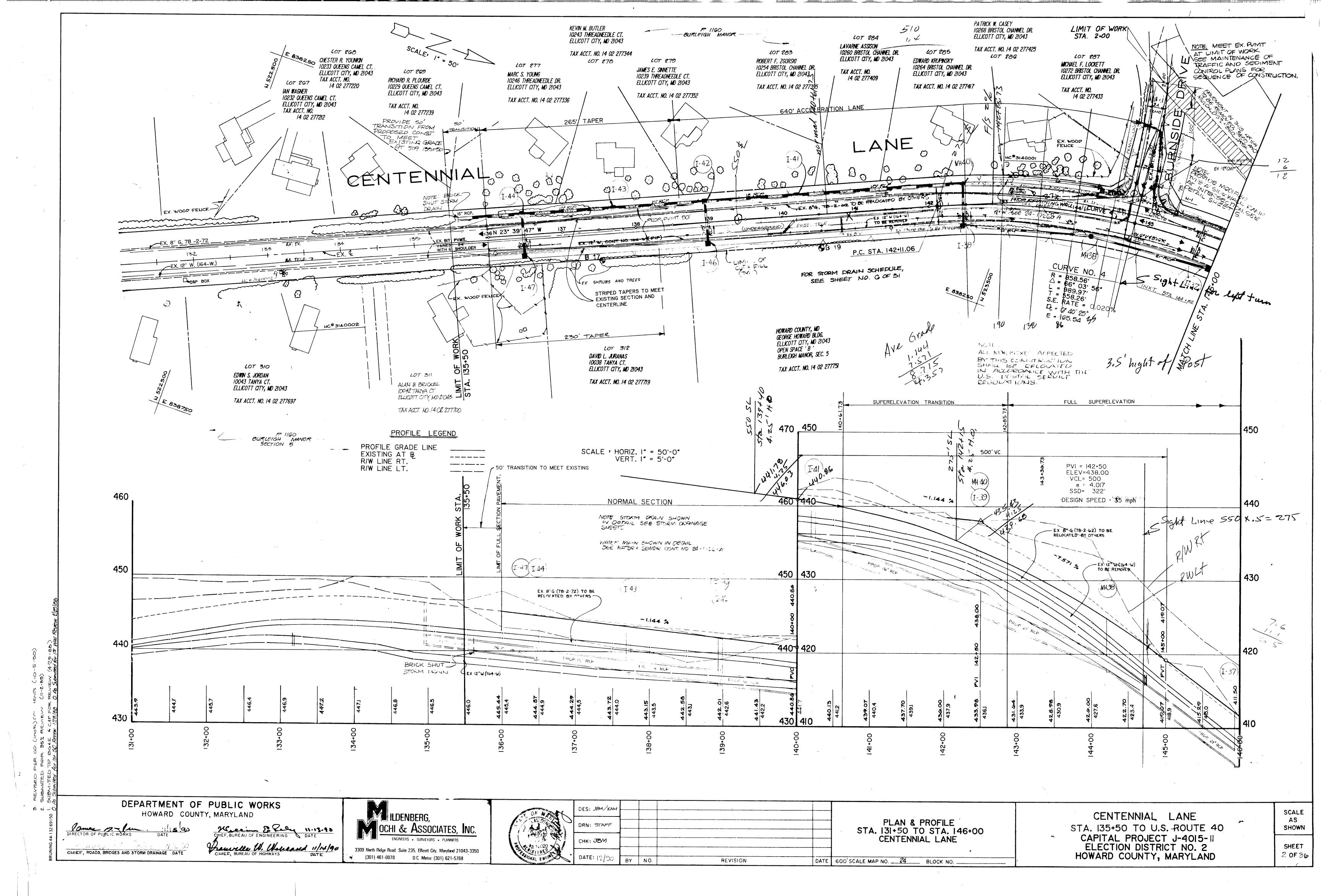


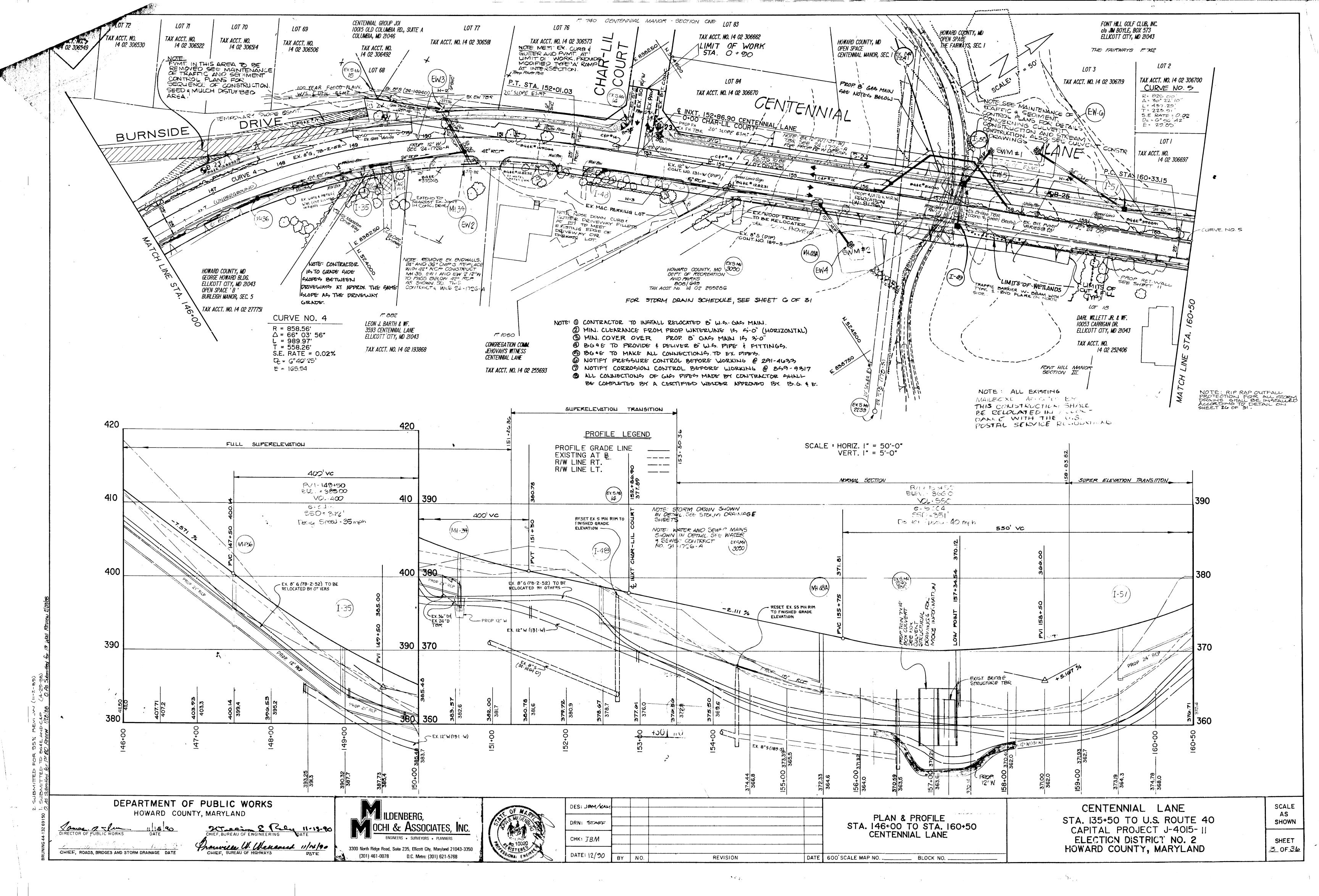
DRN: STAFF TITLE SHEET CHK: JBM PROJ. # 87001-00 REVISION (00' SCALE MAP NO. 🕳

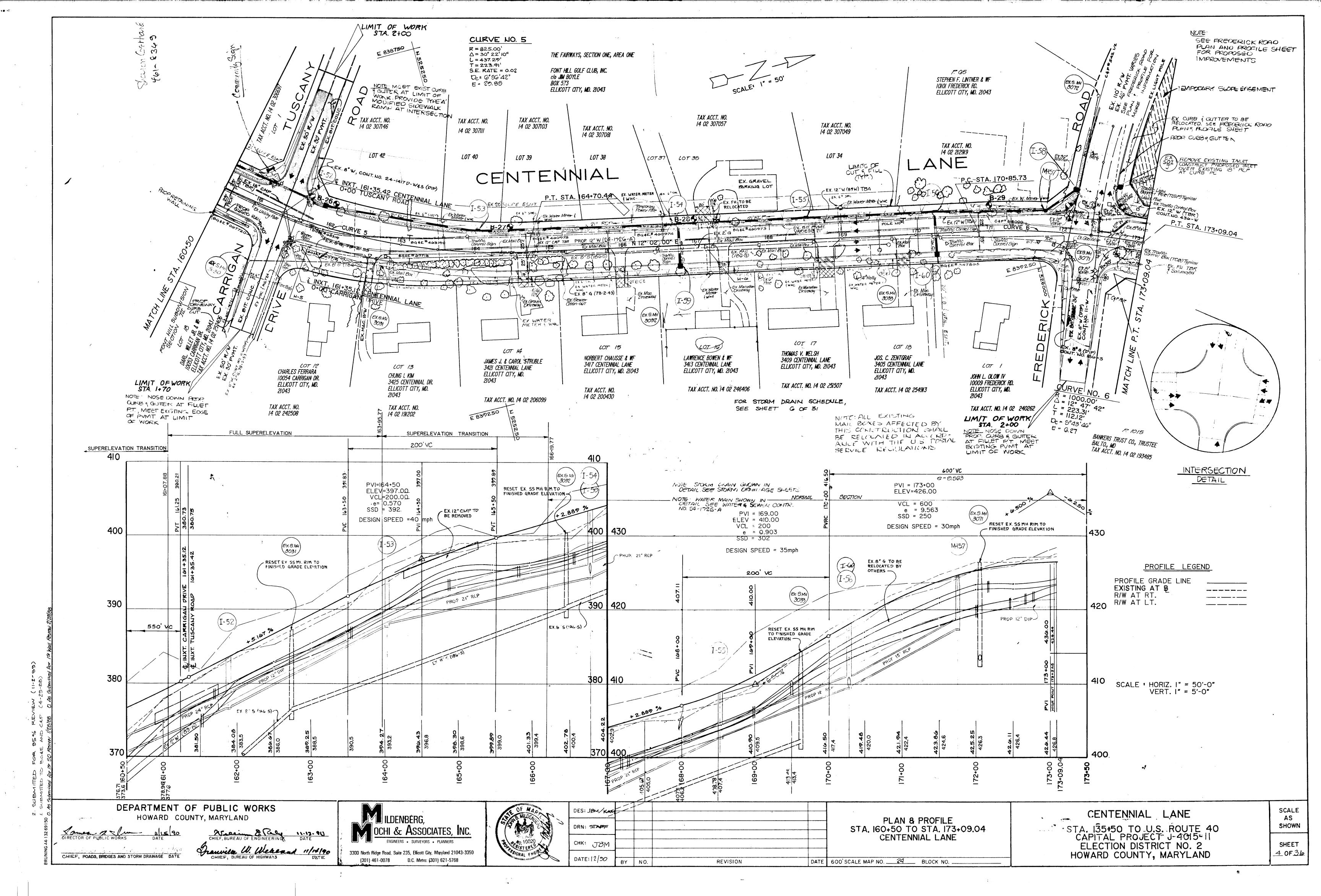
CENTENNIAL LANE STA. 135+50 TO U.S. ROUTE 40 CAPITAL PROJECT J-4015-11 ELECTION DISTRICT No. 2 HOWARD COUNTY, MARYLAND

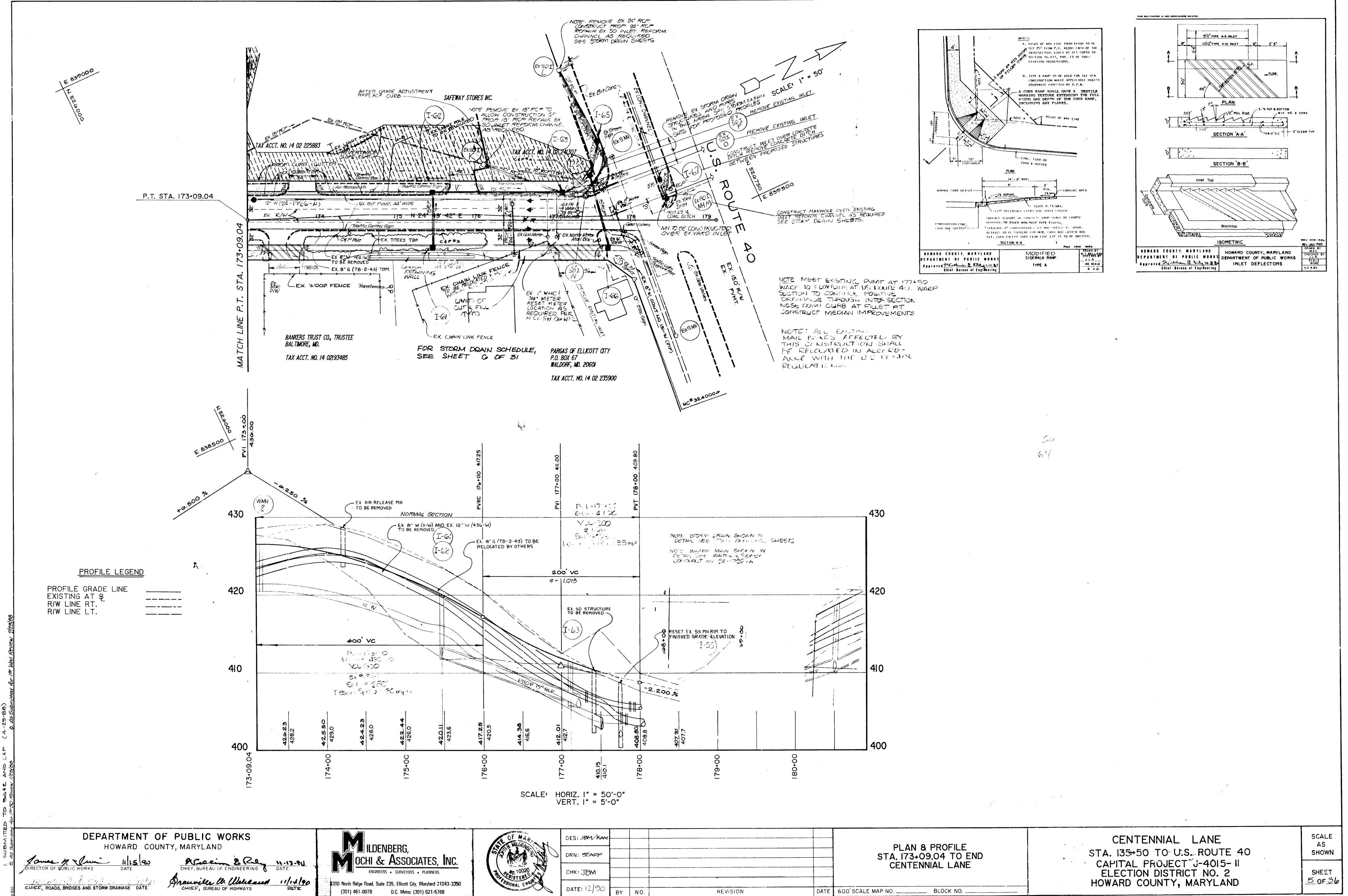
BLOCK NO.

SCALE AS SHEET 1 OF 36

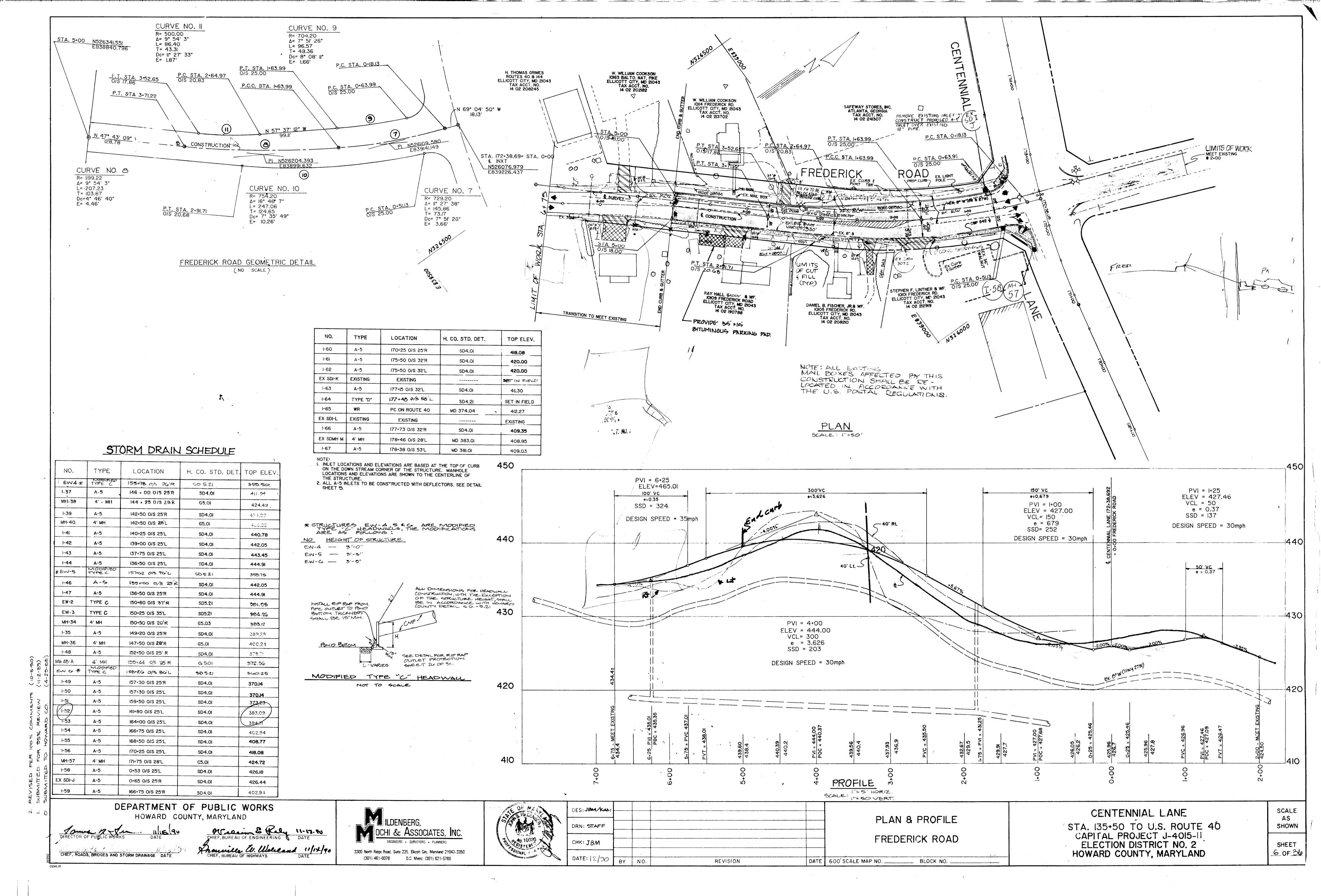


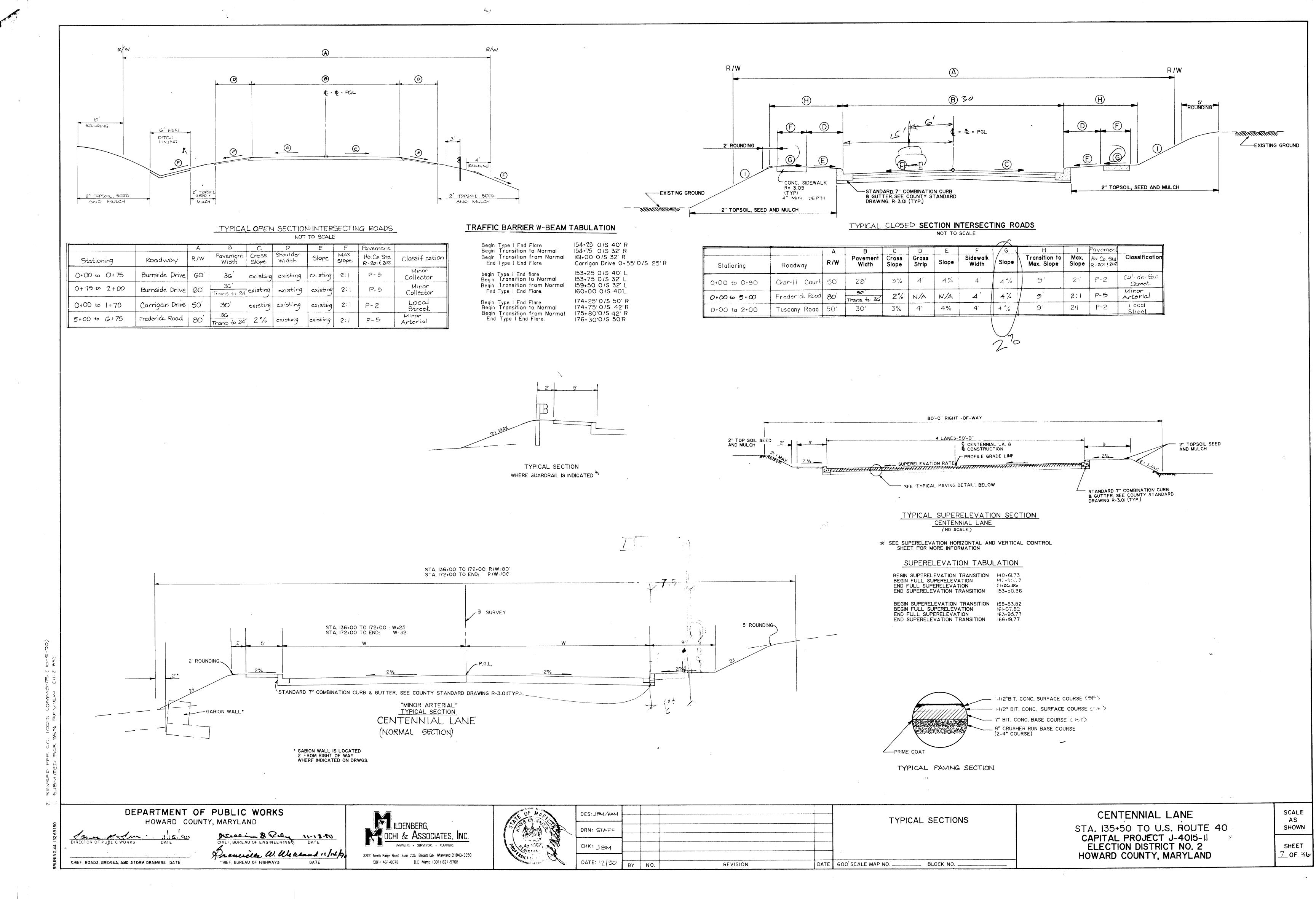


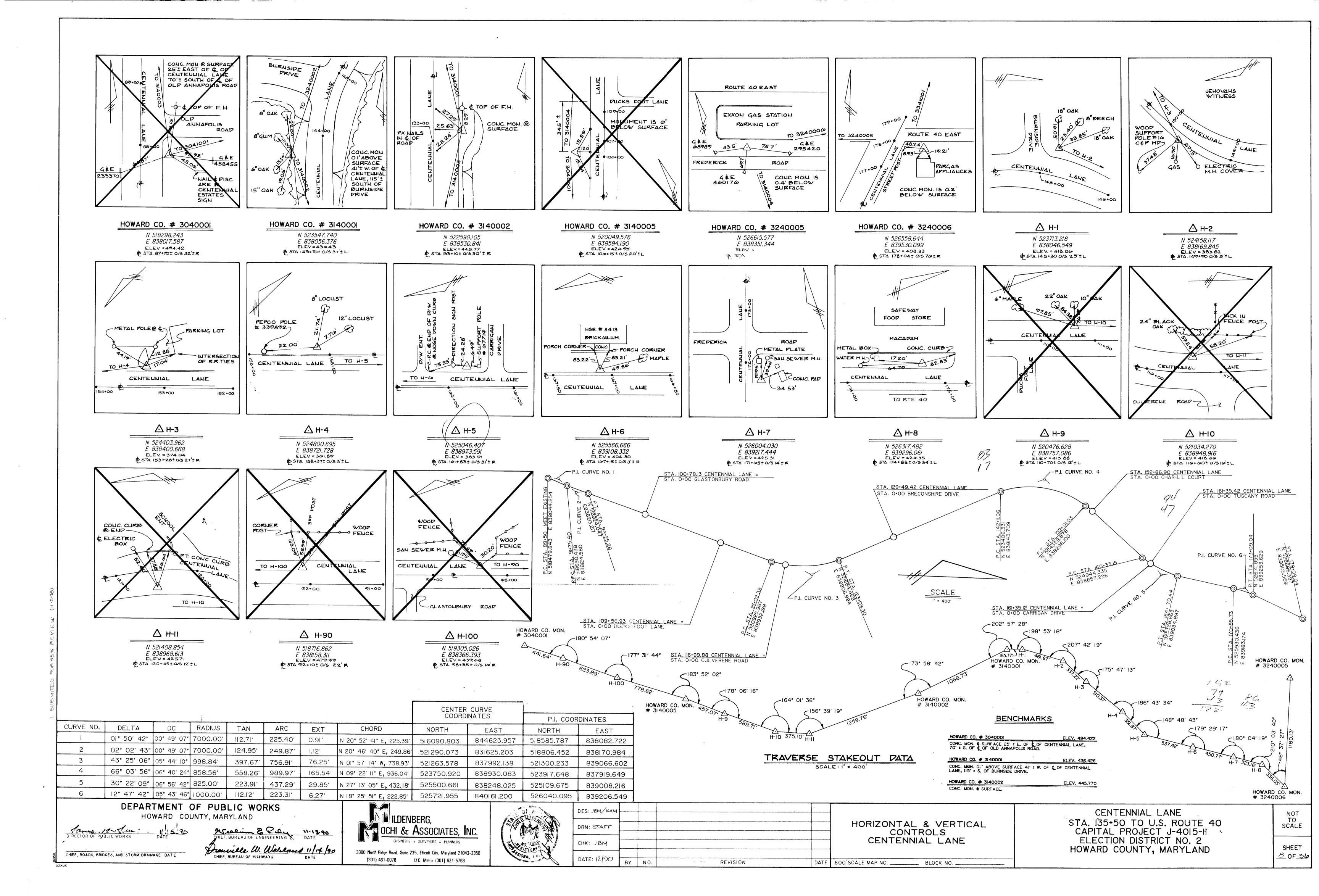


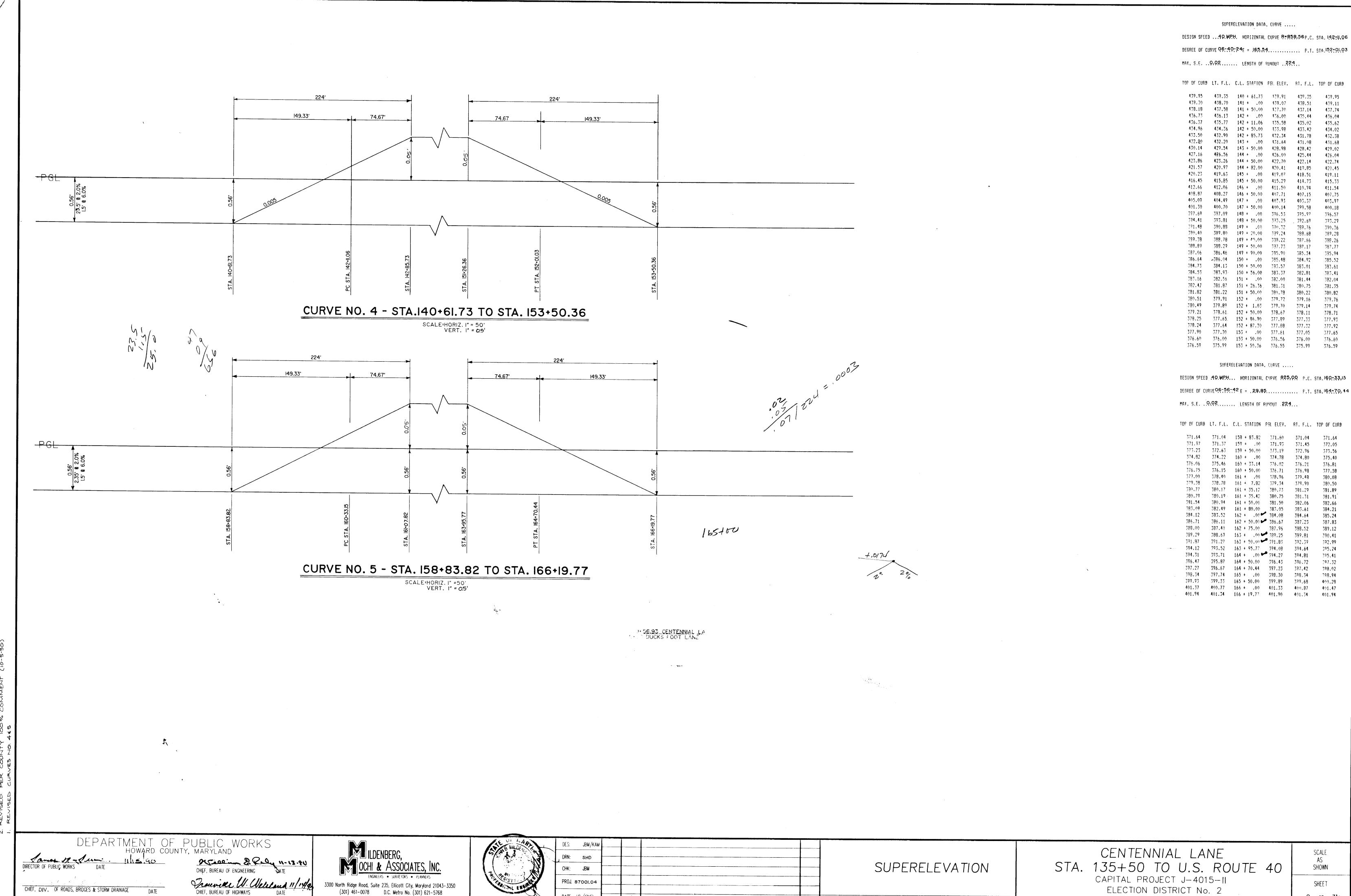


SUBMITED FOR 95% REVIEW









600' SCALE MAP NO. \_\_\_\_\_

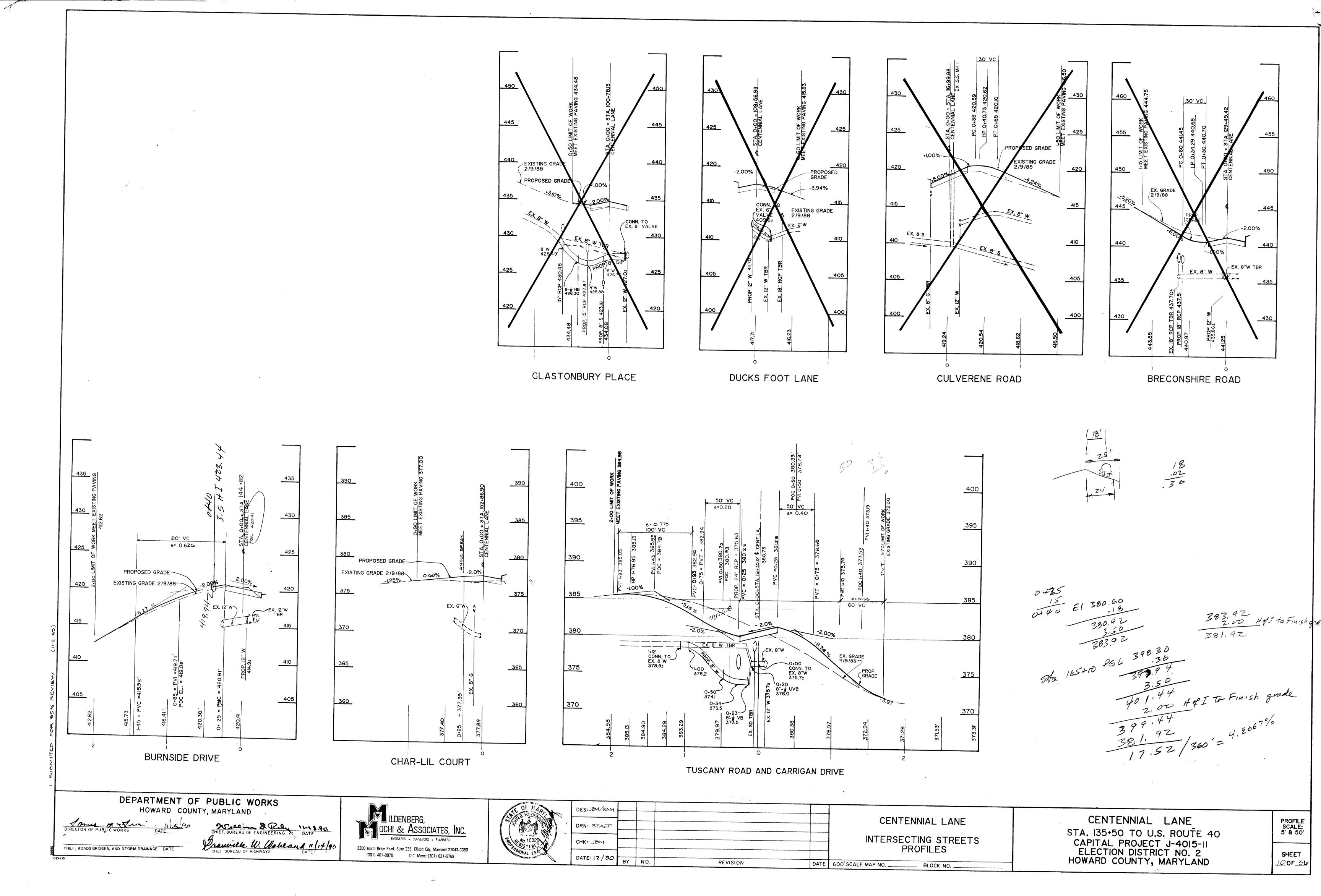
\_ BLOCK NO. \_\_

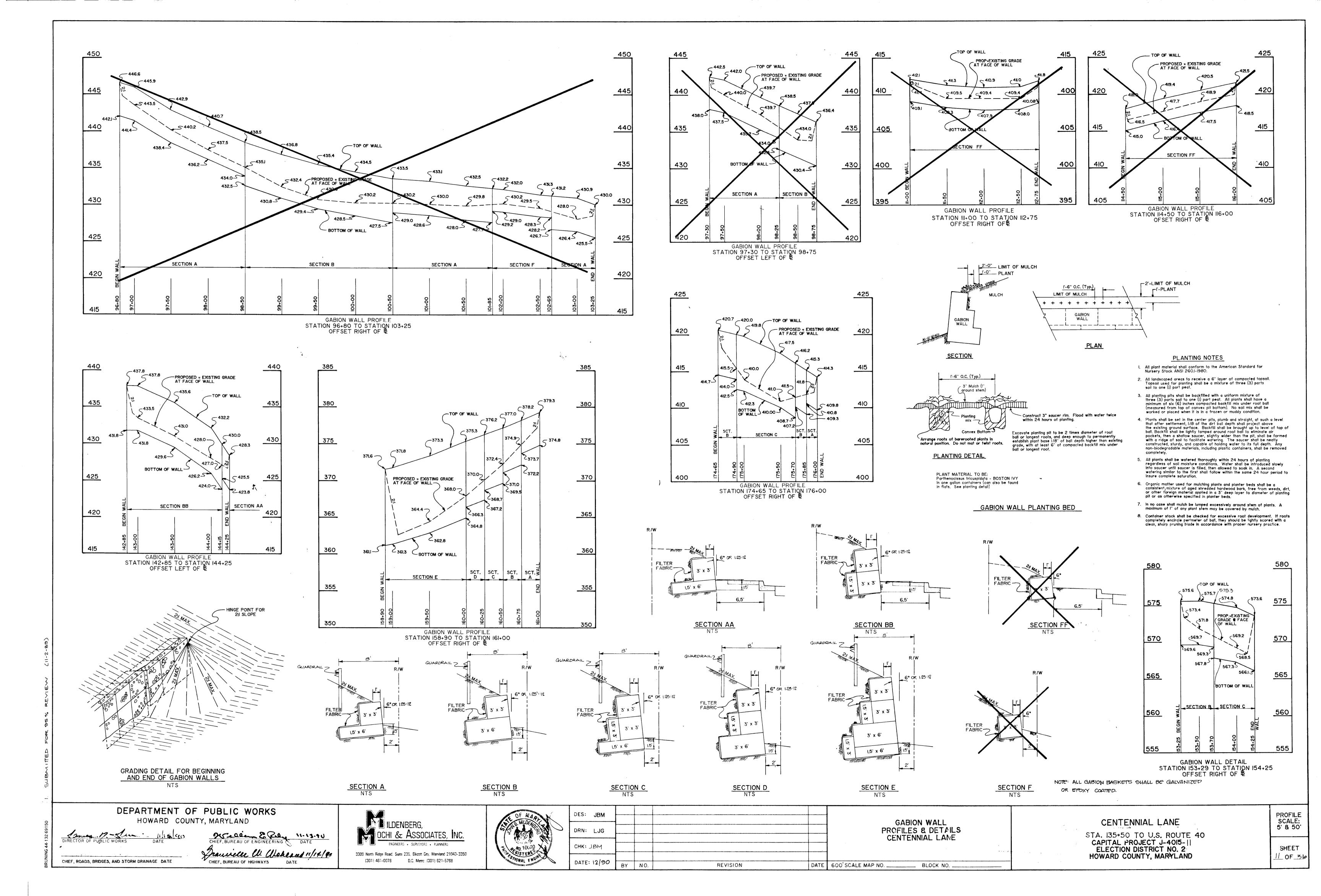
CHIEF, DIV. OF ROADS, BRIDGES & STORM DRAINAGE

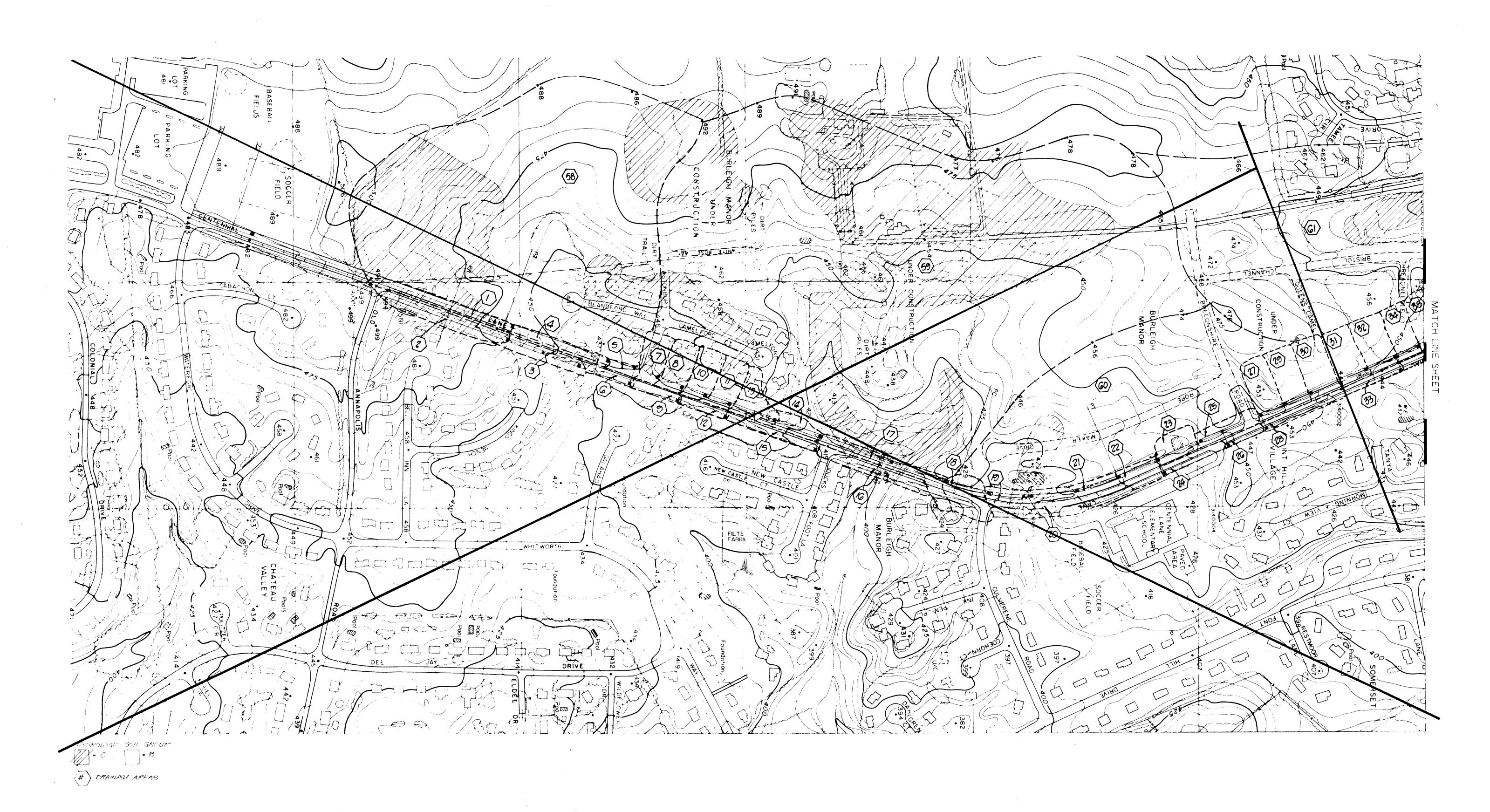
9 OF 310

ELECTION DISTRICT No. 2

HOWARD COUNTY, MARYLAND







DEPARTMENT OF PUBLIC WORKS HOWARD COUNTY, MARYLAND

Franville W. Webland 11/14/90
HIEF. BUREAU OF HIGHWAYS. DATE

ILDENBERG,
OCHI & ASSOCIATES, INC. 3300 North Ridge Road, Suite 235, Ellicott City, Maryland 21043-3350 (301) 461-0078 D.C. Metro (301) 621-5768



	DES. LAM		ļ			
7	DRN: UTa					DRAINAGE AREA M STA. 88+00 TO STA.
	CHK- TRIM					CENTENNIAL LAN
	DATE: 4 90	BY	NC	REVISION	DATE	600 SCALE MAP NO _ Lat BLOCK NO

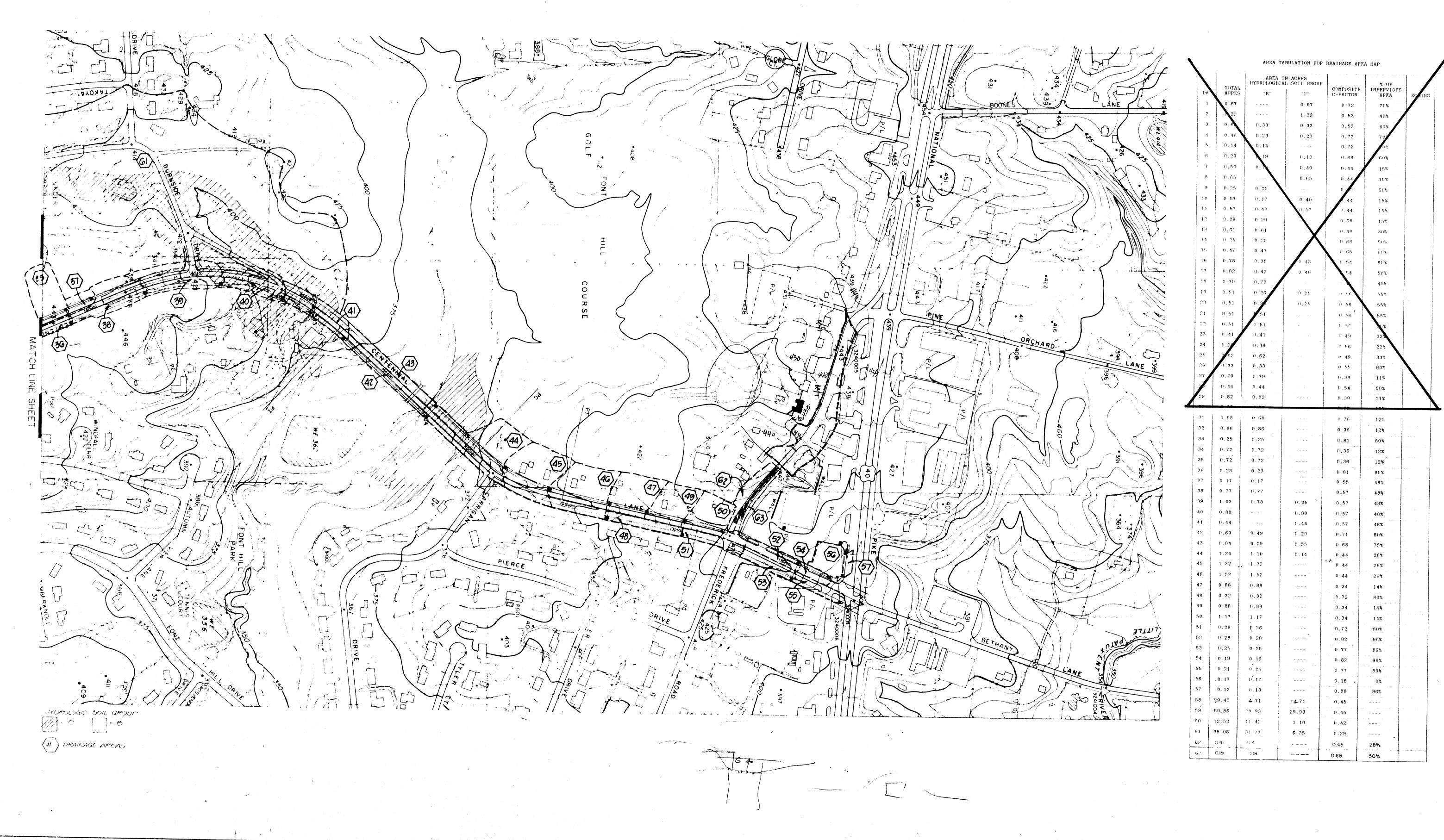
DRAINAGE AREA MAP STA. 88+00 TO STA. 137+50 CENTENNIAL LANE

CENTENNIAL LANE

STA. 135+50 TO U.S. ROUTE 40
CAPITAL PROJECT J-4015-1
ELECTION DISTRICT NO. 2
HOWARD COUNTY, MARYLAND

SCALE AS SHOWN

SHEET 12 OF 36



DEPARTMENT OF PUBLIC WORKS
HOWARD COUNTY, MARYLAND

Lames 7 Juni 11/15/30 Manuelle W. Webland 11/15/30 Prawelle W. Webland 11/14/90

Flagging British And Sound Harrage Date

ILDENBERG,

OCHI & ASSOCIATES, INC.

Friedrers - Surveyors - PLANNERS

AD 1002 TARRESTERS	

		j	1	1
	DRN: ⊊J∵a			
	CHK: JbM			
	DATE: 12/90	BY	NO	R
است.				

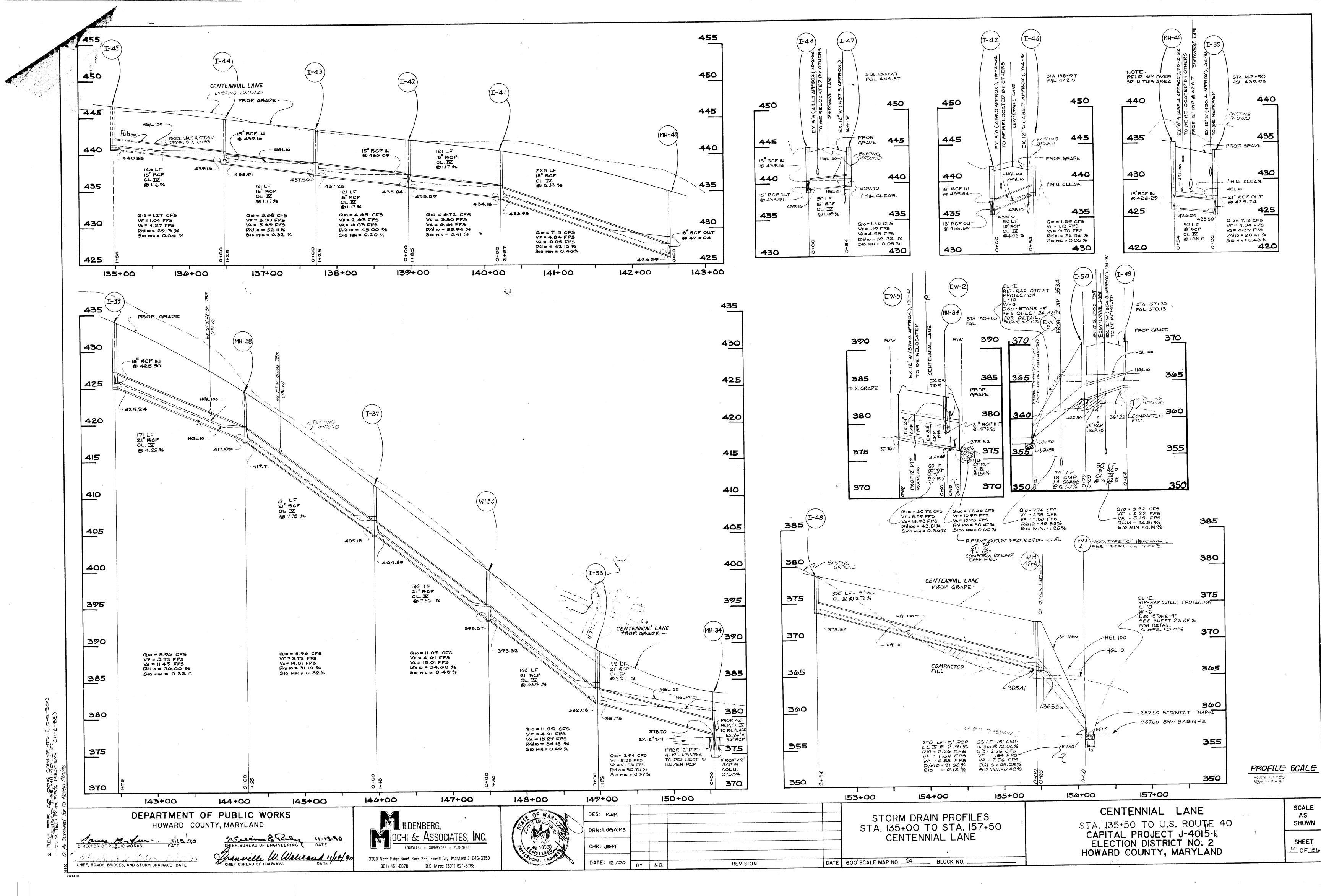
DRAINAGE AREA MAP STA. 137+50 TO END CENTENNIAL LANE

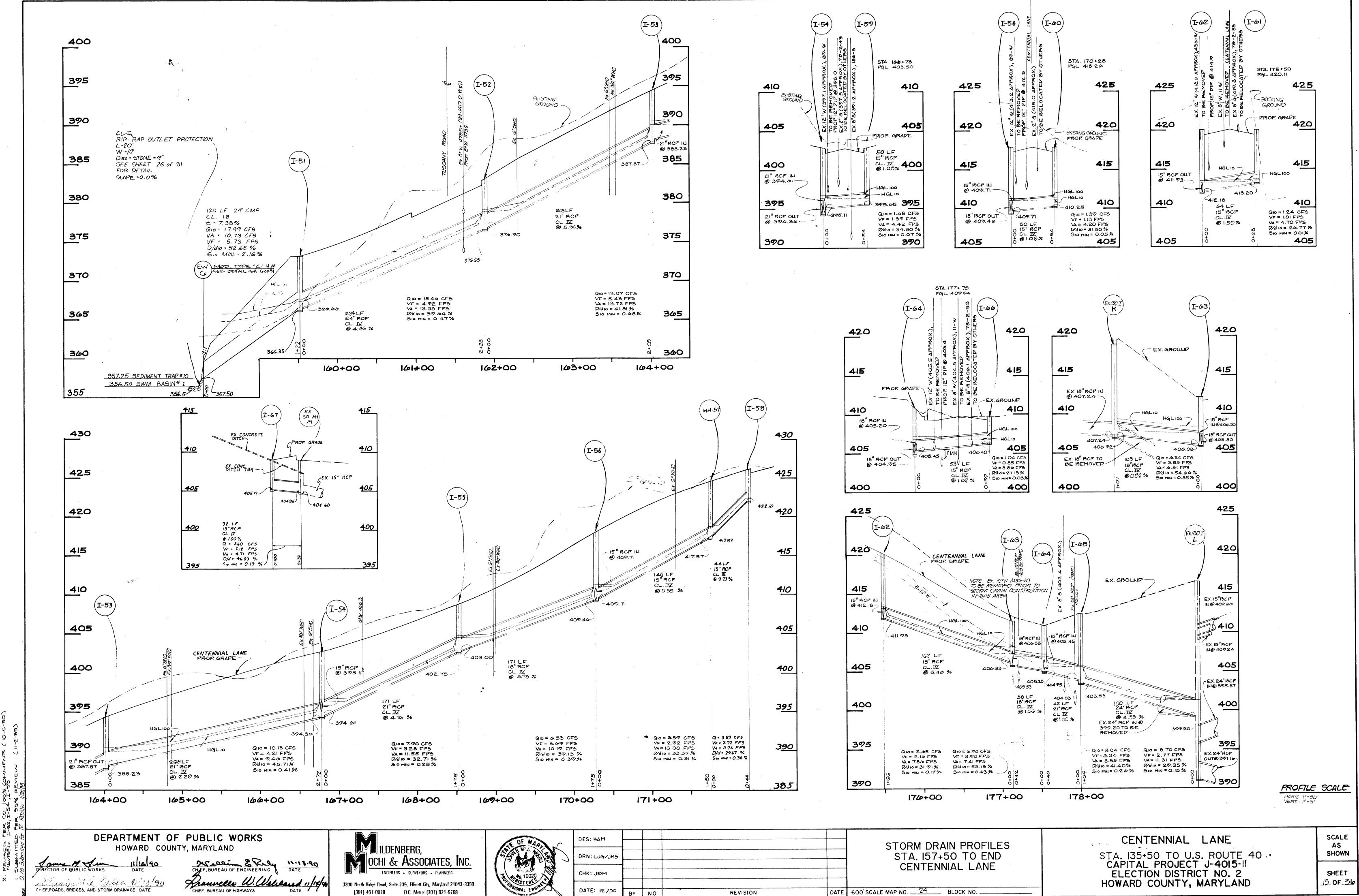
CENTENNIAL LANE

STA. 135+50 TO U.S. ROUTE 40
- CAPITAL PROJECT J-4015-11
ELECTION DISTRICT NO. 2
HOWARD COUNTY, MARYLAND

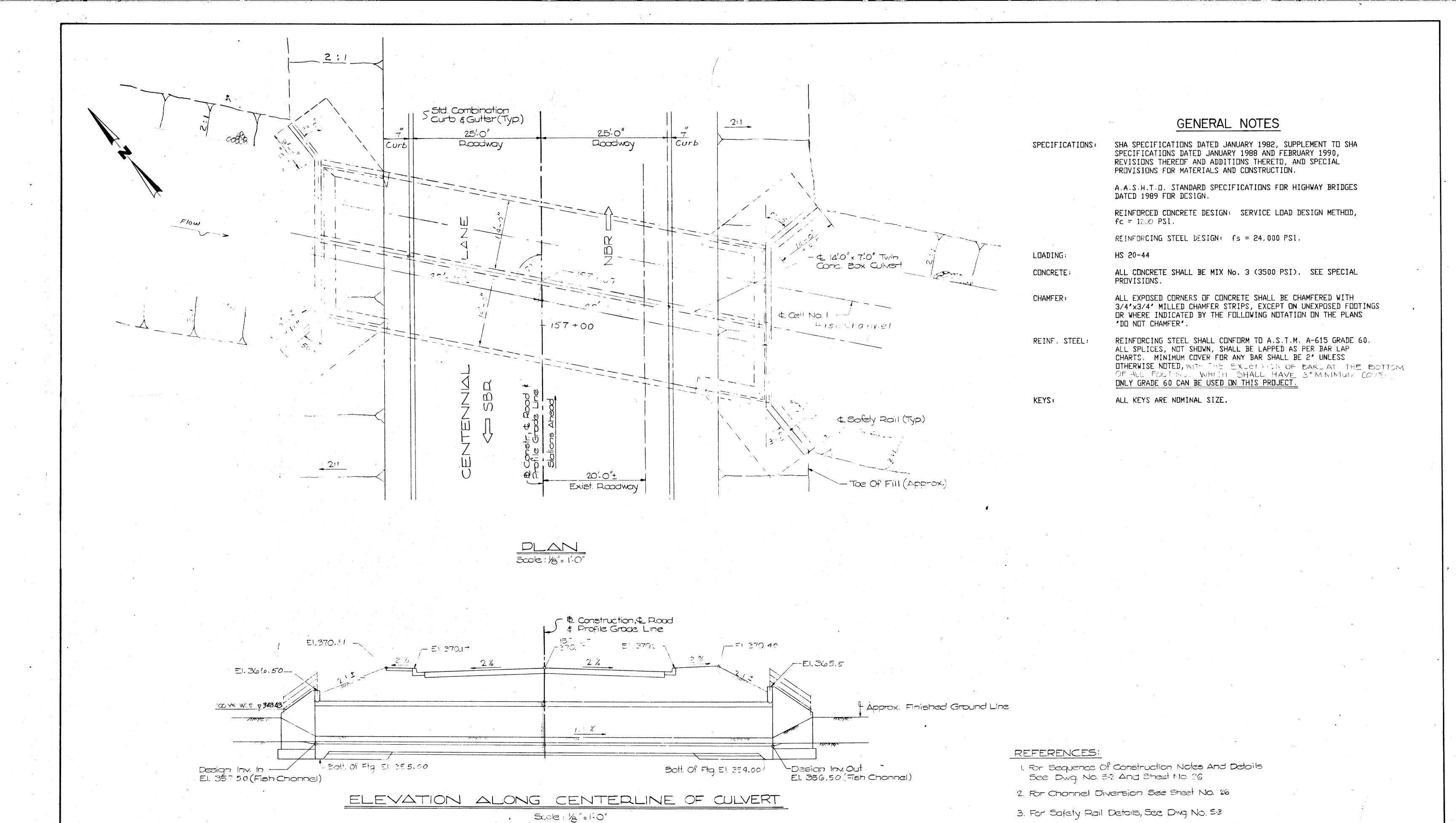
SCALE AS SHOWN SHEET

SHEET 13 OF 36





REVISED PER CO. 100% COMMENTS (10



. .

DWG. NO.5-

DEPARTMENT OF PUBLIC WORKS
HOWARD COUNTY, MARYLAND

DIRECTOR OF PUBLIC WORKS DATE CHIEF, E

CHIEF, BUREAU OF HIGHWAYS

CHIEF, BUREAU OF HIGHWAYS

CHIEF, BUREAU OF HIGHWAYS

DATE

ILDENBERG,

OCHI & ASSOCIATES, INC.

ENGINEERS - SURVEYORS - PLANNERS

3300 North Ridge Road, Suite 235, Ellicott City, Marviand 21043-3350

ALVI ASSOCIATES, INC. CONSULTING ENGINEERS TOWSON, MARYLAND

DES:MSA

DRN:ACR

EERS
ND

CHK:MSA

DATE:12/90

BY NO. REVISION

14'x 7' CONCRETE BOX CULVERT ON CENTENNIAL LANE

GENERAL PLAN & ELEVATION

DATE 600'SCALE MAP NO. \_\_\_\_\_ BLOCK NO. \_\_\_

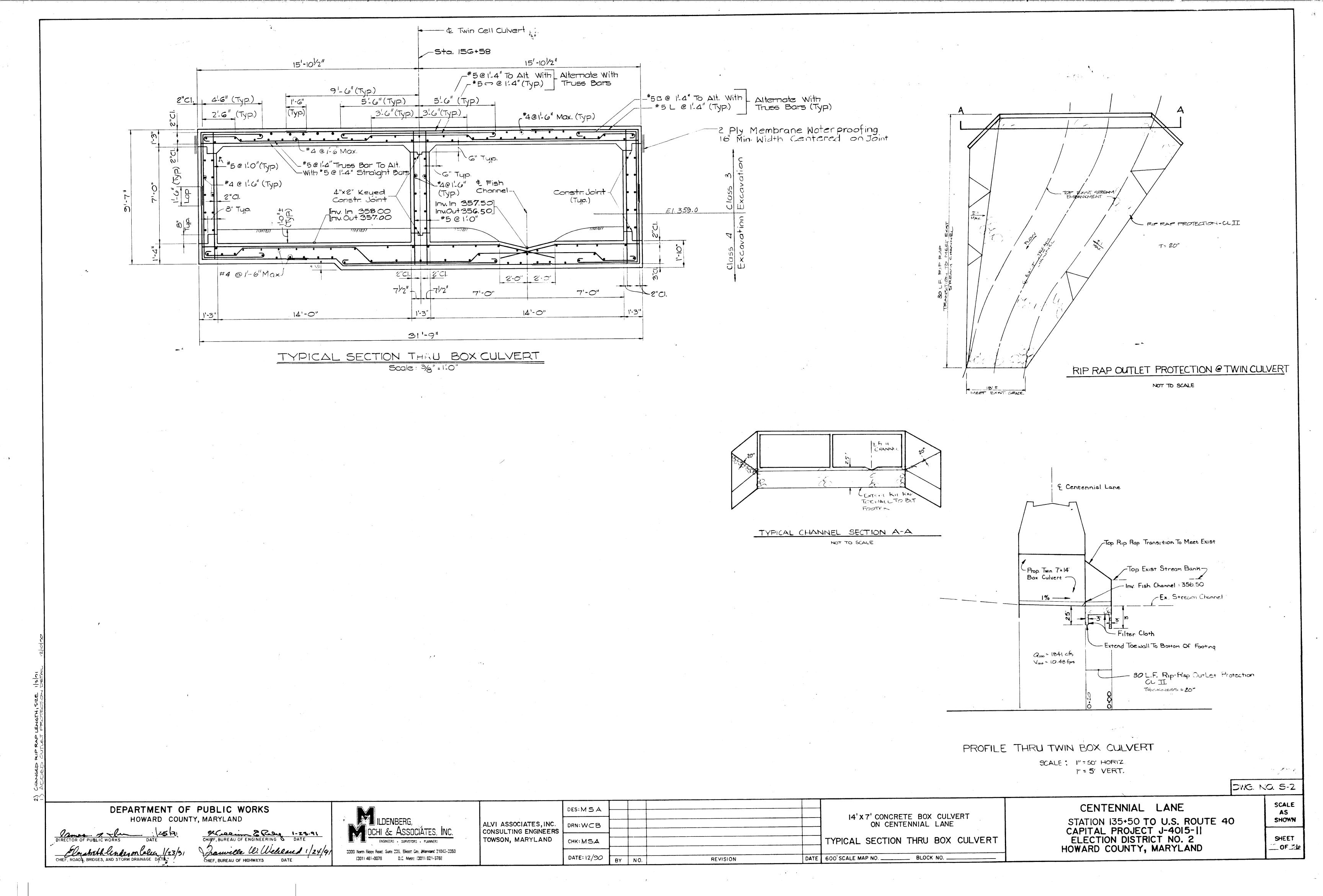
CENTENNIAL LANE

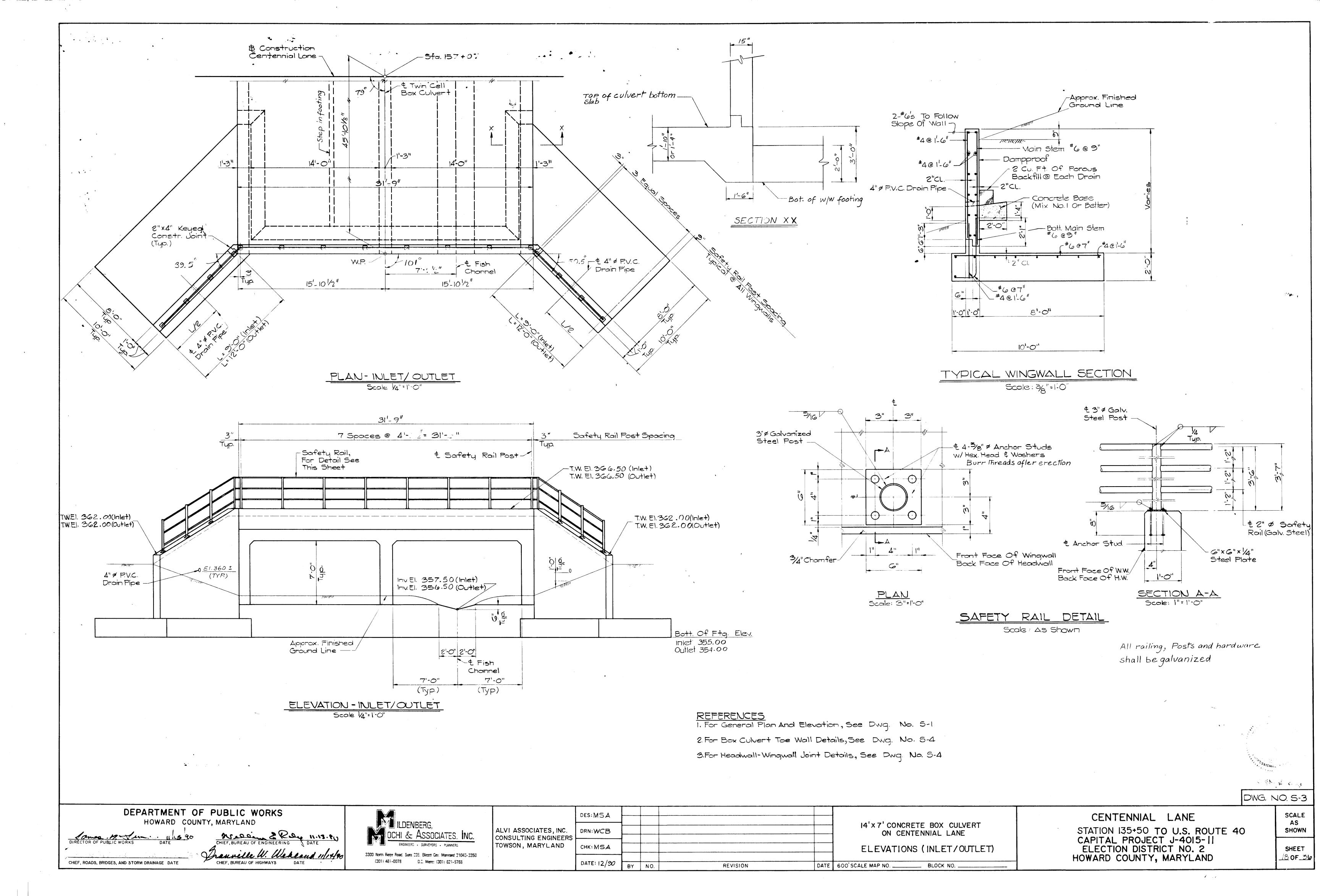
STATION 135+50 TO U.S. ROUTE 40
CAPITAL PROJECT J-4015-11
ELECTION DISTRICT NO. 2
HOWARD COUNTY, MARYLAND

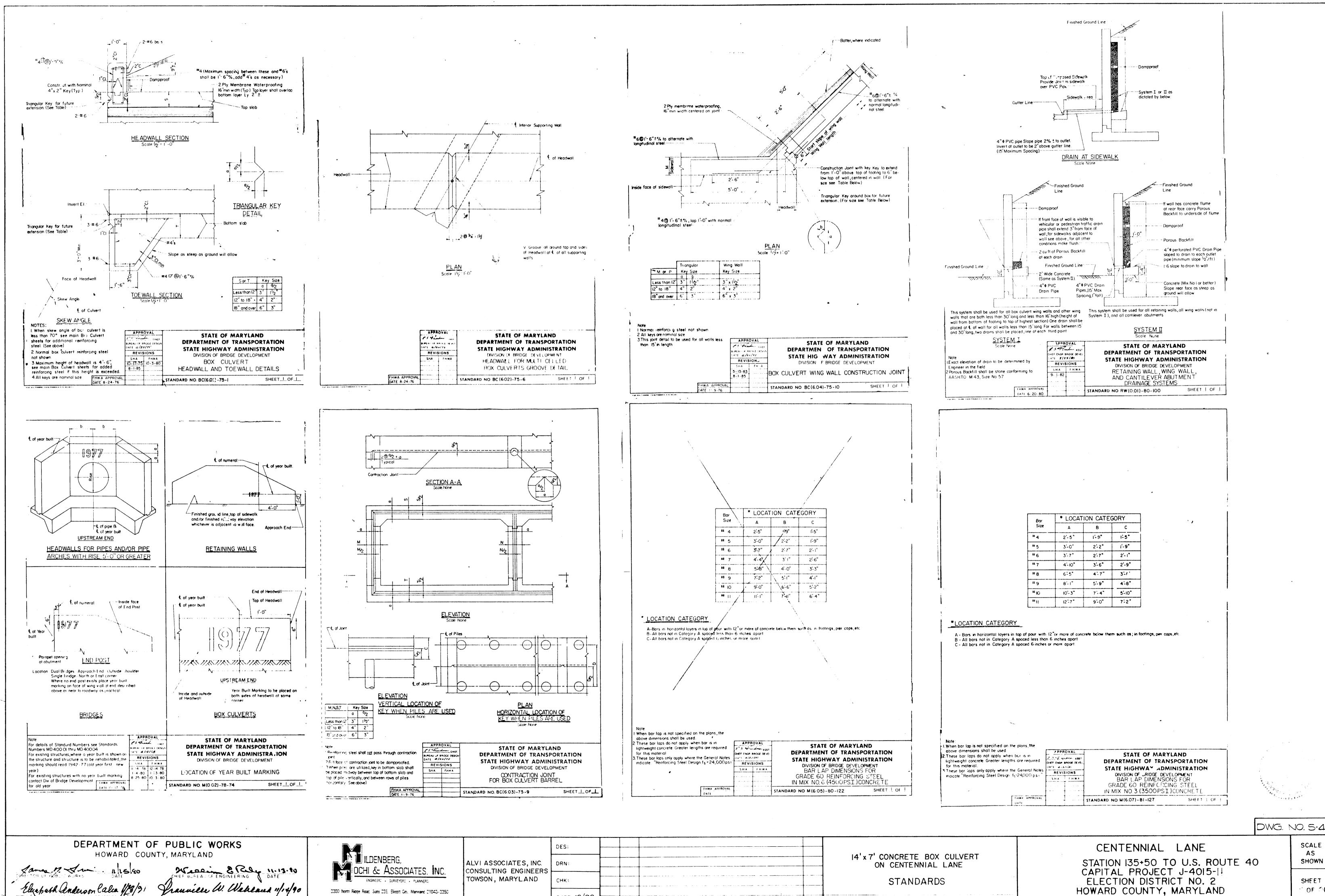
4. For Typical Section of Box Culvert, See Dwg. No. 5-2

SCALE
AS
SHOWN
SHEET

JU OF 36







DATE: 12/90


DATE 600 SCALE MAP NO

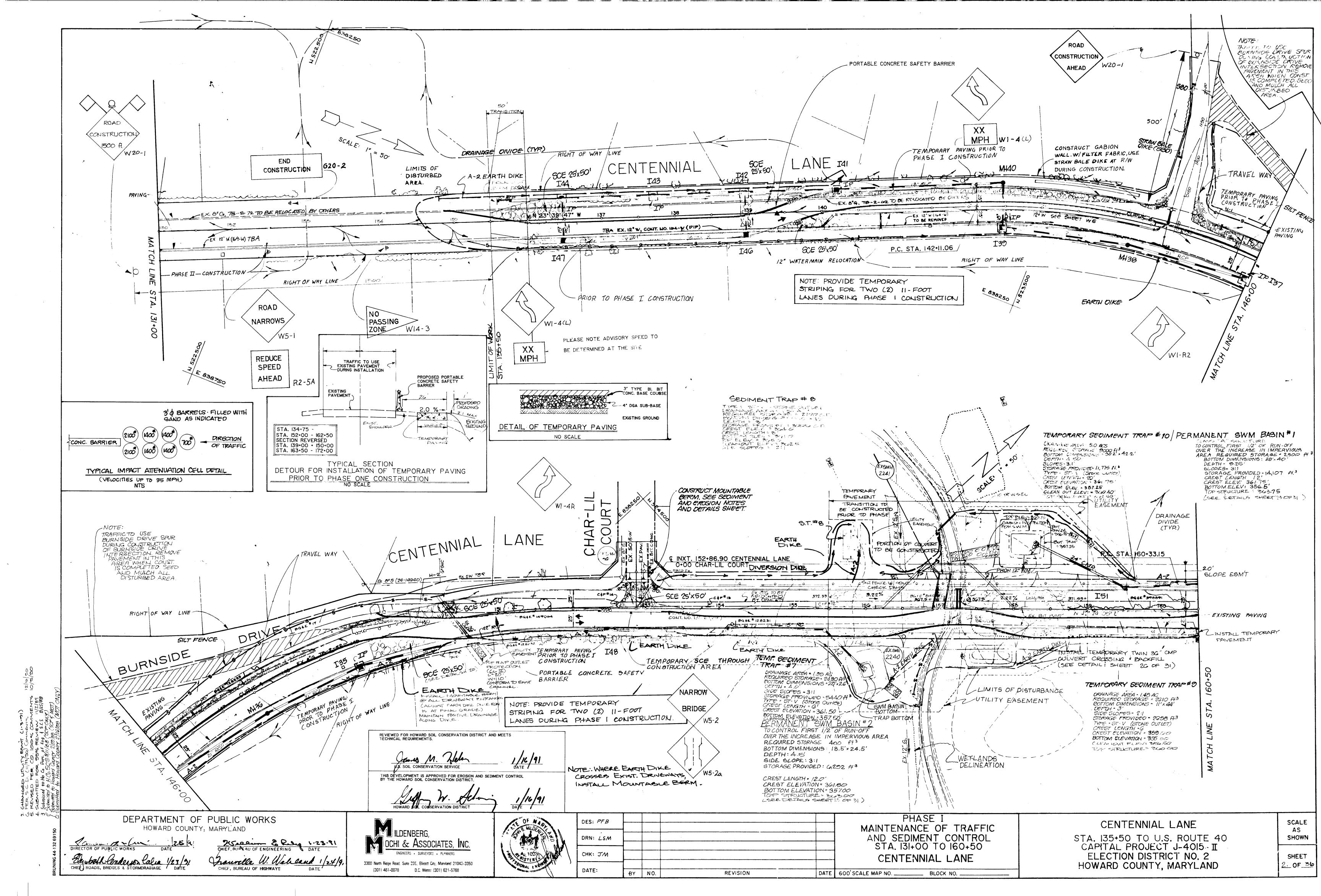
REVISION

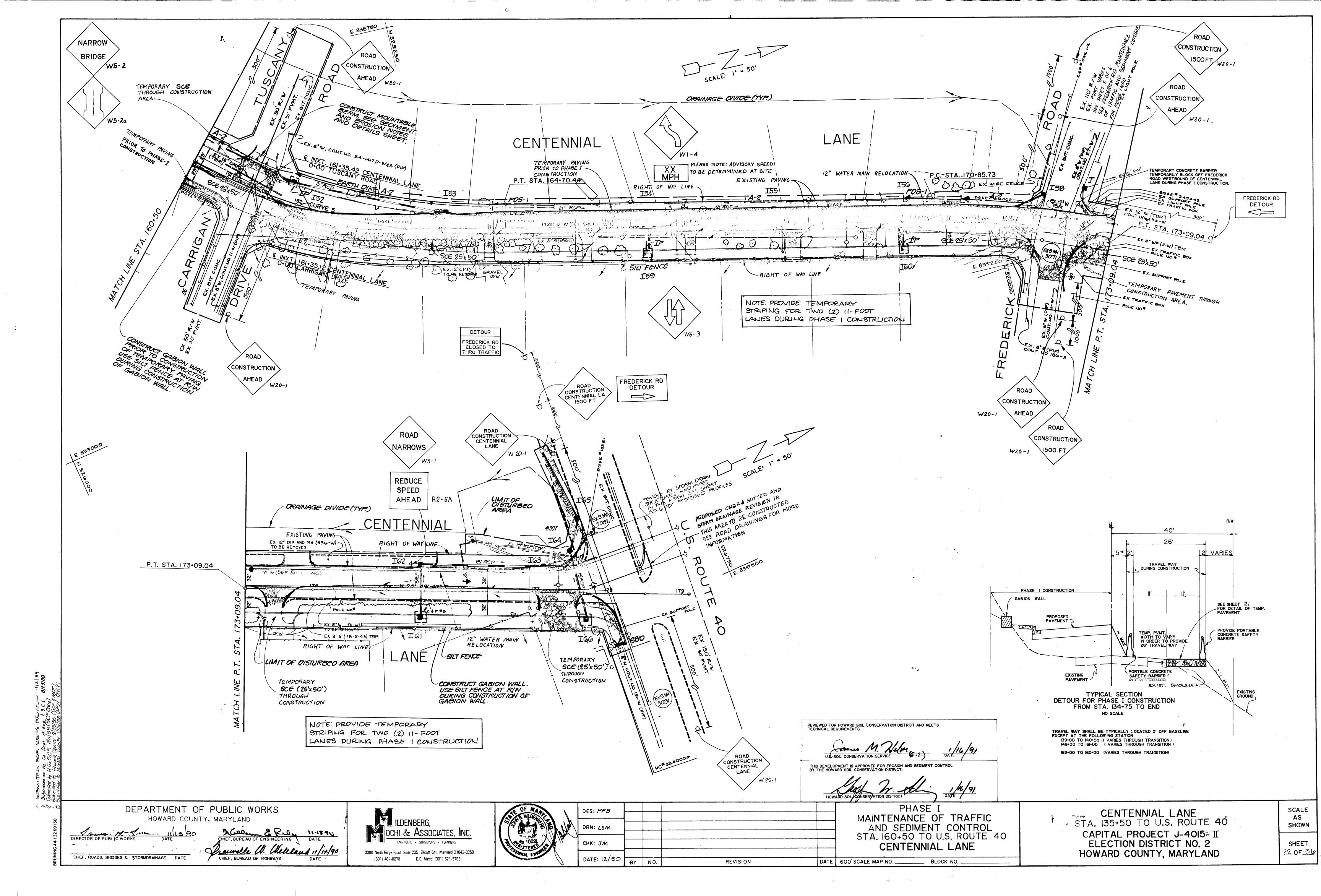
BLOCK NO

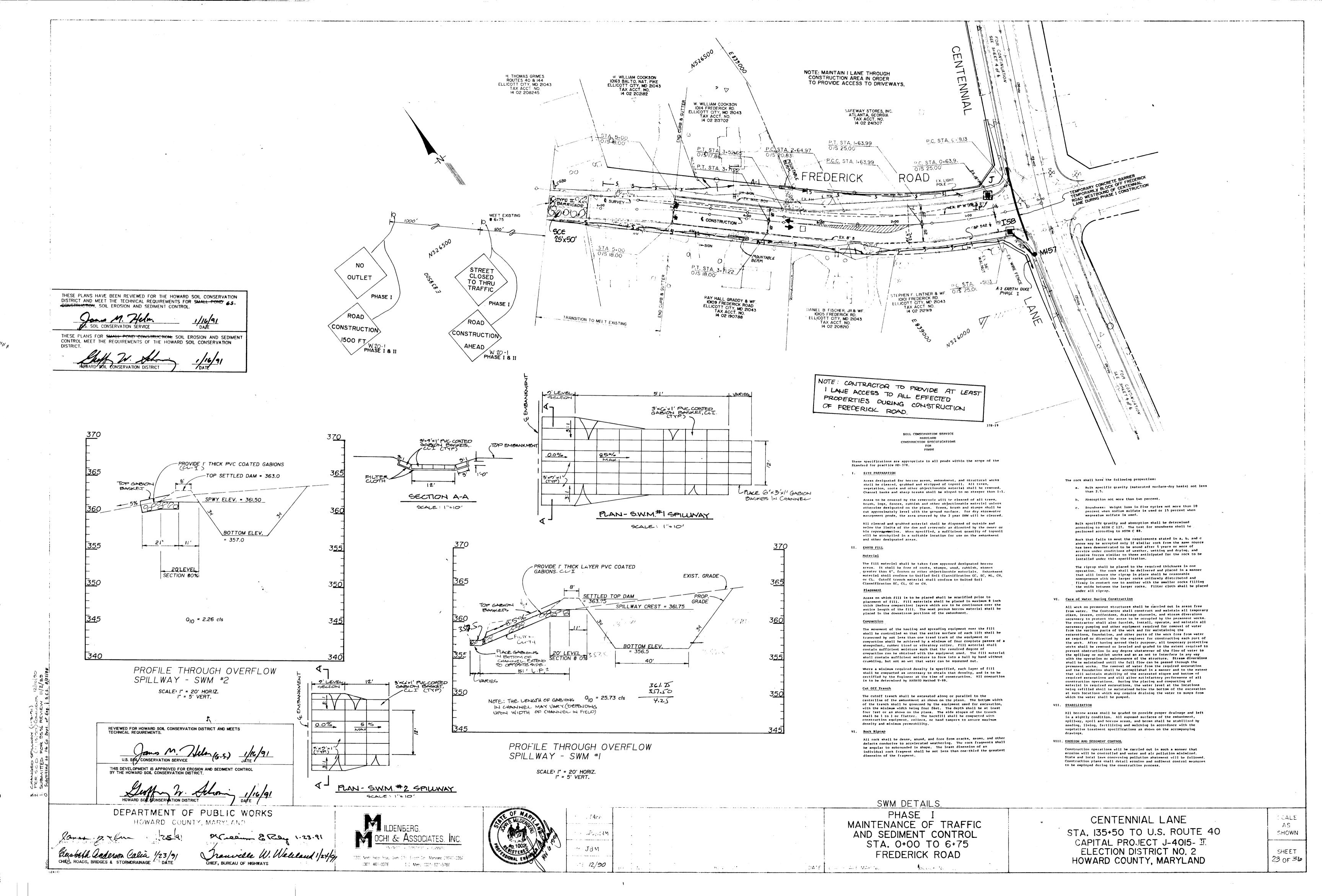
(301) 461-0078 D.C. Meuc: (301) 621-5768

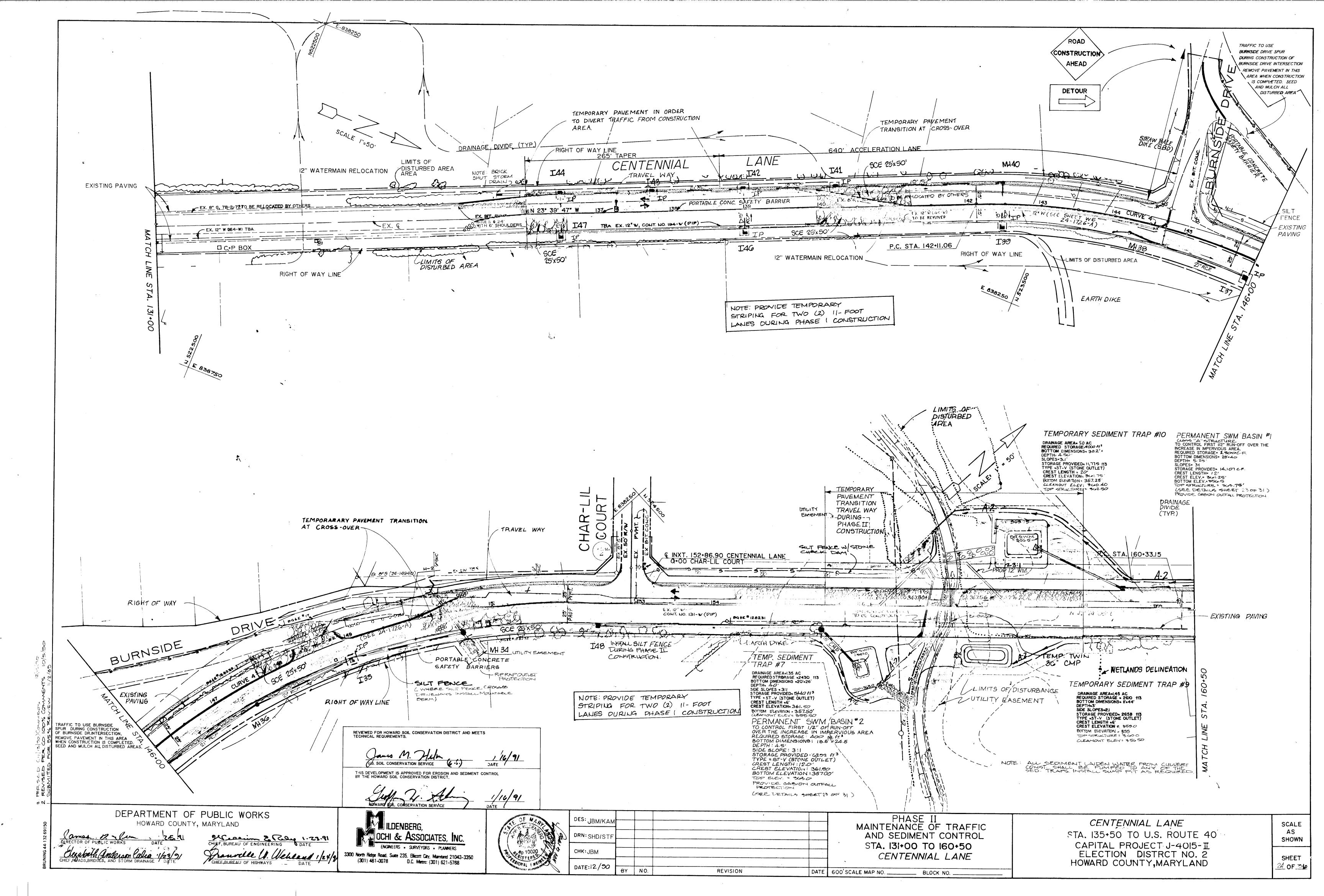
SHEET OF TO

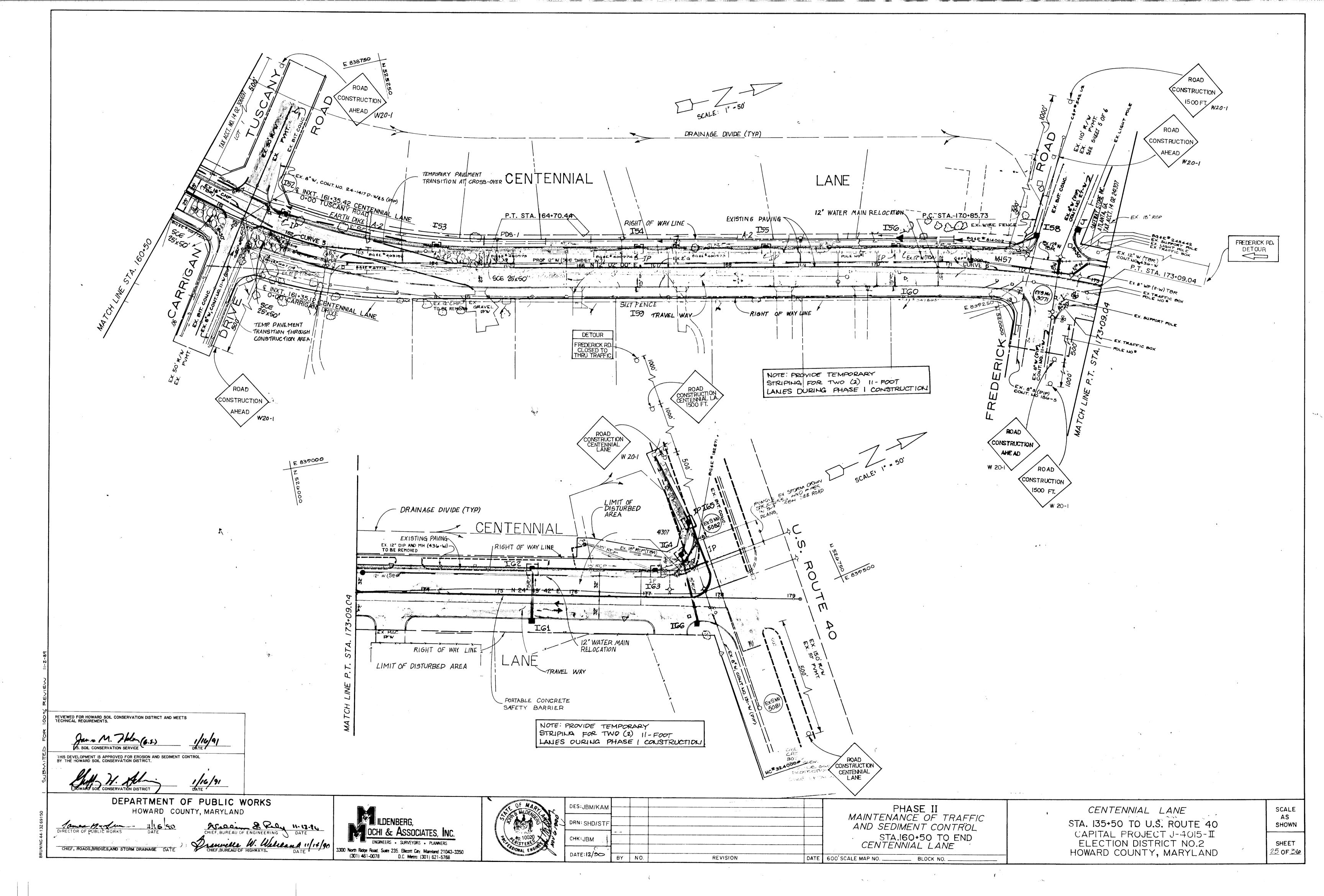


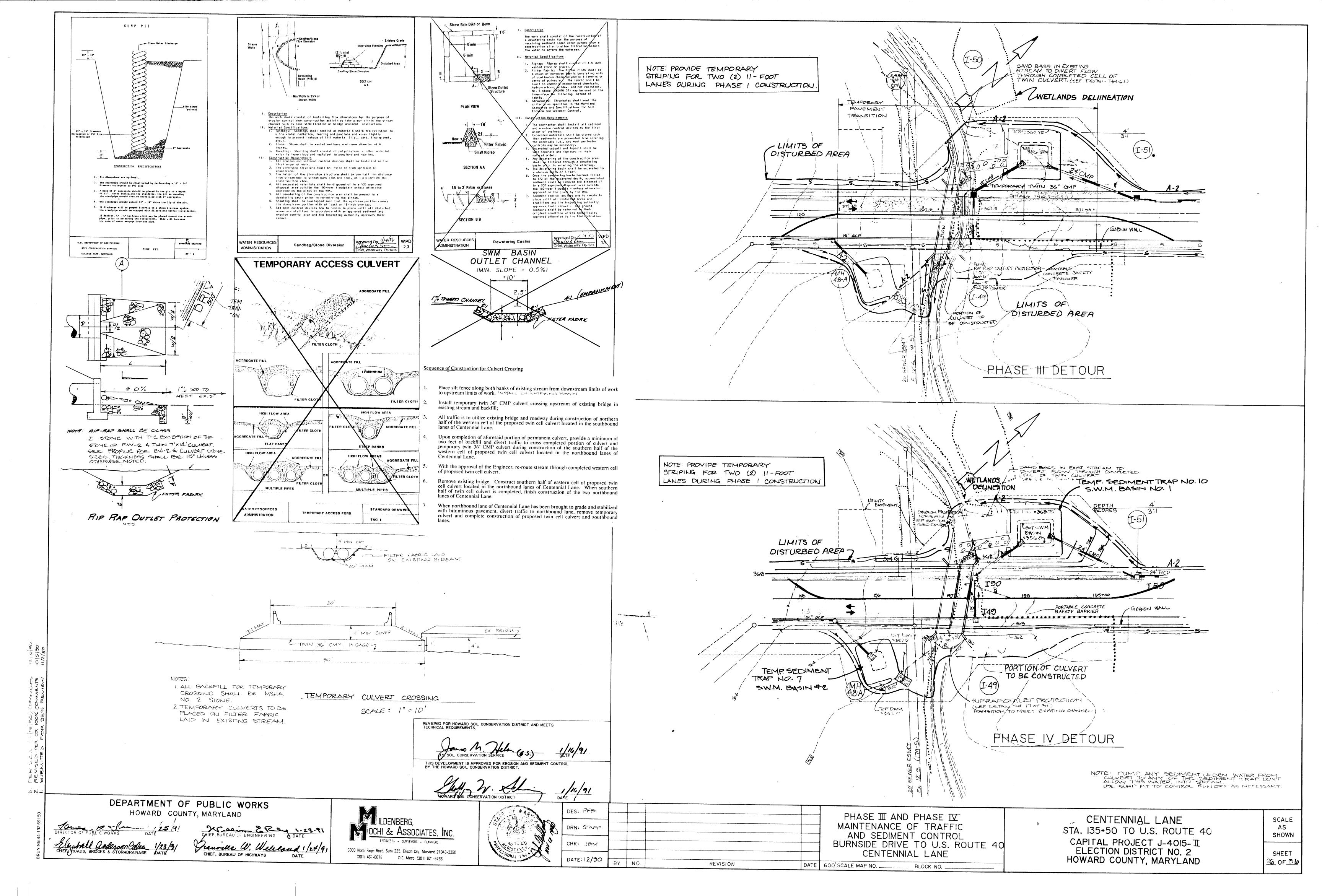


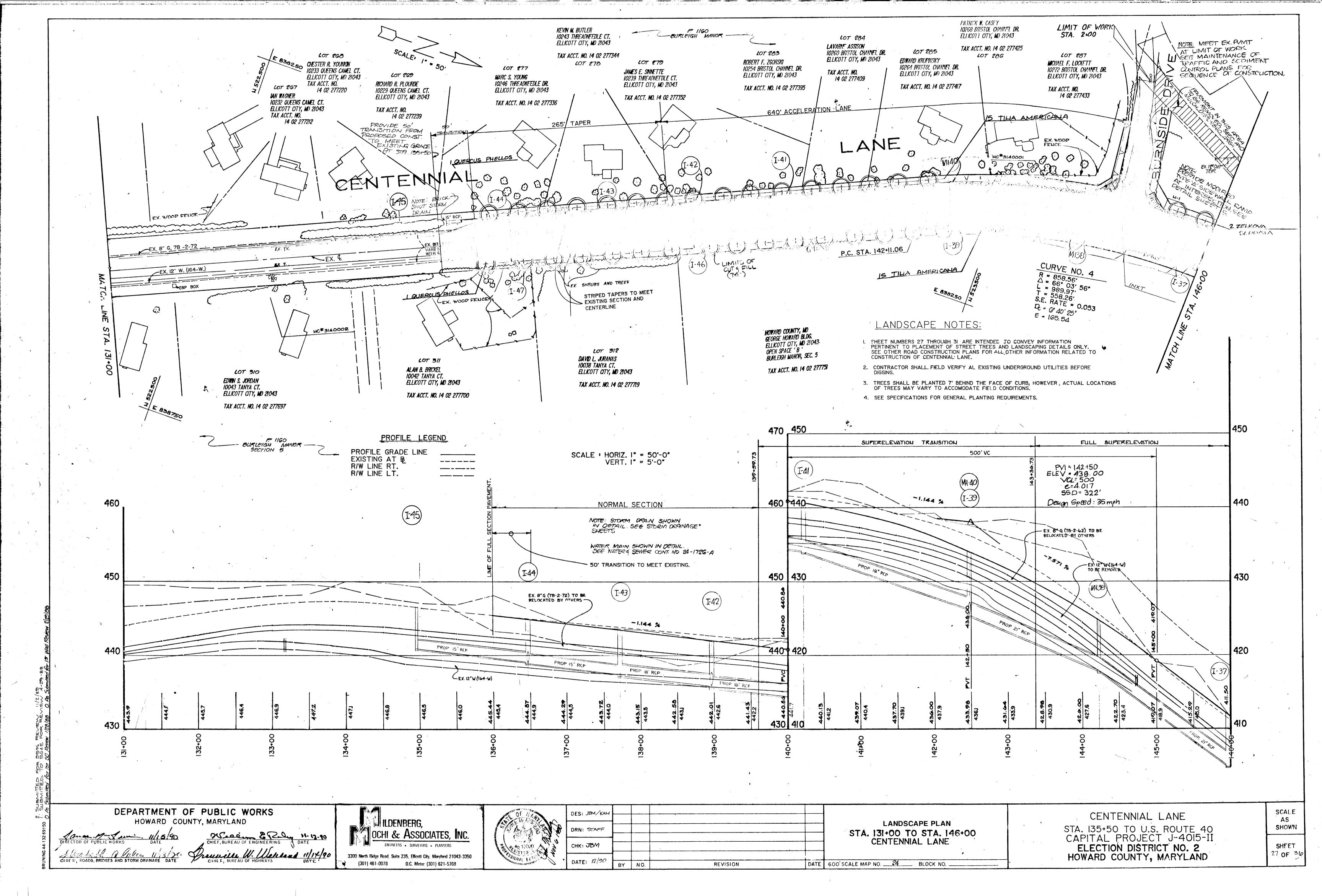


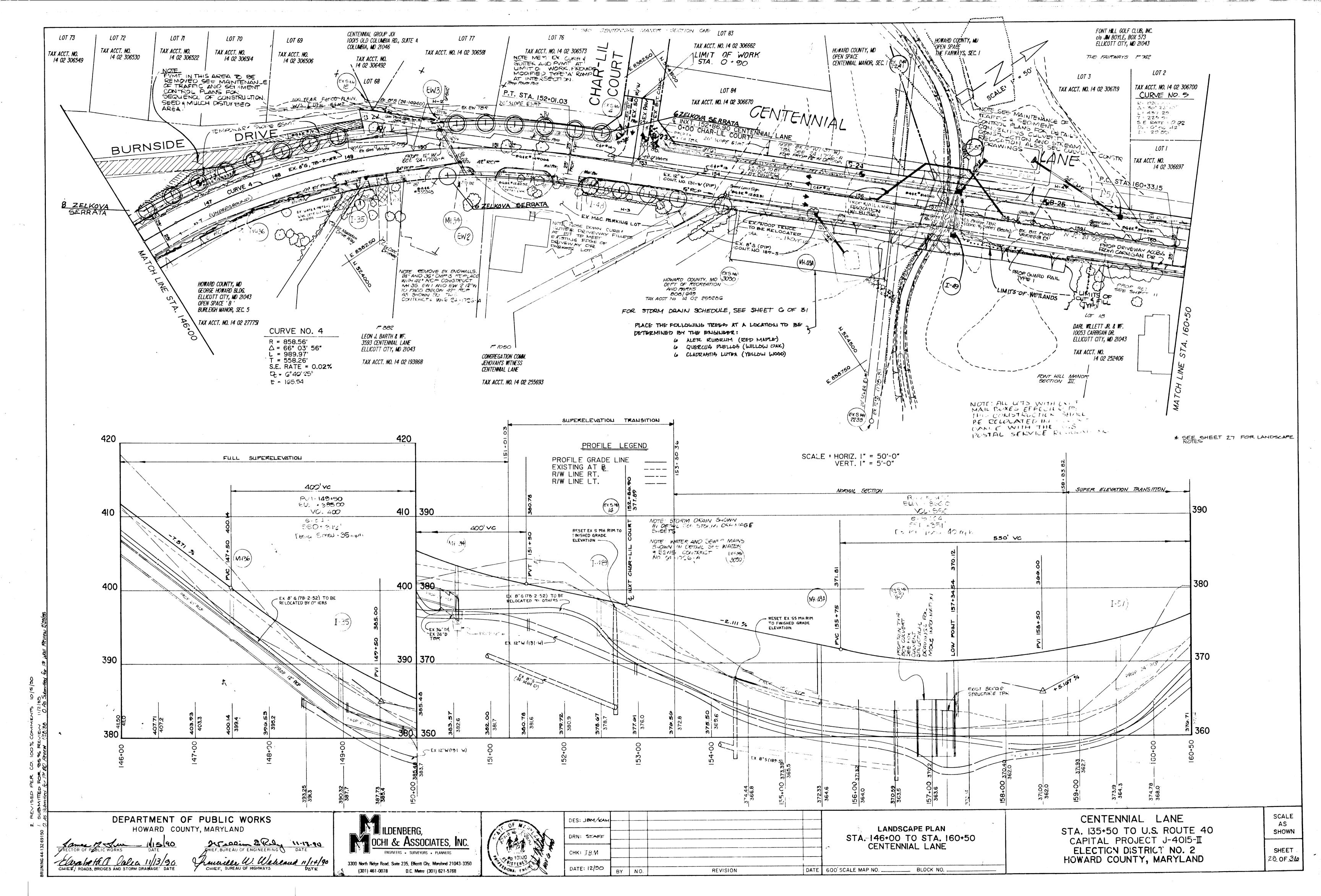


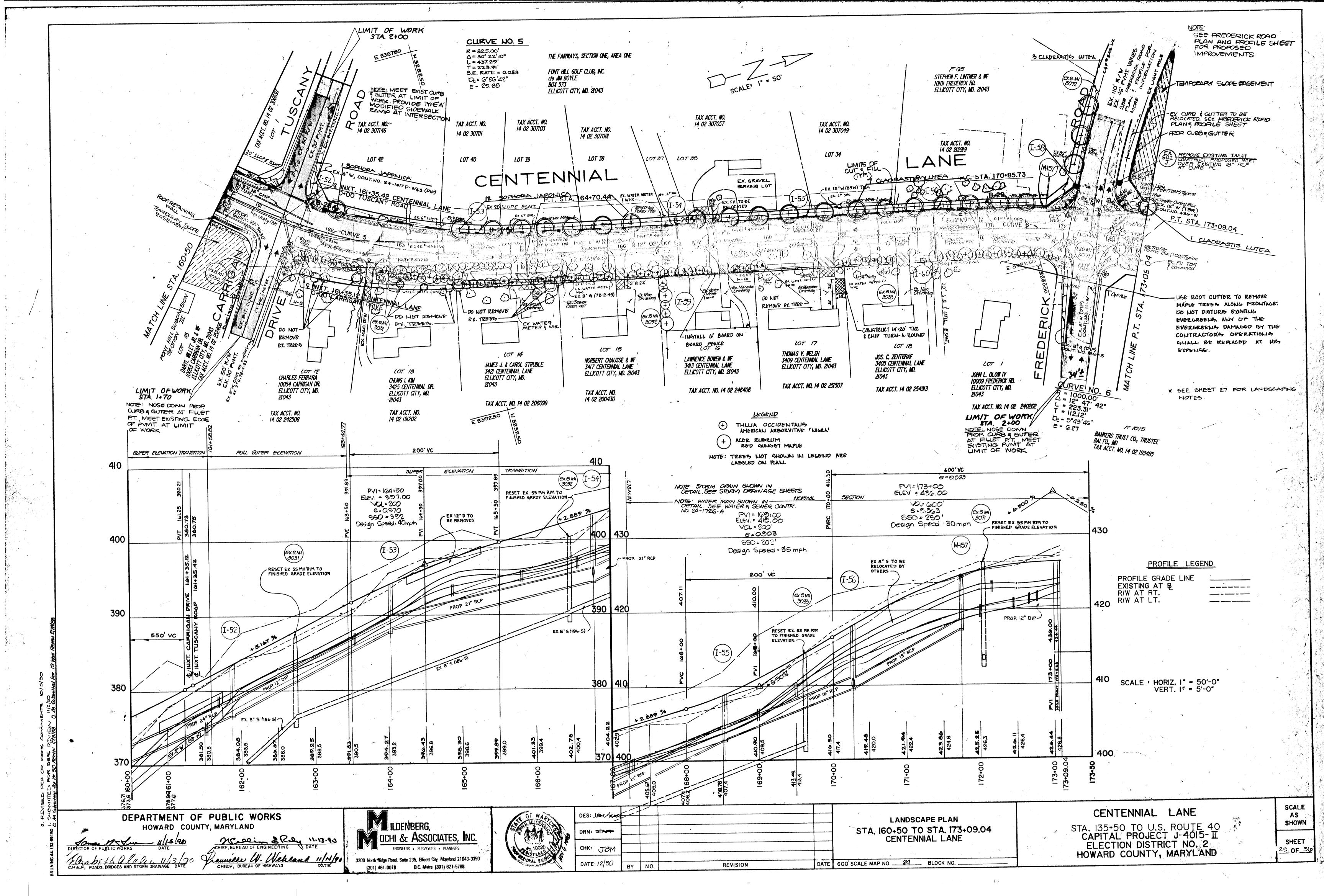


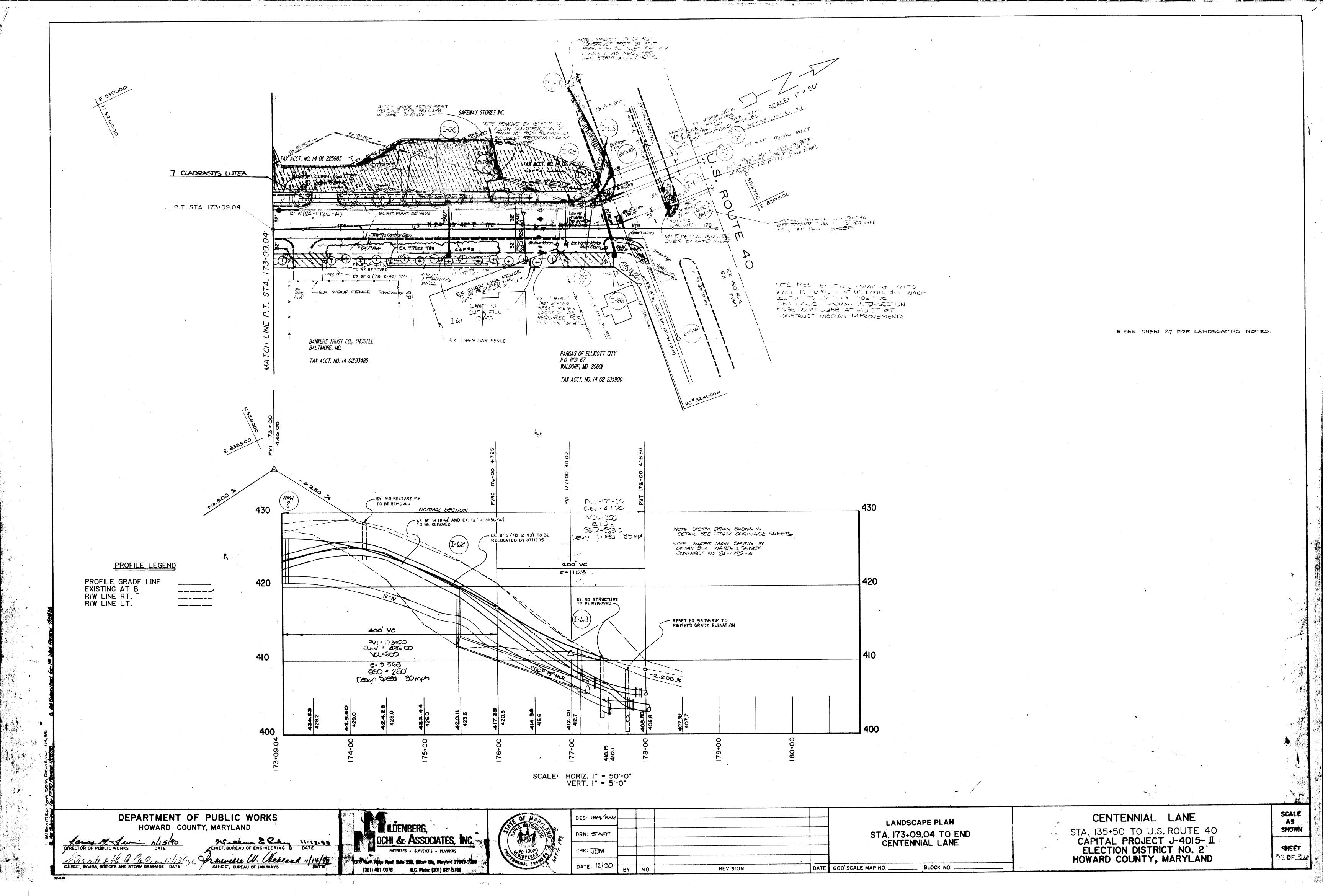


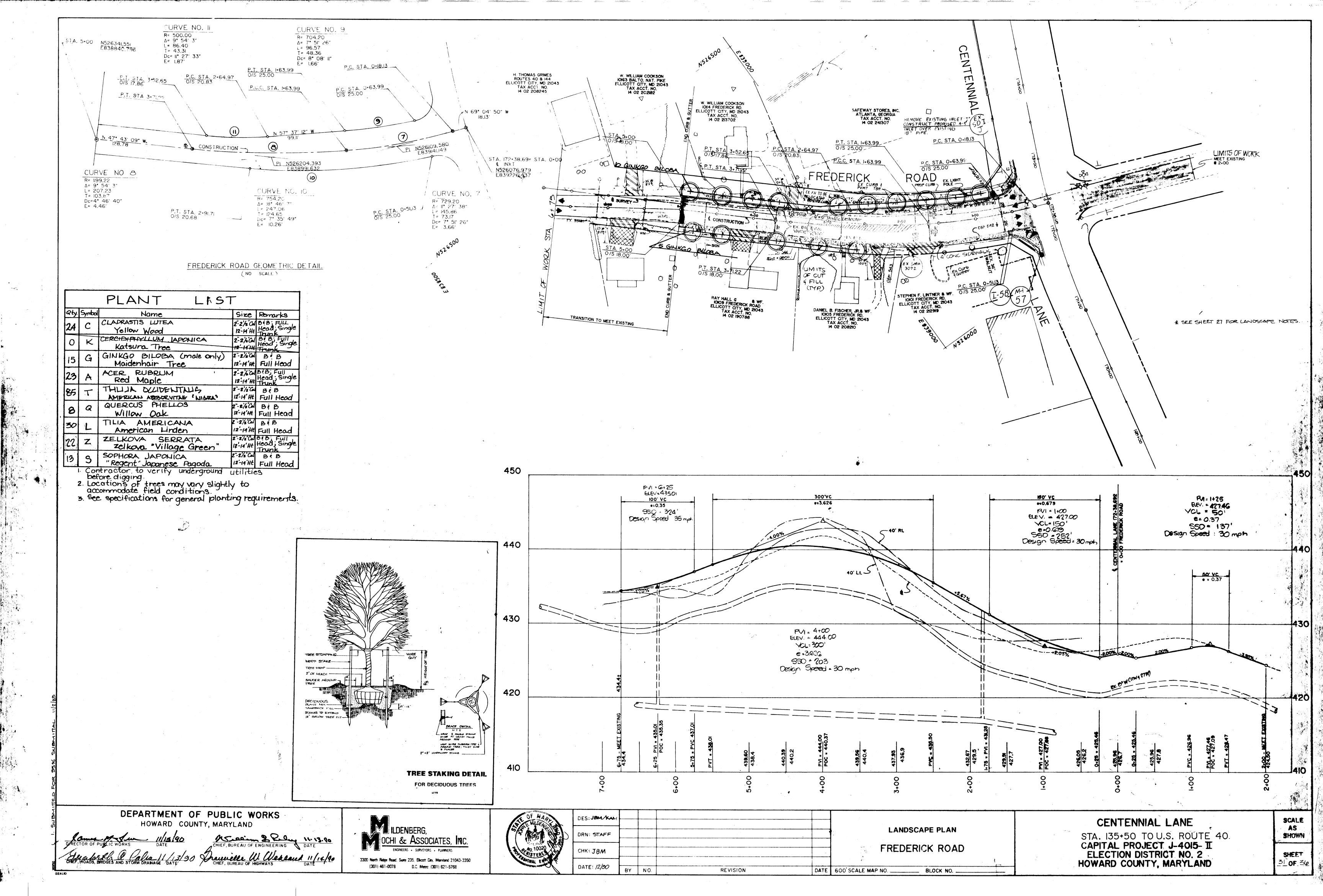


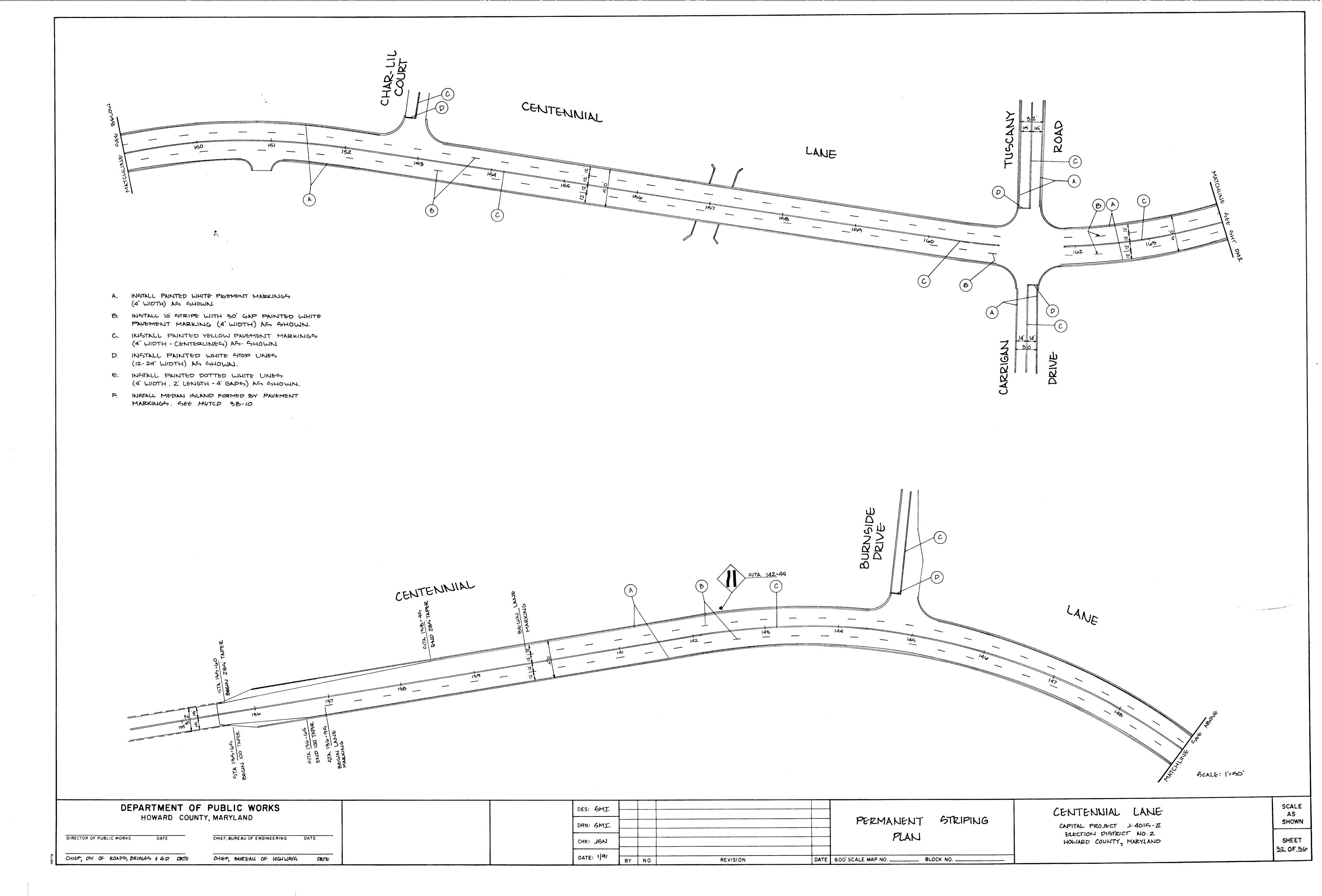


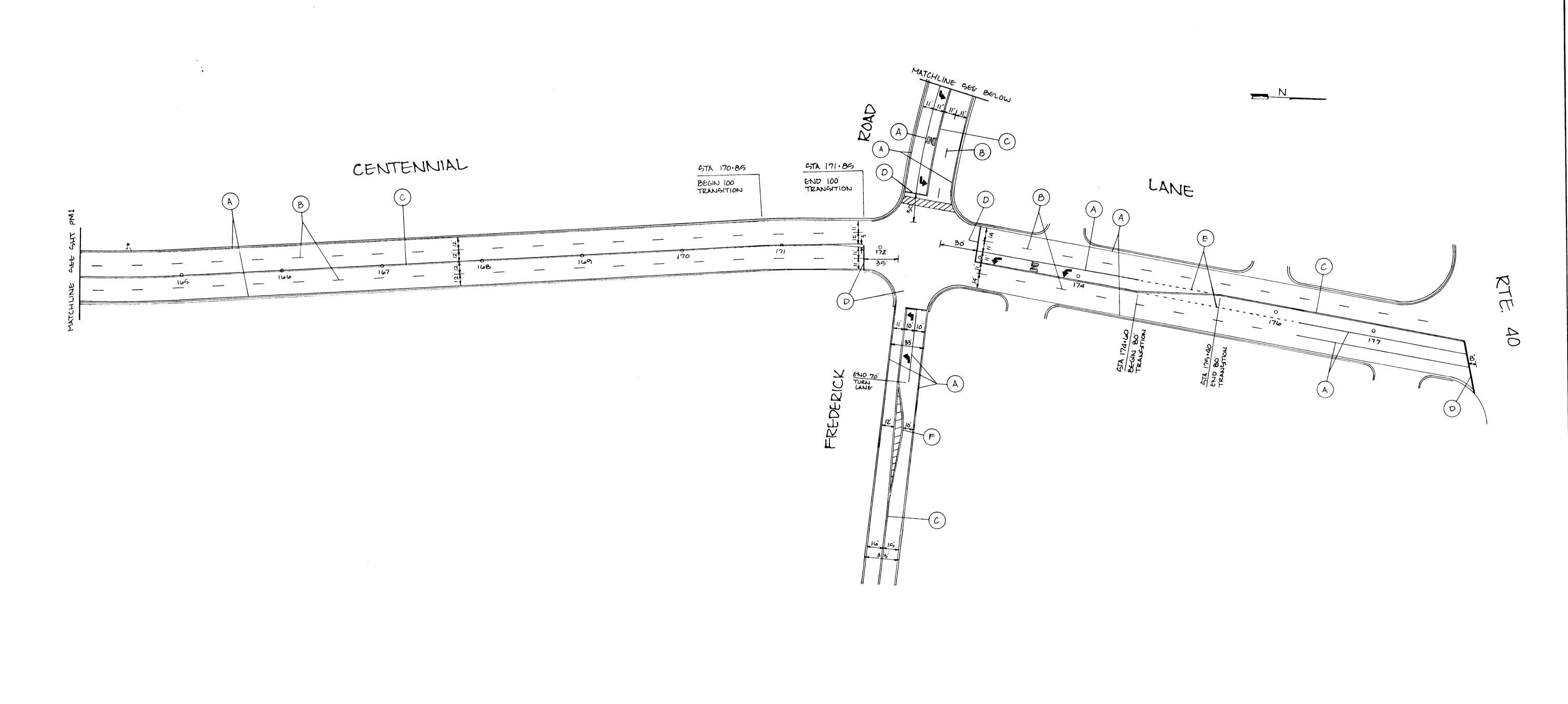




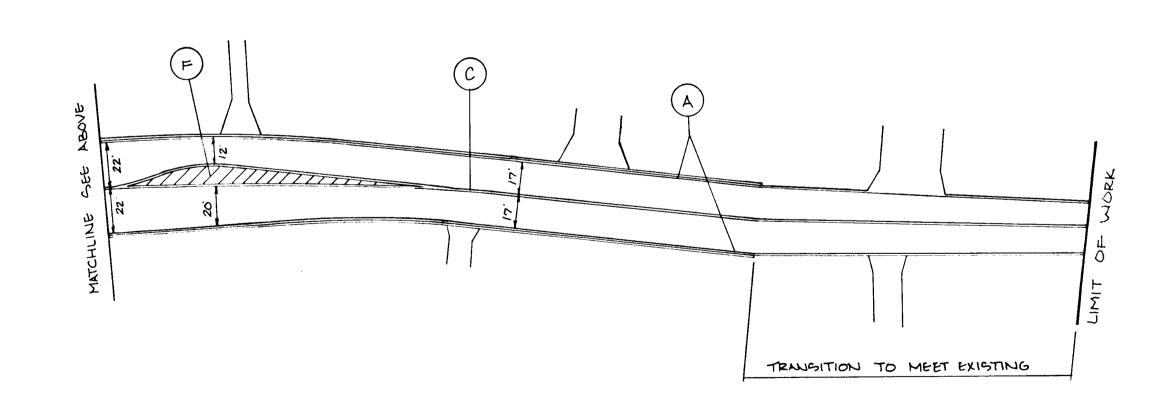








FREDERICK ROAD



SCALE 1"=50"

DEPARTMENT OF PUBLIC WORKS HOWARD COUNTY, MARYLAND	DES: GMI DRN: GMI	PERMANENT STRIPING	CENTENNIAL LANE CAPITAL PROJECT J-4015-IL	SCALE AS SHOWN
DIRECTOR OF PUBLIC WORKS DATE CHIEF, BUREAU OF ENGINEERING DATE	CHK: JGN	PLAN	ELECTION DISTRICT NO. 2 HOWARD COUNTY, MARYLAND	SHEET 33 0F 36
CHIEF, DIV. OF ROADS, BRIDGES & G.D. DATE CHIEF, BUREAU OF HIGHWAYS DATE	DATE: 1/9/ BY NO. REVISION	DATE 600'SCALE MAP NO BLOCK NO		

