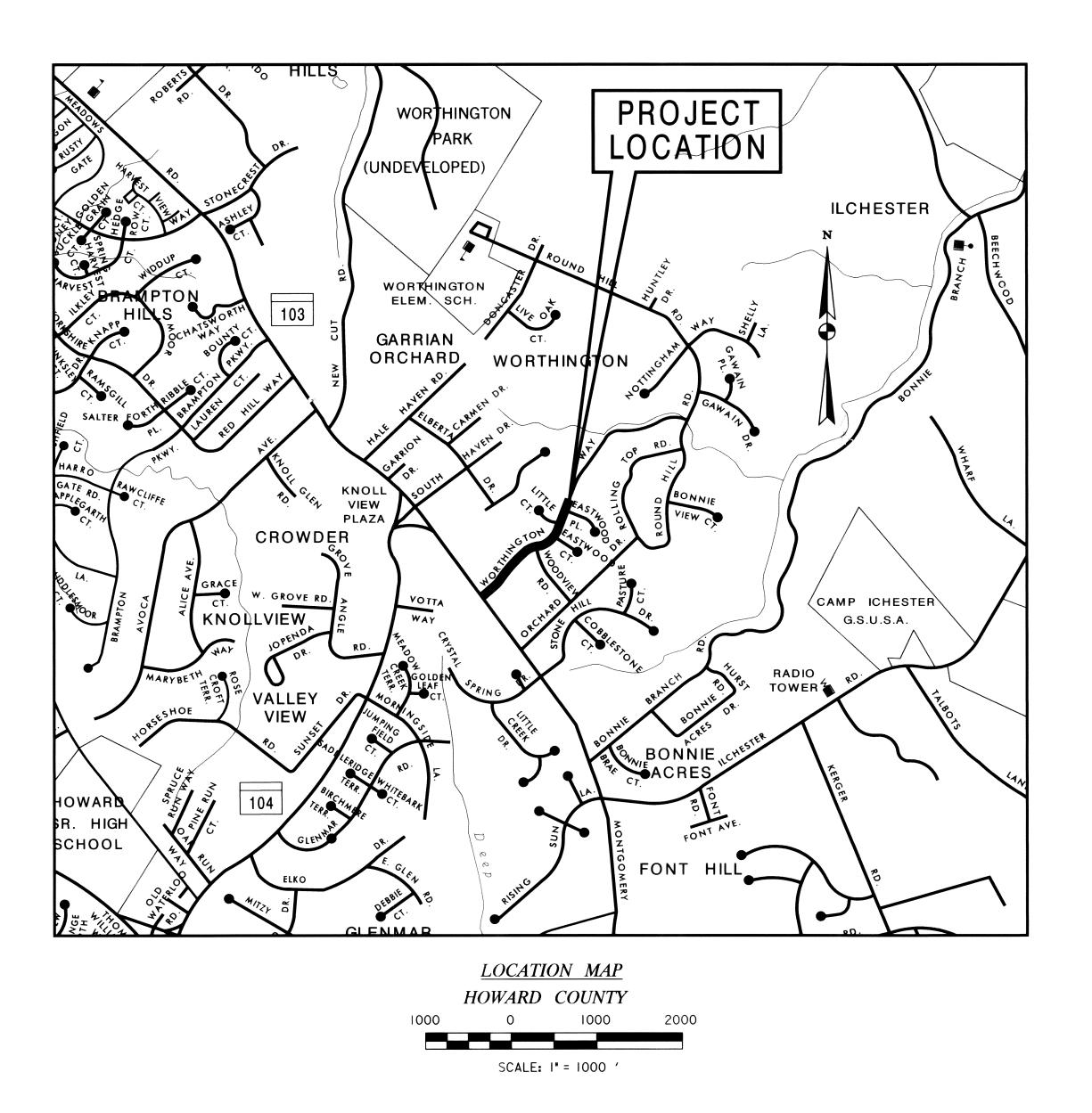
WORTHINGTON AREA DRAINAGE

INDEX OF DRAWINGS

- 1. TITLE SHEET
- TYPICAL SECTION AND CURB DETAILS
- 3.–4 WORTHINGTON WAY PLAN SHEETS
- STORMDRAIN PROFILES

HOWARD COUNTY, MARYLAND DEPARTMENT OF PUBLIC WORKS CAPITAL PROJECT NO. D-1131



GENERAL NOTES

- 1. THE CONTRACTOR SHALL NOTIFY THE HOWARD COUNTY DEPARTMENT OF PUBLIC WORKS/BUREAU OF ENGINEERING CONSTRUCTION INSPECTION DIVISION AT 410-313-1880 AND MISS UTILITY AT 1-800-257-7777 AT LEAST FIVE (5) WORKING DAYS BEFORE STARTING WORK.
- 2. THE COORDINATES SHOWN HEREON ARE BASED UPON THE HOWARD COUNTY GEODETIC CONTROL, WHICH IS BASED UPON THE MARYLAND STATE PLAN COORDINATE SYSTEM. THE HOWARD COUNTY CONTROL STATIONS USED FOR THIS PROJECT ARE 31 D4 AND 31 A3.

31 D4 : N 571,700.681 E 1,369,606.396 ELÉV. 495.181

31 A3 : N 573,217.884

- E 1,368,237.766 ELEV. 487.642
- 3. ALL ELEVATIONS SHOWN ARE BASED ON THE U.S.C. AND G.S. MEAN SEA LEVEL DATUM, 1929.
- 4. ALL CONSTRUCTION SHALL BE IN ACCORDANCE WITH THE LATEST STANDARDS AND SPECIFICATIONS OF HOWARD COUNTY.
- 5. THE EXISTING TOPOGRAPHY IS TAKEN FROM FIELD RUN SURVEY WITH FOOT CONTOUR INTERVALS PREPARED BY DEWBERRY & DAVIS DATED 7/12/99 AND URS CORPORATION DATED JANUARY 2003.
- 6. ALL WORK SHALL COMPLY WITH ALL APPLICABLE PROVISIONS OF THE "1994 MARYLAND STANDARDS AND SPECIFICATIONS FOR SOIL EROSION AND SEDIMENT CONTROL," ISSUED BY THE MARYLAND DEPARTMENT OF THE ENVIRONMENT AND THE NATURAL RESOURCES CONSERVATION SERVICE.
- 7. SHOULD THE CONTRACTOR DISCOVER DISCREPANCIES BETWEEN THE PLANS AND THE FIELD CONDITIONS, THE ENGINEER IS TO BE NOTIFIED IMMEDIATELY TO RESOLVE THE SITUATION. SHOULD THE CONTRACTOR MAKE FIELD CORRECTIONS OR ADJUSTMENTS WITHOUT NOTIFYING THE ENGINEER, THEN THE CONTRACTOR ASSUMES ALL RESPONSIBILITY FOR THOSE CHANGES.
- 8. CONTRACTOR IS SOLELY RESPONSIBLE FOR CONSTRUCTION MEANS, METHOD, TECHNIQUES, SEQUENCES, PROCEDURES, AND SAFETY PRECAUTIONS AND PROGRAMS.
- 9. APPROXIMATE UTILITIES ARE SHOWN FROM AVAILABLE RECORDS. THE CONTRACTOR SHALL TAKE ALL NECESSARY PRECAUTIONS TO PROTECT THE EXISTING UTILITIES AND MAINTAIN UNINTERRUPTED SERVICE. ANY DAMAGE INCURRED DUE TO CONTRACTOR'S OPERATION SHALL BE REPAIRED IMMEDIATELY AT THE CONTRACTOR'S EXPENSE.

UTILITY CONTACTS:

(410)-597-7920 (ELECTRIC) (410)-291-4844 (GAS) (410)-224-9285 WORLDCOM(MCI): (301)-630-7094

- 10. ALL PIPE ELEVATIONS SHOWN ARE INVERT ELEVATIONS.
- II. REFER TO CAPITAL PROJECT J-4158-13 PREPARED BY DEWBERRY & DAVIS FOR WORTHINGTON AREA VEHICULAR ACCESS - PHASE II FOR BENCHMARK & GEOMETRIC DATA.
- 12. SINCE THE DISTURBANCE IS LESS THAN 5000 SF, SEDIMENT AND EROSION CONTROL WILL BE PROVIDED PER HOWARD COUNTY

DEPARTMENT OF PUBLIC WORKS CHIEF, TRANSPORTATION AND SPECIAL PROJECTS DIVISION





DES: DTM				
DRN: EGB				
CHK: DTM				
DATE: 6/05	BY	NO.	REVISION	DATE
	DRN: EGB	DRN: EGB CHK: DTM DATE: 6/05	DRN: EGB CHK: DTM DATE: 6/05	DRN: EGB CHK: DTM DATE: 6/05

TITLE SHEET

BLOCK NO.

SCALE MAP NO. ____

WORTHINGTON AREA DRAINAGE **IMPROVEMENTS** CAPITAL PROJECT NO. D-1131

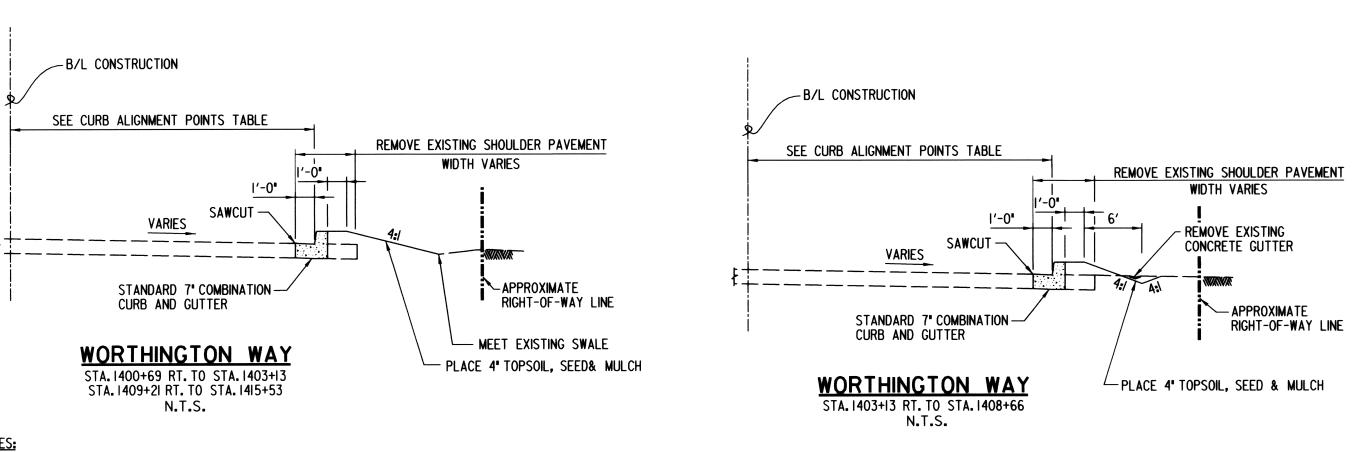
2ND ELECTION DISTRICT - HOWARD COUNTY, MARYLAND

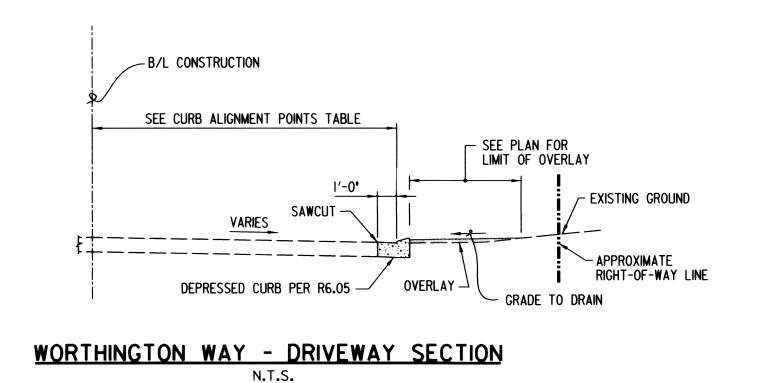
<u> 1</u> OF <u>5</u>

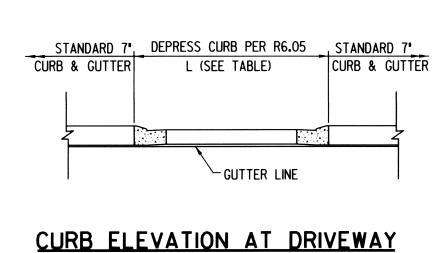
SCALE

AS SHOWN

6/1/2006 8:17:36 AM billing







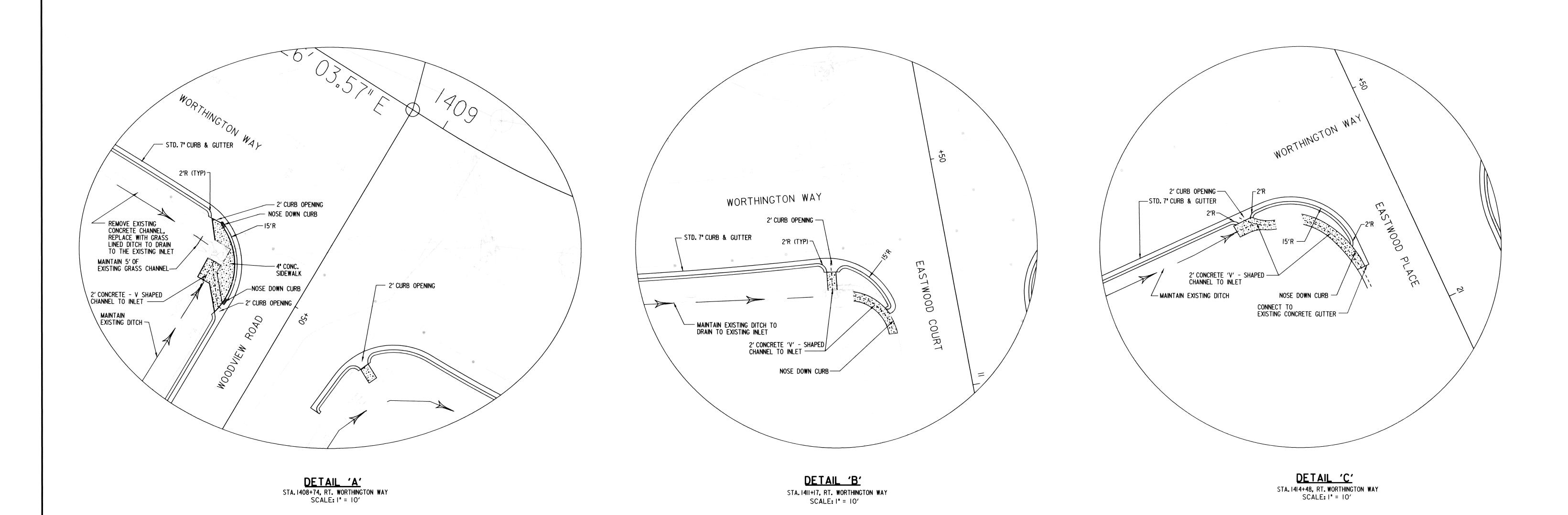
STATION	LENGTH (L)	
1401+25	19′	
1401+63	10.5′	
1402+02	13′	
1403+03	18′	
1404+18	18′	
1405+45	II'	
1407+04	21′	
1410+18	12.5′	
1412+36	II . 6′	

I. NO PROVISION FOR FUTURE SIDEWALK

2. HOLD EXISTING EDGE OF ROAD, MAINTAIN SHOULDER AREA.

DEPARTMENT OF PUBLIC WORKS

HOWARD COUNTY, MARYLAND



DES: DTM

DRN: EGB

CHK: DTM

DATE: 6/05

BY NO.

REVISION

4 NORTH PARK DRIVE HUNT VALLEY, MARYLAND TEL: (410) 785-7220

0:\RestoredReadOnly\DIOOOOII72.0I\OI\CAD\plan\TSOIWORT.dgn

TYPICAL SECTION & CURB DETAILS

BLOCK NO.

DATE SCALE MAP NO. _

WORTHINGTON AREA DRAINAGE

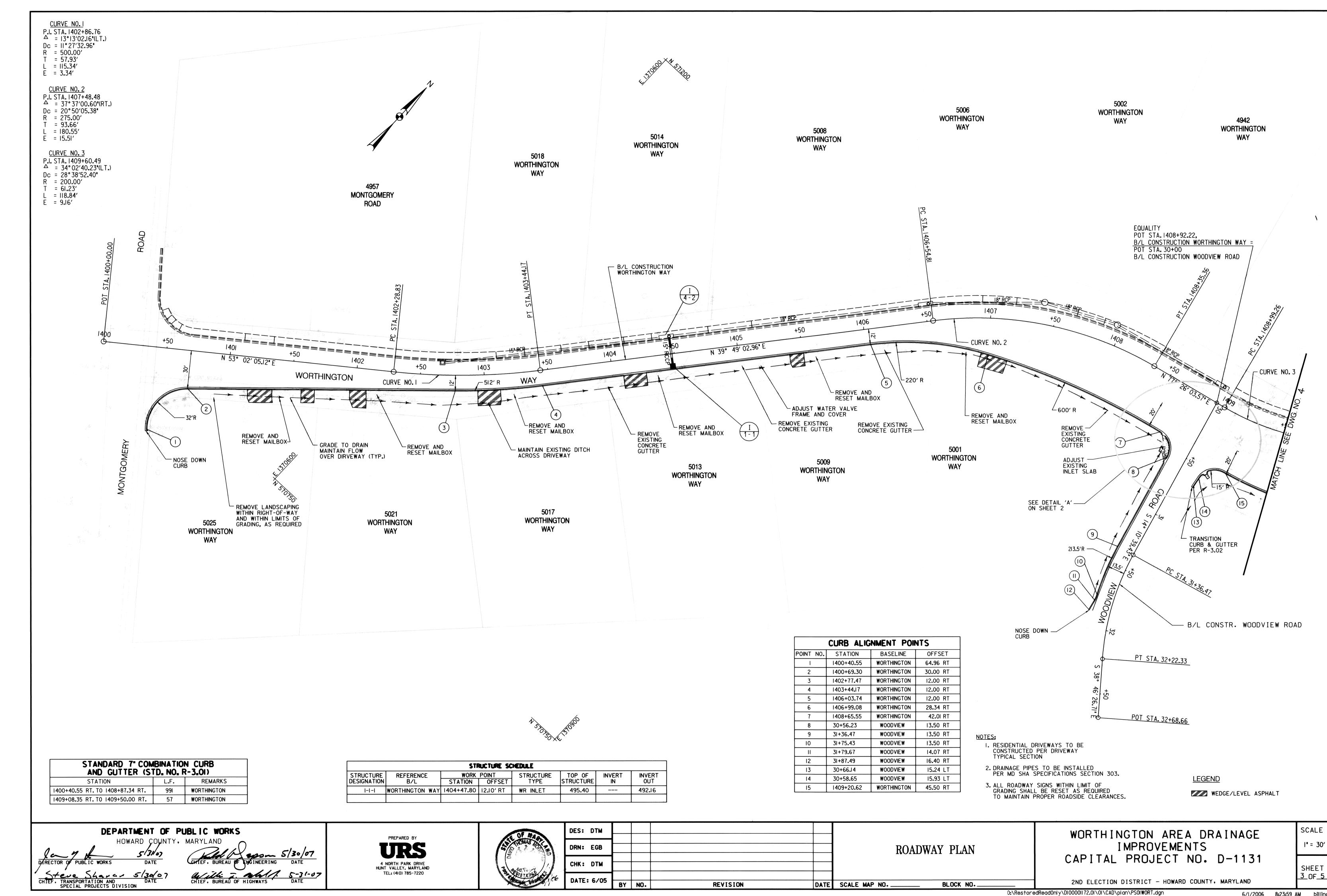
IMPROVEMENTS

CAPITAL PROJECT NO. D-1131

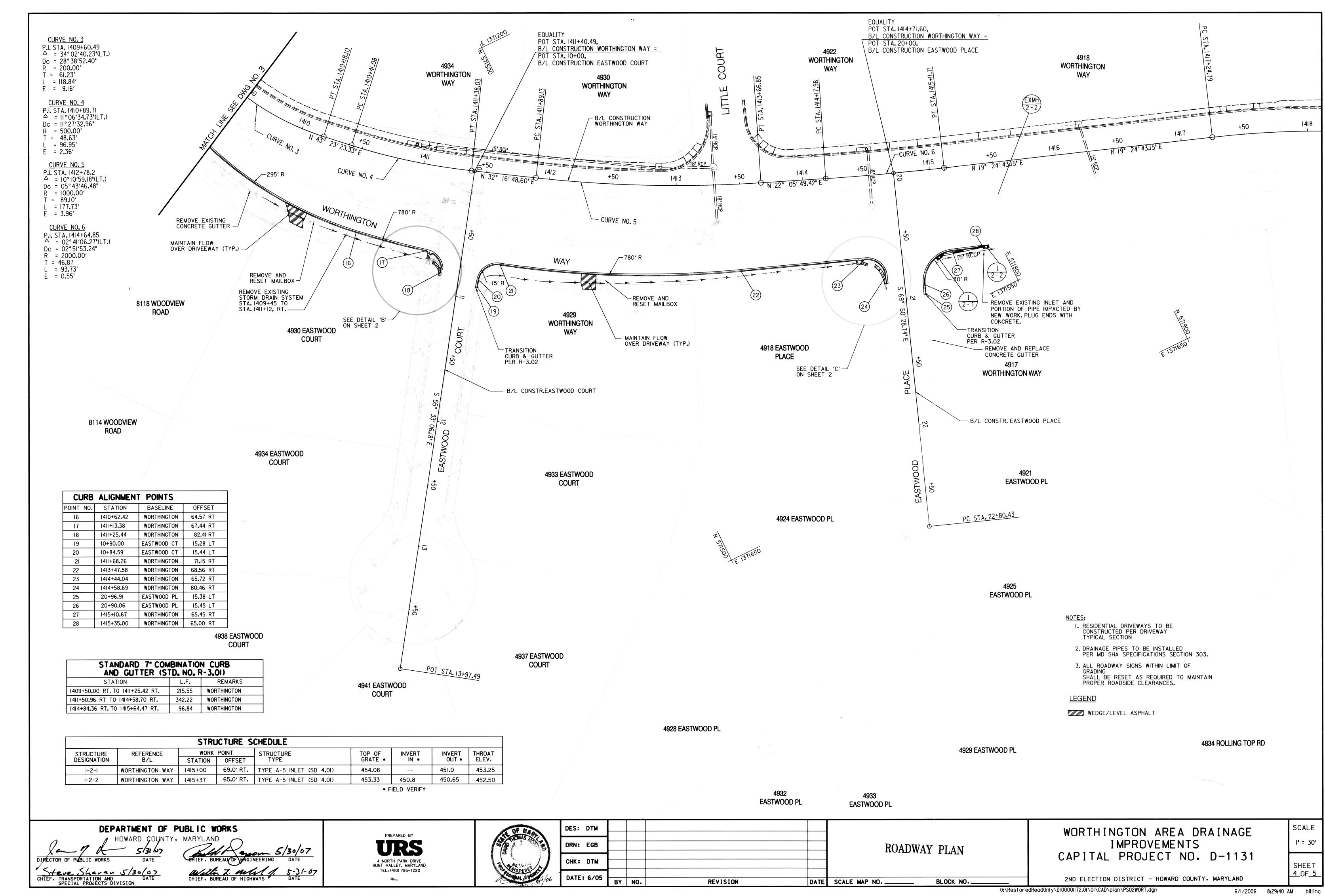
2ND ELECTION DISTRICT - HOWARD COUNTY, MARYLAND 6/1/2006 8:22:59 AM billing

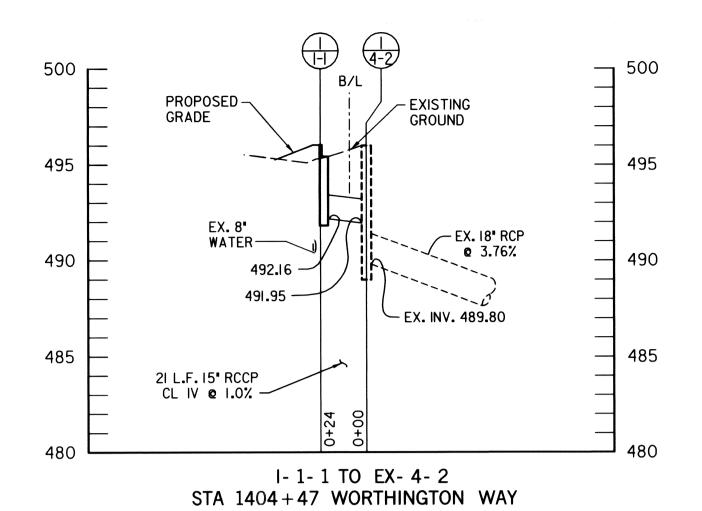
SCALE

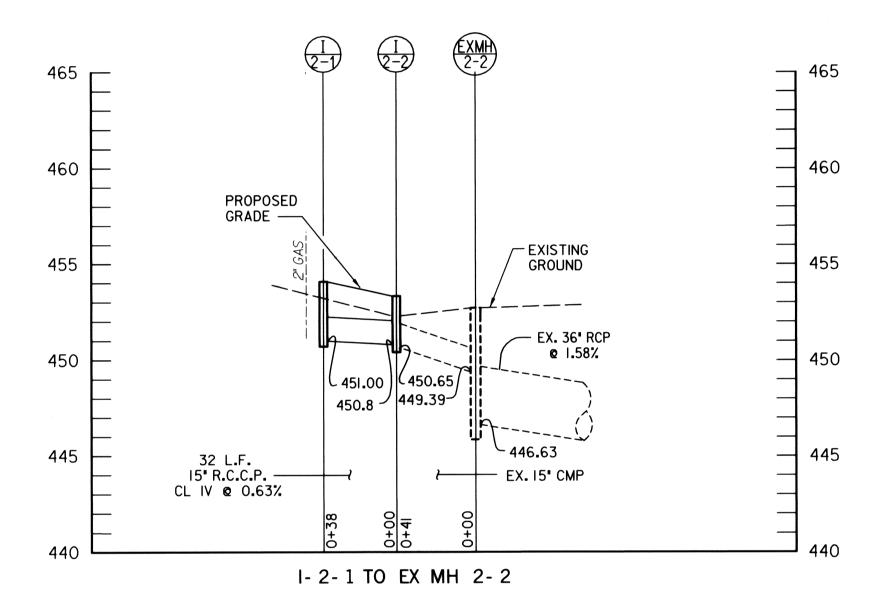
SHEET <u>2</u> OF <u>5</u>



6/1/2006 8:23:59 AM billing








SCALE: HORIZONTAL I" = 50' VERTICAL I" = 5'

DEPARTMENT OF PUBLIC WORKS HOWARD COUNTY, MARYLAND





	DES: DTM			
	DRN: EGB			

	CHK: DTM			
/ .	DATE & COE			
OG	DATE: 6/05	BY	NO.	

TE: 6/0	Γ	BY	NO.	REVISION	DATE	SCALE MAP NO
TE - C /O	_					
C: DTM						
: EGB						STOR
S: DIM	-					

TORMDRAIN PROFILES

BLOCK NO.___

WORTHINGTON AREA DRAINAGE IMPROVEMENTS CAPITAL PROJECT NO. D-1131

2ND ELECTION DISTRICT - HOWARD COUNTY, MARYLAND

0:\RestoredReadOnly\DIOOOOII72.0I\OI\CAD\plan\PPOIWORT.dgn

6/1/2006 8:27:22 AM billing

SCALE

SHEET <u>5</u> OF <u>5</u>